

Three-Year Work Plan

2022 Edition



STATE OF MAINE DEPARTMENT OF TRANSPORTATION 16 STATE HOUSE STATION AUGUSTA, MAINE 04333-0016

Bruce A. Van Note

January 18th, 2022

Dear MaineDOT Customers and Partners,

On behalf of the nearly 1,700 dedicated employees at the Maine Department of Transportation (MaineDOT), I am privileged to present this 2022 Edition of our Work Plan for the three calendar years 2022, 2023, and 2024. This Work Plan includes all capital projects and programs, maintenance and operations activities, planning initiatives, and administrative functions. This plan contains 2,316 individual work items with a total value of \$3.17 billion. It consists principally of work to be delivered or coordinated through MaineDOT, but it also includes funding and work by other transportation partners, including airports and transit agencies.

A year ago, when the 2021 Edition of the MaineDOT Work Plan was published, it expressed an underlying sentiment from all of us: "This is the first – and hopefully last – Work Plan released in the midst of a global pandemic." Today, we must acknowledge that COVID-19 continues to impact MaineDOT in many ways – some of them permanent. To date, MaineDOT has lost four teammates to COVID, and we sorely miss them. Scores of infections, quarantines, close contacts, isolations, work restrictions, and worker shortages make MaineDOT's already tough job even tougher. Extended snow or ice storms this season will tax our ability to maintain usual levels of service.

I have never been prouder of the team at MaineDOT. No matter what is thrown at us, we find a way to fulfill our mission of supporting economic opportunity and quality of life by responsibly providing our customers the safest and most reliable transportation system possible, given available resources.

As we look ahead, there is reason for cautious optimism. At least three developments indicate that we soon may be able to transition from "MacGyver" mode – which is MaineDOT's general approach, born of fiscal necessity, of doing the best we can with what we have – toward a more proactive approach.

First, in November 2021, the federal Bipartisan Infrastructure Law (BIL) became law. The national discussion surrounding this bill has dramatically affected perception and expectations to the point that the most common question MaineDOT is asked now is "What are you going to do with all that money?" In short, once funding from the BIL begins to flow, it will be good for transportation in Maine and could be very good depending upon the rules and policies related to competitive discretionary grants, but it is not a panacea.

The BIL provides two main types of federal transportation funding: (1) formula funding that MaineDOT can rely upon to build the basic elements of its Work Plan and (2) competitive

funding from discretionary grant programs, which is less reliable but represents a great opportunity. The increase in formula funding – although significant (28%) – will be largely offset by construction cost inflation fueled by tight labor and material markets. The dramatic increase in competitive discretionary grant programs looks very promising but depends upon eligibility and related policies being developed by federal agencies, a process that will take many months or more. MaineDOT is cautiously optimistic that with the continued help of our federal delegation, grant funding can allow us to make meaningful investments in our iconic New England villages, connecting corridors, modal options that support the people who need them, active transportation, and initiatives that support jobs and the environment including port investments to support a clean energy future.

Second, Maine policymakers and voters continue to demonstrate that they understand the tangible, foundational value that transportation has to the safety, economic opportunity, and quality of life of all Maine people. In 2021, in Governor Mills proposed, and the Legislature approved, two General Fund initiatives that provided nearly \$106 million to MaineDOT. This unprecedented level of General Fund support saved MaineDOT's capital transportation program by offsetting a state Highway Fund revenue hole caused by the reductions in fuel tax revenue from the pandemic and high construction cost inflation. In addition, this past November, more than 70% of voters approved a \$100-million transportation bond, providing much-needed state match for federal and other funds to support MaineDOT's capital programs.

Third, our outreach and partnership efforts continue to grow. MaineDOT is leading a comprehensive look at transportation system and customer needs through several interactive, planning initiatives that will result in an update of the state's long-term transportation goals. These efforts include the Long-Range Transportation Plan 2050, which will synthesize the other modally specific plans; our Statewide Strategic Transit Plan; the Maine State Rail Plan; and the first-ever Statewide Active Transportation Plan. Further, this year we are adding a Village Partnership Initiative to our suite of community-based partnership programs. The Village Partnership will focus on lower-speed areas where people meet, walk, shop, and do business. The projects can vary from small, spot improvements to larger, once-in-a-lifetime, placemaking investments if we successfully partner to access federal discretionary funds.

All these developments point to the promise of a more optimistic, proactive future for transportation in Maine. With that said, such a future is dependent upon further clarification regarding goals, costs, and funding – all of which are in a state of flux right now. MaineDOT intends to use 2022 to evaluate these and other factors, conduct a reset, and emerge from this period of uncertainty with an updated and proactive plan for transportation in 2023.

Until then, the team at MaineDOT will continue to do what it always does – deliver for the people of Maine.

Respectfully,

Bruce A. Van Note

Bus a. Van Plate

Contents

Introduction

M	IaineDOT's Three-Year Work Plan – 2022 Edition	i
A	. Sources of Funds	ii
	1. State Highway Fund Revenues	iv
	2. Federal Funds	iv
	3. General Fund Support	ix
	4. Other Bonding	ix
	5. State Multimodal Funding	X
	6. Municipal Matching Funds	X
	7. Other Funding Sources	X
	8. Previously Programmed Funds	X
	9. Adapting to Funding Uncertainty	xi
В	. Uses of Funds	xi
	1. Principles and Processes	xi
	2. Breakdown of Uses of Funds	xvi
C	. Unmet Need	xxii
Readi	ng the Work Plan	1
	ork Plan Tabs	1
Ti	ips on Using This Work Plan	2
Count	ties	
•	Androscoggin	3
•	Aroostook	13
•	Cumberland	32
•	Franklin	59
•	Hancock	64
•	Kennebec	73
•	Knox	85
•	Lincoln	91
•	Oxford	97
•	Penobscot	107
•	Piscataquis	125
•	Sagadahoc	129
•	Somerset	133
•	Waldo	141
•	Washington	147
•	York	154
Statev	vide Capital Programs	170
Statev	vide Operations	187
Munio	cipal Index	242
Work	Plan Terms and Definitions	250

MaineDOT's Three-Year Work Plan 2022 Edition

Introduction

This Work Plan describes all work planned by the Maine Department of Transportation (MaineDOT) and its transportation partners for calendar years 2022, 2023, and 2024. Published early each calendar year, all MaineDOT work plans since 2013 have included all capital projects and programs, maintenance and operations activities, planning initiatives, and administrative functions for three calendar years. This Work Plan contains 2,316 work items with a total value of \$3.17 billion, consisting primarily of work delivered or coordinated through MaineDOT. It also includes funds to be expended by transportation partners that receive federal funds directly, including airports and transit agencies.

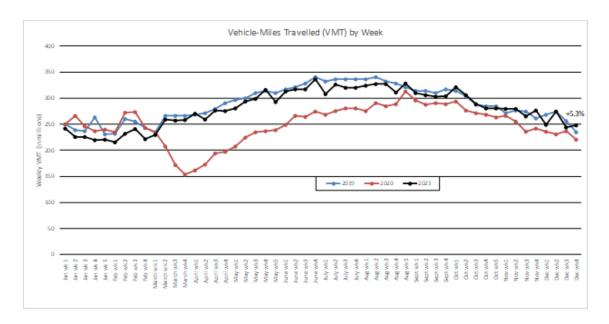
As 2022 begins, we need to acknowledge that the COVID-19 pandemic has affected us in permanent ways and continues to impact everything we do. To date, MaineDOT has lost four teammates to COVID, and we miss them. Scores of infections, quarantines, close contacts, isolations, work restrictions, and worker shortages make MaineDOT's already tough job even tougher. Extended snow or ice storms this season will tax our ability to maintain usual levels of service.

Despite these ongoing challenges, the team at MaineDOT continues to fulfill our mission of supporting economic opportunity and quality of life by responsibly providing our customers the safest and most reliable transportation system possible, given available resources. It is a critical mission that affects all Maine people every day.

As was starkly demonstrated during this pandemic, life doesn't move forward much if people and the goods they need can't move too. At the start of the pandemic, in the spring of 2020, vehicle-miles traveled (VMT) in Maine and across the country plummeted by almost half, as depicted in the red line on the graph below. Despite the ongoing pandemic, overall statewide traffic volumes in 2021 (the black line on the graph below) have largely returned to the pre-pandemic levels of 2019 (the blue line on the graph below). Most recently, for the last ten weeks of 2021, highway travel has been within 1% of what it was for the same ten weeks two years ago, which was then at an all-time high.

i

¹ MaineDOT's Work Plan is different from its Construction Advertisement Schedule, published early each January. The Construction Advertisement Schedule is a subset of the Work Plan; it contains only capital projects that are advertised for construction bids from private contractors for one calendar year. The Work Plan includes all work activities over three calendar years.



Although overall highway travel is back, the location and mix of travel appear to be slightly different. Differences include increased truck traffic likely due in significant part due to home improvement and online shopping, increased recreational travel, and decreased commuting to offices in some urban areas. Travel by air and ferry have largely returned to normal or increased from 2019 levels, whereas train travel is down about 25%, and intercity bus travel remains down about 50%. How these trends play out in the long term is speculative, but MaineDOT's job of keeping Maine moving remains as critical as ever. Doing that job is dependent upon available resources.

A. Sources of Funds

Any work plan requires that funding levels be estimated using reasonable assumptions. MaineDOT makes these assumptions with humility and respect. We know that decisions regarding funding are made by policymakers, not by us. However, the reality is that to achieve the predictability that the public, policymakers, government officials at all levels, contractors, and consultants want and need, we need to assemble and publish a longer-term plan, looking ahead, in this case, three years. To prepare such a plan requires that we predict the future, including levels of available funding. Although doing so is necessary, it can be uncomfortable, because we do not want to look overly confident, unappreciative, or unaware of the many competing needs. We are very aware of our situation and know that we may need to adjust this plan to meet whatever policy decisions are made.

With that understanding, the major sources of estimated funding that support this three-year Work Plan are shown in Figure 1 and described below.²

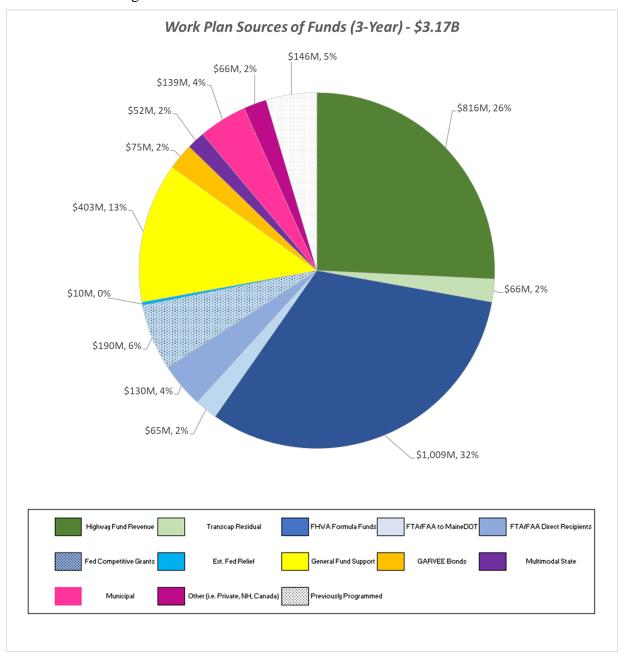


Figure 1

² This Work Plan Sources of Funds chart cannot align precisely with the sources charts provided with state Highway Fund budgets for three major reasons. The first is timing. MaineDOT work plans cover *three calendar years*, which is most helpful for construction season planning, while the Maine state budget covers *two state fiscal years* (July 1st to June 30th). *Federal fiscal years* (October 1st through September 30th) include variable schedules for budgeting and continuing resolutions. Second, the Work Plan funding includes sources that are not part of the state budget, principally federal FTA and FAA funds received directly by agencies other than MaineDOT and capital funds carried forward from previous years. Third, the Work Plan includes the total value of projects and activities, even if some amounts have already been expended (e.g. design and permitting costs).

1. State Highway Fund Revenues

State Highway Fund (HF) revenue sources, shown as the two green wedges in Figure 1, are derived largely from state per-gallon fuel fees and motor vehicle fees. Those total an estimated \$882 million and represent about 28% of the total value of Work Plan items. This revenue includes budgeted HF allocations (the dark green wedge) and funds passing through the TransCap Trust Fund at the Maine Municipal Bond Bank after debt service reserve requirements are met (the light green wedge), which is used for Light Capital Paving.

Highway Fund revenues are a primary, foundational funding source of MaineDOT work plans. Article IX, Section 19 of the Maine Constitution requires that Highway Fund revenues be used for specified highway- and bridge-related activities. Even so, these revenues provide some of MaineDOT's most flexible funding, allowing us to fund almost all our maintenance and operations activities and other work without federal or bond-related restrictions. HF revenues allow us to maintain and operate the system we have, including conducting critical operations like snowfighting.

2. Federal Funds

This year, before we provide the usual summary of various sources of federal funds – which is done in subsections (a) through (f) below – we must first outline the potential impacts of the biggest thing to happen to federal transportation funding in a generation: the recently-enacted Bipartisan Infrastructure Law.

Maine Transportation Impacts of the Bipartisan Infrastructure Law

Federal funding of infrastructure – including transportation – has been an almost constant topic of discussion – and thankfully now action – over the last year. In November 2021, Congress passed, and President Biden signed, the Infrastructure Investment and Jobs Act (IIJA), which has since become known as the Bipartisan Infrastructure Law (BIL).

At the outset, MaineDOT wants to express its sincere gratitude to the President and Congress – and especially our Maine Congressional delegation – for coming together to address infrastructure funding nationally. It has been discussed for many years, and they got it done, thus demonstrating the wide bipartisan support for the work that we do. This action is very much appreciated, and we at MaineDOT vow to use this funding prudently to help as many Maine people as we can.

This national discussion has dramatically affected perception and expectations. The most common question MaineDOT is asked now is, "What are you going to do with all that money?" The high-level simple answer is that the BIL is good for transportation in Maine and could be very good depending upon the rules and policies that are being developed related to competitive discretionary grants, but the BIL is not a panacea for transportation needs in Maine.

A more complete answer requires a look beyond the headlines and to the two types of federal transportation funding provided by the BIL: (1) formula funding that MaineDOT can rely on to build the basic elements of its Work Plan and (2) the hugely upsized discretionary grant programs for which we apply and compete periodically – funding that is less reliable but that provides the opportunity for us to invest in our transportation system in new and meaningful ways. The first

type of funding – formula funding – is analogous to a pay raise in a home budget. The second type – discretionary grant programs – is more akin to a competitive bonus program that you are confident you should be able to win occasionally, but there are no guarantees.

<u>Formula Fund Changes in the BIL</u>. Regarding reliable transportation formula funding, the BIL calls for MaineDOT to eventually receive about \$1.3 billion in core federal highway and bridge program funding and an additional \$225 million in dedicated bridge funding over the five-year life of the bill. Annually, this translates into an estimated <u>\$66 million more</u> in reliable formula funding on average over the five-year life of the bill, representing about <u>a 28% increase</u> over existing levels. That will be a welcome and healthy increase, and it could not come at a better time.

By way of context, this increase in reliable formula funds should be evaluated after making at least three significant observations.

First, although we are confident these authorized formula fund increases will happen, and we have built this Work Plan accordingly, they have not yet begun to flow. That will happen when an appropriations bill passes – the second critical step needed to turn authorized funding into spendable funding. Today, federal funding is governed by a Continuing Resolution that sets funding levels at historical levels. This means that MaineDOT is currently receiving about 2% less federal funding than we did last year. When an appropriations bill will pass is unclear. The current Continuing Resolution is set to expire on February 18th, 2022. An appropriations bill could happen any time before or after that date. This being a federal election year, history indicates that the closer the election gets, the tougher it is to pass significant legislation.

Second, as Figure 1 above shows, this Work Plan calls for investing an average of \$1 billion per year in transportation from all sources. In this context, although this \$66-million-per-year increase in reliable formula funding is a welcome part of the largest and most reliable keystones of the fiscal foundation of our plan, it is not a transformational increase.

Third, construction costs – fueled by tight labor and material markets – are up 30% to 40% or more in Maine over three years and appear to be still rising. That makes this increase especially well-timed; it is a lifeline for MaineDOT and transportation in Maine. It is much like a critically needed cost-of-living increase in your paycheck after you have been experiencing substantially higher costs. It is a big help in assuring that MaineDOT can perform its core function of providing for the safe and reliable movement of people and goods over our existing system.

Regarding other modes of transportation, transit formula funding for operations received a healthy 33% increase, and airports may receive increases estimated from 30% to 100%, depending on the size of airport, use, landings, etc. The bulk of multimodal capital funding will come from discretionary grant programs.

<u>Discretionary Grant Changes in the BIL</u>. This is the potential game-changer. The BIL provides an exciting new opportunity for transformational change in Maine through dramatic increases to existing programs and the creation of many additional competitive discretionary grant programs.

Existing grant programs that MaineDOT has come to rely upon – like RAISE and INFRA on the highway side and CRISI on the rail side – have been dramatically increased, often doubled from previous levels. This means more opportunity to compete for these grants.

Further, the BIL created at least nine new competitive grant programs, creating more opportunities to explore. These programs, with the five-year amounts provided nationally, are set forth below.

- Bridge Investment Program: \$12.5 billion
- National Infrastructure Project Assistance: \$5 billion
- Railroad Crossing Elimination: \$3 billion
- Charging and Refueling Infrastructure: \$2.5 billion
- Rural Surface Transportation Program: \$2 billion
- Promoting Resilient Operations for Transformative, Efficient, and Cost-Saving Transportation (PROTECT): \$1.4 billion
- National Culvert Removal and Replacement: \$1 billion
- Active Transportation Infrastructure Investment Program: \$1 billion
- Reconnecting Communities Pilot: \$1 billion
- Strengthening Mobility and Revolutionizing Transportation (SMART): \$1 billion
- Healthy Streets Program: potential of \$500 million

How these upsized and new competitive grant programs will impact Maine is not yet clear. Once the federal agencies define eligibility and award criteria and related policies – a process that will take many months or more – the potential will become clearer.

With that qualifier, MaineDOT has worked hard to seek federal dollars in the past, and we will do so again in the future. With the continued help of our delegation, we expect grant funding could allow us to reimagine aspects of our infrastructure without taking away from our core mobility function. This could allow meaningful investments in the things that make Maine special: our iconic villages and downtowns, our connecting corridors, modal options that support the people who need them, active transportation, and investment targeted to move our economy including port investment to support the jobs that come with a cleaner energy future. By way of example, see the discussion on a new Village Partnership Initiative in Section B(1)(c) below.

Summary of Federal Funding

Federal funding of all types, shown in various shades of blue in Figure 1 above, are estimated to be \$1,404 million, which represents about 44% of the total value of Work Plan items. This includes \$1,274 million to be received by MaineDOT and \$130 million to be received directly by other transportation partners, including airports and transit agencies.

Federal funds consist of several types, including core formula programs from the Federal Highway Administration (the largest segment), federal multimodal funds received by MaineDOT, federal multimodal funds received by other transportation partners (including airports and transit agencies), federal competitive grant funding, and assumed federal coronavirus relief funding. Each of these federal funding types generally includes extensive rules, restrictions, and guidance that designate and limit how the funding can be used. See Section B(1)(b) regarding Resource Allocation below. Each type of federal funds is described below.

a. <u>Federal Highway Formula Funds</u>. As noted above, funding for core federal highway programs from the Federal Highway Administration (FHWA) in this Work Plan, sometimes known as "formula funds," is estimated at \$1,009 million. It is shown as the solid darker blue wedge in Figure 1 and represents about 32% of the value of Work Plan items delivered or coordinated by MaineDOT. These funding sources typically require a state or local match of at least 20% of the total cost of projects (sometimes significantly more).

b. <u>Federal Multimodal Funds Received by MaineDOT</u>. In addition to highway-related programs, MaineDOT receives about \$65 million of formula funding for non-highway modes over the three-year Work Plan period from the Federal Transit Administration (FTA), Federal Railroad Administration (FRA), Federal Motor Carrier Safety Administration, and U.S. Fish and Wildlife Service. Those modes include transit, rail, marine, and other programs that are administered by MaineDOT. This is shown as the solid light blue wedge in Figure 1 and represents about 2% of the total value of Work Plan items.

- c. Federal Multimodal Funds Received Directly by Transportation Partners. Our transportation partners largely airports and transit agencies directly receive funding from the Federal Aviation Administration (FAA) and the Federal Transit Administration (FTA) outside the state budget process. These amounts total about \$130 million over the three-year period of this Work Plan and are shown as the medium blue wedge in Figure 1. These amounts are listed in the Work Plan because MaineDOT often provides match for these funds. Such funds are required to be shown in other federally required plans because they provide a more comprehensive overview of our statewide transportation system investment.
- d. <u>Federal Competitive Grants</u>. Competitive USDOT discretionary grant programs have become a critical component of the fiscal foundation that supports basic transportation needs in Maine. These programs include BUILD, INFRA, TIGER, FASTLANE, CRISI, AID Demonstration, and FTA grants. This Work Plan is built upon \$190 million of awarded grants, shown as the blue polka-dotted wedge in Figure 1 and representing about 6% of the total value of Work Plan items. The awarded grants and future successful applications are an assumed portion of the funding of many other projects in this plan.

Due to well-prepared applications and the outstanding work of our Congressional delegation, Maine has been very fortunate to receive a very high percentage of grant funding for which MaineDOT has applied or endorsed. Over the years, grant projects have shifted from extraordinary one-time projects like the Madawaska International Bridge replacement project to basic system needs like bundles of traffic signals and smaller bridges.

Awarded grants that support the work in this Work Plan are as follows:

- \$38.1-million INFRA grant to fund the *Freight Reliability Actions for Maine* (FRAME) bridge replacement and intersection improvement bundle, which includes eight bridges and one intersection on critical freight corridors around the state.
- \$12.8-million FTA Section 5339 Bus and Bus Facilities grant for construction of the Acadia Gateway Center intermodal facility and welcome center in Trenton.
- \$25-million BUILD grant for the replacement of the Ticonic Bridge connecting Waterville and Winslow.

- \$20-million BUILD grant to fund the *Bridging the Economy of Rural Maine* six-bridge replacement/rehabilitation bundle.
- \$17.5-million CRISI grant to fund upgrades to the PanAm Railways mainline from Waterville to Royal Junction.
- \$600,000 AID Demonstration grant for innovative designs in construction of the proposed diverging diamond interchange between I-95 and Hogan Road in Bangor.
- \$3.47-million ATCMTD grant *Maine Advanced Signal Control and Connected Vehicle System for Safe, Efficient and Equitable Rural Transportation (MAST) Project* to fund the installation of Advanced Traffic Controllers, remotely viewable and programmable detectors, and Dedicated Short Range Communications (DSRC) at traffic signals around the state.
- \$45.2-million INFRA grant to fund interstate, NHS, and Freight Network bridge deck and substructure replacements around the state.
- \$16.9-million CRISI grant to fund upgrades to the mainline railway from Waterville to Mattawmamkeag.
- \$1.65-million RAISE grant to improve intersection and interstate ramps over I-95.
- \$15-million RAISE grant to reconstruct Foxcroft Road in Houlton, awarded to Houlton Band of Maliseet Indians.
- \$1-million EDA grant for Sea Level Rise and Vulnerability Assessment.
- e. <u>Coronavirus Response and Relief Supplemental Appropriations Act of December 2020 (CRRSA)</u>. As Figure 1 above shows, this Work Plan includes \$9.6 million of federal CRRSA funds. This represents the undelivered portion of the \$45.8 million MaineDOT received earlier this year.
- f. <u>Congressionally Directed Spending</u>. (a.k.a. "Earmarks") In the 112th Congress (2011-2012), the House and Senate began observing what has been referred to as an "earmark moratorium" or "earmark ban." The earmark disclosure rules in both the House and Senate, however, have remained in place.

On April 26th, 2021, the chair of the Senate Committee on Appropriations announced an intention to "restore" the use of Congressionally Directed Spending items in appropriations bills for the upcoming fiscal year (FFY2022). As noted by the Committee, such Congressionally Directed Spending items will be subject to the Senate rules and restrictions governing earmarks. Similarly, on February 26th, 2021, the chair of the House Committee on Appropriations announced that the committee will accept member requests for Community Project Funding in appropriations bills for the upcoming fiscal year (FFY2022).

Accordingly, MaineDOT has included member requests made for Congressionally Directed Spending projects in this Work Plan. These requests total \$47.4 million for highway and bridge

projects and \$13 million in rail improvement projects. This funding is shown in the associated federal programs from which they were requested and are treated as added funding. These requests are currently on hold requiring a FFY2022 appropriations bill to authorize the funding for approved requests. As with all funding sources, if these funds do not materialize, we will need to adjust this plan.

3. General Fund Support

When it comes to support from the General Fund, there was good news in 2021. Governor Mills proposed, and the Legislature approved, two General Fund initiatives – a one-time transfer and cascade language – that provided nearly \$106 million to MaineDOT. MaineDOT thanks Governor Mills, the Appropriations Committee, and all policymakers who made that happen. This unprecedented action saved the state's transportation capital program by filling a Highway Fund revenue hole caused by pandemic-induce reductions in fuel tax revenue and by paying for extraordinary construction cost inflation that was exacerbated by the pandemic.

In addition, this past November, more than 70% of voters approved an annual \$100-million transportation bond, which will be used to match federal and other funds and support the capital programs of the first year (2022) of this plan.

Looking beyond this year, this plan is again built upon an ongoing General Fund support to match various types of federal funds to support our capital programs. Shown as the yellow in Figure 1, General Fund support totaling \$403 million is assumed over the three-year Work Plan period, representing about 13% of the total value of Work Plan items. The nature and extent of General Fund support is subject to policy review and could include a mix of General Fund transfers to MaineDOT, amounts available through the cascade, wholesale liquor revenue, and/or general obligation bonding.

4. Other Bonding

- a. <u>GARVEE Bonds</u>. This Work Plan also assumes the availability of about \$75 million in bond funds in Grant Anticipation Revenue (GARVEE) bonding allowed by the Federal Highway Administration. GARVEEs are revenue bonds repaid with future FHWA formula funds. Shown in orange in Figure 1, the \$75 million in proposed new GARVEE bond issuances represents about 2% of the total value of Work Plan items. Authorization for GARVEE bond issuances are typically included in biennial Highway Fund budgets. In accordance with the transportation debt policy set forth in 23 MRSA \$1604, this level of GARVEE use assures that no more than 15% of such future federal funds are used for debt service, and at least \$25 million in GARVEE capacity is reserved for emergency needs.
- c. <u>TransCap Revenue Bonds</u>. At this time, this Work Plan does not rely upon any new TransCap revenue bonds issued by the Maine Municipal Bond Bank pursuant to 30-A MRS §6006-G. Since 2008, as revenue streams have been dedicated to support bonding, there have been four TransCap Trust Fund revenue bond issuances with a face value of \$240 million and one refinancing. The current outstanding principal balance of all TransCap bonds is \$87 million.

5. State Multimodal Funding

Non-highway projects are funded through the Multimodal accounts in MaineDOT's Highway Fund budget. These accounts rely on funding from a variety of sources, including revenues from car rental taxes, aviation fuel taxes, island ferry service subsidies, rail taxes, rail leases, and Penobscot Narrows Observatory fees. This state multimodal funding is shown as the purple wedge in Figure 1. It totals about \$52 million over the three-year period of this plan and represents about 2% of the total value of the Work Plan items.

6. Municipal Matching Funds

This Work Plan is also based upon the anticipated receipt of about \$139 million from municipalities. Shown as the red wedge in Figure 1, this represents about 4% of the total value of Work Plan items. This funding is largely derived through agreements with municipalities, reflecting the local benefit of projects and activities in the Work Plan. This includes local funding for transit operations, local bicycle and pedestrian project funding, airports, and MaineDOT's popular Municipal Partnership Initiative (MPI). The MPI program is a voluntary, low-process program in which municipalities take the lead on projects. MaineDOT acts more like a funder and partner, providing high-level engineering guidance.

7. Other Funding Sources

This category captures less common, but important, funding from various sources, including from governmental agencies other than municipalities. This category includes funding from private shares including such significant projects as the Waterville to Yarmouth rail upgrades, Acadia Gateway Center, and the Saddleback Mountain Road. This category totals \$66 million over the three-year period of this plan and is shown as the maroon wedge in Figure 1. It represents about 2% of the total value of Work Plan items.

This also includes funding from private sources pledged pursuant to MaineDOT's Business Partnership Initiative (BPI). In a typical BPI project, the state contribution is capped at \$1 million, with the state share being one third of the total project cost. The remaining two thirds is typically split between a private business entity and a municipality.

8. Previously Programmed Funds

These funds represent amounts carried forward that were previously programmed, which is typical in a long-term capital program. Shown as the white hatched area in Figure 1, this represents 5% of the total value of Work Plan items. These amounts support projects and activities in multiple areas listed in the plan and include federal transit and aviation funding, state multimodal funding and bonding, and capital highway and bridge funding.

9. Adapting to Funding Uncertainty

As noted above, each of the sources of funds described requires assumptions and comes with risk from macroeconomic forces, pandemic realities, competing priorities, and non-appropriation. Even when funding seems certain, there are many factors that affect MaineDOT's ability to access that funding. As an example, as of the date of publication of this Work Plan, the federal BIL recently passed calls for significant increases to federal funding, but absent an appropriations bill, that funding is not yet flowing.

As this Work Plan is delivered, MaineDOT is ready to adapt to such changes. If construction bid prices come in lower than anticipated or new funding becomes available, we will have projects ready to go to supplement the plan as we did in 2020. Alternatively, if state or federal funding does not materialize as expected or prices are higher than anticipated, we will defer projects as we did in the spring of 2019.

In the end, MaineDOT will remain nimble so that we can put available funding to work as soon as prudently possible.

B. Uses of Funds

1. Principles and Processes

Uses of funds are determined by several factors including data-driven technical asset management principles, resource allocation principles arising from funding eligibility and system priorities, goals arising from long-term planning and asset management studies, community outreach and partnership initiatives, and project selection the input from experts on various MaineDOT committees. Each of these factors is described below.

a. Asset Management: Rational, Data-Driven, and Customer-Focused. MaineDOT has long used data-driven asset management strategies to allocate resources and prioritize projects. These strategies are set forth in MaineDOT's Transportation Asset Management Plan (TAMP) as well as in asset-specific MaineDOT documents including its Roads Report, Keeping Our Bridges Safe Report, Integrated Freight Strategy, Transit Asset Management Plan, Traffic and Mobility Plan, and Interstate Operating Plan. Federal performance targets and measurements also strengthen MaineDOT's existing performance-driven processes. Using objective data, funding requirements, and the committee process outlined in subsection c. below, MaineDOT allocates resources and selects projects to maximize customer value from each available dollar. Asset management at MaineDOT is a continuous loop of planning, delivery, and measurement, as illustrated in Figure 2 below.

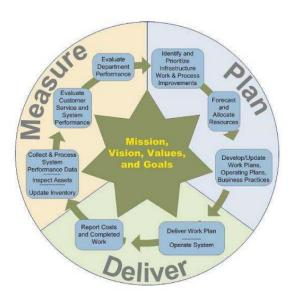


Figure 2

b. Resource Allocation Principles: Funding Eligibility and System Priorities. Restrictions on the use of federal and state eligibilities largely determine the funding available for each expenditure category in the Work Plan. For example, a specific amount is allocated by FHWA for the National Highway Performance Program and another amount for the Congestion Mitigation and Air Quality Program. Aviation funding provided by the FAA must be used for aviation. Funding provided by the FTA must be used for transit. There is limited flexibility in the use of different funding sources across programs. This largely determines how much funding there is for certain modes and for certain uses within modes.

Within these limitations, resources are first allocated to "must-do" uses such as debt service, federal compliance, winter plowing, and critical safety needs.

Bridges are always a high priority, due to safety concerns and the fact that the loss of a single bridge can shut down an entire corridor.

Light Capital Paving (LCP), a low-cost-per-mile program that keeps more than half of the 8,800 miles of roads under MaineDOT jurisdiction in serviceable condition, is also always a high priority. Funding for the LCP program is complicated by the fact that it relies on funding passing through the TransCap Trust Fund at the Maine Municipal Bond Bank and that use of bond funds for LCP is imprudent due to its short useful life (seven years).

Further, given the funding challenges at MaineDOT, using all federal funding by providing required state match must also be a high priority. Failure to deliver a project funded by a past competitive grant award jeopardizes the success of future awards.

c. <u>Long-term Planning and Asset Management Assessments</u>. At MaineDOT, numerous long-term planning and assessment management studies are underway that will guide us as we update our long-term goals.

- Long-Range Transportation Plan 2050 This plan will convey MaineDOT's vision for an integrated view of all modes of a statewide transportation system toward the goal of not only providing for safe and efficient travel throughout the state, but also enhancing economic opportunity and quality of life. This will serve as a synthesizing document that ties together the modally-specific plans to develop a unified vision for the state's transportation system.
- Roads Report 2022 This technical asset management analysis will assess the impact of
 recently established capital goals for highways for which MaineDOT is responsible; review
 conditions; set service levels; standardize cross section and treatment strategies consistent
 with the priority of the road; and determine resulting paving, rehabilitation and
 reconstruction funding needs.
- Keeping Our Bridges Safe 2022 This will be the third edition of a technical asset management report aimed at assessing the condition of our bridge inventory, recommending cost-effective management strategies, and determining bridge funding needs.
- Statewide Strategic Transit Plan This effort will update the Maine Strategic Transit Plan 2025 considering new developments and funding opportunities. In addition to the needs in more urban areas, MaineDOT is particularly interested in exploring new models and approaches for providing public transportation more efficiently and effectively in Maine's rural areas.
- Maine State Rail Plan This is a multi-year guide for focusing federal, state, and local
 investments on a rail system that supports the vision, goals, and objectives of this plan.
 New planning efforts will also include an analysis of the rail-to-trail or rail-with-trail
 conversions for certain state-owned rail assets that are currently dormant.
- Specific Regional Transit Studies Advocates for increased regional fixed-route intercity transit, especially in the form of passenger rail, have been pushing for service extensions. In response to this interest, MaineDOT is conducting two specific regional transit studies to better gauge demand, costs, and benefits.
 - O Portland and Lewiston/Auburn. MaineDOT will conduct an economic evaluation study for commuter and passenger train service between Portland and the Lewiston/Auburn area. The study builds upon data and next steps included in the Lewiston/Auburn Passenger Service Study published in May 2019. This evaluation will incorporate two of the alignments reviewed in the 2019 study and review potential station sites. The department will also conduct a high-level alternatives analysis for both rail corridors identified.
 - o Bangor Transit Propensity Study. MaineDOT will conduct a transit propensity study to assess the demand and viability for new or enhanced transit service,

including passenger rail, between the communities of Portland and Bangor. The study will include a review of relevant traffic counts, recent data from the United States Census Bureau, population figures, employment data, and all reasonably feasible corridors of service and primary trip generators that could significantly affect demand. The study report will include estimates of the propensity of transit service demand, an estimated range of the incremental growth in transit service demand, an estimated range of incremental growth in transit service, and cost estimates of capital required for operating new or enhanced transit services.

- Statewide Active Transportation Plan This first-ever plan will lay out a statewide vision and goals for active transportation (a.k.a. bicycle and pedestrian travel), assess current programs and practices, and identify implementable strategies. Additionally, this active transportation plan will review key corridors for potential trail-until-rail options and assess lower-priority highway corridors for potential shoulder enhancements.
- Statewide Aviation System Plan (Phase II) Phase I was completed earlier in 2021. Areas of focus for Phase II include maximizing investments to meet system needs, a method of prioritization for identified needs, development of meaningful and practical metrics to track condition and performance of the airport system, and recommendations for strategies to best leverage public investments to generate private investments and public policies that support a safe and efficient airport system.
- d. <u>Community Outreach and Partnership Initiatives</u>. MaineDOT works closely with other state agencies, counties, municipalities, regional and metropolitan planning organizations, tribal governments, and stakeholder groups in a collaborative and coordinated manner to address the transportation needs in communities across Maine. Sometimes these needs fall outside the scope of MaineDOT's essential asset management programs, which are properly focused on the need to support our economic competitiveness by maintaining the safe and reliable regional, statewide, and interstate movement of people and goods on our existing transportation system.

The more locally focused transportation needs can vary. They can be as basic as resurfacing a road or as transformative as revitalizing a village, reconstructing a highway to enhance economic vitality, building new bicycle and pedestrian facilities, or expanding or adjusting transit options. As these needs are identified by partner groups, MaineDOT looks to partner with affected communities to find solutions.

To make solutions more likely, MaineDOT has established a suite of partnership initiatives to help communities meet their needs. These include our Planning Partnership Initiative, Municipal Partnership Initiative, and Business Partnership Initiative.

This year, we are standing up a fourth partnership initiative to add to our suite of community-based programs: a Village Partnership Initiative. As noted above, MaineDOT has traditionally focused on rural highway mobility, mostly in areas with speed limits of at least 45 mph, thus making sure "you *can* get there from here." The Village Partnership Initiative will move beyond this traditional

and necessary function and focus on projects in lower-speed areas where people meet, walk, shop, and do business on a human scale. Our iconic New England villages are part of who we are, part of our brand, and a key part of our economy and quality of life. Simply put, the goal of the Village Partnership Initiative is to make sure that once you get there, the *there* is a place you want to be. In this way, these projects can be bigger than transportation; they can become placemaking.

Building on past successes in places like Naples, Bridgton, Hallowell, and Belgrade, this new community-based initiative will allow municipalities to make their village areas more walkable, bicycle-friendly, and business-friendly.

Subject to funding, the Village Partnership Initiative is designed to be available to all willing communities that have or can agree upon a local vision. Village projects can vary from small, spot improvements to large, once-in-a-lifetime investments if we can successfully partner to access federal discretionary funds. Working with other agencies, these communities should have access to broadband, as good internet connections are as important as physical connections are today.

We have adjusted all four of MaineDOT's community-based initiatives to provide our municipal partners with a seamless suite of programs to address concerns, build on a shared vision, and reimagine our communities.

e. <u>Project Selection Process</u>. For assets MaineDOT controls, like the state highway and bridge system, prioritization and selection of projects for the Work Plan is driven by MaineDOT staff committees: the Highway Committee, the Bridge Committee, the Multimodal Committee, the Safety and Mobility Committee, and the Management Team of the Bureau of Maintenance and Operations (M&O). These committees are comprised of staff from relevant disciplines and specializations. They include engineers and technicians with hundreds of years of cumulative experience.

The committees work throughout the year in conjunction with the Bureau of Planning to identify project candidates and prioritize them for potential inclusion in the Work Plan. Selection methodologies for these committees vary according to asset type and transportation mode, but the underlying asset management principles – managing the overall transportation system; using current, reliable data and rational scoring systems; and building in flexibility for unanticipated needs and developments – are common across all areas. In the fall of each calendar year, the committees review the last two years of the current Work Plan and make any needed adjustments in cost, schedule, and project scope. Once those adjustments are made, new projects are typically added for the third year of the Work Plan.

MaineDOT's Results and Information Office (RIO) coordinates the work of the individual program committees, the Bureau of Planning's public outreach efforts, and the MaineDOT Executive Team to assemble the work activities through the Program Development Division to produce a final Work Plan.

2. Breakdown of Uses of Funds

The strategies and processes described above result in the listing and description of individual projects and work activities in the Work Plan. Individual projects can be best found online by searching by municipality or by work type. As shown in Figure 3 and described below, activities in this Work Plan can be broken down into four high-level categories³: (a) capital work including highway and bridge capital projects and multimodal capital work, (b) operational activities including highway and bridge maintenance and operations and multimodal operations, (c) system management work, and (d) administration.

\$1,802M,57% \$424M, 13% SHighway and Bridge Capital Multimodal Capital Multimodal Operations System Management Administration

Work Plan Uses of Funds (3-Year) - 3.17B

Figure 3

a. Capital Work

This Work Plan includes more than \$2.2 billion in capital work. This represents about 70% of all MaineDOT activities. This focus on capital production distinguishes MaineDOT from most governmental agencies. This capital work consists of more than \$1.8 billion in highway and bridge projects and nearly \$424 million in multimodal capital projects. Capital projects are major improvement projects with defined beginning and ending dates. This work includes bridge

_

³ The categories of Uses of Funds for this Work Plan are based upon asset- and activity-based use categories in MaineDOT management systems and include all funding sources for three years. They are different from the Use of Funds pie chart categories provided with MaineDOT budget information, which include only amounts affected by the state budget system over two state fiscal years. Major differences between the two include FTA and FAA funds expended directly by agencies other than MaineDOT, amounts expended by municipalities, and capital funds carried forward from previous years.

replacements, highway construction and paving, acquisition of buses and ferries, sidewalk construction, and major improvements to airports. Most capital projects in this Work Plan have undergone or are currently undergoing engineering and will be constructed by private contractors selected through a competitive bidding process.

i. Highway and Bridge Capital Projects

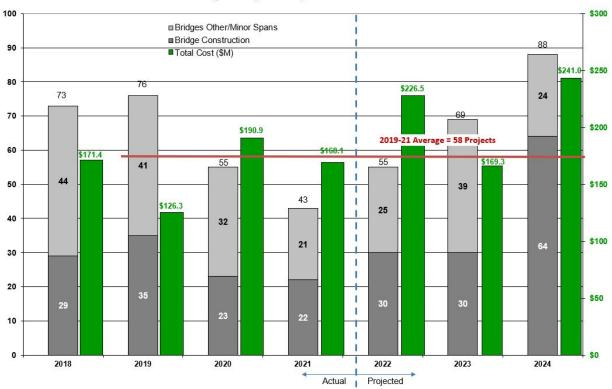
The largest and most heavily used component of Maine's transportation system is its 8,800-mile, state-jurisdiction highway network. Our need to invest in the preservation of the existing highway and bridge system is significant. This three-year Work Plan directs nearly \$1.8 billion to highway and bridge capital projects, including the following:

- 235 bridge projects estimated cost: \$631 million.
- 115 miles of highway construction and rehabilitation estimated cost: \$155 million.
- 353 highway safety and spot improvements estimated cost: \$237 million.
- 1,057 miles of preservation paving estimated cost: \$462 million.
- 2,162 miles of Light Capital Paving (LCP) estimated cost: \$111 million.

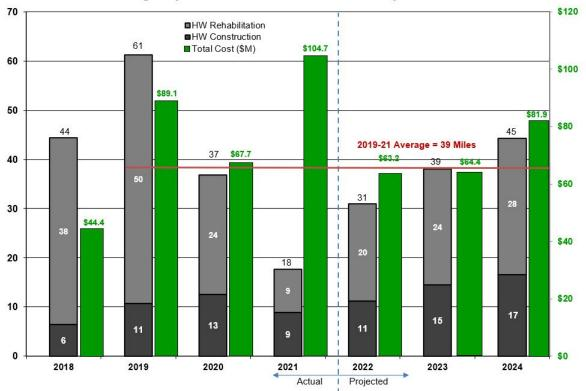
As noted above, MaineDOT manages more than half of the 8,800 miles of highway under its jurisdiction with the Light Capital Paving (LCP) program. It is our most visible and lowest-cost-per-mile program. As part of the ongoing quest to squeeze the most value from each exiting dollar, MaineDOT also reviewed the state's highway corridor priorities. This review and other policy changes have resulted in the need to do more than 700 miles per year for 2022 and 2023 and then hopefully settling in at 700 miles per year in the long term dependent on conditions, funding, winter severity, etc. Funding for LCP traditionally comes from cash resources, principally funds passing through the TransCap Trust Fund at the Maine Municipal Bond Bank after debt service reserve requirements are met. Bonding for LCP is generally considered imprudent due to its short useful life (seven years). This remains an ongoing challenge to meet the shortfall in cash resources to meet the LCP need every year.

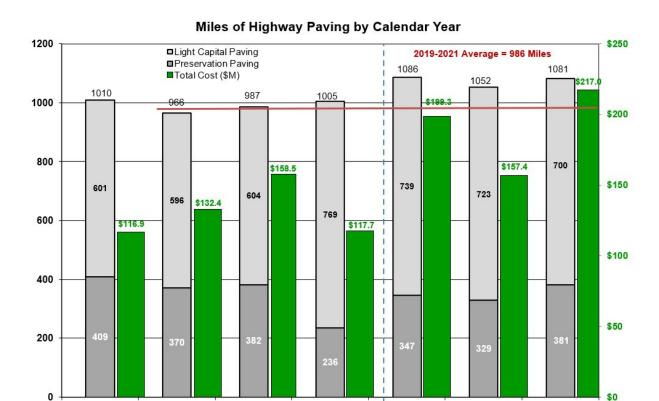
The bar charts that follow show the total cost of most highway and bridge capital projects in the Work Plan that are funded for construction, including the costs of construction, engineering, and right of way (property acquisition).

Bridge Projects by Calendar Year



Miles of Highway Construction and Rehabilitation by Calendar Year





ii. Multimodal Capital Work

2019

2020

2018

Multimodal capital work includes all other non-highway capital work. MaineDOT will invest \$424 million in multimodal capital projects in this Work Plan, including investments in the specific modes below.

2021

Actual

2022

Projected

2023

2024

<u>Aviation</u>. This Work Plan provides \$107 million for aviation capital needs statewide. Projects include runway and taxiway reconstruction, safety improvements and devices, and other enhancements to improve airport access and support economic development.

<u>Transit</u>. This Work Plan funds \$81 million in transit capital needs. These funds provide support to Maine's 22 regional and local transit providers, which own and operate more than 400 transit vehicles. MaineDOT oversees procurement and management of the state transit fleet and ensures compliance with federal requirements and continued eligibility for federal funding.

<u>Passenger Rail</u>. This Work Plan includes \$3.9 million of state match for the Wells Siding Project being developed by the Northern New England Passenger Rail Authority (NNEPRA) as well as funding for feasibility and design of the Portland Transportation Center.

<u>Ferries</u>. This Work Plan provides about \$30.9 million for the Maine State Ferry Service (MSFS) and Casco Bay Island Transit District (CBITD) capital projects, including funding for ferry rehabilitation and infrastructure improvements at various locations.

<u>Ports and Other Marine Investments</u>. This Work Plan includes \$51.4 million in funding for marine freight investments and other improvements to public marine facilities. Of this total, \$16.5 million for the Boating Infrastructure Grant (BIG) and Small Harbor Improvement Program (SHIP) is planned for projects to make waterfront improvements in coastal communities, leveraging local and private funds.

<u>Freight Rail</u>. This Work Plan provides \$114 million in freight rail capital funding. The investments will include operational improvements on state-owned rail lines, improvements at railroad crossings, and improvements to critical rail bridges and other rail line capital projects. Included in that total is \$10.5 million for the Industrial Rail Access Program (IRAP), which leverages private funding.

<u>Active Transportation Capital Projects</u>. This Work Plan includes \$38.5 million in funding for active transportation projects over a three-year period. Projects and initiatives include sidewalk construction, active transportation shared facilities, crossing improvements, and active transportation safety improvements.

b. Operations Work

Operational activities at MaineDOT, including administration, can be broken down into highway and bridge maintenance and operations, multimodal maintenance and operations, and department operations.

i. Highway and Bridge Maintenance and Operations

Maintenance and operation of Maine's extensive highway and bridge system – a subset of the Statewide Operations listings – accounts for a large portion of MaineDOT's overall work activities. This work is essential to the movement of people and goods and to the health of the Maine economy. It is also an essential and cost-effective means of protecting the state highway and bridge system. From year to year, and within CY2022, actual expenditures for this work will depend on the constantly changing condition of the transportation system and, importantly, on weather. For those reasons, overall expenditures for routine maintenance and operation of the highway and bridge system are shown in the Work Plan as approximate, annual budget figures. Highway and bridge maintenance and operations work accounts for \$535 million in this Work Plan, while three-year annual averages for major maintenance and operations work include:

- \$10.3 million in bridge and structural maintenance.
- \$5.2 million in bridge and other infrastructure inspections and inventory.
- \$15.5 million in custodial maintenance.
- \$22.4 million in drainage maintenance.
- \$6.6 million in operational and safety maintenance.
- \$9.9 million in surface and base maintenance.
- \$46.4 million in winter maintenance.

ii. Multimodal Operations

Multimodal operations cover maintenance and operations of all non-highway infrastructure, including transit, passenger rail, ferry, and aviation operations. MaineDOT has included \$211 million for multimodal operations in this Work Plan.

<u>Transit Operations.</u> Maine's 22 transit providers provide coordinated service to users within and between communities around the state. Transit operations work items include transit planning, administration, and operating support for these services. This Work Plan provides \$133 million for transit operations.

<u>Passenger Rail Operations</u>. The Northern New England Passenger Rail Authority (NNEPRA) manages the *Downeaster* passenger rail service, which runs five trains per day from Brunswick to Boston. This Work Plan provides \$13 million annually for these passenger rail operations, which help provide greater connectivity between Mid-Coast Maine and the Greater Boston area.

<u>Ferry Service Operations</u>. The Maine State Ferry Service (MSFS) connects Islesboro, North Haven, Swan's Island, Vinalhaven, Frenchboro, and Matinicus with the mainland. This Work Plan provides \$37.5 million for MSFS operations.

<u>Aviation Operations</u>. This Work Plan provides \$5.6 million for statewide aviation operations, including \$1.92 million for operations at one of the two state-owned airports: the Augusta State Airport.

c. System Management Work

System management is necessary to achieve the mission of the department for the entire multimodal transportation system. These activities include continuously monitoring the performance and condition of transportation assets, making sure the projects and scopes selected are the right ones. System management also involves ensuring that we are meeting customer expectations and system needs while meeting compliance requirements and doing so within available resources. This work includes asset management, planning, environmental work, compliance, and safety efforts. The value of such work in this Work Plan totals \$100 million, or 3% of the total value of Work Plan items.

d. Administration

Administration includes executive functions, finance and administration, human resources, most non-crew training, legal, information technology, federal compliance activities, and other traditional administrative activities needed to support any large and complex organization. The value of such work in this Work Plan totals \$95 million – less than 3% of the total value of Work Plan items.

Annually recurring work items for various MaineDOT work units that perform system management and administration work appear as three annual listings. These and other activities are provided in the Statewide Operations tab.

C. Unmet Need: A Time to Reassess

Providing safe and reliable transportation in Maine will always be a big challenge for several reasons: Maine's large land area, its relatively low and widely dispersed population, its geology and weather that – while beautiful – result in an expansive multimodal transportation system that is a challenge to manage. All this means that transportation needs will always exceed available funding.

That being so, a seemingly simple question is "How much is the unmet funding need for transportation in Maine?" As explained below, the answer to that question is not simple, especially this year.

The last time the question of unmet need was seriously analyzed was in March of 2020, just before the pandemic impacts struck the nation. At that time, which seems much longer than 22 months ago, the bipartisan Blue Ribbon Commission to Study and Recommend Funding Solutions for the State's Transportation Systems (BRC) found that Maine's unmet capital transportation need was about \$232 million per year. That figure was calculated using estimated 2019 construction costs and after assuming ongoing General Fund support of \$100 million per year would continue – usually in the form of general obligation bonding. If that support did not exist, the unmet need as found by the BRC would be about \$330 million *per year* (https://legislature.maine.gov/doc/4091).

To update an unmet funding need in any policy area, one needs to be able to responsibly estimate at least three basic variables: goals, costs, and available funding. Simply put, one needs to know what one is trying to achieve, what achieving those goals costs, and what funding is available. A review of each of these three variables regarding transportation shows that they are all very much in flux right now, making this an especially difficult time to speak with specificity.

Goals from Long-term Planning. First, transportation goals in Maine are appropriately under review. On the federal level, policy changes and funding for new programs mean we need to adjust to make sure Maine is securing its fair share of available federal funding. Federal and state laws and other policy factors require that we undertake a long-term review of our transportation system and customer needs to establish long-term goals. As summarized in section B(1)(c) above, MaineDOT is currently leading numerous high-level, long-term planning and asset management studies that will guide an update of long-term transportation goals. These assessments are slated to be complete by the end of this year.

A myriad of transportation goals that affect funding will result from these planning and asset management efforts. By way of example only, goals could arise regarding the rate of Priority 3 highway rehabilitation, the number of village projects to undertake each year, and the rate of EV charging station installation.

In addition, other non-transportation policy goals can have a dramatic impact on unmet need. For example, as noted above, if policymakers wanted to rely less on bonding to support MaineDOT

capital programs, the unmet need could increase by up to \$100 million per year. Policy goals are bounded only by a policymaker's imagination. The point is that all of this is necessary to determine the goals that define the need.

Costs. After determining goals, the next step in determining an unmet funding need is to estimate the cost of meeting them. Unfortunately, that is another moving target. As noted above, Maine and the nation have been experiencing a superheated construction bidding environment in recent years. The cost of materials has skyrocketed, and Maine contractors – like contractors across the country – continue to struggle to attract construction workers. In Maine, over three years, major paving treatments have increased by more than 40% and bridge costs have increased by 33%. Just applying a 20% adjustment from the 2019 estimate of the BRC referenced above would yield an additional unmet need amount of at least \$130 million.

Whether this steep climb in construction prices will continue to moderate is unknown. Most economists think things will settle out eventually, possibly before the end of this year. Therefore, that would be a better time to try to estimate what it will cost to meet our goals.

<u>Available Resources</u>. Once we estimate an overall funding need for transportation, we then must subtract the estimated amount of funding that we reasonably expect to receive. Again, this is a tough time to make that calculation.

On the federal front, as noted in section A(2) above, we can estimate the increase in the amount of reliable formula funds per year (\$66 million), but that won't be enough to make up for the loss of buying power. More importantly, the expanded and new discretionary grant programs may provide significant influx of transportation funding – perhaps more than \$100 million every year. However, as noted above, we cannot reasonably estimate that right now, as eligibility and award criteria and related policy surrounding these grant programs are still being defined, a process that will take months or longer.

Moreover, we need to remember that more federal funding does not mean less need for state funding in most cases. In fact, because federal funding almost always requires a state match, the need for state funding will likely increase. Although that may seem counterintuitive, recall that each additional state dollar may bring in four federal dollars, which make it a very sound transportation investment. Again, it looks like we will know much more by the end of 2022.

So, what is the answer to the question posed earlier: *How much is the unmet funding need for transportation in Maine*? The reasoned answer is that because the variables of goals, costs, and available funding are all in flux, the question cannot be answered with a precise dollar amount right now. However, we do know that the new federal BIL, although potentially very helpful, certainly will not eliminate the need for ongoing state support for transportation; in fact, it could increase that need. We also know that every dollar we spend on transportation in Maine affects the safety, economic opportunity, and quality of life of Maine people in very tangible ways. Infrastructure funding ensures that people can reliably get to and from work and that children can get safely to and from school. The package on your doorstep at the end of the day was on several

trucks, likely a ship, and perhaps a plane. Transportation connects all of us and everything we do, and the money invested in transportation provides benefits that are tangible and immediate.

By next year, the fog currently surrounding these variables should clear, and we expect to be able to provide a better estimate of unmet need. In the meantime, the 1,700 dedicated teammates at MaineDOT will continue to fulfill our mission of supporting economic opportunity and quality of life by responsibly providing our customers the safest and most reliable transportation system possible, given available resources.

Reading the Work Plan

The *Work Plan* describes *all* projects and activities of the department. Listings in the *Work Plan* include projects and activities planned for Calendar Years (CYs) 2022, 2023 and 2024. CY 2022 projects that are not listed as PE-only will proceed as indicated in 2022, unless something unforeseen occurs. The timing of CY 2023 and 2024 projects are flexible to changing needs, and schedules may change in next year's *Work Plan*. *CY 2023 and 2024 capital projects (represented as 2023/24) are typically in some stage of pre-construction development and projected to begin sometime in 2023 or 2024, so long as the funding assumptions in the *Work Plan* unfold as anticipated.

Work Included in the Work Plan

The Work Plan inludes all work for the department, including capital projects, maintenance and operations activities, and administrative efforts. Specifically, it includes such projects as Planning and Feasibility Studies, PE-Only projects, capital efforts that have not yet advertised and should advertise within the timeframe of the Work Plan, administration activities and most maintenance and operations activities that will occur within the three-year timeframe of the Work Plan. Specific details about each of these types of projects or efforts may be found in the Work Plan Terms and Definitions.

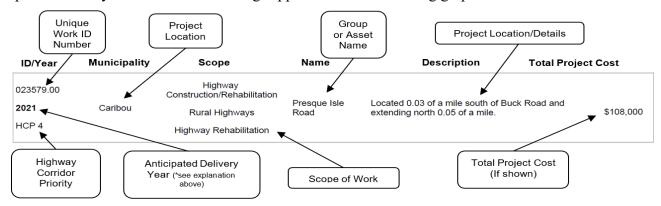
What's Not Included in the Work Plan

The *Work Plan* does not include projects, activities or efforts that will advertise or have already advertised prior to CY 2022 of the *Work Plan*. Thus, some projects that are currently ongoing are not listed in this *Work Plan*, but may be listed in prior publications.

Work Plan Tabs

- The **County Tabs** contain location-specific lists sorted alphabetically by County. Projects and activities are ordered alphabetically by locality. Those located across municipal boundaries are shown in an anchor community only, to avoid duplication.
- The **Statewide Capital Programs** tab includes capital work items that are not tied to a specific location.
- The **Statewide Operations** tab describes all other department operations and administrative activities, both internal to MaineDOT and in partnership with other agencies.

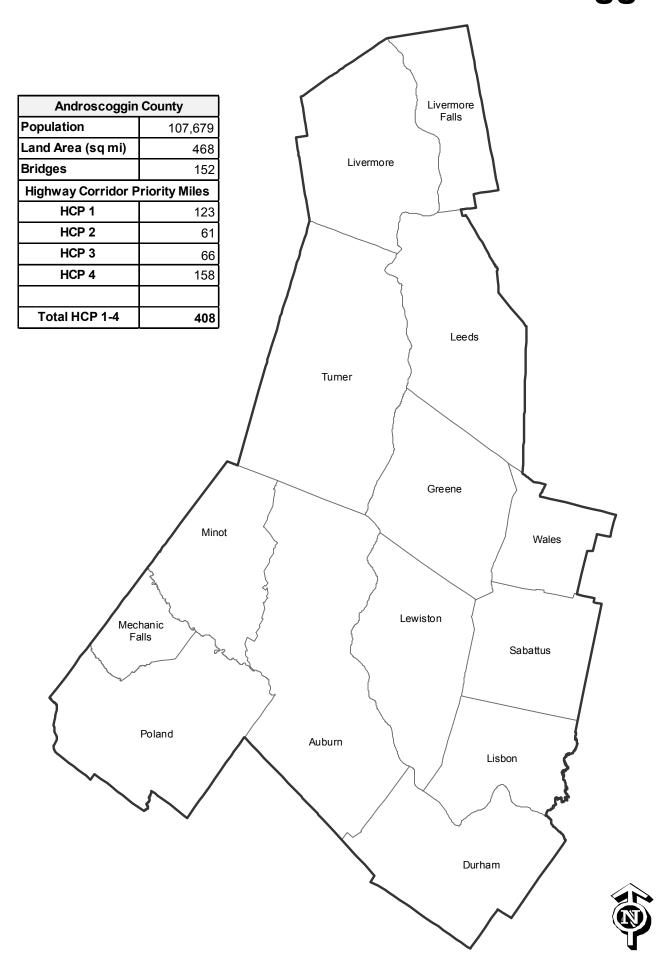
The Statewide Capital Programs and Statewide Operations lists are displayed similarly to the location-specific County lists. Work item listings appear as in the following graphic:



Tips on Using This Work Plan

This Work Plan is published on the MaineDOT website in printable and searchable formats. Visit http://maine.gov/mdot/workplan/search/ for more information. In addition to work scheduled for the next three years, the Work Plan web page also provides municipality-specific reports including a summary of the highway maintenance work completed in the preceding year, current Local Road Assistance Program (LRAP) payments, and recently completed capital projects. There is also a link to MaineDOT's interactive MapViewer which includes Highway Corridor Priority (HCP) designations and other features on Maine's transportation system.

Androscoggin



Androscoggir ID/Year	n Municipality	Scope	Name	Description To	tal Project Cost
002153.22 2022	Auburn	Policy, Planning and Research Planning MPO Program Management	ATRC Planning	Androscoggin Transportation Resource Center (ATRC) Unified Planning Work Program: Federally mandated program associated with Maine's U.S. Census-define metropolitan planning area in the Greater Lewiston-Auburn region. Years 2022-2023.	ed \$771,000
002153.24 2024	Auburn	Policy, Planning and Research Planning MPO Program Management	ATRC Planning	Androscoggin Transportation Resource Center (ATRC) Unified Planning Work Program: Federally mandated program associated with Maine's U.S. Census-define metropolitan planning area in the Greater Lewiston-Auburn region. Years 2024-2025.	
014845.22 2022	Auburn	Policy, Planning and Research Planning Statewide Program Development	AVCOG RPO Support	Androscoggin Valley Council of Governmen (AVCOG) Regional Planning Organization support.	ts \$12,500
014845.23 2023	Auburn	Policy, Planning and Research Planning Statewide Program Development	AVCOG RPO Support	Androscoggin Valley Council of Governmen (AVCOG) Regional Planning Organization support.	ts \$12,500
014845.24 2024	Auburn	Policy, Planning and Research Planning Statewide Program Development	AVCOG RPO Support	Androscoggin Valley Council of Governmen (AVCOG) Regional Planning Organization support.	sts \$12,500
018651.00 2022 HCP 1	Auburn	Highway Construction/Rehabilitation Urban Highways Intersection Reconstruction	Route 136/Broad Street	Beginning 0.01 of a mile north of Mill Street and extending southeast 0.13 of a mile to Broad Street, and continuing on Broad Stre for 0.06 of a mile. ATRC Sponsored.	
018658.00 2022 HCP 1, 2, 3	Auburn	Highway Safety and Spot Improvements Urban Highways Intersection Improvements W/ Signal	Various Locations	Fiber optic interconnect, vehicle detection, signal upgrades, and ADA improvements at selected intersections. ATRC Sponsored.	\$791,000
018684.05 2023	Auburn	Policy, Planning and Research Airport - General Planning Studies	Auburn-Lewiston Municipal Airport	Safety and infrastructure improvements that may include a master plan update and obstruction analysis.	t \$309,000
020642.22 2022	Auburn	System Operations by Others Transit - General Administrative Assistance	Urban Transit Planning	FTA Section 5307 for urban transit planning Androscoggin Valley Council of Governmen (AVCOG).	
020645.22 2022	Auburn	System Operations by Others Transit - General Operating Assistance	Urban Transit ADA Operations	FTA Section 5307 for ADA Operating - Citylink Bus.	\$89,000

ID/Year	Municipality	Scope	Name	Description	Total Project Cost
022384.00 2022 HCP 3	Auburn	Highway Construction/Rehabilitation Urban Highways Intersection Reconstruction	Hotel Road	Beginning at East Hardscrabble Road an extending north 0.50 of a mile to Lewistor Junction Road. ATRC Sponsored.	
022721.22 2022	Auburn	System Operations by Others Transit - General Operating Assistance	Urban Transit Operations	FTA Section 5307 for Operating Assistan Citylink.	ce - \$730,000
022759.22 2022	Auburn	Transit Service Area Transit - General Capital-Eligible Maintenance	Urban Transit Capital	FTA Section 5307 for Capital Assistance Citylink.	- \$349,000
023340.22 2022	Auburn	System Operations by Others Transit - General Administrative Assistance	Urban Transit Planning	Androscoggin Transportation Resource Center (ATRC), Federal Transit Administration §5303 for metropolitan planning, Fiscal Year 2022. Funds are transferred to FHWA.	\$94,000
023384.21 2022	Auburn	Transit Service Area Transit - General Capital Equipment Purchase	Urban Transit Capital	Transit Capital Assistance for the Lewiston/Auburn, Federal Transit Administration §5339 for small urban area transit.	a \$159,000
023384.22 2022	Auburn	Transit Service Area Transit - General Capital Equipment Purchase	Urban Transit Capital	Transit Capital Assistance for the Lewiston/Auburn, Federal Transit Administration §5339 for small urban area transit, Fiscal Year 2022.	a \$159,000
024625.00 2022	Auburn	Transit Service Area Transit - General Capital Equipment Purchase	Rural Transit Capital	Western Maine Transportation Systems capital for new route. CMAQ - FTA Trans	fer. \$150,000
024627.00 2022	Auburn	Transit Service Area Transit - General Capital Equipment Purchase	Rural Transit Capital	Western Maine Transportation Systems capital for new route. CMAQ - FTA Trans	fer. \$150,000
024631.00 2022	Auburn	System Operations by Others Transit - General Operating Assistance	Rural Transit Operations	Western Maine Transportation Systems starting a new route. CMAQ - FTA Transf	er. \$620,000
024633.00 2022	Auburn	System Operations by Others Transit - General Operating Assistance	Rural Transit Operations	Western Maine Transportation Systems starting a new route. CMAQ - FTA Transf	er. \$620,000

ID/Year	Municipality	Scope	Name	Description T	otal Project Cost
024651.11 2022	Auburn	System Operations by Others Transit - General Operating Assistance	Rural Transit Admin/ Operations	Transit Administrative and Operating Assistance for Federal Transit Administrati §5311 for statewide non-urbanized transit. ME-2020-027.	
024693.00 2023	Auburn	Policy, Planning and Research Transit - General Planning Studies	Urban Transit Planning	Androscoggin Transportation Resource Center (ATRC), Federal Transit Administration §5303 for metropolitan planning, Fiscal Year 2023. Funds are transferred to FHWA.	\$100,000
024961.00 2022 HCP 1	Auburn	Highway Paving Light Capital Paving	Kittyhawk Avenue	Beginning at Lewiston Junction Road and extending southeast 1.91 miles to Route 2	02.
024961.00 2022 HCP 2	Auburn	Highway Paving Light Capital Paving	Turner Street	Beginning 0.06 of a mile north of Plummer Street and extending south 0.13 of a mile.	
024961.00 2022 HCP 2	Auburn	Highway Paving Light Capital Paving	Turner Street	Beginning at Route 4 and extending north 1.19 miles.	
024961.00 2022 HCP 3, 4	Auburn	Highway Paving Light Capital Paving	Hotel Road	Beginning 0.33 of a mile south of Youngs Corner Road and extending north 0.93 of a mile to Whitman Spring Road.	à
024961.00 2022 HCP 4	Auburn	Highway Paving Light Capital Paving	Lake Shore Drive	Beginning 0.14 of a mile east of North Auburn Road and extending east 2.56 mile to Route 4.	es
024961.00 2022 HCP 4	Auburn	Highway Paving Light Capital Paving	Lake Street	Beginning 0.34 of a mile northwest of Colonial Way and extending northwest 0.6 of a mile to Hotel Road.	3
024961.00 2022 HCP 4	Auburn	Highway Paving Light Capital Paving	Lewiston Junction Road	Beginning at Aviation Avenue and extending northeast 1.02 miles to Hotel Road.	ng
025125.00 2023/24 HCP 1	Auburn	Highway Paving Urban Highways Mill And Fill	Route 202	Route 202:Beginning 0.07 of a mile north of Little Androscoggin River Bridge and extending north 1.15 miles. Route 202S: Beginning at Minot Avenue and extending south 2.55 miles to 0.05 of a mile south of Chase Street. Includes crossovers and ramps.	of

ID/Year	Municipality	Scope	Name	Description T	otal Project Cost
025227.00 2023	Auburn	System Operations by Others Transit - General Operating Assistance	Rural Transit Admin/ Operations	Transit Administrative and Operating Assistance for Federal Transit Administrat §5311 for non-urbanized transit. Western Maine Transportation Services (WMTS).	ion \$2,430,000
025391.00 2023/24 HCP 2	Auburn	Highway Safety and Spot Improvements Rural Highways Large Culvert Replacement	Route 202	Large culvert (#135116) located 0.19 of a mile north of Eastman Lane.	\$400,000
025551.00 2023/24	Auburn	Transit Service Area Transit - General Capital Equipment Purchase	Urban Transit Capital	FTA Section 5339 Capital Assistance - Lewiston/Auburn	\$300,000
025595.00 2023/24	Auburn	Transit Service Area Transit - General Capital-Eligible Maintenance	Urban Transit Capital	FTA Section 5307 for Capital Assistance - Citylink.	\$350,000
025597.00 2024	Auburn	System Operations by Others Transit - General Administrative Assistance	Urban Transit Planning	FTA Section 5307 for urban transit plannin Androscoggin Valley Council of Governme (AVCOG).	
025599.00 2024	Auburn	System Operations by Others Transit - General Operating Assistance	Urban Transit ADA Operating	FTA Section 5307 for ADA Operating - Citylink Bus.	\$91,000
025601.00 2024	Auburn	System Operations by Others Transit - General Operating Assistance	Urban Transit Operating	FTA Section 5307 for Operating Assistanc Citylink.	ee - \$732,000
026270.00 2023/24 HCP 1	Auburn	Highway Paving Urban Highways Mill And Fill	Route 202	Beginning 0.01 of a mile south of Elm Stre and extending northeast 0.71 of a mile.	et
026274.00 2023/24 HCP 1	Auburn	Highway Paving Rural Highways Mill And Fill	Route 4	Beginning at Turner Street and extending north 1.33 miles. Including both lanes of a divided highway for 0.23 of a mile.	
026276.00 2023/24 HCP 1	Auburn	Highway Paving Rural Highways Mill And Fill	Route 4	Beginning at the Veterans Memorial Bridge and extending north 1.43 miles. Includes 0.22 of a mile on the Center Street southbound lane.	9

D/Year	Municipality	Scope	Name	Description To	tal Project Cost
WR 43432 2022 HCP 1	Auburn	Bridge and Structural Maintenance	Main Street	Replacing wearing surface and sidewalks o Iron Bridge (#3895) in Auburn which carries Main Street over Little Androscoggin River. Located 210 feet north of Route 136.	
024699.00 2023/24	Auburn, Lewiston	Transit Service Area Transit - General Capital-Eligible Maintenance	Urban Transit Capital	Transit Capital Assistance (preventive maintenance) for AVCOG, Citylink, Federal Transit Administration §5307 for urbanized area transit.	\$155,000
024701.00 2023	Auburn, Lewiston	Policy, Planning and Research Transit - General Planning Studies	Urban Transit Planning	Transit Planning Assistance for AVCOG, Federal Transit Administration §5307 for urbanized area transit.	\$88,000
024703.00 2023	Auburn, Lewiston	System Operations by Others Transit - General Operating Assistance	Urban Transit Operations	Transit ADA Operating Assistance for AVCOG, Citylink, Federal Transit Administration §5307 for urbanized area transit.	\$91,000
024707.00 2023	Auburn, Lewiston	System Operations by Others Transit - General Operating Assistance	Urban Transit Operations	Transit Operating Assistance for AVCOG, Citylink, Federal Transit Administration §530 for urbanized area transit.	⁰⁷ \$732,000
024737.00 2023/24	Auburn, Lewiston	Transit Service Area Transit - General Capital Equipment Purchase	Urban Transit Capital	FTA Section 5339 Capital Assistance - Lewiston/Auburn.	\$159,000
025761.00 2022	Auburn, Lewiston	Highway Paving Urban Highways Ultra-Thin Bonded Wearing Course	Russell Street/VMB	Beginning at Turner Street and extending southeast 2.63 miles, including bridges (#6260, #6331, #6383, #6384, #6385, #137 and various ramps.	0)
025759.00 2022 HCP 1, 2	Auburn, New Gloucester	Highway Paving Rural Highways Ultra-Thin Bonded Wearing Course	Route 202/202S	Beginning 0.20 of a mile south of the Aubur town line and extending north 3.78 miles. Continuing 0.02 of a mile south of Chasse Street and extending south 2.16 miles.	n
025979.00 2022	Auburn, Portland	Policy, Planning and Research Railroad - General Feasibility Studies	Berlin Subdivision	Public advisory process for future use of the rail corridor between Portland and Auburn.	\$50,000
023657.00 2022 HCP 4	Durham	Highway-Bridges Bridge Replacement	Route 125	Tracy Brook Bridge (#2852) over Meadow Brook. Located 0.17 of a mile east of Brickyard Hill Road.	\$3,440,000

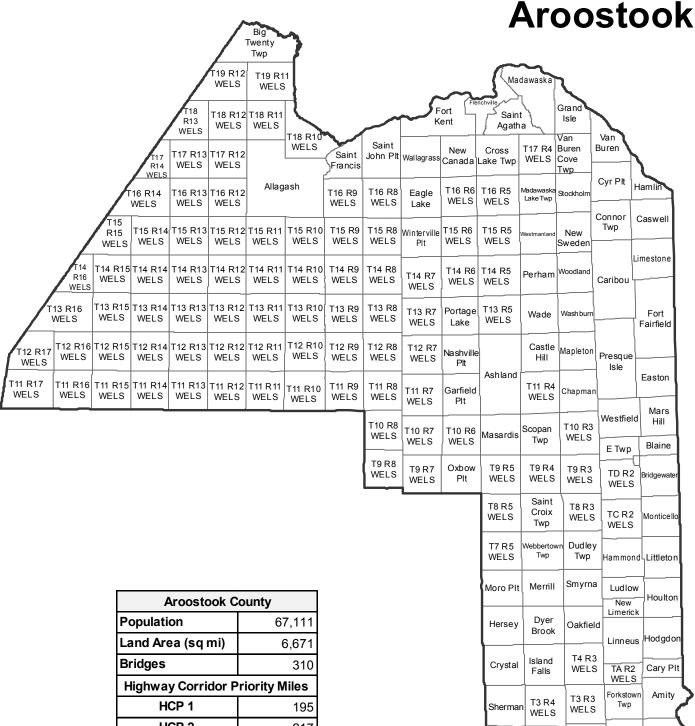
ID/Year	Municipality	Scope	Name	Description To	otal Project Cost
024351.00		Highway Safety and Spot Improvements		Installation of intersection Conflict Warning	
2022	Durham	Rural Highways	Route 9	System. Located at the intersection of Rou	
HCP 4		Intersection Improvements W/O Signal		9, Swamp Road, and Plummer Mill Road.	
024969.00		Highway Paving		Beginning 0.15 of a mile south of Baldwin I	Jill
2022	Fayette, Livermore Falls		Route 17	Road and extending west 6.33 miles to Ro	
HCP 4		Light Capital Paving		133.	
024287.00		Highway Safety and Spot Improvements		Lorgo subject (#770000) located 0.94 of a	
2023/24	Greene	Rural Highways	Sawyer Road	Large culvert (#779960) located 0.81 of a mile north of Barnard Cove Drive.	\$682,000
HCP 4		Large Culvert Replacement			
025475.00		Highway Safety and Spot Improvements			
2023/24	Greene	Rural Highways	Sawyer Road	Large culvert (#47417) located 0.26 of a m west of Wilkins Road.	ile \$590,000
HCP 4		Large Culvert Replacement		west of wilkins road.	ψ030,000
026420.00 2023/24	Jay, Livermore Falls	Highway Safety and Spot Improvements Rural Highways	Route 133	Beginning at the intersection of Route 17 a Depot Street and extending north 0.60 of a	
HCP 3	1 4115	Drainage Improvements		mile to Jewell Street.	ψ. σσ,σσσ
026166.00		Highway-Bridges		Stinchfield Bridge (#5002) over Dead River	•
2022 HCP 4	Leeds	Bridge Improvements - PE Only	Route 106	Located 0.72 of a mile north of Ridge Road	
025727.00		Highway Paving			
2022	Leeds, Wayne	Rural Highways	Route 219	Beginning 0.11 of a mile east of North Roa	
HCP 3	,	Highway Cyclical Pavement Resurfacing		and extending east 3.83 miles to Route 133	3.
018656.01		Highway Safety and Spot Improvements			
2022	Lewiston	Urban Highways	Various Locations	Fiber optic interconnect, vehicle detection, signal upgrades, and ADA improvements a	it ton
HCP 1		Intersection Improvements W/ Signal		selected intersections. ATRC Sponsored.	¹¹ \$895,000
022388.00		Highway Safety and Spot Improvements			
2022	Lewiston	Urban Highways	East Avenue	Beginning at Fairlawn Avenue and extending southwest 0.59 of a mile to Tampa Street.	ng \$330,000
HCP 1, 4		Highway Improvement - PE Only		ATRC Sponsored.	φυου,υυυ
023667.10		Highway Safety and Spot			
2023/24	Lewiston	•	Route 126	Beginning 0.01 of a mile east of Route 11	\$755,000
HCP 1		Urban Highways Safety Improvements		and extending east 2.09 miles.	ψ1 33,000

ID/Year	Municipality	Scope	Name	Description 1	Total Project Cost
023669.00 2023/24 HCP 1, 2	Lewiston	Highway Paving Rural Highways Mill And Fill	Route 202	Beginning 0.03 of a mile east of the Auburtown line and extending northeast 1.44 mito Pettingill Street. ATRC Sponsored.	
023669.10 2023/24 HCP 2	Lewiston	Highway Paving Urban Highways Mill And Fill	Route 202	Beginning at Pettingill Street and extending north 0.22 of a mile.	ıg
024641.14 2022 HCP 2	Lewiston	Highway Paving Urban Highways Mill And Fill	Alfred Plourde Parkway	Municipal Partnership Initiative Program. Beginning at Pleasant Street and extendir southwest 0.23 of a mile.	ng
024641.15 2022 HCP 1	Lewiston	Highway Paving Urban Highways Mill And Fill	Route 126	Municipal Partnership Initiative Program. Beginning at Golden Road and extending northeast 1.56 miles.	
025439.00 2023/24	Lewiston	Highway Safety and Spot Improvements Urban Highways Install Or Replace Traffic Signals	Traffic Signals	Pilot project for signal operations.	\$41,000
025621.00 2023/24 HCP 1, 2	Lewiston	Bicycle/Pedestrian On-Road Sidewalk/Trail Safety Improvements	Route 126/Route 202	Pedestrian safety improvements to three priority crosswalk locations on Main and Sabattus Streets to include ADA accommodations, high visibility treatments and RRFBs.	\$322,000
025623.00 2022	Lewiston	Communication and Outreach Bicycle/Pedestrian - General Public Education And Outreach	Five Corners	Minor crossing improvements plus community outreach and education to mic school students to improve pedestrian conditions around the "Five Corners" Intersection.	ddle \$20,000
025973.00 2023/24	Lewiston	Highway Safety and Spot Improvements Urban Highways Highway Improvement	ATRC Allocation	Reserved, partial construction funding for East Avenue. Androscoggin Transportation Resource Center (ARTC) Capital Improvement funding.	
026146.00 2024	Lewiston	Highway System Operations Highways - General System Operations	Various Locations	Pilot project for Traffic Signal Operations.	\$81,000
026318.00 2022 HCP 2	Lewiston	Bicycle/Pedestrian On-Road Sidewalk/Trail Safety Improvements	Route 202	Installation of a new high visibility pedestr crossing. Beginning at Bearce Avenue an extending north 0.25 of a mile to Montello Street.	d

ID/Year	Municipality	Scope	Name	Description To	tal Project Cost
026320.00 2023/24 HCP 1	Lewiston	Bicycle/Pedestrian On-Road Sidewalk/Trail Safety Improvements	Route 196	Installation of stamped concrete crosswalk ADA upgrades, high visibility markings and signage.	
026322.00 2023/24 HCP 1, 3, 4	Lewiston	Bicycle/Pedestrian On-Road Sidewalk/Trail Safety Improvements	Webster Street/Central Avenue/Ash Street/Route 126	Located at the intersection of Sabattus Street, Webster Street, Central Avenue, an Ash Street.	d \$100,000
020290.00 2022 HCP 3, 4	Lisbon	Highway Safety and Spot Improvements Urban Highways Highway Improvement - PE Only	Route 125	Beginning at Huston Street and extending north 0.97 of a mile to 0.19 of a mile south Burrough Road. ATRC Sponsored.	of \$300,000
025389.00 2023/24 HCP 1	Lisbon	Highway Safety and Spot Improvements Rural Highways Drainage Improvements	Route 196	Beginning at Bowdoin Street and extending west 0.27 of a mile to Route 9.	\$680,000
025725.00 2022 HCP 3	Litchfield, Monmouth, Wales	Highway Paving Rural Highways Highway Cyclical Pavement Resurfacing	Route 9	Beginning at the Sabattus town line and extending north 7.54 miles.	
022643.00 2023/24 HCP 2, 4	Livermore Falls	Highway Safety and Spot Improvements Rural Highways Highway Improvement	Route 17	Beginning at the intersection of Route 133 and Route 17 and extending north 1.11 mil to Route 4. Project funding is contingent or Congressionally Designated Spending approval.	
025127.00 2023/24 HCP 2	Livermore Falls	Highway Paving Rural Highways 1 1/4" Overlay	Route 133	Beginning at the Wayne town line and extending north 6.97 miles.	
026428.00 2023/24 HCP 2	Mechanic Falls	Highway Safety and Spot Improvements Rural Highways Install Or Replace Traffic Signals	Route 11	Located at the intersection of Route 11, Route 121, and Route 124.	\$480,000
025937.00 2022 HCP 2	Mechanic Falls, Minot, Poland	Highway Paving Light Capital Paving	Route 121	Beginning 0.73 of a mile east of North Mair Street and extending southeast 2.85 miles.	1
025285.00 2023/24 HCP 2	New Gloucester, Poland	Highway Paving Rural Highways 1 1/4" Overlay	Route 122	Beginning at the New Gloucester town line and extending west 3.57 miles to Maine Street. Including the off-ramp to Route 26.	

ID/Year	Municipality	Scope	Name	Description	Total Project Cost
025275.00 2023/24 HCP 1	Poland	Highway Safety and Spot Improvements Rural Highways Safety Improvements	Route 26	Located at the intersection Route 122.	of Route 26 and \$275,000
WR 43462 2022	Poland	Drainage Maintenance	Route 11	Replacing culvert (#105150 Poland. Located 0.39 of a n Lake Road.	
024353.00 2023/24 HCP 4	Sabattus	Highway Safety and Spot Improvements Urban Highways Drainage Improvements	High Street/Greene Street	Beginning at Holden Lane a west 0.11 of a mile to Elm S at Hemlock Street and exte a mile.	Street. Beginning
024959.00 2022 HCP 4	Sabattus	Highway Paving Light Capital Paving	Main Street	Beginning at Route 126 and 0.56 of a mile to High Stree	
025489.00 2023/24 HCP 1	Sabattus	Highway Paving Rural Highways 1 1/4" Overlay	Route 9	Beginning 0.33 of a mile no Road and extending northw	
025955.01 2023/24 HCP 1	Sabattus	Highway Safety and Spot Improvements Rural Highways Intersection Improvements W/ Signal	Route 9	Located at the intersection Route 126.	of Route 9 and \$13,000
025955.02 2023/24 HCP 3	Sabattus	Highway Safety and Spot Improvements Rural Highways Intersection Improvements W/ Signal	Route 9	Located at the intersection (Route 132.	of Route 9 and \$21,000
026184.00 2023/24 HCP 1	Sabattus	Highway-Bridges Bridge Improvements	Route 126	Sabattus River Bridge (#53: River. Located 0.14 of a mil Main Street.	
024199.00 2023/24 HCP 1, 3	Turner	Highway Construction/Rehabilitation Rural Highways Intersection Reconstruction	Route 4	Located at the intersection (Route 117.	of Route 4 and \$1,400,000
024201.00 2023/24 HCP 1	Turner	Highway Safety and Spot Improvements Rural Highways Safety Improvements	Route 4	Located at the intersection of Pond Road, and Howe's Co	

ID/Year	Municipality	Scope	Name	Description To	tal Project Cost
025309.00 2023/24 Turner HCP 3		Highway-Bridges Bridge Deck Replacement	Route 117	Turner Center Bridge (#3886) over the Nezinscot River. Located 0.07 of a mile we of Lower Street.	st \$1,800,000
025417.00 2023/24 HCP 3	Turner	Highway Construction/Rehabilitation Rural Highways PMRAP DOT Pugmill	Route 219	Beginning 0.10 of a mile south of Route 4 and extending east 2.03 miles.	\$606,000
026286.00 2023/24 HCP 1	Turner	Highway Safety and Spot Improvements Rural Highways Safety Improvements	Route 4	Located at the intersection of Route 4 and Weston Road.	\$595,000
WR 43835 2022 HCP 3	Turner	Drainage Maintenance	Route 219	Ditching and replacing culverts on Route 2' in Turner. Beginning at the junction of Rout 4 and extending east 3.85 miles to the Turner-Leeds town line.	
026244.00 2023/24 HCP 1, 2, 3	Various Towns	Highway Safety and Spot Improvements Rural Highways Safety Improvements	Route 26	Install backplates with yellow reflective strip and supplemental signal heads.	s \$335,000



Aroostook County				
Population	67,111			
Land Area (sq mi)	6,671			
Bridges	310			
Highway Corridor Priority Miles				
HCP 1	195			
HCP 2	217			
HCP 3	123			
HCP 4	554			
Total HCP 1-4	1,089			



Orient

Weston

Silver

Ridge Twp WELS Úpper Molunkus Twp

T1 R5

WELS

Molunkus Twp

T2 R4

orth Yarmout

Macwahoo

Glenwood

Reed Plt Bancroft

Aroostook ID/Year	Municipality	Scope	Name	Description	Total Project Cost
026422.00 2022	Allagash	Highway Safety and Spot Improvements Rural Highways	Route 161	Cross culvert (#179682) located 1.07 mil east of Carney Road.	es \$35,000
HCP 3		Large Culvert Rehabilitation - PE Only			
WR 43344 2022	Allagash	Drainage Maintenance	Dickey Road	Replacing catch basin (#267164) in Allac Located 0.55 of a mile south of the Saint John River Bridge (#3909) on the Dickey	
HCP 4				Road.	
025075.00 2022	Amity	Communication and Outreach Planning Municipal/Public Outreach	Estabrook Road	Davis Bridge (#5067) over Davis Stream Located 0.42 of a mile south of the Cary town line.	
025743.00 2022 HCP 3	Amity, Cary Twp	Highway Paving Rural Highways Highway Cyclical Pavement Resurfacing	Route 1	Beginning 0.80 of a mile north of Tracy F and extending north 4.24 miles.	Road
026490.00 2023/24 HCP 2	Ashland	Highway Paving Rural Highways Mill And Fill	Route 163	Beginning 0.01 of a mile east of Route 1 and extending east 0.58 of a mile.	1
WR 42041 2022 HCP 2	Ashland	Surface and Base Maintenance	Route 11	Paving the approach to bridge joints on L Machias Bridge (#3555) located 0.14 of a mile south of the Wrightville Road intersection, and Aroostook Bridge (#355 located 327 feet east of the intersection Garfield Road and Portage Road.	a 54) \$26,000
WR 42412 2022 HCP 4	Ashland	Drainage Maintenance	Route 227	Replacing culvert (#110387) on Route 22 Ashland. Located 2.34 miles east of the intersection of Route 11 and Route 227.	27 in \$23,000
026488.00 2023/24 HCP 2	Ashland, Castle Hill, T11 R4 WELS	Highway Paving Rural Highways 1 1/4" Overlay	Route 163	Beginning 0.18 of a mile west of T11 R4 WELS town line and extending east 3.18 miles.	
024977.00 2022 HCP 2	Ashland, Nashville Plt	Highway Paving Light Capital Paving	Route 11	Beginning at Lagoon Road and extendin north 8.60 miles.	g
WR 41514 2022 HCP 4	Ashland, Masardis	Drainage Maintenance	Garfield Road	Ditching on Garfield Road in various locations. Beginning at the intersection or Route 11 in Ashland to the intersection or Route 11 in Masardis.	

ID/Year	Municipality	Scope	Name	Description Tot	al Project Cost
WR 42822 2022 HCP 4	Bancroft Twp	Drainage Maintenance	Bancroft Road	Ditching on Bancroft Road in Bancroft. Beginning at the intersection of Hinch Road and extending south 2.00 miles.	\$26,000
024981.00 2022 HCP 4	Bancroft Twp, Orient, Weston	Highway Paving Light Capital Paving	Selden/Number 9 Road	Beginning at Ferry Road and extending east 5.10 miles to Route 1.	
024981.00 2022 HCP 4	Bancroft Twp, Weston	Highway Paving Light Capital Paving	Bancroft Road	Beginning 0.28 of a mile north of the Westor town line and extending south 2.50 miles.	
025307.00 2023/24 HCP 1	Benedicta Twp	Highway-Bridges Bridge Painting	Casey Road	Casey Road/I-95 Bridge (#6165) over Interstate 95. Located 0.76 of a mile west of Aroostook Road.	\$650,000
026238.00 2023/24 HCP 1	Benedicta Twp	Highway-Bridges Bridge Deck Replacement	Casey Road	Casey Road/I-95 Bridge (#6165) over Interstate 95. Located 0.76 of a mile west of Aroostook Road.	\$4,500,000
WR 43862 2022 HCP 4	Benedicta Twp	Surface and Base Maintenance	Pond Road	Repairing base and surface of Pond Road ir Benedicta. Beginning 100 feet from the intersection of Plunkett Road extending east 2.30 miles.	
026470.00 2023/24 HCP 1	Benedicta Twp, Herseytown Twp, Medway, Sherman, T1 R6 WELS	Highway Safety and Spot Improvements Interstate Safety Improvements	Interstate 95	Large Animal/Vehicle crash mitigation measures. Beginning at the T2 R9 NWP tow line and extending north 28.59 miles to the Crystal town line.	n \$12,000
024783.01 2022 HCP 1	Bridgewater	Highway-Bridges Bridge Replacement	Route 1	Whitney Brook Bridge (#2942) over Whitney Brook. Located 0.04 of a mile north of the Boundary Line Road. FHWA BUILD Grant recipient.	\$4,060,000
024979.00 2022 HCP 4	Bridgewater	Highway Paving Light Capital Paving	Corner Road	Beginning at Route 1 and extending east 2.99 miles to Boundary Line Road.	
024979.00 2022 HCP 4, 5	Bridgewater	Highway Paving Light Capital Paving	Boundary Line Road	Beginning at Route 1 and extending northeast 3.87 miles.	

ID/Year	Municipality	Scope	Name	Description T	otal Project Cost
025093.00 2022	Bridgewater	Communication and Outreach Planning Municipal/Public Outreach	Tannery Street	Mill Bridge (#0163) over Whitney Brook. Located 0.06 of a mile north of Boundary Line Road.	\$25,000
WR 42968 2022 HCP 4	Bridgewater	Drainage Maintenance	Boundary Line Road	Ditching on Boundary Line Road in Bridgewater. Beginning 0.50 of a mile fron the junction of Route 1 and extending eas 3.35 miles to the Canadian Border.	
024557.00 2022	Bridgewater, Cyr Plt	Highway Safety and Spot Improvements Rural Highways Safety Improvements	Route 1	Provide natural plantings to control blowin and drifting snow across the roadway at various locations that have not yet been identified.	g \$130,000
017236.44 2022	Caribou	Work Program Management Environmental Natural Resource Mitigation	Limestone Substation	Railroad crossing (#0042) over Otter Broo Located off Limestone Street.	k. \$340,000
018688.04 2023/24	Caribou	Aviation Apron Reconstruction	Caribou Municipal Airport	Safety and infrastructure improvements th may include design and reconstruction of apron.	
018984.00 2023/24 HCP 5	Caribou	Highway-Bridges Bridge Substructure Rehabilitation	Bridge Street	Caribou Stream Bridge (#0181) over Carib Stream. Located 0.02 of a mile south of Water Street.	oou \$520,000
022841.00 2023/24 HCP 4	Caribou	Highway Safety and Spot Improvements Rural Highways Slope Stabilization/Protection	Grimes Road	Beginning 1.50 miles northwest of the Murphy Road and extending north 0.16 of mile.	a \$895,000
022845.00 2022 HCP 4	Caribou	Highway Safety and Spot Improvements Rural Highways Large Culvert Improvements - PE Only	Route 164	Large culvert (#931080) located 1.07 miles north of Route 1.	s \$155,000
023579.00 2022 HCP 4	Caribou	Highway Construction/Rehabilitation Rural Highways Highway Rehabilitation	Presque Isle Road	Located 0.03 of a mile south of Buck Road and extending north 0.05 of a mile.	s \$167,000
025077.00 2022	Caribou	Communication and Outreach Planning Municipal/Public Outreach	Limestone Street	Fish Hatchery Bridge (#2284) over Limest Stream. Located 0.06 of a mile south of Route 89.	one \$25,000

ID/Year	Municipality	Scope	Name	Description To	otal Project Cost
WR 42810 2022 HCP 4	Caribou	Drainage Maintenance	West Presque Isle Road, McBurnie Road	Replacing culverts (#139219, #139223)on West Presque Isle Road and McBurnie Ro in Caribou.	ad \$16,000
WR 43438 2022	Caribou	Department Building and Lot Maintenance	Route 1	Replacing lights and installing generator transfer switch in buildings (#35723), (#35724). Located on Route 1 in Caribou.	\$41,000
023739.00 2022 HCP 2, 4	Caribou, Haynesville, Mapleton, Presque Isle	Highway Safety and Spot Improvements Rural Highways Guardrail Installation/Replacement	Route 2A/Route 161/Route 227	Cable guardrail replacement.	\$89,000
021696.00 2022 HCP 4	Caribou, Limestone	Highway-Minor Spans Bridge Replacement	West Gate Road	Greenlaw Brook No. 2 Bridge (#5625) over Greenlaw Brook. Located 0.18 of a mile no of Route 89.	
024979.00 2022 HCP 4	Caribou, Presque Isle	Highway Paving Light Capital Paving	Route 205	Beginning at Route 167 and extending nor 10.69 miles to Route 161.	h
024977.00 2022 HCP 4	Caribou, Washburn, Woodland	Highway Paving Light Capital Paving	Route 164	Beginning 0.03 of a mile south of the Woodland town line and extending northea 2.25 miles.	st
025885.00 2023 HCP 4	Castle Hill, Mapleton, Presque Isle	Highway Paving Light Capital Paving	Route 227	Beginning 0.84 of a mile northeast of Turne Road and extending northeast 10.43 miles Skyway Street.	
024979.00 2022 HCP 4	Caswell, Hamlin, Limestone	Highway Paving Light Capital Paving	Route 1A	Beginning at Route 89 and extending north 17.44 miles to Route 1.	
026404.00 2022 HCP 4	Connor Twp	Highway Safety and Spot Improvements Rural Highways Large Culvert Replacement - PE Only	Emond Road	Large culvert (#179467) located 0.97 of a mile west of Van Buren Road.	\$38,000
024977.00 2022 HCP 4	Connor Twp, New Sweden	Highway Paving Light Capital Paving	Station Road	Beginning at New Sweden Road and extending east 4.86 miles to Route 1.	

ID/Year	Municipality	Scope	Name	Description	Total Project Cost
WR 43448 2022 HCP 2	Cross Lake Twp	Bridge and Structural Maintenance	Route 161	Sealing deck on Thoroughfa (#2851) which carries Route River Thoroughfare in Cross Located 0.49 of a mile south	161 over Fish Lake Twp. \$35,000
026027.00 2022 HCP 2	Cross Lake Twp, New Canada	Highway Safety and Spot Improvements Rural Highways Highway Improvement - PE Only	Route 161	Beginning 0.33 of a mile nor Ouellette Road and extendir miles.	
024981.00 2022 HCP 4	Crystal, Island Falls, Sherman, Silver Ridge Twp	Highway Paving Light Capital Paving	Route 2	Beginning at T1 R5 WELS 1 extending north 15.00 miles.	
WR 43680 2022 HCP 1	Crystal, Dyer Brook, Island Falls, Sherman	Operational and Safety Maintenance	Interstate 95	Replacing major signs on In Sherman to Oakfield. Begin mile north of Route 158 and 20.66 miles to the Oakfield t	ning 0.46 of a extending north \$16,000
WR 42868 2022 HCP 4	Crystal, Island Falls	Drainage Maintenance	Belvedere Road	Ditching on the Belvedere R Falls and Crystal. Beginning Route 159 in Crystal and ex miles to the junction of Rout Falls.	at the junction of tending east 2.32
WR 42857 2022 HCP 4	Dyer Brook	Drainage Maintenance	Route 2	Replacing culvert (#47787) of Dyer Brook. Located 930 fee Pond Road.	
024267.00 2022 HCP 2	Eagle Lake	Highway Safety and Spot Improvements Rural Highways Large Culvert Improvements - PE Only Highway Safety and Spot	Route 11	Large culvert (#941218) loca mile south of Makayla Drive.	
024269.00 2022 HCP 4	Eagle Lake	Improvements Rural Highways Large Culvert Improvements - PE Only	Sly Brook Road	Large culvert (#180935) loca north of the Strip Road.	ated 5.07 miles \$45,000
024977.00 2022 HCP 2	Eagle Lake, Winterville Plt	Highway Paving Light Capital Paving	Route 11	Beginning at Quimby Road a north 3.62 miles.	and extending
024979.00 2022 HCP 3	Easton	Highway Paving Light Capital Paving	Conant Road	Beginning 0.03 of a mile were Road and extending east 1.7	

ID/Year	Municipality	Scope	Name	Description	Total Project Cost
024979.00 2022 HCP 4	Easton	Highway Paving Light Capital Paving	Richardson Road/Station Road	Beginning at Center Road and extendin north 3.38 miles to Conant Road.	g
025885.00 2023 HCP 3	Easton, Presque Isle	Highway Paving Light Capital Paving	Conant Road	Beginning at Centerline Road and exter east 3.67 miles to Route Station Road	nding
025883.00 2023 HCP 4	Forkstown Twp, Glenwood Plt, Haynesville, Reed Plt	Highway Paving Light Capital Paving	Route 2A	Beginning 0.56 of a mile south of the Glenwood Plt. town line and extending r 12.82 miles.	north
025453.00 2023/24 HCP 2	Fort Fairfield	Highway-Bridges Bridge Replacement	Route 161	Puddle Dock Bridge (#2691) over Pattie Brook. Located 0.02 of a mile north of Dorsey Road.	\$2,920,000
026065.00 2023/24 HCP 2	Fort Fairfield	Highway Paving Rural Highways Mill And Fill	Route 161	Beginning at Route 1A and extending southeast 1.20 miles. Includes ramps to Route 1A.	
026067.00 2023/24 HCP 2	Fort Fairfield	Highway Paving Rural Highways Mill And Fill	Route 1A	Beginning 0.05 of a mile north of McShe Siding Road and extending northeast 1. miles.	ea 04
026430.00 2023/24 HCP 2	Fort Fairfield	Highway Paving Rural Highways 1 1/4" Overlay	Route 161	Beginning at Route 1A and extending northwest 1.50 miles. Continuing 0.11 o mile southeast of Green Ridge Road an extending northwest 2.34 miles.	
WR 35640 2022 HCP 4	Fort Fairfield	Drainage Maintenance	North Caribou Road	Cleaning under guardrail in Fort Fairfield Beginning 1.04 miles north of Route 1A and extending north 0.45 of a mile.	
022861.00 2023/24 HCP 2	Fort Kent	Highway Safety and Spot Improvements Rural Highways Install Or Replace Traffic Signals	Route 1	Located at the intersection of Route 1 at Route 11.	nd \$730,000
022863.00 2023/24 HCP 2	Fort Kent	Highway Safety and Spot Improvements Rural Highways Install Or Replace Traffic Signals	Route 1	Located at the intersection of Route 1 at Route 161.	nd \$463,000

ID/Year	Municipality	Scope	Name	Description	Total Project Cost
026025.00 2022 HCP 2	Fort Kent	Highway Safety and Spot Improvements Rural Highways Highway Improvement - PE Only	Route 161	Beginning 0.20 of a mile northwest of the New Canada town line and extending northwest 4.00 miles.	\$205,000
026386.00 2022 HCP 2	Fort Kent	Highway Safety and Spot Improvements Rural Highways Slope Stabilization/Protection - PE Only	Route 161	Located 0.24 of a mile north of N. Perley Brook Road and extending north 0.03 of a mile.	^a \$250,000
022656.00 2023/24 HCP 2	Fort Kent, Frenchville	Highway Construction/Rehabilitation Rural Highways Reconstruction	Route 1	Beginning 0.40 of a mile west of Church Avenue in Frenchville and extending northwest 4.66 miles. This project is only partially funded for construction and is contingent upon a successful future competitive grant application.	\$5,750,000
025881.00 2023 HCP 2	Fort Kent, Frenchville	Highway Paving Light Capital Paving	Route 1	Beginning 0.41 of a mile west of Church Avenue and extending west 4.66 miles.	
025135.00 2022 HCP 2	Fort Kent, Wallagrass	Highway Paving Rural Highways 1 1/4" Overlay	Route 11	Beginning 0.36 of a mile south of Tower Road and extending north 1.08 miles. The beginning at Sutton Siding Road and extending north 4.22 miles.	en,
018692.05 2023/24	Frenchville	Aviation Runway/Taxiway Crack Sealing	Northern Aroostook Regional Airport	Safety and infrastructure improvements the may include crack sealing and pavement markings.	nat \$103,000
018692.06 2023/24	Frenchville	Aviation Airport Buildings Multimodal Improvements	Northern Aroostook Regional Airport	Safety and infrastructure improvements the may include hangar door replacement.	nat \$155,000
018692.08 2022	Frenchville	Airport Airport - General Capital Equipment Purchase	Northern Aroostook Regional Airport	Safety and infrastructure improvements including acquisition of snow removal equipment.	\$195,000
022657.00 2023/24 HCP 2	Frenchville	Highway Construction/Rehabilitation Rural Highways Reconstruction	Route 1	Beginning at the Madawaska town line ar extending north 5.74 miles to 0.15 of a mi east of St. Agatha Avenue. This project is only partially funded for construction and contingent upon a successful future competitive grant application.	ile s
026394.00 2022 HCP 2	Frenchville	Highway Safety and Spot Improvements Rural Highways Slope Stabilization/Protection - PE Only	Route 1	Beginning 0.25 of a mile south of Fort Ke town line and extending north 0.02 of a m	

ID/Year	Municipality	Scope	Name	Description To	otal Project Cost
WR 42821 2022 HCP 4	Frenchville	Drainage Maintenance	Cleveland Avenue	Replacing culvert (#137554) on Cleveland Avenue. Located 0.18 of a mile north of the Airport Avenue intersection.	\$20,000
WR 43372 2022 HCP 4	Frenchville	Drainage Maintenance	Airport Avenue	Ditching on Airport Avenue in Frenchville. Beginning at the intersection of Cleveland Avenue and Airport Avenue and extending south 2.08 miles.	\$30,000
025881.00 2023 HCP 2	Frenchville, Madawaska	Highway Paving Light Capital Paving	Route 1	Beginning 0.06 of a mile east of the Frenchville town line and extending southwest 5.85 miles.	
024245.00 2023/24 HCP 1	Grand Isle	Highway Safety and Spot Improvements Rural Highways Large Culvert Improvements	Route 1	Large culvert (#47248) located 1.25 miles north of Cyr Road.	\$280,000
024977.00 2022 HCP 1	Grand Isle	Highway Paving Light Capital Paving	Route 1	Beginning at Cyr Road and extending nortl 2.86 miles.	1
026424.00 2022 HCP 4	Hamlin	Highway Safety and Spot Improvements Rural Highways Large Culvert Replacement - PE Only	Route 1A	Large culvert (#135119) located 0.05 of a mile north of Mauril Road.	\$55,000
018823.00 2023/24 HCP 4	Haynesville	Highway Safety and Spot Improvements Rural Highways Large Culvert Improvements	Route 2A	Large culvert (#46921) located 1.33 miles north of Glenwood Plt. town line.	\$564,000
024143.00 2022 HCP 2	Hersey, Moro Plt, Mount Chase, Patten	Highway Paving Rural Highways 1 1/4" Overlay	Route 11	Beginning at Route 159 and extending nor 15.84 miles to T7 R5 WELS town line.	th
025097.00 2022	Hodgdon	Communication and Outreach Planning Municipal/Public Outreach	McIntyre Road	Old Hamilton Bridge (#0149) over South Branch Meduxnekeag River. Located 1.23 miles south of the Houlton town line.	\$25,000
025883.00 2023 HCP 4	Hodgdon, Houlton, Linneus, TA R2 WELS	Highway Paving Light Capital Paving	Route 2A	Beginning 1.52 miles south of the Linneus town line and extending north 11.82 miles.	

ID/Year	Municipality	Scope	Name	Description Tot	al Project Cost
WR 43195 2022 HCP 4	Hodgdon, Houlton, Linneus	Drainage Maintenance	Route 2A	Ditching on Route 2A at various locations. Beginning at Linneus-TA R2 WELS town line and extending north 10.30 miles to the town of Houlton compact line.	\$134,000
WR 43194 2022 HCP 4	Hodgdon, Linneus	Drainage Maintenance	Hodgdon Mills Road	Ditching on Hodgdon Mills Road in various locations. Beginning at Route 1 in Hodgdon and extending northeast 5.76 miles to Route 2A in Linneus.	\$31,000
018695.06 2023/24	Houlton	Airport Airport - General Capital Equipment Purchase	Houlton International Airport	Safety and infrastructure improvements that may include acquisition of snow removal equipment.	\$618,000
022216.00 2023/24 HCP 4	Houlton	Bicycle/Pedestrian On-Road Sidewalk/Trail Reconstruction	Market Square	Sidewalks on Market Square, Water Street, Broadway, and Main Street for a total length of 0.36 of a mile.	\$1,080,000
022240.00 2023/24 HCP 4	Houlton	Highway-Minor Spans Bridge Replacement	Foxcroft Road	Cooks Brook Bridge (#3401) over Cooks Brook. Located 1.08 miles north of Pleasant Street.	\$1,760,000
022885.00 2023/24 HCP 2	Houlton	Highway Safety and Spot Improvements Urban Highways Install Or Replace Traffic Signals	Route 1	Located at the intersection of Smyrna Road and North Street.	\$497,000
025157.00 2023/24 HCP 1	Houlton	Highway-Bridges Bridge Painting	Interstate 95 Southbound	Houlton, I-95 SB / US Route 1 Bridge (#6098) over Route 1. Located 0.30 of a mile south of Exit 302.	\$350,000
025159.00 2023/24 HCP 1	Houlton	Highway-Bridges Bridge Painting	Interstate 95 Northbound	Houlton, I-95 NB / US Route 1 Bridge (#1382) over Route 1. Located 0.28 of a mile north of Exit 302.	\$350,000
026079.00 2023/24 HCP 1	Houlton	Highway-Bridges Bridge Painting	Interstate 95 Southbound	I-95 SB / Meduxnekeag River Bridge (#6099 over Meduxnekeag River. Located 0.50 of a mile north of Foxcroft Road.) \$800,000
026388.00 2022 HCP 4	Houlton	Highway Safety and Spot Improvements Rural Highways Slope Stabilization/Protection - PE Only	Route 2A	Located 0.09 of a mile northeast of McIntyre Road and extending northeast 0.22 of a mile	

ID/Year	Municipality	Scope	Name	Description To	tal Project Cost
026590.00 2023/24 HCP 4	Houlton	Highway Construction/Rehabilitation Rural Highways Reconstruction	Foxcroft Road	Beginning at Route 2 and extending north 4.47 miles to the Littleton town line. RAISE Grant recipient	\$16,300,000
WR 43183 2022 HCP 4	Houlton	Bridge and Structural Maintenance	Ludlow Road, Front Ridge Road	Sealing wear surface on bridges. B Stream Bridge (#0151) located 280 feet east of McSheffery Road. Niles Bridge (#3681) located 170 feet north of B Road.	\$36,000
WR 43244 2022 HCP 1	Houlton	Bridge and Structural Maintenance	Highland Avenue	Painting beam ends and bearings on Highland Ave Bridge (#3874). Located 200 feet north of River Street in Houlton.	\$20,000
026077.00 2023/24	Houlton, Island Falls, Ludlow, Oakfield, Smyrna	Highway-Bridges Bridge Beam Ends & Bearing Painting	Interstate 95 Southbound and Northbound	Interstate 95 Southbound and Northbound Region 5 Bridges.	\$1,650,000
025525.00 2023/24 HCP 1	Houlton, Ludlow, New Limerick, Oakfield, Smyrna	Highway Paving Interstate Ultra-Thin Bonded Wearing Course	Interstate 95 Southbound	Beginning at Route 2 and extending south 19.27 miles.	
025155.00 2022	Houlton, Oakfield, Smyrna	Highway-Bridges Bridge Joint Replacement	Interstate 95 Southbound	Various bridge joint improvements on Interstate 95 southbound in Oakfield, Smyrna, and Houlton.	\$2,000,000
025147.00 2023/24 HCP 1	Island Falls	Highway-Bridges Bridge Painting	Route 159	Route 159/ I-95 Bridge (#6175) over Interstate 95. Located 0.64 of a mile east of Old Patten Road.	\$700,000
025149.00 2023/24 HCP 1	Island Falls	Highway-Bridges Bridge Painting	Belvedere Road	Belvedere Road/ I-95 Bridge (#6174) over Interstate 95. Located 0.63 of a mile northwest of Sherman Street.	\$750,000
025153.00 2022	Island Falls	Highway-Bridges Bridge Joint Replacement	Interstate 95 Southbound	Various bridge joint improvements on bridge (#6176, #6177, #6178).	es \$2,000,000
026081.00 2023/24	Island Falls	Highway-Bridges Bridge Painting	Interstate 95 Southbound	I-95 SB/B&ARR and Patten Road Bridge (#6176) over Patten Road. Located 0.49 of mile north of Crystal Road.	a \$600,000

ID/Year	Municipality	Scope	Name	Description Tot	al Project Cost
WR 43361 2022 HCP 4	Island Falls, Smyrna	Drainage Maintenance	Route 2	Repairing catch basins (#906435, #906449, #892111) on Route 2 in Island Falls and Smyrna.	\$26,000
023813.00 2023/24 HCP 4, 5	Limestone	Bicycle/Pedestrian On-Road Sidewalk/Trail New Construction	Route 1A/FFA Avenue/High Street/Huggard Avenue	Beginning on Route 1A at School Avenue and extending west on FFA Avenue for 0.10 of a mile, then continuing on High Street for 0.43 of a mile to Route 89. Also includes Huggard Avenue from High St. 0.10 of a mile east, across Route 1A to Cyr Drive.	\$1,040,000
022250.00 2023/24 HCP 4	Macwahoc Plt	Highway-Bridges Bridge Improvements	Kingman Road	Kingman Road Bridge (#5021) over Macwahoc Stream. Located 0.38 of a mile southeast of Route 2.	\$2,420,000
024981.00 2022 HCP 4	Macwahoc Plt, Mattawamkeag, Molunkus Twp	Highway Paving Light Capital Paving	Route 2	Beginning at the Mattawamkeag town line and extending north 4.58 miles to Silver Ridge Road.	
WR 42824 2022 HCP 4	Macwahoc Plt, Reed Plt	Drainage Maintenance	Route 2A	Ditching and cleaning guardrails in various locations. Beginning at the junction of Route 2 and Route 2A in Macwahoc and extending north 11.96 miles on Route 2A to the Glenwood and Reed town line.	\$96,000
022218.00 2023/24 HCP 2	Madawaska	Bicycle/Pedestrian On-Road Sidewalk/Trail New Construction	Route 1	Beginning at Fourteenth Avenue and extending west 0.16 of a mile to Sixteenth Avenue.	\$678,000
024899.00 2022	Madawaska	Railroad Railroad - General Capital-Eligible Maintenance	Northern Railway Company	Rail capital improvements for Maine Norther Railway Company.	n \$1,000,000
025083.00 2023	Madawaska	Inventory and Performance Measurement Rail Bridge Bridge Inspections	Madawaska Branch Rail Line	Various bridges along the Madawaska Branch Rail Line.	\$150,000
025371.00 2023 HCP 2	Madawaska	Maintenance Urban Highways Maintenance - Drainage	Mill Street	Beginning 0.02 of a mile north of Route 1 an extending northeast 0.15 of a mile.	d \$150,000
025411.00 2022 HCP 4	Mapleton	Highway Safety and Spot Improvements Rural Highways Large Culvert Replacement - PE Only	Hughes Road	Cross culvert (#227865) located 1.14 miles south of Route 227.	\$75,000

ID/Year	Municipality	Scope	Name	Description	Total F	Project Cost
025755.00 2022 HCP 2	Mapleton, Presque Isle	Highway Paving Rural Highways Ultra-Thin Bonded Wearing Course	Route 163/163W	Beginning 0.29 of a mile east town line and extending east beginning at Route 163 and 0.03 of a mile to Dyer Street.	7.35 miles and extending east	
WR 42040 2022 HCP 2	Masardis	Bridge and Structural Maintenance	Route 11	Placing riprap along wingwal Bridge (#5025) in Marsardis Route 11 over Squa Pan Stre 160 feet south of the Ashland	which carries eam. Located	\$55,000
WR 43450 2022 HCP 4	Masardis	Bridge and Structural Maintenance	Garfield Road	Sealing deck on Aroostook R (#3407) in Masardis. Located west of the intersection of Ro	0.67 of a mile	\$86,000
WR 41515 2022 HCP 2	Masardis, T9 R5 WELS	Drainage Maintenance	Route 11	Ditching on Route 11 in Mass R5 WELS. Beginning at the A Masardis town line and exter miles south to T9 R5 WELS- town line.	Ashland- nding 13.90	\$23,000
022252.00 2022 HCP 3	Merrill	Highway-Minor Spans Bridge Replacement	Route 212	East Hastings Bridge (#3150 Hastings Brook. Located 0.90 of the Moro Plt. town line.		\$1,600,000
025537.00 2023/24 HCP 1	Monticello	Highway-Bridges Bridge Painting	Route 1	Meduxnekeag Bridge (#2542 Branch Meduxnekeag River. a mile north of School Street	Located 0.22 of	\$800,000
022932.00 2022 HCP 2	Moro Plt	Highway Construction/Rehabilitation Rural Highways Highway Rehabilitation	Route 11	Beginning 0.63 of a mile nort Bridge (#5027) and extending mile.		\$150,000
025375.00 2022 HCP 2	Nashville Plt	Highway Construction/Rehabilitation Rural Highways Highway Rehabilitation	Route 11	Beginning 2.00 miles north o town line and extending north		\$186,000
WR 36921 2022 HCP 2	Nashville Plt	Drainage Maintenance	Route 11	Repairing culvert (#110842) mile north of the Ashland-Na line.		\$36,000
025145.00 2023/24 HCP 2	New Canada	Highway Safety and Spot Improvements Rural Highways Slope Stabilization/Protection	Route 161	Beginning 0.05 of a mile wes and extending west 0.57 of a		\$250,000

ID/Year	Municipality	Scope	Name	Description To	tal Project Cost
026584.00 2023/24 HCP 4	New Canada, Wallagrass	Highway Construction/Rehabilitation Rural Highways Highway Rehabilitation	Sly Brook Road	Beginning 0.25 of a mile south of the New Canada town line and extending north 0.28 a mile.	of \$250,000
018843.00 2022 HCP 2	New Sweden	Highway Safety and Spot Improvements Rural Highways Large Culvert Improvements	Route 161	Large culvert (#135122) located 0.02 of a mile north of Stockholm Road.	\$378,000
021803.00 2022 HCP 2	New Sweden	Highway Safety and Spot Improvements Rural Highways Large Culvert Improvements	Route 161	Large culvert (#137321) located 0.96 of a mile north of Jepson Road.	\$390,000
024977.00 2022 HCP 4	New Sweden, Westmanland	Highway Paving Light Capital Paving	Westmanland Road	Beginning at Blackstone Road and extending east 3.93 miles.	ng
023697.00 2023/24 HCP 4	Oakfield	Highway Safety and Spot Improvements Urban Highways Large Culvert Replacement	Ridge Road	Cross culvert (#942363) located 0.20 of a mile east of Crandall Lane and extending north 0.02 of a mile.	\$645,000
025177.00 2023/24	Oakfield	Rail Bridge Bridge Replacement	Rail Bridge	Thomas Brook Rail Bridge (#7825) located 0.73 of a mile north of Ridge Road.	\$5,250,000
WR 42873 2022 HCP 3	Oakfield, Smyrna	Drainage Maintenance	Oakfield Smyrna Road	Ditching on Oakfield Smyrna Road in Oakfield and Smyrna. Beginning at the northbound on-ramp of Interstate 95 in Smyrna and extending north 1.42 miles to t junction of Route 2 in Oakfield.	\$16,000 he
024981.00 2022 HCP 4	Orient	Highway Paving Light Capital Paving	Boundary Road	Beginning at School House Road and extending east 3.04 miles.	
024981.00 2022 HCP 4	Orient	Highway Paving Light Capital Paving	School House Road	Beginning at the south intersection of Route 1 and extending north 0.94 of a mile to the north intersection of Route 1.	}
023128.00 2022 HCP 4	Perham	Highway-Minor Spans Bridge Replacement	Route 228	Salmon Stream Bridge (#2739) over Salmo Stream. Located 0.16 of a mile north of Mouse Island Road.	n \$2,420,000

ID/Year	Municipality	Scope	Name	Description Total	al Project Cost
024977.00 2022 HCP 4	Perham, Woodland	Highway Paving Light Capital Paving	Carson Road	Beginning at Route 228 and extending east 6.11 miles to Route 164.	
WR 42413 2022 HCP 2	Portage Lake	Drainage Maintenance	Route 11	Replacing culvert (#110778) on Route 11 in Portage. Located 0.18 of a mile south of the intersection of the West Road.	\$23,000
024977.00 2022 HCP 2	Portage Lake, T14 R6 WELS	Highway Paving Light Capital Paving	Route 11	Beginning 0.82 of a mile north of West Street and extending north 8.79 miles.	i
006462.92 2022 HCP 5	Presque Isle	Highway Safety and Spot Improvements Rural Highways Highway Improvement - PE Only	Presque Isle Bypass	Beginning at Route 1 and extending north 5.83 miles to the Conant Road.	\$2,570,000
018712.09 2022	Presque Isle	Aviation Runway/Taxiway Resurfacing	Presque Isle International Airport	Safety and infrastructure improvements that include hangar taxilane paving, perimeter fencing, and acquisition of ARFF Equipment (Foam testing).	\$671,000
018712.11 2022	Presque Isle	Aviation Runway/Taxiway Crack Sealing	Presque Isle International Airport	Safety and infrastructure improvements that may include crack sealing and pavement markings.	\$299,000
018712.14 2023/24	Presque Isle	Aviation Runway/Taxiway Crack Sealing	Presque Isle International Airport	Safety and infrastructure improvements that may include crack sealing and pavement markings.	\$299,000
018712.18 2023	Presque Isle	Policy, Planning and Research Airport - General Field Investigations, Studies, And Research	Presque Isle International Airport	Safety and infrastructure improvements that include an environmental assessment study for terminal development and land acquisition.	\$309,000
018712.19 2023/24	Presque Isle	Aviation Airport - General Sale Or Purchase Of Lot Or Building	Presque Isle International Airport	Safety and infrastructure improvements that include land acquisition and obstruction removal.	\$412,000
018712.20 2023/24	Presque Isle	Aviation Airport Buildings New Construction	Presque Isle International Airport	Safety and infrastructure improvements that include design and permitting for terminal building.	\$618,000

ID/Year	Municipality	Scope	Name	Description To	al Project Cost
023204.00 2023/24 HCP 1	Presque Isle	Highway-Minor Spans Bridge Culvert Rehabilitation	Route 1	Clark Bridge (#2155) over Clark Brook. Located 0.27 of a mile north of the Westfield town line.	^d \$1,170,000
024651.01 2022	Presque Isle	System Operations by Others Transit - General Operating Assistance	Rural Transit Operations	Transit Administrative and Operating Assistance for Federal Transit Administratio §5311 for statewide non-urbanized transit. Aroostook Regional Transportation System ME-2020-027.	n \$979,000
024979.00 2022 HCP 4	Presque Isle	Highway Paving Light Capital Paving	State Street	Beginning 0.45 of a mile northeast of Fleetwood Street and extending northeast 1.37 miles to Route 167.	
025133.00 2022 HCP 2	Presque Isle	Highway Paving Rural Highways 1 1/4" Overlay	Route 167	Beginning 0.14 of a mile east of North Stree and extending east 0.45 of a mile. Continuir 0.24 of a mile east and extending east 1.95 miles.	
025247.00 2023	Presque Isle	System Operations by Others Transit - General Operating Assistance	Rural Transit Admin/ Operations	Transit Administrative and Operating Assistance for Federal Transit Administratio §5311 for non-urbanized transit. Aroostook Regional Transportation System (ARTS).	n \$1,060,000
025363.00 2022	Presque Isle	Transit Service Area Transit - General Capital Equipment Purchase	Rural Transit Capital	FTA Section 5310 Capital Assistance. Mobility For All Discretionary Grant. D2020- MFAP-008	\$235,000
025369.00 2022 HCP 4	Presque Isle	Highway Construction/Rehabilitation Rural Highways Highway Rehabilitation	Parsons Road	Beginning 0.85 of a mile north of Route 163 and extending north 0.10 of a mile.	\$100,000
025753.00 2024	Presque Isle	Policy, Planning and Research Planning Enhanced Project Scoping	Route 1	Beginning 0.02 of a mile north of University Street and extending north 2.33 miles. Project funding is contingent on Congressionally Designated Spending approval.	\$1,500,000
026418.00 2022 HCP 2	Presque Isle	Highway Safety and Spot Improvements Rural Highways Large Culvert Improvements - PE Only	Route 163	Large culvert (#47019) located 0.60 of a mi west of Elizabeth Street.	le \$15,000
026434.00 2023/24	Presque Isle	Highway-Bridges Bridge Replacement	Route 10	Phair Crossing Bridge (#3259) over B&A Railroad. Located 0.68 of a mile east of Egypt Road.	\$4,000,000

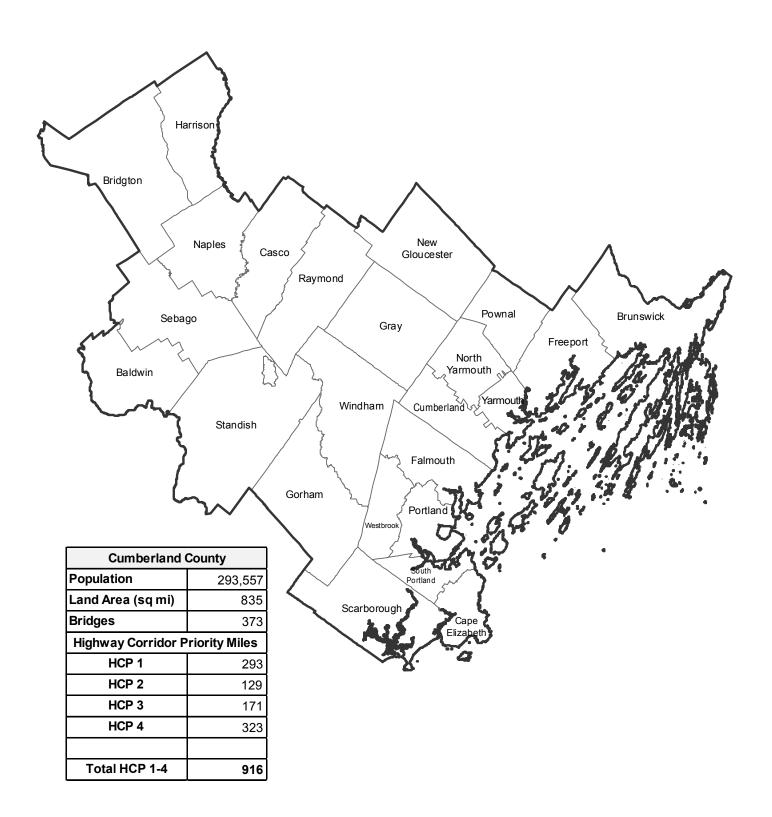
ID/Year	Municipality	Scope	Name	Description To	otal Project Cost
WR 37260 2022 HCP 4	Presque Isle	Drainage Maintenance	State Street Extension	Ditching on State Street extension in Prescisle. Beginning at the intersection of Route 167 in Presque Isle and extending west for 1.36 miles.	
025109.00 2022 HCP 1	Presque Isle, Westfield	Highway Paving Rural Highways Mill And Fill	Route 1	Beginning 0.04 of a mile north of Miller Roa and extending north 5.17 miles.	ad
024981.00 2022 HCP 4	Reed Plt	Highway Paving Light Capital Paving	Route 171	Beginning at Drew Plt. town line and extending north 7.21 miles to Route 2A.	
WR 39979 2022 HCP 4	Saint Agatha	Drainage Maintenance	Cleveland Road	Replacing culvert (#182429) on Cleveland Road in Saint Agatha.	\$18,000
WR 41681 2022 HCP 4	Saint Agatha	Drainage Maintenance	Flat Mountain Road	Replacing culvert (#909482) on Flat Mountain Road. Located 1.25 miles west from the intersection of Route 162.	\$16,000
WR 42820 2022 HCP 4	Saint Agatha	Drainage Maintenance	Cleveland Road	Replacing culvert (#182493) on Cleveland Road. Located 0.33 of a mile east of Brise Culotte Road in Saint Agatha.	\$20,000
022970.00 2022 HCP 3	Saint Francis	Highway Safety and Spot Improvements Rural Highways Slope Stabilization/Protection	Route 161	Located 2.06 miles north of the Deboullie Mountain Road and extending north 0.06 o mile.	^{f a} \$153,000
WR 32370 2022 HCP 3	Saint Francis	Drainage Maintenance	Route 161	Repairing culvert (#179521) on Route 161. Located 20 feet south of Gendreau Lane.	\$100,000
WR 34069 2022 HCP 3	Saint Francis	Drainage Maintenance	Route 161	Replacing culvert (#179530) on Route 161 Located 550 feet south of the Rocky Road Saint Francis.	
022972.00 2022 HCP 3	Saint John Plt	Highway Safety and Spot Improvements Rural Highways Slope Stabilization/Protection - PE Only	Route 161	Located 0.57 of a mile east of Mill Road.	\$75,000

ID/Year	Municipality	Scope	Name	Description To	otal Project Cost
025409.00 2022 HCP 3	Saint John Plt	Highway Safety and Spot Improvements Rural Highways Large Culvert Improvements	Route 161	Large culvert (#770402) located 0.84 of a mile east of Jalbert Road.	\$350,000
025419.00 2023/24 HCP 3	Saint John Plt	Highway Construction/Rehabilitation Rural Highways PMRAP DOT Pugmill	Route 161	Beginning 1.20 miles southwest of the Fort Kent town line and extending southwest 3.3 miles.	
WR 43616 2022 HCP 3	Saint John Plt	Drainage Maintenance	Route 161	Replacing culvert (#177424) on Route 161 Saint John Plt. Located 0.56 of a mile north of the Jalbert Road.	
025451.00 2023/24 HCP 1	Sherman	Highway-Bridges Bridge Painting	Interstate 95 Northbound	I-95 NB /Route 158 Bridge (#6168) over Route 158. Located 0.47 of a mile north of the Benedicta Road.	\$200,000
025539.00 2023/24 HCP 1	Sherman	Highway-Bridges Bridge Painting	Interstate 95 Northbound	I-95 NB / Benedicta Road Bridge (#6167) over Benedicta Road. Located 0.02 of a mi south of Exit 264.	le \$400,000
025545.00 2023/24 HCP 1	Sherman	Highway-Bridges Bridge Painting	Interstate 95 Southbound	I-95 SB / Benedicta Road Bridge (#1407) over Benedicta Road. Located 0.26 of a mi south of Interstate 95 southbound Exit 264 on-ramp.	
025547.00 2023/24 HCP 1	Sherman	Highway-Bridges Bridge Painting	Interstate 95 Southbound	I-95 SB / Route 158 Bridge (#1406) over Route 158. Located at the Interstate 95 southbound Exit 264.	\$200,000
023781.00 2022 HCP 4	Sinclair Twp	Highway Safety and Spot Improvements Rural Highways Large Culvert Replacement - PE Only	Route 162	Cross culvert (#181630) located 1.46 miles northeast of Shore Road.	\$70,000
023755.00 2023/24 HCP 4	Smyrna	Highway Safety and Spot Improvements Rural Highways Large Culvert Replacement	Route 2	Large culvert (#47102) located 0.39 of a m southwest of Timoney Lake Road.	ile \$616,000
020421.00 2023/24 HCP 1	Van Buren	Highway Construction/Rehabilitation Rural Highways Reconstruction	Route 1	Beginning 0.02 of a mile south of Monroe Street and extending north 2.74 miles.	\$3,080,000

ID/Year	Municipality	Scope	Name	Description To	otal Project Cost
022658.00 2023/24 HCP 1	Van Buren	Highway Construction/Rehabilitation Rural Highways Reconstruction	Route 1	Beginning 0.18 of a mile north of Parent Road in Van Buren and extending north 1. miles.	91 \$1,800,000
024977.00 2022 HCP 4	Van Buren	Highway Paving Light Capital Paving	Castonguay / Champlain Road	Beginning at Route 1 and extending north 3.04 miles to Route 1.	
025909.00 2022	Van Buren	Rail Rail/Highway Crossings Signal Improvements (Rail/Highway Xing)	Route 1	Railroad crossing (#051147P) located 2.32 miles north of Parent Road.	\$296,000
026083.00 2023/24 HCP 4	Van Buren	Highway-Bridges Bridge Replacement	Castonguay Road	St. Mary's Bridge (#5309) over Violette Brook. Located 0.03 of a mile north of St. Mary's Brook Road.	\$1,200,000
026492.00 2023/24 HCP 1	Van Buren	Highway Paving Rural Highways 1 1/4" Overlay	Route 1	Beginning 2.55 miles north of Old Mill Streamd extending north 1.18 miles.	et
026494.00 2023/24 HCP 1	Van Buren	Highway Paving Rural Highways Mill And Fill	Route 1	Beginning 0.04 of a mile north of Fulton Street and extending north 1.26 miles.	
WR 37268 2022	Van Buren	Bridge and Structural Maintenance	Bridge Street	Installing curtains and seals, cleaning and coating beams and bearings. International Bridge (#2400). Located 0.29 of a mile nor of Route 1.	th \$21,000
023785.00 2022 HCP 4	Wallagrass	Highway Safety and Spot Improvements Rural Highways Drainage Improvements	Soldier Pond Road	Beginning at Route 11 and extending east 0.72 of a mile.	\$360,000
022022.00 2023/24 HCP 4, 5	Washburn	Bicycle/Pedestrian On-Road Sidewalk/Trail Multimodal Improvements	School Street/Route 164/Route 228	Located along Main Street, School Street, and Hines Street for a total length of 0.48 cmile.	of a \$928,000
024979.00 2022 HCP 4	Washburn	Highway Paving Light Capital Paving	Parson Road	Beginning 0.22 of a mile northwest of Hale Road and extending northwest 2.66 miles.	

ID/Year	Municipality	Scope	Name	Description	Total Project Cost
025167.00 2023/24 HCP 4	Washburn	Highway Safety and Spot Improvements Urban Highways Drainage Improvements	Route 164/Route 228	Beginning 0.01 of a mile north of Jardine Street and extending north 0.39 of a mile School Street. Including 0.09 of a mile on Route 228.	
025885.00 2023 HCP 4	Washburn	Highway Paving Light Capital Paving	Route 164	Beginning at Berce Street and extending north 7.11 miles.	
WR 34192 2022 HCP 6	Washburn	Bridge and Structural Maintenance	Church Street	Repairing abutments. W Branch Salmon Brook #2 Bridge (#0122). Located 560 fewest of Route 228.	et \$20,000
WR 35300 2022 HCP 4	Washburn	Drainage Maintenance	Route 164	Repairing culvert (#190158) on Route 16- Washburn. Located 1.00 mile south of the Castle Hill Road.	
WR 42136 2022 HCP 4	Washburn	Drainage Maintenance	Route 164	Repairing culvert (#190156) on Route 16 Washburn. Located 0.73 of a mile northw of North White Road.	
WR 43589 2022 HCP 4	Washburn	Operational and Safety Maintenance	Parsons Road	Installing new guardrail. Clayton Brook Bridge (#5458). Located 0.32 of a mile no of the intersection of the Annis Road.	orth \$26,000
021840.00 2023/24 HCP 1	Westfield	Highway Safety and Spot Improvements Rural Highways Shoulder Improvements	Route 1	Provide natural plantings to control blowing and drifting snow across the roadway. Beginning 0.07 of a mile south of the Presque Isle town line and extending sou 0.08 of a mile.	\$98,000
025741.00 2022 HCP 3	Weston	Highway Paving Rural Highways Highway Cyclical Pavement Resurfacing	Route 1	Beginning at the Danforth town line and extending north 3.19 miles.	
023036.00 2023/24 HCP 2	Woodland	Highway Safety and Spot Improvements Rural Highways Large Culvert Improvements	Route 161	Large culvert (#135124) located 0.06 of a mile northwest of the Goodwin Road.	\$605,000
025373.00 2022 HCP 4	Woodland	Highway Construction/Rehabilitation Rural Highways Highway Rehabilitation - PE Only	Route 228	Beginning 0.05 of a mile east of Davis Ro and extending east 0.20 of a mile.	ad \$10,000

Cumberland





Cumberland ID/Year	Municipality	Scope	Name	Description Total	l Project Cost
WR 43473 2022 HCP 4	Baldwin	Drainage Maintenance	Route 107	Ditching on Route 107 in Baldwin. Beginning at the intersection of Route 11 and extending north 2.85 miles to the Baldwin-Sebago town line.	\$50,000
025853.00 2023 HCP 4	Baldwin, Sebago	Highway Paving Light Capital Paving	Convene Road	Beginning at the Hiram town line and extending east 3.76 miles to Route 107.	
025967.00 2023/24	Biddeford, Old Orchard Beach, Scarborough	Bicycle/Pedestrian On-Road Sidewalk/Trail Rehabilitation	Various Locations	ADA improvements for Collector Road paving projects. PACTS Sponsored.	3 \$341,000
026342.00 2023/24 HCP 1	Bowdoin, Bowdoinham, Brunswick, Gardiner, Richmond, Topsham, West Gardiner	Highway Paving Interstate Ultra-Thin Bonded Wearing Course	Interstate 295 Northbound	Beginning at the Brunswick town line and extending north 21.51 miles.	
026236.00 2023/24 HCP 5	Bridgton	Highway-Bridges Bridge Replacement	Depot Street	Cornshop Bridge (#0318) over Stevens Brook. Located 0.20 of a mile west of Main Street.	\$1,600,000
WR 43578 2022 HCP 1	Bridgton	Bridge and Structural Maintenance	Route 302	Repairing sidewalk and wearing surface. Pondicherry Bridge (#2681) over Stevens Brook in Bridgton on Route 302. Located 0.13 of a mile north of Maple Street.	\$40,000
025937.00 2022 HCP 4	Bridgton, Denmark	Highway Paving Light Capital Paving	Route 117	Beginning at West Main Street and extending northeast 6.96 miles.	
WR 43347 2022 HCP 4	Bridgton, Sebago	Drainage Maintenance	Route 107	Ditching on Route 107 in Sebago and Bridgton. Beginning at the intersection of Route 117 and extending to the Sebago-Baldwin town line.	\$90,000
018714.07 2023/24	Brunswick	Airport Airport - General Capital Equipment Purchase	Brunswick Executive Airport	Safety and infrastructure improvements that may include acquisition of snow removal equipment.	\$721,000
018714.08 2024	Brunswick	Policy, Planning and Research Airport - General Planning Studies	Brunswick Executive Airport	Safety and infrastructure improvements that may include a master plan update.	\$172,000

ID/Year	Municipality	Scope	Name	Description Total	l Project Cost
018714.17 2022	Brunswick	Aviation Runway/Taxiway Crack Sealing	Brunswick Executive Airport	Safety and infrastructure improvements that may include Taxiway "A" pavement repairs and maintenance.	\$172,000
018714.19 2023/24	Brunswick	Aviation Runway/Taxiway Resurfacing	Brunswick Executive Airport	Safety and infrastructure improvements that may include pavement repairs and maintenance.	\$172,000
018714.20 2022	Brunswick	Aviation Airport - General Multimodal Improvements	Brunswick Executive Airport	Safety and infrastructure improvements that may include automated weather observing system - 3 (AWOS - 3).	\$464,000
018714.21 2022	Brunswick	Aviation Airport Buildings New Construction	Brunswick Executive Airport	To design, permit, and construct a Customs and Border Protection facility enabling aircra operators to land at the Brunswick airport, clear customs, and continue on to their destination.	t \$515,000
018717.06 2023/24	Brunswick	Aviation Airport - General Drainage Improvements	Brunswick Executive Airport	Drainage repairs to Orion Street	\$412,000
021910.00 2022 HCP 1	Brunswick	Highway Safety and Spot Improvements Urban Highways Intersection Improvements W/ Signal - PE Only	Route 1/Mill Street/Stanwood Street	Located at the intersection of Route 1, Mill Street, and Stanwood Street.	\$368,000
022212.00 2022	Brunswick	Policy, Planning and Research Bicycle/Pedestrian - General Feasibility Studies	Brunswick River Walk	Beginning at the Swinging Bridge and extending north along US Route 1/ Mill Stree to Bow Street and Cabot Street, and extending 0.32 of a mile to the Frank J. Woo Bridge (#2016). Also includes the US Route South on-ramp.	\$140,000
023921.01 2023/24	Brunswick	Bicycle/Pedestrian Off-Road Trail/Path New Construction	Brunswick Multimodal Center Pathway	Beginning at Union Street and extending west 0.13 of a mile.	\$487,000
024641.11 2022 HCP 4	Brunswick	Highway Paving Urban Highways Mill And Fill	Church Road	Municipal Partnership Initiative Program. Beginning at Greenwood Road and extending northeast 0.82 of a mile.	
024959.00 2022 HCP 4	Brunswick	Highway Paving Light Capital Paving	Old Bath Road	Beginning 0.08 of a mile east of Brookview Drive and extending east 0.68 of a mile.	

ID/Year	Municipality	Scope	Name	Description T	otal Project Cost
025035.01 2023/24 HCP 5	Brunswick	Highway Construction/Rehabilitation Rural Highways New Construction	Katahdin Drive	Business Partnership Initiative Program. Extension of Katahdin Drive beginning at tintersection with Allagash Drive and extending north to Route 24B.	he \$1,550,000
025151.00 2023/24 HCP 1	Brunswick	Highway-Bridges Bridge Wearing Surface Replacement	River Road	River Road Bridge (#6267) over Interstate 295. Located 0.22 of a mile northwest of F Run Drive.	
025319.00 2023 HCP 1, 2	Brunswick	Highway System Operations Urban Highways Intelligent Transportation Systems	Route 1/Route 1S/Route 24	Route 1: Located 1.36 miles southeast of the Coastal Connector Bypass. Route 1S: Located 0.22 of a mile northeast of Route Route 24: Located 0.02 of a mile north of Route 24B.	
025413.00 2022 HCP 5	Brunswick	Bicycle/Pedestrian On-Road Sidewalk/Trail New Construction - PE Only	Allagash Drive	Beginning at Fitch Avenue and extending west 0.73 of a mile.	\$75,000
025949.00 2022 HCP 1	Brunswick	Highway Safety and Spot Improvements Urban Highways Intersection Improvements W/ Signal - PE Only	Route 1/River Road	Located at the intersection of Route 1 and River Road.	\$290,000
026011.00 2022 HCP 1	Brunswick	Bicycle/Pedestrian On-Road Sidewalk/Trail New Construction - PE Only	Route 1/Route 1 South Ramp	Brunswick Riverwalk - Phase I. Beginning 0.01 of a mile west of Cushing Street and extending east 0.11 of a mile. Continuing a Bow Street and extending west 0.07 of a r to Route 1.	at \$125,000
026037.00 2022 HCP 1	Brunswick	Highway Safety and Spot Improvements Urban Highways Intersection Improvements W/ Signal - PE Only	Route 1/Church Road	Located at the intersection of Route 1 and Church Road.	\$215,000
026134.00 2024 HCP 1, 4	Brunswick	Highway System Operations Highways - General System Operations	Various Locations	Traffic signal modifications on Maine Stree and Pleasant Street.	et \$975,000
026232.00 2023/24	Brunswick	Ports-Harbors Boat Ramps New Construction	Simpsons Point Road	Located 0.45 of a mile south of Pennell W	ay. \$175,000
026326.00 2022 HCP 2, 4, 5	Brunswick	Bicycle/Pedestrian On-Road Sidewalk/Trail Safety Improvements	Mason Street/Federal Street/Water Street	Pedestrian safety improvements at the intersections of Mason street, Federal Streand Water Street.	eet, \$100,000

ID/Year	Municipality	Scope	Name	Description To	tal Project Cost
026328.00 2022 HCP 2, 5	Brunswick	Bicycle/Pedestrian On-Road Sidewalk/Trail Safety Improvements - PE Only	Jordan Avenue/Route 24B	Pedestrian safety improvements at the intersection of Jordan Avenue and Bath Road.	\$50,000
WR 41344 2022 HCP 4	Brunswick	Drainage Maintenance	Route 1	Replacing culvert (#47072) on Route 1 in Brunswick. Located 1.01 miles east of the Freeport town line.	\$250,000
WR 43352 2022 HCP 1	Brunswick	Bridge and Structural Maintenance	Route 196	Repairing wearing surface and header. Rou 196 RAMP B Over US1 Bridge (#6372) over Route 1 in Brunswick. Located 0.42 of a mil east of Mason Street.	r
WR 43353 2022 HCP 1	Brunswick	Bridge and Structural Maintenance	Route 196	Repairing wearing surface and joint header on Route 196 Ramp C Over US 1 Bridge (#6373) in Brunswick which carries Route 196 over Route 1.	\$100,000
025228.24 2023/24	Brunswick, Cumberland, Falmouth, Freeport, Portland, Scarborough, South Portland	Highway Safety and Spot Improvements Interstate Safety Improvements	Interstate 295	Service that aids stranded motorists, clears debris and other hazards from the roadway and provides temporary traffic control at minor accident scenes to help keep customers safe and traffic flowing smoothly	\$500,000
026338.00 2023/24 HCP 1	Brunswick, Cumberland, Falmouth, Freeport, Portland, Topsham, Yarmouth	Highway Paving Interstate Ultra-Thin Bonded Wearing Course	Interstate 295 Southbound	Beginning at the Topsham town line and extending south 21.63 miles.	
026344.00 2023/24 HCP 1	Brunswick, Cumberland, Falmouth, Freeport, Yarmouth	Highway Paving Interstate Ultra-Thin Bonded Wearing Course	Interstate 295 Northbound	Beginning at the Portland town line and extending north 21.45 miles.	
025709.00 2022 HCP 3	Brunswick, Harpswell	Highway Paving Rural Highways Highway Cyclical Pavement Resurfacing	Route 24	Beginning at Mountain Road and extending north 7.94 miles.	
022603.00 2022 HCP 2	Brunswick, Topsham	Highway-Bridges Bridge Replacement	Route 201	Frank J. Wood Bridge (#2016) over Androscoggin River. Located on the Brunswick-Topsham town line.	\$33,500,000
026264.00 2023/24 HCP 1	Buxton, Gorham	Highway Paving Rural Highways 1 1/4" Overlay	Route 202	Beginning 0.17 of a mile northwest of Penn-Road and extending northeast 4.16 miles.	əll

ID/Year	Municipality	Scope	Name	Description Tot	al Project Cost
022641.00 2023/24 HCP 1	Buxton, Gorham, Hollis, Lyman	Highway Construction/Rehabilitation Rural Highways Reconstruction	Route 202	Beginning 0.13 of a mile north of Route 5 extending north 2.16 miles. Beginning 0.16 of a mile north of Main Street extending north 0.20 of a mile. Beginning 0.62 of a mile north of Osborne Road extending north 0.56 of a mile.	
025711.00 2022 HCP 3	Buxton, Gorham, Scarborough	Highway Paving Rural Highways Highway Cyclical Pavement Resurfacing	Route 22	Beginning at South Street and extending southwest 4.79 miles to Route 4.	
024963.00 2022 HCP 3, 4	Buxton, Hollis, Standish	Highway Paving Light Capital Paving	Route 35	Beginning at Route 4 and extending north 11.34 miles.	
022837.00 2023/24 HCP 3	Buxton, Scarborough	Highway Construction/Rehabilitation Rural Highways Intersection Reconstruction	Route 22	Located at the intersection of Broadturn Roa and Route 22.	d \$2,600,000
024103.00 2022 HCP 4	Cape Elizabeth	Bicycle/Pedestrian On-Road Sidewalk/Trail Multimodal Improvements - PE Only	Ocean Road	Beginning at Shore Road and extending south 0.45 of a mile to Fowler Road. PACTS Sponsored.	\$100,000
025807.00 2022 HCP 4	Cape Elizabeth	Highway Construction/Rehabilitation Urban Highways Reconstruction - PE Only	Shore Road	Beginning at the South Portland town line and extending south 0.92 of a mile to Power Road. PACTS MPI Sponsored.	s \$180,000
024333.00 2022	Cape Elizabeth, Portland, South Portland	Bicycle/Pedestrian On-Road Sidewalk/Trail Safety Improvements	Various Locations	Priority Corridor and Centers Pedestrian- Bicyclist Safety and Access Project. PACTS Sponsored.	\$2,250,000
024249.00 2022 HCP 1	Casco	Highway Safety and Spot Improvements Rural Highways Large Culvert Improvements - PE Only	Route 302	Large culvert (#46309) located 0.10 of a mile north of the Bramble Hill Road.	\$95,000
025029.24 2023/24	Casco	Ferry Ferry - General Multimodal Improvements	Casco Bay Island Transit District	Casco Bay Island Transit District improvements.	\$300,000
026228.00 2023/24 HCP 1	Casco, Naples	Highway-Bridges Bridge Deck Replacement	Route 35/Route 302	Route 302/Crooked River Bridge (#2200) over Crooked River. Located 0.16 of a mile northwest of Hillside Avenue.	\$2,000,000

ID/Year	Municipality	Scope	Name	Description	Total Project Cost
024307.00 2023/24 HCP 3	Cumberland	Highway Safety and Spot Improvements Rural Highways Drainage Improvements	Route 26	Beginning 0.02 of a mile sout Road and extending north 0.	
025161.00 2023/24	Cumberland	Highway-Bridges Bridge Replacement	Tuttle Road	Tuttle Road / I-295 Bridge (# Interstate 295 and Route US Located 1.64 miles north of th town line.	1 and MCRR.
025809.00 2022 HCP 4	Cumberland	Highway Paving Urban Highways 1 1/2" Overlay	Route 9	Beginning at Tuttle Road and 1.01 miles to Greely Road. F Sponsored.	
026180.00 2023/24 HCP 4	Cumberland	Highway-Minor Spans Bridge Replacement	Route 9	Noyes Bridge (#5932) over N Located 0.18 of a mile north of	
021720.00 2022 HCP 1	Falmouth	Highway-Bridges Bridge Replacement	Bucknam Road	Bucknam Road/ I-295 Bridge Interstate 295. Located 0.30 northwest of Route 1.	
021721.00 2022 HCP 1	Falmouth	Highway-Bridges Bridge Replacement	Johnson Road	Johnson Road/ I-295 Bridge Interstate 295. Located 0.25 Route 1.	
022672.00 2022 HCP 1	Falmouth	Highway Safety and Spot Improvements Interstate Safety Improvements	Bucknam Road	Installing signal with turn lane 295 northbound off-ramp.	es at Interstate \$1,100,000
022857.00 2023/24 HCP 4	Falmouth	Highway Safety and Spot Improvements Rural Highways Large Culvert Replacement	Babbidge Road	Large culvert (#1036047) loc mile southeast of the Windha	
026178.00 2023/24 HCP 1	Falmouth	Highway-Bridges Bridge Painting	Interstate 295 Northbound	I-295 NB/Presumpscot River over Presumpscot River. Loc mile north of Portland town lin	ated 0.98 of a secondon
023134.00 2023/24 HCP 3	Freeport	Highway-Bridges Bridge Improvements	Route 1	Railroad Crossing Bridge (#3 MCRR. Located 0.05 of a mi Summer Street.	

ID/Year	Municipality	Scope	Name	Description T	otal Project Cost
024215.00 2023/24 HCP 1	Freeport	Highway Safety and Spot Improvements Interstate Safety Improvements	Interstate 295 Northbound	Beginning 0.41 of a mile north of the Yarmouth town line and extending north 2 miles.	.19 \$495,000
025291.00 2023/24 HCP 1	Freeport	Highway-Bridges Bridge Wearing Surface Replacement	Old County Road	County Road / I-295 Bridge (#0585) over Interstate 295. Located 0.56 of a mile east Webster Road.	of \$350,000
026292.00 2022 HCP 3	Freeport	Bicycle/Pedestrian On-Road Sidewalk/Trail New Construction - PE Only	Route 125	Beginning at Route 1 and extending north 0.38 of a mile.	\$250,000
024961.00 2022 HCP 4	Freeport, Pownal	Highway Paving Light Capital Paving	Pownal Road	Beginning at Hallowell Road and extending southeast 4.06 miles.	g
021725.00 2023/24 HCP 3	Freeport, Yarmouth	Highway-Bridges Bridge Replacement	Route 1	Route 1/Cousins River Bridge (#2183) ove Cousins River. Located on the Freeport- Yarmouth town line.	er \$6,100,000
026462.00 2023/24 HCP 1	Freeport, Yarmouth	Highway-Bridges Bridge Superstructure Rehabilitation	Interstate 295 Northbound	I-295 NB/Cousins River Bridge (#1137) ov Cousins River. Located on the Freeport- Yarmouth town line.	er \$450,000
025919.00 2023/24	Frye Island	Ferry Ferry Boats Rehabilitation	Frye Island Ferry Service	Reconstruction of electrical systems.	\$150,000
025921.00 2023/24	Frye Island	Ferry Ferry Boats Rehabilitation	Frye Island Ferry Service	Reconstruction of mainland ramp, apron hinge, and Island slip headwall.	\$175,000
024415.23 2023/24	Frye Island, Raymond	Ferry Ferry - General Multimodal Improvements	Frye Island Ferry Service	Capital improvements to the Frye Island Ferry Service between Raymond and Frye Island.	\$37,000
024415.24 2023/24	Frye Island, Raymond	Ferry Ferry - General Multimodal Improvements	Frye Island Ferry Service	Capital improvements to the Frye Island Ferry Service between Raymond and Frye Island.	\$124,000

ID/Year	Municipality	Scope	Name	Description To	otal Project Cost
022238.00 2023/24 HCP 5	Gorham	Highway-Bridges Bridge Replacement	Mitchell Hill Road	Mitchell Bridge (#0216) over Nonesuch Riv Located 0.04 of a mile northwest of the Scarborough town line.	er. \$1,250,000
025811.00 2022 HCP 1, 2, 3	Gorham	Bicycle/Pedestrian On-Road Sidewalk/Trail Safety Improvements	Route 25/Route 202/South Street/New Portland Road	Various locations. PACTS MPI Sponsored.	\$483,000
025983.00 2024	Gorham	Highway System Operations Urban Highways Intelligent Transportation Systems	Various Locations	Add traffic adaptive signal operations to the four traffic signals on Main Street. PACTS Sponsored.	9 \$19,000
025977.00 2022	Gorham, Standish	Policy, Planning and Research Railroad - General Feasibility Studies	Mountain Division Line	Public advisory process for future use of th rail corridor between Standish and Gorham	
024303.00 2022 HCP 4	Gray	Highway Safety and Spot Improvements Rural Highways Drainage Improvements	Depot Road	Beginning at Town Farm Road and extend southwest 0.36 of a mile.	ing \$261,000
024613.00 2022 HCP 1, 2	Gray	Highway Construction/Rehabilitation Urban Highways Highway Rehabilitation - PE Only	Route 202/Main Street/Route 26A	Beginning at Route 26 and extending north 2.90 miles. Including segments on Route 2 and Main Street for 0.22 of a mile.	
025385.00 2022 HCP 1, 2	Gray	Highway Safety and Spot Improvements Rural Highways Drainage Improvements	Route 202	Beginning 0.23 of a mile east of Route 26A and extending north 0.26 of a mile to Brow Street.	
025457.00 2023/24 HCP 4	Gray	Highway Safety and Spot Improvements Rural Highways Safety Improvements	Depot Road	Located at the intersection of Depot Road and Mayall Road.	\$100,000
025855.00 2023 HCP 2	Gray	Highway Paving Light Capital Paving	Route 4	Beginning at Brown Street and extending north 2.89 miles to the New Gloucester tow line. Includes turning lanes.	/n
025855.00 2023 HCP 4	Gray	Highway Paving Light Capital Paving	North Raymond Road	Beginning at Mayberry Road and extending north 0.57 of a mile to Egypt Road.	3

ID/Year	Municipality	Scope	Name	Description Total	l Project Cost
WR 43380 2022 HCP 4	Gray	Drainage Maintenance	North Raymond Road	Ditching on North Raymond Road in Gray. Beginning 0.10 of mile north of Mayberry Road and extending 0.50 of a mile north to Egypt Road.	\$15,000
WR 43382 2022 HCP 4	Gray	Drainage Maintenance	Depot Road	Ditching on Depot Road in Gray. Beginning at the intersection of Mayall Road and extending north 0.75 of a mile.	\$25,000
WR 43567 2022	Gray	Bridge and Structural Maintenance	Merrill Road	Repairing wearing surface and approaches on Merrill Bridge (#0250) which carries Merril Road over Collyer Brook in Gray. Located 0.43 of a mile north of Mayall Road.	\$45,000
025855.00 2023 HCP 4	Gray, New Gloucester	Highway Paving Light Capital Paving	Depot Road	Beginning at Route 115 and extending north 2.80 miles to Route 231.	
024961.00 2022 HCP 4	Gray, New Gloucester, North Yarmouth	Highway Paving Light Capital Paving	Route 231	Beginning at Gray Road and extending north 8.38 miles to Woodman Road.	
023082.00 2023/24	Harpswell	Ports-Harbors Piers, Floats and Fenders Rehabilitation	George J. Mitchell Field	Construction of a boat landing at Mitchell Field. Located 0.09 of a mile northeast of Firehouse Road.	\$577,000
023472.00 2023/24	Harpswell	Ports-Harbors Piers, Floats and Fenders Rehabilitation	George J. Mitchell Field	Navy pier at Mitchell Field. Located 0.09 of a mile northeast of Firehouse Road.	\$138,000
WR 43458 2022 HCP 4	Harpswell	Drainage Maintenance	Route 24	Ditching and replacing culvert (#175583) on Route 24 in Harpswell. Beginning at the intersection of Cundy's Harbor Road and extending south 8.60 miles.	\$60,000
WR 43464 2022 HCP 4	Harpswell	Drainage Maintenance	Route 123	Ditching and replacing culvert (#175583) on Route 123 in Harpswell. Beginning at the Harpswell-Brunswick town line and extending south 9.50 miles.	\$60,000
023198.00 2023/24 HCP 2	Harrison	Highway-Bridges Bridge Wearing Surface Replacement	Route 117	Bear River Bridge (#6121) over Bear River. Located 0.03 of a mile northeast of Tolman Road.	\$500,000

ID/Year	Municipality	Scope	Name	Description Tot	al Project Cost
026408.00		Highway Safety and Spot Improvements	_	Beginning 0.15 of a mile north of Main Stree	t
2023/24 HCP 2	Harrison	Rural Highways Guardrail Installation/Replacement	Route 117	and extending north 1.24 miles.	\$400,000
025937.00		Highway Paving			
2022	Harrison, Naples	riigiiway r aviiig	Route 35	Beginning at Route 11 and extending north 9.49 miles to Town Falls Road.	
HCP 4		Light Capital Paving			
025855.00		Highway Paving			
2023	Harrison, Otisfield		Bolster's Mills Road	Beginning at Route 121 and extending north 7.81 miles to Route 117.	
HCP 4		Light Capital Paving			
024621.00		Ports-Harbors			
2023/24	Long Island	Piers, Floats and Fenders	Mariner's Landing	Phase 2- Mariner's Wharf, wave screen. Located on Wharf Street.	\$715,000
		New Construction			
026170.00				Songo Lock Draw Bridge (#2780) over Song	10
2023/24	Naples	Highway-Bridges	State Park Road River. L	River. Located 0.17 of a mile southwest of Songo School Road.	\$1,000,000
HCP 4		Bridge Rehabilitation		Congo ochoo road.	
WR 43497		Bridge and Structural	table on Songo Lock Draw Bridge State Park Road which carries State Park Road over	Replacing wheels and rebuilding center turn	
2022	Naples	Maintenance		which carries State Park Road over Songo River in Naples. Located 0.17 of a mile	\$25,000
HCP 4				southwest of Songo School Road.	
WR 43583		Bridge and Structural		Repairing wearing surface, curb, and wingwall on Edes Falls Bridge (#3347) over	
2022	Naples	Maintenance	Edes Falls Road	the Crooked River in Naples. Located 160 feet northeast of River Road on Edes Falls Road.	\$45,000
026192.00				Royal River Bridge (#2729) over Royal Rive	r
2023/24	New Gloucester	Highway-Minor Spans	Route 202/100/4	Located 0.04 of a mile south of the Auburn town line.	\$3,500,000
HCP 2		Bridge Replacement		COVIT IIIIC.	
WR 43385		Drainage Maintenance		Ditching on Route 231 in New Gloucester.	
2022	New Gloucester	Diamage Maniteriance	Route 231 Beginning 0.30 of a mile so	Beginning 0.30 of a mile south of Valley Far Road and extending north 3.00 miles.	m \$50,000
HCP 4					
025855.00		Highway Paving			
2023	New Gloucester, Pownal	1:4:0 2.15	Allen Road	Beginning at Route 231 and extending east 1.83 miles.	
HCP 4, 5	i ownai	Light Capital Paving			

ID/Year	Municipality	Scope	Name	Description To	tal Project Cost
022338.00 2023/24 HCP 4	North Yarmouth	Highway-Bridges Bridge Substructure Rehabilitation	Route 9	Walnut Hill Bridge (#0188) over MCRR. Located 0.14 of a mile north of Hazel Lane.	\$540,000
023693.00 2023/24 HCP 4	North Yarmouth	Highway Safety and Spot Improvements Rural Highways Large Culvert Replacement	Route 115	Large culvert (#911957) located 0.05 of a mile south of Mill Road.	\$651,000
025813.00 2022 HCP 4	North Yarmouth	Bicycle/Pedestrian On-Road Sidewalk/Trail Safety Improvements	Route 9/115	Cumberland Road: Beginning at the Cumberland town line and extending north 1.09 miles to Walnut Hill Road Walnut Hill Road: Beginning at Cumberland Road and extending south 0.09 of a mile. PACTS MPI Sponsored.	\$650,000
WR 43386 2022 HCP 4	North Yarmouth	Drainage Maintenance	Route 231	Ditching on Route 231 in North Yarmouth. Beginning at the intersection of Lufkin Road and extending north 2.22 miles to the intersection of North Road.	\$17,000
002142.22 2022	Portland	Policy, Planning and Research Planning MPO Program Management	PACTS Planning	Portland Area Comprehensive Transportation System (PACTS) Unified Planning Work Program: Federally mandated program associated with Maine's U.S. Census-defined metropolitan planning area in the Greater Portland region. Years 2022-2023.	
002142.24 2024	Portland	Policy, Planning and Research Planning MPO Program Management	PACTS Planning	Portland Area Comprehensive Transportation System (PACTS) Unified Planning Work Program: Federally mandated program associated with Maine's U.S. Census-defined metropolitan planning area in the Greater Portland region. Years 2024-2025.	
014846.22 2022	Portland	Policy, Planning and Research Planning Statewide Program Development	GPCOG RPO Support	Greater Portland Council Of Governments (GPCOG) Regional Planning Organization support.	\$12,500
014846.23 2023	Portland	Policy, Planning and Research Planning Statewide Program Development	GPCOG RPO Support	Greater Portland Council Of Governments (GPCOG) Regional Planning Organization support.	\$12,500
014846.24 2024	Portland	Policy, Planning and Research Planning Statewide Program Development	GPCOG RPO Support	Greater Portland Council Of Governments (GPCOG) Regional Planning Organization support.	\$12,500
018419.00 2022	Portland	Highway-Bridges Bridge Removal - PE Only	Cassidy Point Drive	Danforth Street Crossing Bridge (#3525) ov PTRR. Located 0.02 of a mile south of Rou 1A.	

ID/Year	Municipality	Scope	Name	Description Total	l Project Cost
018469.00 2023/24 HCP 5	Portland	Bicycle/Pedestrian On-Road Sidewalk/Trail New Construction	Union Branch Trail	Multiuse trail along the abandoned Union Branch railway extending from Park Avenue to Forest Avenue.	\$3,070,000
018469.10 2022 HCP 1, 5	Portland	Bicycle/Pedestrian On-Road Sidewalk/Trail New Construction - PE Only	Union Branch Trail Connector	Multiuse trail along the abandoned Union Branch railway extending from Park Avenue to Fore River Parkway, ending at the Portland Transportation Center.	\$41,000
018865.00 2022	Portland	Bicycle/Pedestrian Off-Road Trail/Path New Construction	Route 1A	Beginning at Beach Street and extending west 0.57 of a mile.	\$588,000
018869.22 2022	Portland	System Operations by Others Transit - General Operating Assistance	Urban Transit ADA Operations	FTA Section 5307 for ADA Operating - Portland Transit Agencies.	\$612,000
018870.22 2022	Portland	System Operations by Others Transit - General Administrative Assistance	Urban Transit Planning	Transit Planning Assistance for Portland Area Transit Agencies, Federal Transit Administration §5307 for urbanized area transit.	\$142,000
020625.22 2022	Portland	Transit Service Area Transit - General Capital Equipment Purchase	Urban Transit Capital	FTA Section 5337 for Capital Assistance - Portland UZA Fixed Guideway for Casco Bay Lines.	\$1,500,000
020634.01 2022	Portland	Transit Service Area Transit - General Capital Equipment Purchase	Urban Transit Capital	FTA Section 5339 Capital Assistance Portland UZA. Carryover balance from FFY2021	\$99,000
020646.22 2022	Portland	System Operations by Others Transit - General Administrative Assistance	Urban Transit Capital	Transit Capital Assistance for Portland-Area Transit Agencies, Federal Transit Administration §5307 for urbanized area transit.	\$13,500,000
021932.04 2022 HCP 2	Portland	Highway Paving Urban Highways Mill And Fill	Stevens Avenue	Municipal Partnership Initiative Program. Beginning at Clinton Street and extending north 0.88 of a mile.	
022134.00 2022 HCP 2	Portland	Highway Construction/Rehabilitation Urban Highways Highway Rehabilitation	Washington Avenue/Route 26	Beginning at Congress Street and extending north 0.06 of a mile to Cumberland Avenue. Continuing on Route 26, beginning at Cumberland Avenue and extending north 0.10 of a mile to E Oxford Street. PACTS Sponsored.	\$1,570,000

ID/Year	Municipality	Scope	Name	Description T	otal Project Cost
022394.00 2022 HCP 1	Portland	Highway Safety and Spot Improvements Urban Highways Safety Improvements	Interstate 295	Beginning 0.16 of a mile south of Washing Avenue northbound and extending north 1 miles.	
022705.22 2022	Portland	Ferry Ferry - General Multimodal Improvements	Casco Bay Island Transit District	Passenger Ferry Program. Allocation for capital improvements.	\$452,000
022705.23 2023/24	Portland	Ferry Ferry - General Multimodal Improvements	Casco Bay Island Transit District	Passenger Ferry Program. Allocation for capital improvements.	\$452,000
022705.24 2023/24	Portland	Ferry Ferry - General Multimodal Improvements	Casco Bay Island Transit District	Passenger Ferry Program. Allocation for capital improvements.	\$452,000
022762.22 2022	Portland	System Operations by Others Transit - General Operating Assistance	Urban Transit Operations	FTA Section 5307 for Operating Assistanc Portland Transit Agencies.	e - \$9,740,000
022809.34 2022	Portland	Freight Intermodal Freight Facility New Construction	West Commercial Street Intermodal Facility	State contribution to Cold Storage Building being developed by the MePA to leverage private investment and long-term commitments (equity and/or port/cold storausage.)	\$8,000,000
022809.50 2022	Portland	Freight Intermodal Freight Facility Rehabilitation	West Commercial Street Intermodal Facility	Heavy haul road and track improvements to support the International Marine Terminal (IMT) operations.	o \$2,130,000
023344.22 2022	Portland	System Operations by Others Transit - General Administrative Assistance	Urban Transit Planning	Portland Area Comprehensive Transportat System (PACTS), Federal Transit Administration § 5303 for metropolitan planning Fiscal Year 2022.	ion \$338,000
023468.00 2022	Portland	Ferry Ferry Boats New Construction	Casco Bay Island Transit District	Construction of new ferry for Casco Bay Island Transit District (CBITD) to serve the Peaks Island Ferry Route.	\$12,000,000
023715.00 2022 HCP 1	Portland	Highway Safety and Spot Improvements Urban Highways Intersection Improvements W/ Signal - PE Only	Route 25	Beginning at Dartmouth Street and extend northwest 1.85 miles to Rowe Avenue. PACTS Sponsored.	ing \$195,000

ID/Year	Municipality	Scope	Name	Description T	otal Project Cost
023717.00 2022 HCP 1	Portland	Highway Construction/Rehabilitation Urban Highways Reconstruction - PE Only	Route 302 (Forest Avenue)	Beginning at Morrill's Corner and extendin north 0.08 of mile.	g \$210,000
024105.00 2022 HCP 2, 3	Portland	Bicycle/Pedestrian On-Road Sidewalk/Trail Multimodal Improvements - PE Only	York Street/High Street	Beginning at State Street and extending north 0.16 of a mile to High Street. Beginn at Commercial Street and extending northwest 0.05 of a mile to York Street. PACTS Sponsored.	ing \$100,000
024641.10 2022 HCP 2	Portland	Highway Paving Urban Highways Mill And Fill	Route 77	Municipal Partnership Initiative Program. Beginning at Congress Street and extendi southeast 0.44 of a mile.	ng
024645.00 2022	Portland	Ports-Harbors Channels, Pier Berths Dredging	Portland Pier	Portland wharf dredging. Located off Commercial Street. This project is only partially funded for construction and is contingent upon a successful future competitive grant application.	\$3,000,000
024651.04 2022	Portland	System Operations by Others Transit - General Operating Assistance	Rural Transit Admin/ Operations	Transit Administrative and Operating Assistance for Federal Transit Administrat §5311 for statewide non-urbanized transit. Casco Bay Island Transit District ME-2020 027.	\$548,000
024651.09 2022	Portland	System Operations by Others Transit - General Operating Assistance	Rural Transit Admin/ Operations	Transit Administrative and Operating Assistance for Federal Transit Administrat §5311 for statewide non-urbanized transit. Regional Transportation Program ME-202 027.	\$1 140 000
024685.00 2022	Portland	Ferry Piers, Floats and Fenders Rehabilitation - PE Only	Casco Bay Island Transit District	Casco Bay Ferry Service improvements to state owned assets serving the ferry.	\$100,000
024685.01 2023/24	Portland	Ferry Piers, Floats and Fenders Rehabilitation	Casco Bay Island Transit District	Casco Bay Ferry Service improvements to state owned assets serving the ferry.	\$3,000,000
024691.00 2023	Portland	Policy, Planning and Research Transit - General Planning Studies	Urban Transit Planning	Portland Area Comprehensive Transporta System (PACTS), Federal Transit Administration §5303 for metropolitan planning, Fiscal Year 2023. Funds are transferred to FHWA.	\$340,000
024735.00 2023/24	Portland	Transit Service Area Transit - General Capital Equipment Purchase	Urban Transit Capital	FTA Section 5339 Capital Assistance - Portland UZA projects.	\$353,000

ID/Year	Municipality	Scope	Name	Description To	otal Project Cost
024747.00 2023/24	Portland	Transit Service Area Transit - General Capital-Eligible Maintenance	Urban Transit Capital	FTA Section 5337 for Capital Assistance - Portland UZA Fixed Guideway for Casco E Lines- will apply to FTA directly.	say \$900,000
024843.13 2022	Portland	Transit Service Area Transit - General Capital Equipment Purchase	Urban Transit Capital	Transit Capital Assistance from Federal Transit Administration § 5310 - Enhanced Mobility of Seniors and Individuals with Disabilities. CRRSAA – Portland UZA apportionment.	\$36,000
024843.14 2022	Portland	System Operations by Others Transit - General System Operations	Urban Transit Operations	Transit Capital and Operating Assistance from Federal Transit Administration § 5307 Urban Program. American Rescue Plan – Portland UZA apportionment.	, ₋ \$8,140,000
024843.18 2022	Portland	System Operations by Others Transit - General System Operations	Urban Transit Operating	Transit Operating Assistance from Federal Transit Administration § 5310 - Enhanced Mobility of Seniors and Individuals with Disabilities. ARP – Portland UZA apportionment.	\$36,000
024997.00 2022 HCP 4	Portland	Highway Paving Urban Highways Mill And Fill	Forest Avenue	Beginning at Congress Street and extending north 0.28 of a mile to Park Avenue. PACT Sponsored.	
025029.22 2022	Portland	Ferry Ferry - General Multimodal Improvements	Casco Bay Island Transit District	Casco Bay Island Transit District improvements.	\$300,000
025029.23 2023/24	Portland	Ferry Ferry - General Multimodal Improvements	Casco Bay Island Transit District	Casco Bay Island Transit District improvements.	\$300,000
025057.00 2022 HCP 2	Portland	Highway Safety and Spot Improvements Urban Highways Highway Improvement - PE Only	Route 22	Located at the intersection of Skyway Drive Route 22, and Hutchins Drive.	e, \$280,000
025065.00 2022 HCP 2, 4	Portland	Highway Construction/Rehabilitation Urban Highways Intersection Reconstruction - PE Only	Forest Avenue	Beginning at Marginal Way and extending southeast 0.20 of a mile to Park Avenue. PACTS Sponsored.	\$200,000
025089.00 2023/24 HCP 1	Portland	Highway Safety and Spot Improvements Urban Highways Intersection Improvements W/ Signal	Franklin Street/Marginal Way	Located at the intersection of Franklin Stre and Marginal Way.	et \$360,000

ID/Year	Municipality	Scope	Name	Description	otal Project Cost
025185.00 2022	Portland	Multimodal System Operations Ports and Harbors - General Facilities Management	International Marine Terminal	Disassemble, transport, and reassemble LHM 320 Crane.	\$500,000
025217.00 2022	Portland	Ports-Harbors Piers, Floats and Fenders Rehabilitation	Fore Street Marina	Located at the end of Fore Street.	\$292,000
025253.00 2023/24 HCP 1	Portland	Highway Construction/Rehabilitation Urban Highways Highway Rehabilitation	Brighton Avenue	PACTS 2023 Allocation for future design construction of Brighton Avenue. PACTS Sponsored.	and \$2,010,000
025257.00 2023/24	Portland	Highway Paving Urban Highways Mill And Fill	Various Locations	Municipal Partnership Initiative Program. PACTS Sponsored.	
025341.00 2023/24	Portland	Transit Service Area Transit - General Capital Equipment Purchase	Urban Transit Capital	Transit Capital Assistance for Portland-Ar Transit Agencies, Federal Transit Administration §5307 for urbanized area transit.	ea \$6,760,000
025343.00 2023	Portland	System Operations by Others Transit - General Administrative Assistance	Urban Transit Planning	Transit Planning Assistance for Portland- Area Transit Agencies, Federal Transit Administration §5307 for urbanized area transit.	\$236,000
025345.00 2023	Portland	System Operations by Others Transit - General Operating Assistance	Urban Transit Operations	Transit Operating Assistance for Portland Area Transit Agencies, Federal Transit Administration §5307 for urbanized area transit.	\$9,940,000
025347.00 2023	Portland	System Operations by Others Transit - General Operating Assistance	Urban Transit Operations	Transit ADA Operating Assistance for Portland-Area Transit Agencies, Federal Transit Administration §5307 for urbanize area transit.	d \$624,000
025415.00 2022 HCP 1	Portland	Highway Safety and Spot Improvements Interstate Large Culvert Rehabilitation - PE Only	Interstate 295 Southbound	Large culvert (#46958) located 0.10 of a r north of the Interstate 295 Exit 7 southbou off-ramp.	
025421.00 2022	Portland	Transit Service Area Transit - General Capital Equipment Purchase	Urban Transit Capital	FTA Section 5339 Capital Assistance - Portland UZA projects.	\$341,000

ID/Year	Municipality	Scope	Name	Description T	otal Project Cost
025441.00 2023/24	Portland	Highway Safety and Spot Improvements Urban Highways Install Or Replace Traffic Signals	Various Locations	Pilot project for traffic signal operations.	\$94,000
025511.00 2022 HCP 1	Portland	Highway Safety and Spot Improvements Urban Highways Large Culvert Rehabilitation - PE Only	Interstate 295	Large culvert (#019009) located 0.24 of a mile north of Route 1.	\$60,000
025523.00 2022 HCP 1	Portland	Highway Safety and Spot Improvements Interstate Large Culvert Rehabilitation - PE Only	Interstate 295	Large culvert (#47337) located 0.35 of a n north of Route 1.	nile \$288,000
025549.00 2023/24	Portland	Transit Service Area Transit - General Capital Equipment Purchase	Urban Transit Capital	FTA Section 5339 Capital Assistance - Portland UZA projects	\$353,000
025555.00 2023/24	Portland	Transit Service Area Transit - General Capital Equipment Purchase	Urban Transit Capital	FTA Section 5337 for Capital Assistance - Portland UZA Fixed Guideway for Casco I Lines.	
025579.00 2023/24	Portland	Transit Service Area Transit - General Capital-Eligible Maintenance	Urban Transit Capital	FTA Section 5307 for capital projects - Portland Transit Agencies.	\$7,250,000
025581.00 2024	Portland	System Operations by Others Transit - General Administrative Assistance	Urban Transit Planning	Transit Planning Assistance for Portland A Transit Agencies, Federal Transit Administration §5307 for urbanized area transit.	s141,000
025585.00 2024	Portland	System Operations by Others Transit - General Operating Assistance	Urban Transit ADA Operations	FTA Section 5307 for ADA Operating - Portland Transit Agencies.	\$637,000
025605.00 2024	Portland	Policy, Planning and Research Transit - General Planning Studies	Urban Transit Planning	Portland Area Comprehensive Transporta System (PACTS), Federal Transit Administration §5303 for metropolitan planning Fiscal Year 2024. Funds are transferred to FHWA.	\$340,000
025815.00 2022 HCP 3	Portland	Highway Paving Urban Highways Mill And Fill	Cumberland Avenue	Beginning at Smith Street and extending northeast 0.11 of a mile to Washington Avenue. PACTS MPI Sponsored.	

ID/Year	Municipality	Scope	Name	Description To	otal Project Cost
025953.00 2023/24	Portland	Ports-Harbors Marine Buildings/Facilities Multimodal Improvements	International Marine Terminal	Located off Commercial Street.	\$5,700,000
025971.00 2022	Portland	Highway System Operations Urban Highways Intelligent Transportation Systems	Software Upgrade	Upgrade the server and switch the softwar to an NCTIP system for PACTS RTMS.	e \$190,000
026005.00 2023/24	Portland	Highway Construction/Rehabilitation Urban Highways Highway Rehabilitation	Various Locations	Collector Road Paving for the PACTS area PACTS Sponsored.	ı. \$2,200,000
026007.00 2023/24	Portland	Highway Construction/Rehabilitation Urban Highways Highway Rehabilitation	Various Locations	Municipal Partnership Initiative Program. PACTS Sponsored.	\$3,280,000
026009.00 2023/24	Portland	Highway Safety and Spot Improvements Urban Highways Highway Improvement	PACTS Allocation	Portland Area Comprehensive Transportat System (PACTS) Capital Improvement funding remaining allocation. Calendar Yea 2024.	
026055.00 2022	Portland	Policy, Planning and Research Planning Enhanced Project Scoping	Park Avenue/Congress Street	Located on Congress Street and Park Avenue, including ramps. PACTS Sponsor	ed \$260,000
026148.00 2024	Portland	Highway System Operations Highways - General System Operations	Various Locations	Pilot project for Traffic Signal Operations.	\$188,000
026176.00 2023/24	Portland	Highway-Bridges Bridge Painting	I-295/Route 1A	Tukey Bridge (#3088) over Back Bay. Located 0.49 of a mile north of Mountfort Street.	\$4,200,000
026194.00 2023/24	Portland	Ports-Harbors Piers, Floats and Fenders Multimodal Improvements	International Marine Terminal	Located off Commercial Street. This proje is only partially funded for construction and contingent upon a successful future competitive grant application.	
026196.00 2023/24	Portland	Ports-Harbors Piers, Floats and Fenders Multimodal Improvements	International Marine Terminal	Located at Commercial Street. This project is only partially funded for construction and contingent upon a successful future competitive grant application.	et l is \$1,180,000

ID/Year	Municipality	Scope	Name	Description To	otal Project Cost
026198.00 2023/24	Portland	Ports-Harbors Marine Buildings/Facilities Demolition/Removal	International Marine Terminal	Located off Commercial Street. This project is only partially funded for construction and contingent upon a successful future competitive grant application.	
026200.00 2023/24	Portland	Ports-Harbors Marine Buildings/Facilities Multimodal Improvements	Merrill's Marine Terminal	Located off Commercial Street.	\$3,000,000
026202.00 2023/24	Portland	Freight Intermodal Freight Facility Demolition/Removal	International Marine Terminal	Located off Commercial Street.	\$850,000
026206.00 2022	Portland	Freight Intermodal Freight Facility New Construction - PE Only	International Marine Terminal	Located off Commercial Street.	\$100,000
026212.00 2023/24	Portland	Freight Intermodal Freight Facility Rehabilitation	International Marine Terminal	Located off Commercial Street.	\$300,000
026214.00 2023/24	Portland	Ports-Harbors Marine Buildings/Facilities New Construction	Fore Points Marina Tier 2	Located off Thames Street.	\$4,100,000
026216.00 2023/24	Portland	Ports-Harbors Marine Buildings/Facilities New Construction	Fore Points Marina Tier 1	Located off Thames Street.	\$221,000
026222.00 2023/24	Portland	Ports-Harbors Piers, Floats and Fenders New Construction	Eastern Waterfront	Located off Thames Street adjacent to Oce Gateway.	an \$360,000
026262.00 2023/24 HCP 2	Portland	Highway Paving Rural Highways Mill And Fill	Stevens Avenue	Beginning at Woodfords Street and extending north 0.36 of a mile.	ng
026278.00 2023/24 HCP 1	Portland	Highway Paving Urban Highways Mill And Fill	Route 22/Fore River Parkway	Beginning at Interstate 295 Exit 5B southbound off-ramp and extending west 0.51 of a mile on Route 22. Beginning at Route 22 and extending south 0.21 of a mil on Fore River Parkway.	e

ID/Year	Municipality	Scope	Name	Description Tot	al Project Cost
026308.00 2022	Portland	Bus Intermodal Passenger Facility New Construction	Urban Transit Capital	Greater Portland Transit District, Facility Construction.	\$701,000
026362.00 2022	Portland	Policy, Planning and Research Transit - General Planning Studies	Urban Transit Planning	FTA Section 5307 for Planning Assistance - Casco Bay Lines - will apply to FTA directly.	\$103,000
026364.00 2022	Portland	Transit Service Area Transit - General Capital Equipment Purchase	Urban Transit Capital	FTA Section 5307 for Capital Assistance - Casco Bay Lines - will apply to FTA directly.	\$2,000,000
026374.00 2023/24 HCP 1	Portland	Highway Safety and Spot Improvements Urban Highways Slope Stabilization/Protection	Route 26S	Beginning at Veranda Street and extending south 0.04 of a mile.	\$300,000
026446.00 2023/24 HCP 1	Portland	Highway-Bridges Bridge Painting	Interstate 295 Southbound	I-295 SB/Franklin Street Bridge (#6541) ove Franklin Street. Located 0.25 of a mile soutl of Route 1A exit.	
026448.00 2023/24 HCP 1	Portland	Highway-Bridges Bridge Painting	Interstate 295 Northbound	Franklin Street Bridge (#6300) over Franklin Street. Located 0.34 of a mile north of Preb Street Extension.	
026450.00 2023/24 HCP 1	Portland	Highway-Bridges Bridge Painting	Interstate 295 Northbound	St. John Street Bridge (#6297) over St. John Street. Located 0.12of a mile north of Park Avenue.	\$400,000
026452.00 2023/24	Portland	Highway-Bridges Bridge Painting	Interstate 295 Northbound	I-295 Over Fore River Parkway Bridge (#6292) over Fore River Parkway. Located 0.24 of a mile north of Route 1A including tw ramps.	o \$900,000
WR 43704 2022	Portland	Bridge and Structural Maintenance	Wharf Road	Upgrades and railing improvements on Cliff Island Pier in Portland. Located on Cliff Island in Portland.	\$50,000
022420.01 2022	Portland, South Portland	Highway Paving Interstate Mill And Fill	Interstate 295 Northbound / Route 26	Beginning at the Scarborough town line and extending north 7.56 miles to the Falmouth town line. Beginning at Garsoe Drive and extending north 0.08 of a mile. Route 26 South: Beginning at Anderson Street and extending south 0.10 of a mile.	

ID/Year	Municipality	Scope	Name	Description Tot	al Project Cost
023002.01 2022	Portland, South Portland	Policy, Planning and Research Planning Planning Studies	Interstate 295 Planning Study	Analysis to identify a package of transportation improvement actions to accommodate future traffic demands into an out of Portland along the Interstate 295 corridor.	d \$174,000
026280.00 2023/24 HCP 2	Portland, South Portland	Highway Paving Urban Highways Mill And Fill	Route 77	Beginning at Broadway and extending north 1.28 miles. Broadway: Beginning at Route 77 and extending east 0.06 of a mile. Work to include ramps and Casco Bay Bridge (#5900).	
024641.03 2022 HCP 2	Portland, Westbrook	Highway Paving Urban Highways Mill And Fill	Route 22	Municipal Partnership Initiative Program. Beginning at Turnpike Overpass Bridge (#0343) and extending west 0.68 of a mile to Thomas Drive.)
026242.00 2023/24 HCP 1	Portland, Westbrook, Windham	Highway Safety and Spot Improvements Rural Highways Safety Improvements	Route 302	Install Backplates with Yellow Reflective Strips and Supplemental Signal Heads.	\$395,000
024961.00 2022 HCP 4	Pownal	Highway Paving Light Capital Paving	Elmwood Road	Beginning 0.03 of a mile south of Lawrence Road and extending south 1.27 miles.	
024961.00 2022 HCP 4	Pownal	Highway Paving Light Capital Paving	Elmwood Road	Beginning at Allen Road and extending southeast 1.23 miles.	
WR 43381 2022 HCP 4	Pownal	Drainage Maintenance	Allen Road	Ditching on Allen Road in Pownal. Beginning at the New Gloucester-Pownal town line and extending east 0.60 of a mile.	
WR 43471 2022 HCP 4	Pownal	Drainage Maintenance	Elmwood Road	Ditching and replacing culvert (#99424) on Elmwood Road in Pownal. Beginning at the intersection of Route 9 and extending south 2.25 miles to the Pownal-Freeport town line.	\$75,000
021932.27 2022 HCP 4	Raymond	Highway Construction/Rehabilitation Rural Highways Highway Rehabilitation	Main Street	Municipal Partnership Initiative Program. Beginning at Route 35 and extending north 0.45 of a mile to Route 121. Including sidewalk improvements.	\$850,000
024963.00 2022 HCP 4	Scarborough	Highway Paving Light Capital Paving	Beech Ridge Road	Beginning 0.28 of a mile north of Holmes Road and extending north 1.19 miles.	

ID/Year	Municipality	Scope	Name	Description T	otal Project Cost
024963.00 2022 HCP 4	Scarborough	Highway Paving Light Capital Paving	Beech Ridge Road	Beginning at Payne Road and extending north 1.87 miles.	
024963.00 2022 HCP 4	Scarborough	Highway Paving Light Capital Paving	Route 77	Beginning 0.06 of a mile south of Acorn La and extending south 1.12 miles.	ane
024991.00 2022 HCP 4	Scarborough	Highway Paving Urban Highways 1 1/4" Overlay	Highland Avenue	Beginning at Black Point Road and extende east 0.96 of a mile to Chamberland Road. PACTS Sponsored.	ling
024993.00 2022 HCP 4	Scarborough	Highway Paving Urban Highways 1 1/4" Overlay	Route 207	Beginning at Roundabout Lane and extending south 1.01 miles. PACTS Sponsored.	
025657.00 2022 HCP 2	Scarborough	Highway Safety and Spot Improvements Rural Highways Highway Improvement - PE Only	Route 1	Beginning 0.39 of a mile northeast of Harle Street and extending northeast 1.20 miles Including bridges (#3573, #2240).	
025659.00 2022 HCP 3	Scarborough	Highway Safety and Spot Improvements Rural Highways Highway Improvement - PE Only	Route 9	Beginning at Primrose Lane and extending northwest 0.73 of a mile. Including bridge (#3712).	\$205,000
025797.00 2022 HCP 3	Scarborough	Highway Paving Rural Highways Highway Cyclical Pavement Resurfacing	Broadturn Road	Beginning 0.32 of a mile southeast of Jose Hill Road and extending southeast 1.56 miles.	3
025819.00 2022 HCP 2	Scarborough	Highway Construction/Rehabilitation Rural Highways Reconstruction	Gorham Road	Beginning at Maple Avenue and extending north 0.48 of a mile to Ridgeway Road. PACTS MPI Sponsored.	\$2,300,000
025895.00 2022	Scarborough	Rail Rail/Highway Crossings Signal Improvements (Rail/Highway Xing)	Winnocks Neck Road	Railroad Crossing (#053207D) located 0.2 of a mile southeast of Orchard Hill Road.	0 \$353,000
025969.00 2023/24 HCP 3	Scarborough	Highway Paving Urban Highways Mill And Fill	Route 9	Beginning at Pine Point Road and extendi east 0.61 of a mile to Old Orchard Beach town line. PACTS Sponsored.	ng

ID/Year	Municipality	Scope	Name	Description Tot	al Project Cost
019426.00 2022 HCP 5	Scarborough, South Portland	Bicycle/Pedestrian On-Road Sidewalk/Trail New Construction	Eastern Trail	Beginning at Wainright Field in South Portland and extending south 0.80 of a mile to Pleasant Hill Road in Scarborough. PACTS Sponsored.	\$1,520,000
019426.10 2022	Scarborough, South Portland	Bicycle/Pedestrian Off-Road Trail/Path New Construction	Eastern Trail	Eastern Trail bicycle and pedestrian connection. Beginning at Nonesuch River and extending 0.60 of a mile to Pleasant Hill Road.	\$4,520,000
012800.30 2023/24 HCP 1	South Portland	Highway Construction/Rehabilitation Rural Highways Reconstruction	Interstate 295 Southbound	New access on Interstate 295 at Exit 4. Project is a partnership with South Portland.	\$2,390,000
018638.00 2023/24 HCP 1, 2, 3	South Portland	Highway Construction/Rehabilitation Urban Highways Highway Rehabilitation	Lincoln Street	Beginning at Greenbelt Pathway near Evans Street and extending west 0.17 of a mile to Lincoln Street and extending west on Lincoln Street 0.55 of a mile to Billy Vachon Drive and extending west 0.24 of a mile. PACTS Sponsored.	
018711.15 2023/24	South Portland	Aviation Airport - General Multimodal Improvements	Portland International Jetport	Safety and infrastructure improvements that may include airport security fence and gate upgrades in northeast area.	\$371,000
018711.18 2022	South Portland	Aviation Runway/Taxiway Rehabilitation	Portland International Jetport	Safety and infrastructure improvements that may include rehabilitation of Runway 11-29.	\$13,200,000
018711.19 2023/24	South Portland	Aviation Runway/Taxiway Reconstruction	Portland International Jetport	Safety and infrastructure improvements that includes reconstruction of Taxiways A, D, E, and F.	\$9,310,000
018711.21 2023/24	South Portland	Aviation Apron Rehabilitation	Portland International Jetport	Safety and infrastructure improvements that includes terminal apron rehabilitation - phase 1.	\$1,550,000
020535.00 2023/24 HCP 1	South Portland	Highway-Minor Spans Bridge Culvert Rehabilitation	Interstate 295	Restore Aquatic Organism passage in Red Brook at I-295 Ramp 5/Red Brook Bridge (#6284) located on the Maine Turnpike Approach off-ramp, and at Long Creek # 2 Bridge (#6219) located on Route 1.	\$511,000
022258.00 2023/24	South Portland	Highway-Bridges Bridge Deck Replacement	Route 1 Southbound	Ramp SP4 Bridge (#1376) over northbound ramp of Interstate 295 to Route 1. Located of Exit 4 on Interstate 295 southbound.	ff \$5,020,000

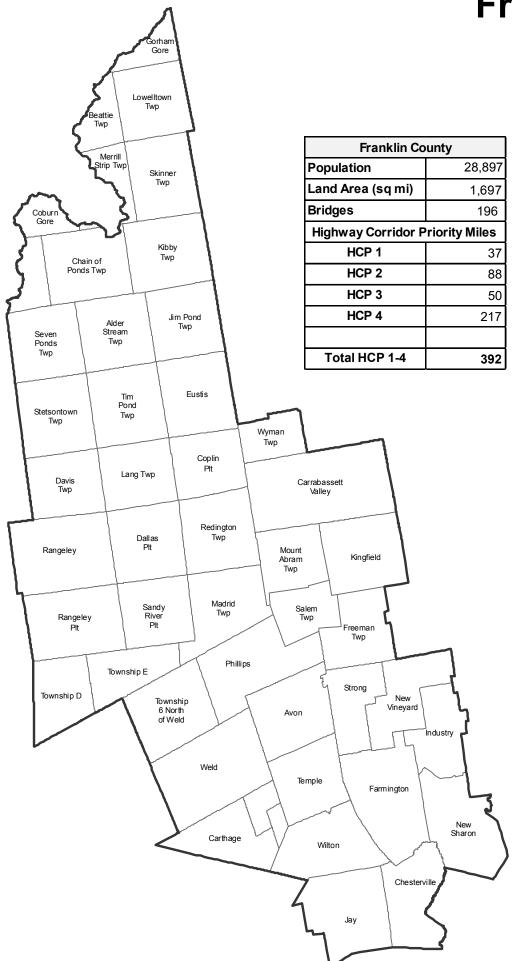
D/Year	Municipality	Scope	Name	Description T	otal Project Cost
023601.00 2023/24 HCP 1	South Portland	Highway-Minor Spans Bridge Culvert Rehabilitation	Interstate 295	I-295 NB/ Red Brook Bridge (#6285) over Red Brook. Located 0.93 of a mile north of the Portland town line.	of \$523,000
024101.00 2022 HCP 4	South Portland	Bicycle/Pedestrian On-Road Sidewalk/Trail Multimodal Improvements - PE Only	Cottage Road	Beginning at Angell Avenue and extending west 0.33 of a mile to Sawyer Street. PAC Sponsored.	
024363.00 2023/24 HCP 1	South Portland	Highway Safety and Spot Improvements Urban Highways Lighting	Interstate 295	Located at Interstate 295 Exit 4.	\$851,000
024585.00 2022 HCP 4	South Portland	Highway Paving Urban Highways Mill And Fill	Cottage Road	Beginning at the Cape Elizabeth town line and extending west 0.98 of a mile to Highland Avenue. PACTS Sponsored.	
024641.02 2022 HCP 2	South Portland	Highway Paving Urban Highways Mill And Fill	Broadway	Municipal Partnership Initiative Program. Beginning at Elm Street and extending ea 0.46 of a mile to Anthony Creek Bridge (#2020).	st
025383.00 2023/24 HCP 2	South Portland	Highway Safety and Spot Improvements Rural Highways Drainage Improvements	Broadway	Beginning at Route 703 WB ramps and extending east 0.37 of a mile to Route 70 off-ramp.	\$685,000
025817.00 2022 HCP 2	South Portland	Highway Safety and Spot Improvements Urban Highways Intersection Improvements W/ Signal	Broadway	Located at the intersection of Broadway a Westbrook Street.	nd \$361,000
026272.00 2023/24 HCP 2	South Portland	Highway Paving Urban Highways Mill And Fill	Running Hill Road	Beginning at Maine Mall Road and extend west 0.83 of a mile to Cummings Road.	ing
025833.00 2023/24 HCP 3	South Portland, Westbrook	Highway Paving Rural Highways Highway Cyclical Pavement Resurfacing	Spring Street/Cummings Road	Beginning at Main Street and extending south 3.12 miles.	
025117.00 2023/24 HCP 2	Standish	Highway Paving Rural Highways Mill And Fill	Route 25	Beginning 0.12 of a mile west of Route 11 and extending west 1.86 miles. Continuing 0.09 of a mile west of Saco Road and extending west 1.00 mile.	

ID/Year	Municipality	Scope	Name	Description	Total Project Cost
025715.00 2022	Standish	Highway Paving Rural Highways	Route 114	Beginning at the Gorham tow	
HCP 3	O.a.i.a.o.i.	Highway Cyclical Pavement Resurfacing		extending northwest 1.68 mil	es.
WR 43474 2022 HCP 4	Standish	Drainage Maintenance	Route 114	Removing overburden behind Route 114 in Standish.	d guardrail on \$30,000
025228.22 2022	Various Towns	Highway System Operations Highways - General Emergency Response	Interstate 295	Service Patrol - a MaineDOT service that aids stranded modebris and other hazards from and provides temporary traffic minor accident scenes to hel customers safe and traffic flo	otorists, clears in the roadway, ic control at p keep \$250,000
025228.23 2023	Various Towns	Highway System Operations Highways - General Emergency Response	Interstate 295	Service Patrol - a MaineDOT service that aids stranded modebris and other hazards fror and provides temporary traffiminor accident scenes to hel customers safe and traffic flo	otorists, clears in the roadway, ic control at p keep \$250,000
021938.03 2022 HCP 4	Westbrook	Highway Construction/Rehabilitation Urban Highways Highway Rehabilitation	IDEXX	Business Partnership Initiativ Includes intersection and roa at Eisenhower Drive and Sac and County, Spring and Eise Westbrook) and Congress ar in Portland	d improvements to Street, Spring nhower, (all \$2,000,000
024275.00 2022 HCP 1	Westbrook	Highway Safety and Spot Improvements Urban Highways Large Culvert Replacement - PE Only	Route 302	Large culvert (#114090) loca mile south of Royal Grant Wa	
024641.07 2022 HCP 2, 3	Westbrook	Highway Paving Urban Highways Mill And Fill	Route 25B	Municipal Partnership Initiativ Located at the Cumberland N	
024995.00 2022 HCP 4	Westbrook	Highway Paving Urban Highways Mill And Fill	Brook Street	Beginning at Virginia Street a north 0.56 of a mile to the Fa line. PACTS Sponsored.	
025491.00 2023/24 HCP 1	Westbrook	Highway Paving Urban Highways Mill And Fill	Route 25	Beginning at Larrabee Road northwest 1.09 miles. Includi approaches.	
026266.00 2023/24 HCP 2	Westbrook	Highway Paving Urban Highways Mill And Fill	Route 25B	Beginning at Larrabee Road west 0.56 of a mile.	and extending

ID/Year	Municipality	Scope	Name	Description T	otal Project Cost
026576.00 2022	Westbrook, Windham	Bicycle/Pedestrian Off-Road Trail/Path New Construction - PE Only	Mountain Division Line	Beginning at Bridge Street in Westbrook to the Route 202 crossing in Windham.	\$450,000
024317.16 2022 HCP 1, 5	Windham	Highway Safety and Spot Improvements Urban Highways Intersection Improvements W/ Signal	Route 302	Municipal Partnership Initiative Program. Installation of adaptive traffic signaling systems at various intersections. Beginnin at Route 115 and extending northwest 1.1 miles to Trails End Road.	
024341.00 2023/24 HCP 1	Windham	Highway Construction/Rehabilitation Urban Highways Intersection Reconstruction	Route 302	Beginning 0.45 of a mile west of Outpost Drive and extending west 0.14 of a mile, including the roundabout intersection with Route 202.	\$585,000
025265.00 2023/24 HCP 1	Windham	Highway Safety and Spot Improvements Rural Highways Safety Improvements	Route 302	Located at the intersection of Route 302 a Albion Road.	nd \$156,000
025821.00 2022 HCP 2	Windham	Bicycle/Pedestrian On-Road Sidewalk/Trail Safety Improvements	Route 202	Beginning at Depot Street and extending north 0.23 of a mile to the Mountain Division Trail crossing. PACTS MPI Sponsored.	on \$525,000
025997.00 2023/24 HCP 1	Windham	Highway Paving Rural Highways Mill And Fill	Route 302	Beginning at Route 202 and extending nor 2.85 miles.	th
026003.00 2023/24 HCP 1	Windham	Bicycle/Pedestrian On-Road Sidewalk/Trail New Construction	Route 302	Construction of new sidewalk on west side Route 302. Beginning at Shaws Access Drive and extending north 0.48 of a mile to Amato Drive. PACTS Sponsored	
026126.00 2024 HCP 1	Windham	Highway System Operations Highways - General System Operations	Route 302	Traffic signal modifications on Route 302.	\$855,000
026190.00 2023/24 HCP 3	Windham	Highway-Bridges Bridge Deck Replacement	River Road	Loveitt Bridge (#3018) over Pleasant Rivel Located 0.13 of a mile north of Laskey Roa	
026240.00 2023/24 HCP 5	Windham	Highway-Bridges Bridge Replacement	Williams Knight Road	Varney's Bridge (#0257) over Pleasant Riv Located 0.43 of a mile from Route 4.	ver. \$1,500,000

ID/Year	Municipality	Scope	Name	Description Tot	al Project Cost
022382.00 2023/24 HCP 1	Yarmouth	Highway-Bridges Bridge Replacement	Interstate 295	Route 1/ I-295 Bridge (#5804) over Interstate 295. Located 0.04 of a mile north of Interstate 295 northbound Exit 15.	
024999.00 2022 HCP 4	Yarmouth	Highway Paving Urban Highways Mill And Fill	Route 88	Beginning at Princes Point Road and extending 0.79 of a mile north to Falls Bridge over the Royal River. PACTS Sponsored.	3
025197.00 2022	Yarmouth	Highway Safety and Spot Improvements Rural Highways Rest Area Construction/Improvements	Visitor Information Center	Roof repair at the Yarmouth visitor information center.	\$10,000
025855.00 2023 HCP 4	Yarmouth	Highway Paving Light Capital Paving	Route 88	Beginning at the Cumberland town line and extending north 0.81 of a mile.	
025981.00 2022 HCP 3	Yarmouth	Bicycle/Pedestrian On-Road Sidewalk/Trail Reconstruction - PE Only	Route 115	Reconstruction of sidewalk. Beginning at Center Street and extending east 0.12 of a mile to Railroad Square. PACTS Sponsored	\$78,000
025985.00 2022	Yarmouth	Bicycle/Pedestrian Off-Road Trail/Path New Construction - PE Only	Beth Condon Trail Shared Use Path	Beginning at I-295 Exit 17 and extending 0.57 of a mile to the Cousins River Bridge. PACTS Sponsored.	\$69,000
026472.00 2023/24 HCP 5	Yarmouth	Highway-Bridges Bridge Painting	Bridge Street	Cotton Mill Bridge (#3983) over Royal River. Located 0.16 of a mile north of Main Street.	\$300,000
WR 43552 2022 HCP 4	Yarmouth	Drainage Maintenance	Route 88	Ditching and replacing culvert (#973943), repairing catch basin (#786300) on Route 88 in Yarmouth. Beginning at the Cumberland-Yarmouth town line and extending northeast to Princes Point Road.	\$50,000

Franklin





Franklin ID/Year	Municipality	Scope	Name	Description	Total Project Cost
025931.00 2022 HCP 4	Anson, New Vineyard	Highway Paving Light Capital Paving	Route 234	Beginning at Route 27 and extending ea 11.16 miles to Route 8.	st
023098.00 2023/24 HCP 2	Avon	Highway-Minor Spans Bridge Replacement	Route 4	Cushman Bridge (#6588). Located 0.12 mile south of Airport Road.	of a \$2,520,000
WR 41713 2022 HCP 4	Avon	Drainage Maintenance	Route 149	Replacing culvert (#1047470) on Route in Avon. Located 0.24 of a mile south of Phillips-Avon town line.	
024973.00 2022 HCP 4	Avon, Phillips	Highway Paving Light Capital Paving	Pleasant Street	Beginning at Route 4 and extending nort 0.51 of a mile to Route 142.	th
025931.00 2022 HCP 4	Avon, Phillips, Strong	Highway Paving Light Capital Paving	Route 149	Beginning at Farmington Road and exterwest 7.65 miles to Park Street.	nding
024167.00 2022 HCP 4	Byron, Township D, Township E	Highway Construction/Rehabilitation Rural Highways PMRAP DOT Pugmill	Route 17	Beginning 0.13 of a mile north of Byron Village Road and extending north 10.89 miles.	\$1,520,000
024167.10 2022 HCP 4	Byron, Township D, Township E	Highway Construction/Rehabilitation Rural Highways PMRAP Laydown/Surface HMA	Route 17	Beginning 0.13 of a mile north of Byron Village Road and extending north 10.89 miles.	\$2,940,000
024969.00 2022 HCP 4	Canton, Jay	Highway Paving Light Capital Paving	Route 140	Beginning 0.18 of a mile north of Davent Hill Road and extending south 4.01 miles	port s.
018689.05 2023/24	Carrabassett Valley	Aviation Runway/Taxiway Crack Sealing	Sugarloaf Regional Airport	Safety and infrastructure improvements may include crack sealing and pavemen markings.	
018689.07 2023/24	Carrabassett Valley	Aviation Runway/Taxiway Rehabilitation	Sugarloaf Regional Airport	Safety and infrastructure improvements includes rehabilitation of runway	that \$2,580,000

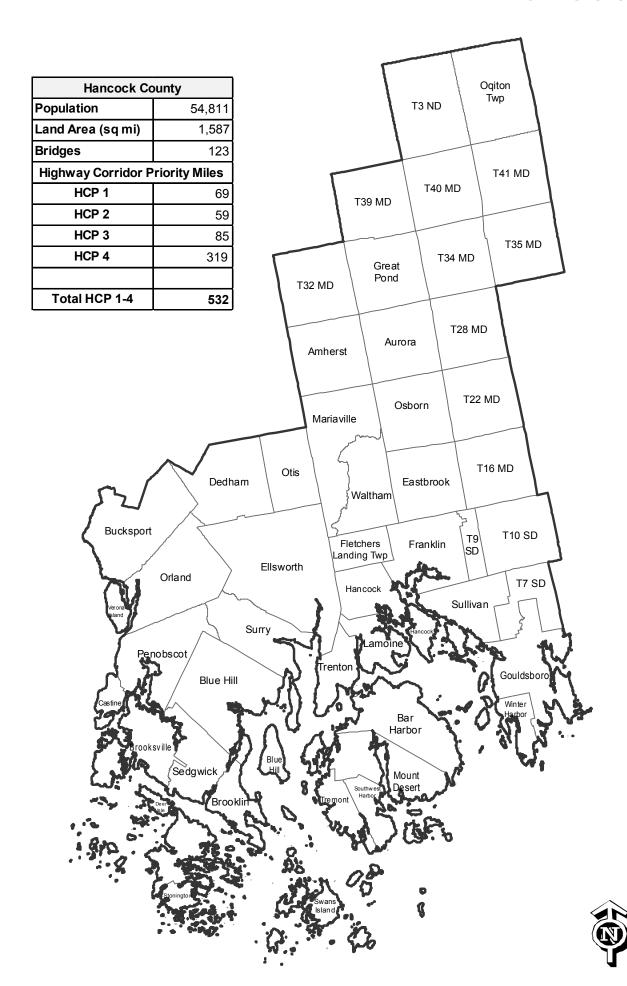
ID/Year	Municipality	Scope	Name	Description	Total Project Cost
025869.00 2023 HCP 4	Carrabassett Valley, Highland Plt, Lexington Twp, New Portland	Highway Paving Light Capital Paving	Long Falls Dam Road	Beginning at Route 16 and extending nor 17.55 miles to the Dead River Twp. town	
026436.00 2023/24 HCP 3	Chain Of Ponds Twp	Highway-Bridges Bridge Painting	Route 27	Dead River Bridge (#3135) over North Branch Dead River. Located 0.02 of a mil north of Alder Stream Twp. town line.	e \$200,000
026124.00 2022 HCP 3	Chesterville, Farmington	Highway-Bridges Bridge Improvements - PE Only	Route 156	Williams #2 Bridge (#3181) over Wilson Stream. Located 0.47 of a mile southwest Route 41.	t of \$300,000
023263.00 2022 HCP 4	Coplin Plt	Highway Safety and Spot Improvements Rural Highways Large Culvert - PE Only	Route 16	Cross culverts (#921882 and #921883) located 0.14 of a mile south of the Eustis town line.	\$39,000
025745.00 2022 HCP 2, 3	Coplin Plt, Eustis, Jim Pond Twp, Wyman Twp	Highway Paving Rural Highways Highway Cyclical Pavement Resurfacing	Route 27	Beginning 0.21 of a mile north of Carrabassett Valley town line and extendinorth 12.17 miles.	ing
WR 41399 2022 HCP 4	Dallas Plt	Department Building and Lot Maintenance	Route 16	Constructing new crew quarters building i Dallas Plt. on Route 16. Located 106 feet east of Morgan Lane.	
025259.00 2022 HCP 5	Dallas Plt, Sandy River Plt	Highway Construction/Rehabilitation Rural Highways Reconstruction	Saddleback Mountain Road	Beginning at the Dallas Hill Road and extending south 4.66 miles.	\$3,000,000
WR 43187 2022 HCP 3	Eustis	Bridge and Structural Maintenance	Route 27	Repairing wingwall on South Branch Bridg (#3263) in Eustis which carries Route 27 Flagstaff Lake. Located 0.13 of a mile nor of Vaughn Road.	over
024903.00 2023/24	Farmington	Highway-Bridges Bridge Removal	Russell Mills Road	Russell Mills Bridge (#0067) over Temple Stream. Located 0.21 of a mile north of Route 43.	\$400,000
025427.00 2023/24 HCP 1	Farmington	Highway Safety and Spot Improvements Rural Highways Large Culvert Replacement	Route 2	Large culvert (#962067) located 0.14 of a mile north of Route 41.	\$591,000

ID/Year	Municipality	Scope	Name	Description	Total Project Cost
026071.00 2023/24 HCP 2	Farmington, Kingfield, New Portland, New Vineyard	Highway Paving Rural Highways 1 1/4" Overlay	Route 27	Beginning at Route 4 and exter northeast 19.30 miles.	nding
025931.00 2022 HCP 4	Farmington, Strong	Highway Paving Light Capital Paving	Route 149	Beginning at Fairbanks Road a north 8.25 miles to Farmington	
025769.00 2022 HCP 1	Farmington, Wilton	Highway Paving Rural Highways Ultra-Thin Bonded Wearing Course	Route 2	Beginning 0.08 of a mile north of and extending north 6.69 miles	
024973.00 2022 HCP 4	Freeman Twp, Kingfield, Phillips, Salem Twp	Highway Paving Light Capital Paving	Route 142	Beginning at Route 149 and ex northeast 15.41 miles to Route	
025931.00 2022 HCP 4	Freeman Twp, Strong	Highway Paving Light Capital Paving	Route 145	Beginning at Phillips Road and north 10.03 miles to Salem Roa	
WR 41418 2022 HCP 4	Industry	Drainage Maintenance	Route 43	Replacing culvert (#164927) or Industry. Located 0.38 of a mile intersection of Shaw Hill Road Road.	e east of the
WR 42628 2022 HCP 4	Jay	Drainage Maintenance	Route 17	Ditching and replacing culverts in Jay. Beginning at the Keep Fintersection and extending sout Also, ditching Route 140 in Jay 105 feet south of Maude Lane anorth 1.00 mile.	toad h 5.63 miles. . Beginning \$177,000
026120.00 2023/24 HCP 2	Kingfield	Highway-Minor Spans Bridge Replacement	Route 16	Reed Brook Bridge (#5351) ove Brook. Located 1.48 miles sout Carrabassett Valley town line.	
024973.00 2022 HCP 2	Madrid Twp, Rangeley, Rangeley Plt, Sandy River Plt, Township E	Highway Paving Light Capital Paving	Route 4	Beginning 0.05 of a mile south town line and extending north 1	
022934.00 2023/24 HCP 2	New Sharon	Highway Safety and Spot Improvements Rural Highways Large Culvert Rehabilitation	Route 27	Large culvert (#47113) located northwest of the York Hill Road	

ID/Year	Municipality	Scope	Name	Description	Total Project Cost
025407.00 2023/24 HCP 4	New Sharon	Highway Safety and Spot Improvements Rural Highways Large Culvert Replacement	Route 134	Large culvert (#1042541) located 0.18 of mile northeast of Sandy River Road.	a \$750,000
025931.00 2022 HCP 1, 2	New Sharon	Highway Paving Light Capital Paving	Route 27	Beginning 0.37 of a mile south of York H Road and extending north 2.66 miles to Route 2.	ill
026438.00 2023/24 HCP 1	New Sharon	Highway-Bridges Bridge Painting	Route 2	Fillibrown Bridge (#3842) over Fillibrown Brook. Located 0.42 of a mile southwest Taylor Road.	t of \$200,000
WR 43173 2022 HCP 4	New Sharon	Operational and Safety Maintenance	Route 134	Attaching approach rail on Hale Bridge (#2345) which carries Route 134 over Ha Stream in New Sharon. Located 2.50 mil south of the New Sharon-Starks town line	es \$24,000
025931.00 2022 HCP 4	New Vineyard, Strong	Highway Paving Light Capital Paving	Route 234	Beginning at S Strong Road and extending east 5.31 miles to Route 27.	ng
023623.00 2022 HCP 4	Phillips	Highway-Bridges Bridge Improvements - PE Only	Route 149	Lower Village Bridge (#5063) over Sandy River. Located 0.02 of a mile south of An Street.	
023641.00 2022 HCP 4	Phillips	Highway-Bridges Bridge Improvements - PE Only	Route 142	Ross Bridge (#5064) over Sandy River. Located 0.21 of a mile south of Bridge St	treet. \$250,000
024973.00 2022 HCP 4	Phillips, Weld	Highway Paving Light Capital Paving	Route 142	Beginning at Route 156 and extending no 12.12 miles to Route 4.	orth
018705.02 2023/24	Rangeley	Aviation Runway/Taxiway Crack Sealing	Stephen A. Bean Municipal Airport	Safety and infrastructure improvements t may include pavement maintenance.	hat \$103,000
018705.06 2022	Rangeley	Policy, Planning and Research Airport - General Planning Studies	Stephen A. Bean Municipal Airport	Safety and infrastructure improvements t may include a master plan update.	hat \$155,000

ID/Year	Municipality	Scope	Name	Description	Total Project Cost
WR 39167 2022 HCP 2	Sandy River Plt	Drainage Maintenance	Route 4	Ditching on Route 4 In Sandy River Plt. Beginning 420 feet north of Greenvale 0 and extending north 2.46 miles.	Cove \$117,000
WR 39789 2022 HCP 4	Strong	Drainage Maintenance	Route 149	Replacing culverts on Route 149 in Stro Beginning at the junction of Route 234 a extending south 2.70 miles to the Know Road.	and
WR 43175 2022 HCP 4	Strong	Bridge and Structural Maintenance	Route 145	Replacing joint and seal on Sandy Rive Bridge (#5161) which carries Route 145 the Sandy River in Strong. Located 100 north of the intersection of Route 4 in St	over feet \$100,000
025105.00 2023/24 HCP 5	Wilton	Highway-Bridges Bridge Replacement	Pond Road	Bridges Bridge (#2102) over Wilson Structure Located 0.03 of a mile southeast of the Road.	
026474.00 2023/24 HCP 2	Wyman Twp	Highway-Bridges Bridge Replacement	Route 27	Stoney Brook Bridge (#5342) over Ston Brook. Located 0.21 of a mile south of C Road.	

Hancock



Hancock ID/Year	Municipality	Scope	Name	Description To	al Project Cost
024129.00		Highway Paving			
2022	Amherst	Rural Highways	Route 9	Beginning 0.68 of a mile northeast of Peake Mountain Drive and extending east 4.45	d
HCP 1		Mill And Fill		miles.	
024975.00 2022	Aurora, Ellsworth, Fletchers Landing Twp,	Highway Paving	Route 179	Beginning 0.61 of a mile north of Route 1A	
HCP 4	Mariaville, Osborn, Waltham	Light Capital Paving	Node IV	and extending north 21.62 miles to Route 9.	
018776.00		Highway Safety and Spot Improvements			
2023/24	Bar Harbor	Urban Highways	Route 3	Beginning at Eden Street and extending eas 0.48 of a mile.	st \$579,000
HCP 2, 3		Drainage Improvements			
022652.00		Highway Safety and Spot Improvements			
2023/24	Bar Harbor	Urban Highways	Route 3	Beginning 0.02 of a mile north of First South Street and extending north 0.19 of a mile.	s541,000
HCP 3		Drainage Improvements			
025071.00		Highway Safety and Spot Improvements			
2022	Bar Harbor	Rural Highways	Route 102	Large culvert (#46319) located 0.05 of a mil north of Pine Heath Road.	e \$60,000
HCP 3		Large Culvert Replacement - PE Only			
025879.00		Highway Paving		Deciming at Natural Drive and extending	
2023 HCP 3	Bar Harbor	Light Capital Paving	Route 233	Beginning at Norway Drive and extending east 3.95 miles to Route 3.	
026574.00		Highway-Bridges		Cromwell Brook #3 Bridge (#0452) over	
2023/24 HCP 5	Bar Harbor	Bridge Improvements	Ledgelawn Avenue	Cromwell Brook. Located 0.03 of a mile north of White Spruce Road.	\$1,500,000
025143.00		Highway Paving			
2023/24	Bar Harbor, Trenton	Rural Highways	Route 3	Beginning 0.20 of a mile east of Oak Point Road and extending southeast 3.37 miles.	
HCP 2		1 1/4" Overlay		9	
025995.00	Beddington,	Highway Construction/Rehabilitation		Beginning 2.76 miles north of the Cherryfield	
2023/24	Deblois, T22 MD BPP	Rural Highways	Route 193	town line and extending northwest 9.54 mile to Route 9.	\$3,820,000
HCP 3		PMRAP DOT Pugmill			
018728.00 2023/24	Blue Hill	Highway-Minor Spans	Route 15	Village Bridge (#2893) over Mill Stream. Located 0.04 of a mile northeast of Water	_
HCP 3	Dide i IIII	Bridge Superstructure Replacement	.todio 10	Street.	\$1,100,000

ID/Year	Municipality	Scope	Name	Description T	otal Project Cost
018777.00 2023/24 HCP 3	Blue Hill	Highway Construction/Rehabilitation Rural Highways Highway Rehabilitation	Route 15	Beginning at the Sedgwick town line and extending north 2.09 miles.	\$1,820,000
021845.01 2023/24 HCP 3	Blue Hill	Highway Safety and Spot Improvements Rural Highways Drainage Improvements	Route 15	Beginning 0.37 of a mile north of Route 17 and extending north 0.15 of a mile.	72 \$125,000
024315.00 2022 HCP 4	Blue Hill	Bicycle/Pedestrian On-Road Sidewalk/Trail Multimodal Improvements	Route 172	Beginning 0.04 of a mile south of Bay Sch Drive and extending north 0.36 of a mile.	ool \$705,000
025655.00 2022 HCP 4	Blue Hill	Highway Safety and Spot Improvements Rural Highways Highway Improvement - PE Only	Route 175	Beginning 0.22 of a mile southeast of Parl Point Road and extending southeast 0.08 a mile.	
025947.00 2022 HCP 3	Blue Hill	Highway Paving Light Capital Paving	Route 172	Beginning at Pleasant Street and extendir north 2.09 miles.	g
025947.00 2022 HCP 4	Blue Hill, Brooklin, Sedgwick	Highway Paving Light Capital Paving	Route 175	Beginning at the north intersection of Rou 172 and extending south 17.92 miles to Route 15.	ie
023531.00 2023/24 HCP 4	Brooklin	Highway Safety and Spot Improvements Rural Highways Large Culvert Replacement	Route 175	Large culvert (#46688) located 0.05 of a n south of Flye Point Road.	nile \$678,000
024443.00 2023/24	Brooksville	Ports-Harbors Piers, Floats and Fenders New Construction	Bucks Harbor Marina	Bucks Harbor Marina Expansion. Located 684 Coastal Road.	at \$176,000
025947.00 2022 HCP 4	Brooksville	Highway Paving Light Capital Paving	Route 176	Beginning at the north intersection of Roul 175 and extending south 10.02 miles.	ie
018809.00 2023/24 HCP 4	Brooksville, Penobscot, Sedgwick	Highway Safety and Spot Improvements Rural Highways Roadside Improvements	Route 176	Ledge removal at various locations. Beginning at Mines Road in Sedgwick and extending north 3.51 miles.	\$67,000

ID/Year	Municipality	Scope	Name	Description T	otal Project Cost
026426.00 2023/24 HCP 1	Bucksport	Highway Safety and Spot Improvements Rural Highways Install Or Replace Traffic Signals	Route 1	Located at the intersection of Route 1 and Route 15.	\$480,000
024975.00 2022 HCP 4	Cherryfield, Franklin, Hancock, T10 SD BPP, T9 SD BPP	Highway Paving Light Capital Paving	Route 182	Beginning at the south intersection with Route 1 and extending north 23.33 miles the north intersection of Route 1.	0
024651.15 2022	Cranberry Isles	System Operations by Others Transit - General Operating Assistance	Rural Transit Operations	Transit Operating Assistance for Federal Transit Administration §5311 for statewide non-urbanized transit. Cranberry Isles ME-2020-027.	
025219.00 2023	Cranberry Isles	System Operations by Others Transit - General Operating Assistance	Rural Transit Operations	Transit Administrative and Operating Assistance for Federal Transit Administrat §5311 for non-urbanized transit. Cranberry Isles Ferry.	
025661.00 2022 HCP 3	Deer Isle	Highway Safety and Spot Improvements Rural Highways Highway Improvement - PE Only	Route 15	Beginning 0.15 of a mile northwest of Hard Hill Road and extending northwest 0.62 of mile.	
WR 42469 2022 HCP 3	Deer Isle	Drainage Maintenance	Route 15	Ditching on Route 15 in Deer Isle. Beginni at the Reach Road intersection in North Dolsle and extending north 1.00 mile to the Deer Isle causeway.	
022356.01 2022 HCP 3	Deer Isle, Stonington	Highway-Bridges Bridge Replacement	Route 15	Mill Hill Bridge (#3063) over Mill Pond Out Located on the Stonington- Deer Isle town line. FHWA BUILD Grant recipient.	
025947.00 2022 HCP 3	Deer Isle, Stonington	Highway Paving Light Capital Paving	Route 15	Beginning at School Street and extending north 11.38 miles.	
025947.00 2022 HCP 4	Deer Isle, Stonington	Highway Paving Light Capital Paving	Sunset Avenue	Beginning at the south intersection of Rou 15 and extending north 6.97 miles to the north intersection of Route 15.	te
WR 42456 2022 HCP 3, 4	Deer Isle, Stonington	Drainage Maintenance	Sunset Road, Route 15	Ditching on Sunset Road and Route 15 in Deer Isle and Stonington. Beginning in Stonington Village extending north 11.18 miles and beginning in Stonington Village and extending north 6.97 miles on Sunset Road.	\$122,000

ID/Year	Municipality	Scope	Name	Description Total	al Project Cost
024975.00 2022 HCP 4	Eastbrook, Franklin, Waltham	Highway Paving Light Capital Paving	Route 200	Beginning at Route 182 and extending north 11.06 miles to Route 179.	
024651.05 2022	Ellsworth	System Operations by Others Transit - General Operating Assistance	Rural Transit Admin/ Operations	Transit Administrative and Operating Assistance for Federal Transit Administration §5311 for statewide non-urbanized transit. Downeast Community Partners ME-2020-027.	\$75,000
025239.00 2023	Ellsworth	System Operations by Others Transit - General Operating Assistance	Rural Transit Admin/ Operations	Transit Administrative and Operating Assistance for Federal Transit Administration §5311 for non-urbanized transit. Downeast Community Partners (DCP).	1 \$180,000
025271.00 2023/24 HCP 1	Ellsworth	Highway Safety and Spot Improvements Rural Highways Safety Improvements	Route 1	Located at the intersection of Route 1 and Route 172.	\$380,000
025461.00 2023/24 HCP 1	Ellsworth	Highway Safety and Spot Improvements Rural Highways Safety Improvements	Route 1A	Located at the intersection of Route 1A and Winkumpaugh Road.	\$275,000
026073.00 2023/24 HCP 1	Ellsworth	Highway Paving Rural Highways Mill And Fill	Route 3/Route 1A	Beginning at Route 1 (Main Street) and extending south 2.01 miles on Route 3. Beginning 0.17 of a mile south of Forrest Avenue and extending south 0.20 of a mile on Route 1A. Continuing on Route 1A at Church Street and extending south 0.09 of a mile.	
026296.00 2022	Ellsworth	Bicycle/Pedestrian Off-Road Trail/Path New Construction - PE Only	Ellsworth Multiuse Pathway	Connection of the Ellsworth Multiuse Trail.	\$370,000
026412.00 2022 HCP 1	Ellsworth	Highway Safety and Spot Improvements Urban Highways Highway Improvement - PE Only	Route 1A	Beginning 0.04 of a mile north of State Stree and extending south 0.62 of a mile.	t \$255,000
025947.00 2022 HCP 4	Ellsworth, Surry	Highway Paving Light Capital Paving	North Bend Road	Beginning at Route 172 and extending north 3.87 miles to Route 1.	
WR 42445 2022 HCP 4	Ellsworth, Lamoine	Drainage Maintenance	Route 184	Ditching and replacing culverts in various locations on Route 184. Beginning at the intersection of Route 1 in Ellsworth and extending southeast 8.54 miles to Lamoine Beach in Lamoine.	\$94,000

ID/Year	Municipality	Scope	Name	Description	Total Project Cost
021785.00 2023/24 HCP 4	Franklin	Highway Safety and Spot Improvements Rural Highways Large Culvert Improvements	Route 182	Cross culvert (#110136) located of mile north of Alder Brook Hill Roa	
022202.00 2022	Frenchboro	Ports-Harbors Piers, Floats and Fenders Reconstruction	Lunt Harbor	Construction of new Frenchboro	dolphin. \$2,890,000
WR 42555 2022 HCP 3, 4	Lamoine, Trenton	Drainage Maintenance	Route 204	Ditching and replacing culverts in locations on Route 204. Beginnin intersection of Route 3 in Trentor extending southeast 6.47 miles to intersection of Seal Point Road in	g at the and \$91,000 o the
026107.00 2023/24 HCP 4	Mariaville	Highway-Bridges Bridge Replacement	Route 181	Tannery Bridge (#3511) over Tar Located 0.16 of a mile north of O Road.	
018359.00 2022 HCP 3	Mount Desert	Highway Safety and Spot Improvements Rural Highways Highway Improvement - PE Only	Route 3	Beginning 0.01 of a mile east of l Dunbar Road and extending sout mile.	
023515.00 2023/24 HCP 3	Mount Desert	Highway-Minor Spans Bridge Replacement	Route 3	Babsons Bridge (#5244) over Me Brook. Located 0.09 of a mile eas 102.	
025879.00 2023 HCP 3	Mount Desert	Highway Paving Light Capital Paving	Route 3	Beginning at Upper Dunbar Roac extending southwest 3.55 miles to 198.	
025879.00 2023 HCP 4	Mount Desert	Highway Paving Light Capital Paving	Route 198	Beginning at Peabody Drive and south 0.83 of a mile.	extending
025947.00 2022 HCP 4	Mount Desert, Tremont	Highway Paving Light Capital Paving	Pretty Marsh Road	Beginning at Route 102A and ext north 12.41 miles to Route 102.	ending
024273.00 2022 HCP 4	Penobscot	Highway Safety and Spot Improvements Rural Highways Large Culvert Replacement	Route 166	Large culvert (#988887) located (mile south of Route 175.	0.16 of a \$599,000

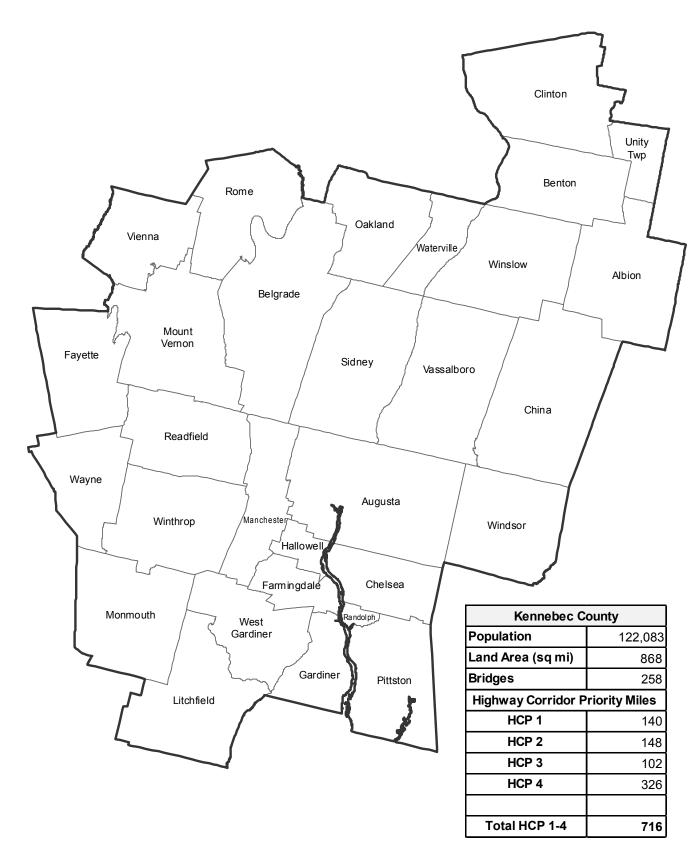
ID/Year	Municipality	Scope	Name	Description T	otal Project Cost
026400.00 2023/24 HCP 4	Penobscot	Highway Safety and Spot Improvements Rural Highways Large Culvert Replacement	Route 199	Large culvert (#165998) located 0.09 of a mile southwest of New Road.	\$545,000
018523.22 2022 HCP 1	Prospect, Verona Island	Highway System Operations Highways - General Facilities Management	Penobscot Narrows Observatory	Operating costs at the Penobscot Narrows Observatory. Located on Route 1 at the Prospect- Verona Island town line.	\$150,000
018523.23 2023 HCP 1	Prospect, Verona Island	Highway System Operations Highways - General Facilities Management	Penobscot Narrows Observatory	Operating costs at the Penobscot Narrows Observatory. Located on Route 1 at the Prospect- Verona Island town line.	\$150,000
018523.24 2024 HCP 1	Prospect, Verona Island	Highway System Operations Highways - General Facilities Management	Penobscot Narrows Observatory	Operating costs at the Penobscot Narrows Observatory. Located on Route 1 at the Prospect- Verona Island town line.	\$150,000
021814.00 2024	Prospect, Verona Island	Department Building and Lot Maintenance Department Buildings and Lots Repairing Damage To State Property	Penobscot Narrows Observatory	Repairs at the Penobscot Narrows Observatory. Located on Route 1 at the Prospect- Verona Island town line.	\$64,000
024595.00 2023/24 HCP 1	Prospect, Verona Island	Highway-Bridges Lighting	Route 1	Penobscot Narrows Bridge and Observato (#6241) over Penobscot River. Located or the Prospect- Verona Island town line.	
021825.00 2022 HCP 4	Sedgwick	Highway Safety and Spot Improvements Rural Highways Large Culvert Improvements - PE Only	Route 172	Large culvert (#47198) located 0.33 of a m south of Hales Hill Road.	sile \$60,000
023753.00 2023/24 HCP 4	Sedgwick	Highway Safety and Spot Improvements Rural Highways Large Culvert Improvements	Route 176	Large culvert (#986663) located 0.01 of a mile southeast of Rocks Lane.	\$525,000
026392.00 2022 HCP 3	Sedgwick	Highway Safety and Spot Improvements Rural Highways Large Culvert Replacement - PE Only	Route 15	Large culvert (#169683) located 0.14 of a mile southwest of Herrick Road.	\$95,000
022204.00 2022 HCP 3	Southwest Harbor	Bicycle/Pedestrian On-Road Sidewalk/Trail New Construction	Main Street	Located on the west side of Main Street. Beginning at Apple Lane and extending so 0.20 of a mile.	outh \$1,110,000

ID/Year	Municipality	Scope	Name	Description Tot	al Project Cost
022516.16 2022 HCP 3	Southwest Harbor	Highway Construction/Rehabilitation Rural Highways Reconstruction	Route 102	Municipal Partnership Initiative Program. Beginning 0.07 of a mile north of Apple Land and extending south 0.27 of a mile.	\$419,000
022630.00 2023/24 HCP 5	Stonington	Highway-Bridges Bridge Replacement	Oceanville Road	Oceanville Bridge (#3696) over Oceanville Thoroughfare. Located 0.38 of a mile west of Hatchs Cove Road.	f \$3,670,000
026390.00 2022 HCP 3	Surry	Highway Safety and Spot Improvements Rural Highways Large Culvert Replacement - PE Only	Route 172	Large culvert (#170575) located 0.85 of a mile north of the Blue Hill town line.	\$95,000
023478.00 2024	Swans Island	Department Building and Lot Maintenance Department Buildings and Lots Addition To Existing Building	Crew Quarters	Swans Island Crew Quarters, 1-2 bedroom expansion.	\$331,000
023020.00 2023/24 HCP 3	Tremont	Highway Safety and Spot Improvements Rural Highways Slope Stabilization/Protection	Shore Road	Beginning 0.16 of a mile north of Earls Way and extending north 0.04 of a mile and continuing north on Route 102A for 0.06 of a mile.	\$745,000
017163.02 2022	Trenton	Bus Intermodal Passenger Facility New Construction	Acadia Gateway Center	FTA Section 20/5320 Transit in Parks Program – Discretionary Grant Award recipient. Design and construction of the intermodal facility and welcome center.	\$3,800,000
017163.03 2022	Trenton	Bus Intermodal Passenger Facility New Construction	Acadia Gateway Center	FTA Section 5339 Capital Assistance Statewide - FFY2020 Discretionary Grant Award recipient. Construction of the intermodal facility and welcome center.	\$26,200,000
018710.05 2023	Trenton	Policy, Planning and Research Airport - General Field Investigations, Studies, And Research	Hancock County - Bar Harbor Airport	Safety and infrastructure improvements that may include easement/land acquisition for Runways 4 and 22 - phase 2.	\$567,000
018710.09 2023/24	Trenton	Aviation Navigation Aids/Lights Removal Of Obstructions	Hancock County - Bar Harbor Airport	Safety and infrastructure improvements that may include obstruction removal on Runway 4 and Runway 22 ends.	
018710.11 2023/24	Trenton	Aviation Airport Buildings Sale Or Purchase Of Lot Or Building	Hancock County - Bar Harbor Airport	Safety and infrastructure improvements that may include easement/land acquisition for Runways 4 and 22 - phase 1.	\$62,000

ID/Year	Municipality	Scope	Name	Description To	tal Project Cost
018710.13 2022	Trenton	Aviation Airport - General Drainage Improvements	Hancock County - Bar Harbor Airport	Safety and infrastructure improvements tha may include investigation and repair as needed airfield stormwater drainage infrastructure.	t \$500,000
018710.15 2022	Trenton	Airport Airport - General Capital Equipment Purchase	Hancock County - Bar Harbor Airport	Safety and infrastructure improvements tha may include acquisition of snow removal equipment.	t \$1,030,000
018710.18 2023/24	Trenton	Airport Airport - General Capital Equipment Purchase	Hancock County - Bar Harbor Airport	Safety and infrastructure improvements tha may include no foam fire fighting system ar snow removal equipment attachment (bucket).	
018710.20 2023/24	Trenton	Aviation Runway/Taxiway Crack Sealing	Hancock County - Bar Harbor Airport	Safety and infrastructure improvements tha may include airfield pavement markings.	t \$258,000
018710.21 2023/24	Trenton	Aviation Navigation Aids/Lights Removal Of Obstructions	Hancock County - Bar Harbor Airport	Safety and infrastructure improvements tha may include obstruction removal - design a permitting to include eagle monitoring.	
018710.22 2022	Trenton	Aviation Runway/Taxiway Drainage Improvements	Hancock County-Bar Harbor Airport	Replace/slip line culvert under Runway 4-2	2. \$310,000
018710.23 2023/24	Trenton	Airport Airport - General Capital Equipment Purchase	Hancock County-Bar Harbor Airport	Safety and infrastructure improvements tha include no-foam fire fighting equipment.	t \$42,000
018710.24 2023	Trenton	Policy, Planning and Research Airport - General Field Investigations, Studies, And Research	Hancock County - Bar Harbor Airport	Safety and infrastructure improvements tha may include a master plan update.	t \$294,000
018710.25 2023/24	Trenton	Aviation Airport - General Reconstruction	Hancock County - Bar Harbor Airport	Safety and infrastructure improvements tha include reconstructing part of Caruso Drive and parking lot.	
023022.00 2023/24 HCP 4	Trenton	Highway Safety and Spot Improvements Rural Highways Large Culvert Replacement	Route 230	Large culvert (#46200) located 0.36 of a mi south of the Ellsworth town line.	le \$700,000

ID/Year	Municipality	Scope	Name	Description	Total Project Cost
023024.00 2022	Trenton	Highway Safety and Spot Improvements Rural Highways	Route 3	Located 0.49 of a mile north of the Bar Harbor town line.	\$75,000
HCP 2		Slope Stabilization/Protection - PE Only		Harbor town line.	ψ. σ,σσσ
024651.06		System Operations by Others	Rural Transit Admin/	Transit Administrative and Operating	tion
2022	Trenton	Transit - General Operating Assistance	Rural Transit Admin/ Operations Assistance for Federal Transit Administratio §5311 for statewide non-urbanized transit. Downeast Transportation ME-2020-027.		
025237.00 2023	Trenton	System Operations by Others Transit - General Operating Assistance	Rural Transit Admin/ Operations	Transit Administrative and Operating Assistance for Federal Transit Administra §5311 for non-urbanized transit. Downeas Transportation (DTI).	
025879.00		Highway Paving			
2023 HCP 4	Trenton	Light Capital Paving	Route 230	Beginning at the Ellsworth town line and extending south 9.33 miles to Route 198.	
025505.00		Highway Safety and Spot Improvements			
2022	Verona Island	Rural Highways	E Side Road	Large culvert (#165852) located 0.24 of a mile north of Wentworth Lane.	\$60,000
HCP 4		Large Culvert Replacement - PE Only			

Kennebec





Kennebec ID/Year	Municipality	Scope	Name	Description To	otal Project Cost
025299.00 2023/24 HCP 4	Albion	Highway-Bridges Bridge Replacement	South Freedom Road	Puddle Duck Bridge (#3107) over 15 Mile Stream. Located 0.11 of a mile north of Knights Road.	\$2,720,000
025943.00 2022 HCP 4	Albion, Freedom	Highway Paving Light Capital Paving	Route 137	Beginning 0.10 of a mile east of North Palermo Road and extending west to Rout 202.	e
020655.07 2022	Augusta	Aviation Apron Reconstruction	Augusta State Airport	Design, permit, construct the remainder of the commercial apron.	\$1,340,000
020655.08 2023/24	Augusta	Aviation Apron Reconstruction	Augusta State Airport	Design and permitting for General Aviation reconstruction and access security gates.	\$283,000
020655.09 2023/24	Augusta	Aviation Apron Reconstruction	Augusta State Airport	Safety and infrastructure improvements the include General Aviation reconstruction an access security gates.	
021672.00 2023/24 HCP 1	Augusta	Highway-Bridges Bridge Replacement	Route 202	Western Avenue/ I-95 Bridge (#5808) over Interstate 95. Located 0.27 of a mile south Old Winthrop Road.	
021872.00 2022	Augusta	Highway-Bridges Bridge Replacement	Water Street	Rines Hill Bridge (#3528) over the Old Mai Central Railroad. Located 0.03 of a mile no of Green Street.	
022717.22 2022	Augusta	Administration Airport - General General Program Administration	Augusta State Airport	Funding for Operations at the State-owned Augusta State Airport (AUG).	\$550,000
022717.23 2023	Augusta	Administration Airport - General General Program Administration	Augusta State Airport	Funding for Operations at the State-owned Augusta State Airport (AUG).	\$550,000
022717.24 2024	Augusta	Administration Airport - General General Program Administration	Augusta State Airport	Funding for Operations at the State-owned Augusta State Airport (AUG).	\$550,000

ID/Year	Municipality	Scope	Name	Description T	otal Project Cost
023126.00 2023/24 HCP 2	Augusta	Highway-Minor Spans Bridge Replacement	Route 17	Spaulding Brook Bridge (#2790) over Spaulding Brook. Located 0.41 of a mile southeast of Cony Road.	\$1,000,000
023961.00 2022	Augusta	Ports-Harbors Ports and Harbors - General Multimodal Improvements	Agency Collaboration	Coordination and plan development betwee The Maine Department of Agriculture, Conservation and Forestry (DACF) and MaineDOT regarding submerged lands are shore harbor management.	\$50,000
024205.00 2022 HCP 1	Augusta	Highway Safety and Spot Improvements Urban Highways Safety Improvements	Route 3	Beginning 0.75 of a mile north of West Riv Road and extending south 0.03 of a mile.	ver \$486,000
024207.00 2022 HCP 2	Augusta	Highway Safety and Spot Improvements Urban Highways Safety Improvements	Route 3	Beginning 0.13 of a mile south of Henry's Way and extending south 0.03 of a mile.	\$484,000
024445.00 2022	Augusta	Highway-Bridges Lighting - PE Only	Route 201	Augusta Memorial Bridge (#5196) over the Kennebec River. Located 0.22 of a mile ex of Gage Street.	
024769.00 2023/24 HCP 2, 4	Augusta	Bicycle/Pedestrian On-Road Sidewalk/Trail New Construction	High-Visibility Crosswalks	High-Visibility Pedestrian Crossing Demonstration project at multiple locations that will include innovative treatments suc as Rectangular Rapid Flashing Beacons (RRFBs), dynamic pedestrian signage, thermoplastic crossings, and in-road lighti	h \$200,000
025273.00 2023/24 HCP 2	Augusta	Highway Safety and Spot Improvements Urban Highways Safety Improvements	Route 201	Located at the intersection of Route 201 a Gage Street.	nd \$700,000
025467.00 2022 HCP 1	Augusta	Highway-Bridges Bridge Improvements - PE Only	Old Belgrade Road	Old Belgrade Road/I-95 Bridge (#5806) ov Interstate 95. Located 0.40 of a mile north Eight Rod Road.	
025751.00 2023/24 HCP 2, 3	Augusta	Highway Safety and Spot Improvements Rural Highways Safety Improvements	Route 201/Route 202	Beginning at Route 105 and extending no 0.64 of a mile on Route 201. Beginning a Route 201 and extending east 0.08 of a m on Route 202. Including exits on the rotary Project funding is contingent on Congressionally Designated Spending approval.	t iile
025767.00 2022 HCP 2	Augusta	Highway Paving Rural Highways Ultra-Thin Bonded Wearing Course	Route 9	Beginning at the Chelsea town line and extending north 0.80 of a mile.	

ID/Year	Municipality	Scope	Name	Description	Total Project Cost
026045.00 2023	Augusta	Multimodal System Operations Airport - General Facilities Management	Augusta State Airport	Replace Roof on the Snow Removal Equipment (SRE) Building.	\$100,000
026047.00 2024	Augusta	Multimodal System Operations Airport - General Facilities Management	Augusta State Airport	Terminal Building renovations.	\$150,000
026049.00 2022	Augusta	Multimodal System Operations Airport - General Facilities Management	Augusta State Airport	Oil water separator upgrade.	\$20,000
026164.00 2022	Augusta	Highway-Bridges Bridge Improvements - PE Only	Route 201	Superstructure improvements to Augusta Memorial Bridge (#5196) over Kennebec River. Located 0.22 of a mile east of Gag Street.	
026336.00 2022 HCP 2	Augusta	Bicycle/Pedestrian On-Road Sidewalk/Trail Safety Improvements - PE Only	Route 11/Route 201/Route 202	Pedestrian safety improvements at the Memorial traffic circle.	\$55,000
026444.00 2023/24 HCP 2	Augusta	Highway-Minor Spans Bridge Replacement	Route 17	Thorne Brook Bridge (#2850) over Thorn Brook. Located 0.28 of a mile southeast Cony Road.	
025765.00 2022 HCP 2	Augusta, Chelsea, Jefferson, Whitefield, Windsor	Highway Paving Rural Highways Ultra-Thin Bonded Wearing Course	Route 17	Beginning at Route 32 and extending we 12.75 miles to Route 9.	st
026130.00 2024	Augusta, Fairfield, Waterville	Highway System Operations Interstate Intelligent Transportation Systems	Interstate 95/Interstate 295	Streaming Cameras.	\$360,000
024365.00 2022 HCP 2	Augusta, Hallowell	Highway Safety and Spot Improvements Rural Highways Highway Improvement - PE Only	Route 201	Beginning at Maple Street and extending north 1.11 miles. Beginning 0.22 of a mile north of Winthrop Street and extending n 0.50 of a mile.	Э
022392.00 2023/24 HCP 2	Augusta, Manchester	Highway Construction/Rehabilitation Rural Highways Highway Rehabilitation	Route 202	Beginning 0.16 of a mile east of the intersection of Granite Hill Road and extending east 1.67 miles.	\$4,600,000

ID/Year	Municipality	Scope	Name	Description Total	Project Cost
025863.00 2023 HCP 4	Augusta, Oakland, Sidney	Highway Paving Light Capital Paving	Middle Road	Beginning 0.44 of a mile south of the Sidney town line and extending north 10.19 miles to Trafton Road.	
025863.00 2023 HCP 4	Augusta, Somerville, Washington, Windsor	Highway Paving Light Capital Paving	Route 105	Beginning at Bolton Hill Road and extending east 18.39 miles to Waldoboro Road.	
WR 43591 2022 HCP 4	Augusta, Sidney	Drainage Maintenance	Middle Road	Ditching and replacing culverts in various places on the Middle Road in Sidney. Beginning at the Augusta compact line and extending north 11.20 miles to the intersection with Middle Road and Route 23.	\$28,000
025627.00 2022	Belgrade	Highways - General Environmental Improvements (Misc.)	Well Claim	Mitigation efforts to offset impacts to wells.	\$2,000,000
WR 43582 2022 HCP 3	Belgrade, Oakland	Drainage Maintenance	Route 11	Ditching and replacing culverts in various places on Route 11 in Belgrade and Oakland. Beginning with the intersection of Route 8 and Route 11 and extending north 4.64 miles to Summer Street.	\$152,000
023186.00 2023/24 HCP 1	Benton	Highway-Bridges Bridge Painting	Interstate 95 Northbound	Interstate 95 NB/ River Road Bridge (#5993) over River Road. Located 0.75 of a mile east of Interstate 95 northbound Exit 133.	\$350,000
023220.00 2023/24 HCP 1	Benton	Highway-Bridges Bridge Painting	Interstate 95 Southbound	I-95 SB/ River Road Bridge (#1455) over River Road. Located 0.53 of a mile east of the Fairfield town line.	\$350,000
023611.00 2022 HCP 1	Benton	Highway-Bridges Bridge Strengthening	Interstate 95	I-95 SB/ River Road Bridge (#1455) over River Road. Located 0.53 of a mile east of the Fairfield town line.	\$608,000
025717.00 2022 HCP 3	Benton	Highway Paving Rural Highways Highway Cyclical Pavement Resurfacing	Route 139	Beginning 0.06 of a mile south of Sebasticook Bridge Road and extending west 1.89 miles.	
025519.00 2022 HCP 1	Benton, Burnham, Clinton, Fairfield, Oakland, Pittsfield, Waterville	Highway Paving Interstate Ultra-Thin Bonded Wearing Course	Interstate 95 Northbound	Beginning 1.47 miles north of the Sidney town line and extending north 18.14 miles.	

ID/Year	Municipality	Scope	Name	Description	Total Project Cost
026460.00 2023/24 HCP 1	Benton, Burnham, Clinton, Pittsfield	Highway Paving Interstate Ultra-Thin Bonded Wearing Course	Interstate 95 Southbound	Beginning 0.13 of a mile north of the New town line and extending south 16.80 miles	
025061.00 2022	Benton, Clinton, Waterville	Highway-Bridges Bridge Joint Replacement	Interstate 95 Northbound	Various bridge joint improvements on Interstate 95 northbound in Clinton, Bento and Waterville.	on, \$900,000
025423.00 2022 HCP 4	Benton, Winslow	Highway Construction/Rehabilitation Rural Highways PMRAP DOT Pugmill	Route 100A	Beginning at Smiley Avenue and extendir northeast 3.45 miles. Continuing on Route 100 for 0.06 of a mile.	
025423.10 2022 HCP 4	Benton, Winslow	Highway Construction/Rehabilitation Rural Highways PMRAP Laydown/Surface HMA	Route 100A	Beginning at Smiley Avenue and extendir northeast 3.45 miles. Continuing on Route 100 for 0.06 of a mile.	
026340.00 2023/24 HCP 1	Bowdoin, Bowdoinham, Gardiner, Richmond, Topsham, West Gardiner	Highway Paving Interstate Ultra-Thin Bonded Wearing Course	Interstate 295 Southbound	Beginning 1.19 miles north of the Gardine town line and extending south 21.63 miles	
024759.00 2022	Bowdoinham, Gardiner, Richmond, Topsham	Policy, Planning and Research Railroad - General Feasibility Studies	Lower Road Branch Railroad	Public advisory process for future use of t rail corridor between Topsham and Gardin	
025943.00 2022 HCP 4	Burnham, Clinton	Highway Paving Light Capital Paving	Route 11	Beginning at Baker Street and extending north 6.48 miles to the Pittsfield town line.	
026284.00 2023/24 HCP 2	Chelsea	Highway Safety and Spot Improvements Rural Highways Safety Improvements	Route 17	Located at the intersection of Route 17 ar Windsor Road.	nd \$500,000
024271.00 2022 HCP 2	China	Highway Safety and Spot Improvements Rural Highways Large Culvert Improvements	Route 202	Large culvert (#266578) located 0.17 of a mile north of the south intersection of Por Road.	
021842.00 2022 HCP 4	China, Vassalboro, Winslow	Highway Construction/Rehabilitation Rural Highways Highway Rehabilitation - PE Only	Route 32	Beginning 1.39 miles north of Village Stre and extending north 5.65 miles. Beginning 0.21 of a mile north of Preble Hill and extending north 2.40 miles to Timber Oak Drive.	g \$300,000

D/Year	Municipality	Scope	Name	Description Total	Il Project Cost
022232.00 2023/24 HCP 5	Clinton	Highway-Bridges Bridge Replacement	River Road	Manley Holt Bridge (#2508) over Carrabassett Stream. Located 0.22 of a mile north of Pishon Ferry Road.	\$3,140,000
025721.00 2022 HCP 3, 4	Clinton	Highway Paving Rural Highways Highway Cyclical Pavement Resurfacing	Hinckley Road	Beginning at Route 11 and extending west 1.28 miles.	
WR 38818 2022 HCP 4	Clinton	Drainage Maintenance	River Road	Replacing culverts (#778164, #778173) on River Road in Clinton.	\$110,000
WR 43556 2022 HCP 3	Clinton	Bridge and Structural Maintenance	Route 23	Painting on George W. Hinckley Bridge (#3389) in Clinton which carriers Hinckley Road over Kennebec River. Located 470 fee east of Route 201.	t \$70,000
WR 43559 2022 HCP 1	Clinton	Bridge and Structural Maintenance	Interstate 95	Replacing bridge rail on I95 SB Bridge (#1454) in Clinton which carries Interstate 95 over Hinckley Road.	\$80,000
026063.00 2023/24 HCP 2	Farmingdale, Hallowell	Highway Paving Rural Highways Mill And Fill	Route 201	Beginning 0.04 of a mile south of 1st Street and extending north 1.07 miles.	
013344.10 2023/24	Gardiner	Bicycle/Pedestrian Off-Road Trail/Path New Construction	Cobbossee Stream Trail	Bicycle-pedestrian trail along the rail line from Water Street to Winter Street.	n \$740,000
013344.20 2022 HCP 5	Gardiner	Bicycle/Pedestrian On-Road Sidewalk/Trail New Construction	Cobbossee Stream Trail	Bicycle-pedestrian trail along Arcade street. Beginning at Bridge Street and extending southwest 0.06 of a mile to Water Street.	\$170,000
025333.00 2022 HCP 4	Gardiner	Bicycle/Pedestrian On-Road Sidewalk/Trail New Construction - PE Only	Main Street	Beginning at Route 201 and extending southeast 0.15 of a mile.	\$75,000
026001.00 2023/24 HCP 2	Gardiner	Highway Paving Rural Highways Mill And Fill	Route 201	Beginning at the Gardiner-Interstate 295 southbound Route 201 Exit ramp and extending northeast 4.77 miles.	

ID/Year	Municipality	Scope	Name	Description To	otal Project Cost
025301.00 2023/24	Gardiner, Randolph	Highway-Bridges Bridge Wearing Surface Replacement	Route 9	Pearl Harbor Remembrance Bridge (#2304 over the Kennebec River. Located 0.11 of a mile west of Route 126.	
025837.00 2023/24 HCP 3	Gardiner, Richmond	Highway Paving Rural Highways Highway Cyclical Pavement Resurfacing	Route 201	Beginning at Route 197 and extending northeast 6.06 miles.	
025463.00 2023/24 HCP 4	Hallowell	Highway-Bridges Bridge Improvements	Litchfield Road	Vaughan Memorial Bridge (#0490) over Vaughan Stream. Located 0.41 of a mile northeast of Smith Road.	\$500,000
025615.00 2023/24 HCP 4	Hallowell	Bicycle/Pedestrian On-Road Sidewalk/Trail New Construction	Winthrop Street	Safe Routes to School (SRTS) pedestrian safety improvements. Beginning at Coos Lane and extending south 0.03 of a mile.	\$60,000
026324.00 2022 HCP 4	Hallowell	Bicycle/Pedestrian On-Road Sidewalk/Trail Safety Improvements - PE Only	Second Street	Beginning at North Street and extending north 0.29 of a mile to Augusta town line.	\$100,000
026406.00 2022 HCP 4, 5	Hallowell	Bicycle/Pedestrian On-Road Sidewalk/Trail Safety Improvements - PE Only	Winthrop Street/Middle Street	Located at the intersection of Winthrop Stream Middle Street.	eet \$75,000
WR 43547 2022	Litchfield	Bridge and Structural Maintenance	Dennis Hill Road, Bog Hill Road	Replace wearing surface on Wharf Bridge (#3329) in Litchfield which carries Dennis Road over Cobbossee Stream. Located 0.0 of a mile east of Stevenstown Road at the Litchfield -West Gardiner town line.	
023655.00 2022 HCP 4	Litchfield, Richmond	Highway-Bridges Bridge Deck Replacement	Thorofare Road	Thorofare Bridge (#3925) over Pleasant Pond. Located on the Litchfield-Richmond town line.	\$885,000
023094.01 2022 HCP 3	Litchfield, West Gardiner	Highway-Bridges Bridge Replacement	Route 126	Babcock Bridge (#2029) over Cobbosseecontee Stream. Located on the Litchfield-West Gardiner town line. FHWA BUILD Grant recipient.	\$3,320,000
025359.00 2023/24 HCP 4	Monmouth	Highway Safety and Spot Improvements Rural Highways Drainage Improvements	Route 132	Beginning 0.16 of a mile south of Welch Avenue and extending north 0.70 of a mile Academy Road.	to \$250,000

ID/Year	Municipality	Scope	Name	Description Total	l Project Cost
026156.00 2023/24 HCP 4	Monmouth	Highway-Minor Spans Bridge Replacement	Cobbossee Road	Bailey Flat Bridge (#3671) over Mud Mills Stream. Located 0.73 of a mile north of Gilman Road.	\$1,000,000
026234.00 2023/24 HCP 5	Monmouth	Highway-Bridges Bridge Replacement	Waggon Road	Waggon Bridge (#0487) over Wilson Street. Located 0.82 of a mile north of Blake Road.	\$1,500,000
WR 43545 2022	Monmouth	Bridge and Structural Maintenance	South Monmouth Road	Repairing wingwalls on South Monmouth Bridge (#3226) in Monmouth which carries South Monmouth Road over Jock Stream. Located 200 feet southeast of Bonin Road.	\$60,000
WR 43587 2022 HCP 4	Monmouth	Drainage Maintenance	Cobbossee Road	Ditching and replacing of culverts in various places on the Cobbossee Road in Monmouth. Beginning at the Gray Mill Road and extending southeast 4.60 miles to the Monmouth-Litchfield town line.	\$119,000
WR 43574 2022 HCP 3	Monmouth, Wales	Drainage Maintenance	Route 9	Ditching and replacing of culverts in various places on Route 9 in Wales and Monmouth. Beginning at the Sabattus-Wales town line and extending north 7.10 miles to the Monmouth-Litchfield town line.	\$182,000
025079.00 2022	Mount Vernon	Communication and Outreach Planning Municipal/Public Outreach	Blake Hill Road	Hopkins Bridge (#2380) over Hopkins Stream. Located 0.20 of a mile east of Pond Road.	\$25,000
WR 43548 2022 HCP 4	Mount Vernon	Bridge and Structural Maintenance	Route 41	Repairing wingwalls on Walton Mill Bridge (#2987) in Mount Vernon which carries Pond Road over Walton Stream. Located 0.69 of a mile north of Sandy River Road.	\$120,000
WR 43588 2022 HCP 4	Mount Vernon	Drainage Maintenance	Route 41	Ditching and replacing of culverts in various places on Route 41 in Mount Vernon. Beginning with the intersection of Sandy River Road and Route 41 and extending 3.63 miles to the Seavey Corner Road.	\$36,000
025107.00 2023/24 HCP 4	Mount Vernon, Rome	Highway-Bridges Bridge Replacement	Castle Island Road	Narrows West Bridge (#5912) over Long Pond. Located 0.01 of a mile west of the Belgrade town line.	\$2,000,000
WR 43579 2022 HCP 3	Oakland	Drainage Maintenance	Route 137	Ditching and replacing culverts in various places on Route 137 in Oakland. Beginning at Powell Avenue and extending northwest 1.52 miles to the Town Farm Road.	\$22,000

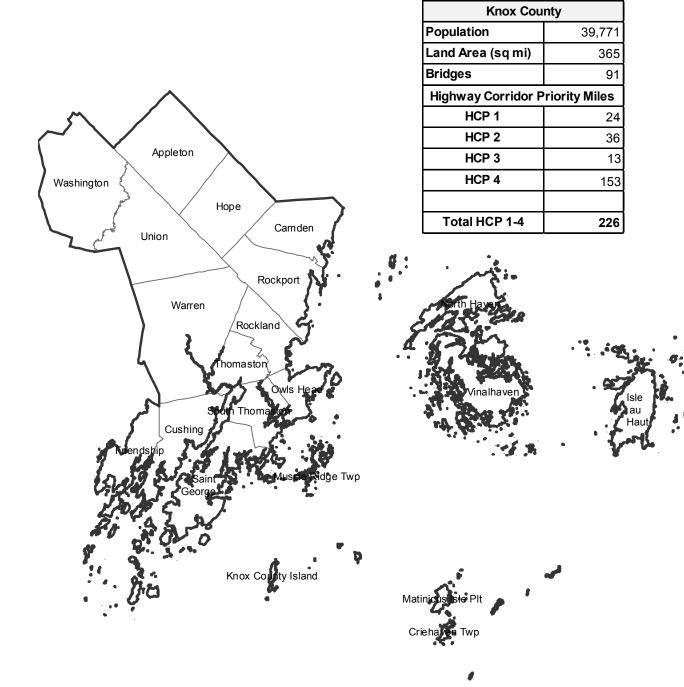
ID/Year	Municipality	Scope	Name	Description	Total Project Cost
025863.00 2023 HCP 4	Oakland, Waterville	Highway Paving Light Capital Paving	Webb Road	Beginning at Snow Pond Road and extere east 2.08 miles to Mitchell Road.	nding
026162.00 2023/24 HCP 2	Pittston	Highway-Minor Spans Bridge Replacement	Route 27	Nehumkeag Bridge (#5283) over Nehum Brook. Located 0.10 of a mile north of Fo Lane.	
025269.00 2023/24 HCP 2, 3	Randolph	Highway Construction/Rehabilitation Urban Highways Intersection Reconstruction	Route 27	Located at the intersection of Route 27 a Route 226.	nd \$550,000
025113.00 2022 HCP 5	Readfield	Bicycle/Pedestrian On-Road Sidewalk/Trail Multimodal Improvements - PE Only	Church Road	Beginning at Main Street and extending 0.33 of a mile to connect to the town's recreational complex.	north \$85,000
025465.00 2022 HCP 1	Sidney	Highway-Bridges Bridge Improvements - PE Only	Lyons Road	Lyons Road/1-95 SB Bridge (#1463) ove 95 Southbound, located 0.35 of a mile w of Perry Drive. Lyons Road/I-95 NB Bridg (#5783), located 0.30 of a mile west of P Drive.	est ge \$250,000
025469.00 2022 HCP 1	Sidney	Highway-Bridges Bridge Improvements - PE Only	Drummond Road	Drummond Road/I-95 Bridge (#5784) ov Interstate 95. Located 0.87 of a mile wes Route 104.	
025473.00 2022 HCP 1	Sidney	Highway-Bridges Bridge Improvements - PE Only	Dinsmore Road	Dinsmore Road/I-95 Bridge (#5782) over Interstate 95. Located 1.12 miles east of Route 104.	\$250,000
WR 43236 2022 HCP 4	Sidney	Drainage Maintenance	Middle Road	Replacing culverts (#50556, #50569, #50 #50577, #133633) on Middle Road in Sid	
WR 43544 2022 HCP 4	Sidney	Bridge and Structural Maintenance	Route 104	Repairing concrete and wingwalls on Tov Farm Brook Bridge (#5073) in Sidney wh carries West River Road over Town Farn Brook. Located 300 feet south of Town F Road.	ich ⁰ \$160,000
018803.00 2023/24 HCP 4	Vassalboro	Highway Construction/Rehabilitation Rural Highways Highway Rehabilitation	Route 32	Beginning 1.14 miles north of Gray Road extending north 0.73 of a mile. Project funding is contingent on Congressionally Designated Spending approval.	

ID/Year	Municipality	Scope	Name	Description To	tal Project Cost
026442.00 2023/24 HCP 4	Vassalboro	Highway-Minor Spans Bridge Replacement	Bog Road	Meadow Brook Bridge (#5856) over Meado Brook. Located 0.46 of a mile west of Bradley Lane.	w \$1,500,000
025121.00 2023/24 HCP 2	Vassalboro, Winslow	Highway Paving Rural Highways 1 1/4" Overlay	Route 201	Beginning 0.02 of a mile north of Old Quarr Road and extending north 4.42 miles.	y
018707.02 2022	Waterville	Policy, Planning and Research Airport - General Planning Studies	Waterville, Robert LaFleur Airport	Safety and infrastructure improvements tha may include a vegetation management plar and master plan update.	
018707.07 2023/24	Waterville	Aviation Runway/Taxiway Crack Sealing	Waterville, Robert LaFleur Airport	Safety and infrastructure improvements tha include crack seal, crack repair, and pavement marking.	t \$172,000
021894.01 2022 HCP 1	Waterville	Highway-Bridges Bridge Replacement	Interstate 95 Southbound	I-95 SB/ Webb Road Bridge (#1461) over Webb Road. Located 1.41 miles north of th Sidney town line. FHWA INFRA Grant recipient.	e \$5,320,000
021900.01 2022 HCP 1	Waterville	Highway-Bridges Bridge Replacement	Interstate 95 Northbound	I-95 NB/ Webb Road Bridge (#5813) over Webb Road. Located 1.41 miles north of th Sidney town line. FHWA INFRA Grant recipient.	ne \$5,320,000
023138.00 2022 HCP 2	Waterville	Highway-Bridges Bridge Replacement	Route 201	Ticonic Bridge (#2854) over Kennebec Rive Located on the Waterville-Winslow town lin FHWA BUILD Grant recipient.	
023178.00 2022	Waterville	Highway-Bridges Bridge Painting	Interstate 95 Northbound	I-95 NB/County Road Bridge (#5816) over County Road. Located 0.51 of a mile west of Interstate 95 northbound Exit 130.	of \$500,000
023182.00 2022 HCP 1	Waterville	Highway-Bridges Bridge Painting	Interstate 95 Northbound	I-95 NB/Messalonskee Stream Bridge (#5817) over Messalonskee Stream. Locate 0.36 of a mile south of Interstate 95 northbound Exit 130.	ed \$1,800,000
023184.00 2022 HCP 1	Waterville	Highway-Bridges Bridge Painting	Interstate 95 Northbound	Specialist Wade A Slack Memorial Bridge (#5818) over Route 104. Located 0.25 of a mile east of Interstate 95 northbound Exit 130.	\$300,000

ID/Year	Municipality	Scope	Name	Description To	tal Project Cost
023206.00 2022	Waterville	Highway-Bridges Bridge Painting	Interstate 95 Southbound	I-95 SB/County Road Bridge (#1459) over County Road. Located 1.69 miles south of the Fairfield town line.	\$500,000
023208.00 2022 HCP 1	Waterville	Highway-Bridges Bridge Painting	Interstate 95 Southbound	I-95 SB/Messalonskee Bridge (#1458) over Messalonskee Stream. Located 1.54 miles southwest of the Fairfield town line.	\$1,800,000
023210.00 2022 HCP 1	Waterville	Highway-Bridges Bridge Painting	Interstate 95 Southbound	Specialist Wade A Slack Memorial Bridge (#1457) over Route 104. Located 0.92 of a mile southwest of the Fairfield town line.	\$300,000
023505.00 2022 HCP 1	Waterville	Highway-Bridges Bridge Replacement	Armstrong Road	Armstrong Road/ I-95 Bridge (#5815) over Interstate 95. Located 0.05 of a mile east of Marston Road.	\$10,100,000
024651.07 2022	Waterville	System Operations by Others Transit - General Operating Assistance	Rural Transit Admin/ Operations	Transit Administrative and Operating Assistance for Federal Transit Administratio §5311 for non-urbanized transit. Kennebec Valley Community Action Program (KVCAP ME-2020-027.	\$628,000
025235.00 2023	Waterville	System Operations by Others Transit - General Operating Assistance	Rural Transit Admin/ Operations	Transit Administrative and Operating Assistance for Federal Transit Administratio §5311 for non-urbanized transit. Kennebec Valley Community Action Program (KVCAP	\$628,000
025723.00 2022 HCP 3	Waterville	Highway Paving Rural Highways Highway Cyclical Pavement Resurfacing	Route 104	Beginning 0.02 of a mile north of Webb Roa and extending north 1.68 miles.	d
025943.00 2022 HCP 2	Waterville	Highway Paving Light Capital Paving	Route 11	Beginning at Kennedy Memorial Drive and extending east 1.32 miles to Route 201.	
025943.00 2022 HCP 2	Waterville	Highway Paving Light Capital Paving	Route 137B	Beginning at Spring Street and extending west 0.28 of a mile to Route 104.	
026017.00 2022	Waterville	Rail Line/Track Rehabilitation	Pan Am Rail	Consolidated Rail Infrastructure and Safety Improvements (CRISI) on Pan Am Railways Pine Tree Corridor.	\$42,000,000

ID/Year	Municipality	Scope	Name	Description Tot	al Project Cost
026152.00 2022 HCP 1	Waterville	Highway-Bridges Bridge Improvements - PE Only	Trafton Road /	Trafton Road/ I-95 Bridge (#5812) over Interstate I-95. Located 0.17 of a mile west of Eight Rod Road.	of \$200,000
WR 43546 2022 HCP 3	West Gardiner	Bridge and Structural Maintenance	Route 126	Repairing wingwalls on Cold Stream Bridge (#2165) in West Gardiner which carries Lewiston Road over Cold Stream. Located 0.24 of a mile east of Indiana Road.	\$65,000
021841.00 2022 HCP 2	Windsor	Highway Safety and Spot Improvements Rural Highways Highway Improvement - PE Only	Route 17	Located at the intersection of Route 17 and Route 32.	\$180,000
022268.00 2023/24 HCP 4	Winslow	Highway-Bridges Bridge Replacement	Garland Road	Fish Bridge (#0509) over Winslow Stream. Located 0.10 of a mile southwest of the Benton town line.	\$1,960,000
023803.00 2023/24 HCP 4	Winslow	Highway Safety and Spot Improvements Rural Highways Large Culvert Improvements	Route 100A	Large culvert (#93710) located 0.55 of a mile south of Heywood Road.	\$256,000
WR 43610 2022 HCP 4	Winslow	PMRAP	Route 100A	Producing, hauling, and providing additional support activities for the placement of plant mix recycled asphalt pavement (PMRAP). Beginning at intersection of Smiley Avenue and extending northeast 3.40 miles.	\$300,000

Knox





Knox ID/Year	Municipality	Scope	Name	Description	Total Project Cost
025939.00 2022 HCP 2, 4	Appleton, Belmont, Searsmont, Union	Highway Paving Light Capital Paving	Route 131	Beginning at Route 17 and extending no 15.44 mile to Route 3.	rth
025939.00 2022 HCP 4	Appleton, Camden, Hope	Highway Paving Light Capital Paving	Route 105	Beginning at Route 131 and extending southeast 11.30 miles to Route 1.	
WR 40031 2022 HCP 4	Appleton, Camden, Hope	Drainage Maintenance	Route 105	Ditching and replacing of culverts in variable places on Route 105 in Appleton, Hope a Camden. Beginning with the intersection Route 131 and Route 105 and extending southeast 11.28 miles to Route 1.	and of ¢222,000
024967.00 2022 HCP 3, 4	Belfast, Camden, Lincolnville, Northport	Highway Paving Light Capital Paving	Route 52	Beginning 0.68 of a mile south of the Lincolnville town line and extending north 14.00 miles.	n
018283.00 2022 HCP 1	Camden	Highway Construction/Rehabilitation Rural Highways Reconstruction	Route 1	Beginning 0.56 of a mile north of Sagam Farm Road and extending north 1.54 mil Project funding is contingent on Congressionally Designated Spending approval.	
022608.00 2022 HCP 1	Camden	Highway-Minor Spans Bridge Replacement	Route 1	Spring Brook Bridge (#2794) over Spring Brook. Located 0.94 of a mile southwest the Lincolnville town line. Project funding contingent on Congressionally Designate Spending approval.	t of g is \$3,760,000
022610.00 2022 HCP 1	Camden	Highway-Minor Spans Bridge Replacement	Route 1	Great Brook Bridge (#2326) over Great Brook. Located 0.05 of a mile south of Drive. Project funding is contingent on Congressionally Designated Spending approval.	yer \$1,200,000
022839.00 2022 HCP 1	Camden	Highway Safety and Spot Improvements Rural Highways Slope Stabilization/Protection	Route 1	Located 0.03 of a mile northeast of Hard Avenue.	en \$1,100,000
023142.00 2023/24 HCP 1	Camden	Highway-Bridges Bridge Improvements	Route 1	Main Street Bridge (#2497) over Megunt River. Located 0.03 of a mile south of Ala Avenue.	
024439.00 2023/24	Camden	Ports-Harbors Piers, Floats and Fenders New Construction	Sea Street	Marina Expansion Project. Located at 59 Street.	Sea \$3,500,000

ID/Year	Municipality	Scope	Name	Description To	otal Project Cost
025095.00 2022 HCP 5	Camden	Highway-Bridges Bridge Removal	Rawson Avenue	Rawson Avenue Bridge (#3173) over Megunticook River. Located 0.05 of a mile southwest of Washington Street.	\$500,000
025095.01 2022	Camden	Bicycle/Pedestrian Bridge New Construction	Rawson Avenue	Rawson Avenue Pedestrian Bridge over Megunticook River. Located 0.05 of a mile southwest of Washington Street.	\$250,000
025613.00 2023/24 HCP 1, 4	Camden	Bicycle/Pedestrian On-Road Sidewalk/Trail Safety Improvements	Route 1	Improvements to multiple pedestrian crossings on Route 1. Beginning at Free Street and extending south.	\$275,000
024967.00 2022 HCP 4	Camden, Hope	Highway Paving Light Capital Paving	Barnes Town Road	Beginning at Hatchet Mountain Road and extending southeast 7.02 miles to Route 1.	
024967.00 2022 HCP 4	Camden, Rockport	Highway Paving Light Capital Paving	Pascal Avenue	Beginning at Route 1 and extending north 2.21 miles to Route 1.	
WR 38821 2022 HCP 4	Cushing	Drainage Maintenance	River Road	Replacing culverts (#95702, #95706), #95714) on River Road in Cushing.	\$175,000
024651.14 2022	Isle au Haut	System Operations by Others Transit - General Operating Assistance	Rural Transit Operations	Transit Operating Assistance for Federal Transit Administration §5311 for statewide non-urbanized transit. Isle au Haut ME-202027.	20- \$120,000
025221.00 2023	Isle au Haut	System Operations by Others Transit - General Operating Assistance	Rural Transit Operations	Transit Operating Assistance for Federal Transit Administration §5311 for non-urbanized transit. Isle au Haut Ferry.	\$120,000
026572.00 2023/24	North Haven	Transfer Bridges Bridge Improvements	North Haven Ferry Facility	North Haven Ferry Transfer Bridge (#6344 located 0.06 of a mile south of Main Street	
018713.02 2022	Owls Head	Aviation Runway/Taxiway Rehabilitation	Knox County Regional Airport	Safety and infrastructure improvements that may include hangar taxiway - Phase 2.	at \$1,850,000

ID/Year	Municipality	Scope	Name	Description	Total Project Cost
018713.06 2023/24	Owls Head	Aviation Runway/Taxiway Reconstruction	Knox County Regional Airport	Safety and infrastructure improvements t may include hangar taxiway.	hat \$1,140,000
018713.08 2023/24	Owls Head	Aviation Runway/Taxiway Resurfacing	Knox County Regional Airport	Safety and infrastructure improvements t may include miscellaneous pavement projects.	hat \$1,140,000
018713.11 2022	Owls Head	Airport Airport - General Capital Equipment Purchase	Knox County Regional Airport	Safety and infrastructure improvements t may include acquisition of snow removal equipment.	hat \$927,000
024967.00 2022 HCP 4	Owls Head	Highway Paving Light Capital Paving	Ash Point Drive	Beginning at Dublin Road and extending north 1.67 miles to North Shore Drive.	
024967.00 2022 HCP 4	Owls Head	Highway Paving Light Capital Paving	North Shore Road	Beginning at Ash Point Drive and extend west 0.18 of a mile to Route 73.	ing
024967.00 2022 HCP 4	Owls Head	Highway Paving Light Capital Paving	North and South Shore Road	Beginning at Ash Point Drive and extend northeast 4.91 miles.	ing
024967.00 2022 HCP 4	Owls Head, South Thomaston	Highway Paving Light Capital Paving	Dublin Road	Beginning at Route 73 and extending eas 2.15 miles to Ash Point Drive.	st
018793.00 2023/24 HCP 3	Rockland	Highway Paving Urban Highways Mill And Fill	Route 73	Beginning at Route 1 in Rockland and extending south 0.90 of a mile.	
022458.00 2023/24 HCP 1	Rockland	Highway Paving Rural Highways 1 1/4" Overlay	Route 1	Beginning at the Thomaston town line an extending northeast 1.32 miles.	d
023000.00 2022	Rockland	Ports-Harbors Piers, Floats and Fenders New Construction	Fish Pier	Located at the intersection of Weeks Streamd Commercial Street.	eet \$500,000

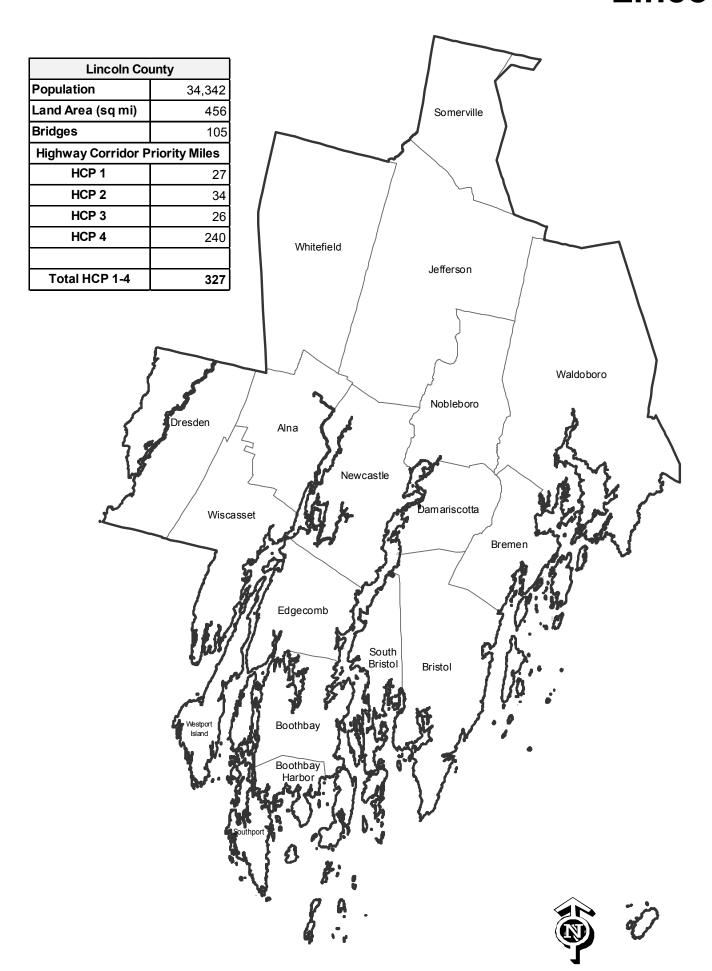
ID/Year	Municipality	Scope	Name	Description	Total Project Cost
023282.00 2022	Rockland	Ports-Harbors Piers, Floats and Fenders New Construction	Yachting Solutions Boat Basin	Facility upgrades. Located at Yachting Solutions Boat Basin.	\$1,780,000
026312.00 2023/24 HCP 1, 2	Rockland	Bicycle/Pedestrian On-Road Sidewalk/Trail Safety Improvements	Various Locations	Installation of multiple rectangular rapid flashing beacons. Located on Park Street Maverick Street, Rankin Street, and Main Street.	
026314.00 2022 HCP 1, 2, 5	Rockland	Bicycle/Pedestrian On-Road Sidewalk/Trail Safety Improvements - PE Only	Maverick Street/Route 1/Route 1A	Pedestrian safety improvements at the intersections of Route 1, Route 1A, and Maverick Street.	\$90,000
026570.00 2022	Rockland	Multimodal System Operations Ferry - General Facilities Management	Port Terminal Road	Located 0.03 of a mile east of Main Stree	^{et.} \$150,000
018794.00 2023/24 HCP 1	Rockland, Rockport	Highway Paving Urban Highways Mill And Fill	Route 1	Beginning 0.03 of a mile north of Route 1 and extending north 0.89 of a mile.	А
024153.00 2022 HCP 2	Rockland, Rockport, Warren	Highway Paving Rural Highways 1 1/4" Overlay	Route 90	Beginning 0.20 of a mile north of Mountai Road and extending north 7.19 miles. Includes 0.03 of a mile on Route 90 westbound.	in
025447.00 2022 HCP 4	Rockport	Highway-Bridges Bridge Improvements - PE Only	Pascal Avenue	Rockport Bridge (#2724) over Goose Rive Located 0.03 of a mile north of High Street	
025955.03 2023/24 HCP 2	Rockport	Highway Safety and Spot Improvements Rural Highways Intersection Improvements W/ Signal	Route 17	Located at the intersection of Route 17 at Route 90.	nd \$13,000
024967.00 2022 HCP 4	Saint George	Highway Paving Light Capital Paving	Route 131	Beginning 0.03 of a mile south of Factory Road and extending north 4.28 miles.	
025515.00 2023/24 HCP 4	Saint George	Highway Safety and Spot Improvements Rural Highways Large Culvert Replacement	Route 73	Large culvert (#46906) located 0.87 of a northwest of Dennison Road.	mile \$660,000

ID/Year	Municipality	Scope	Name	Description	Total Project Cost
023759.00 2023/24 HCP 4	Saint George, South Thomaston	Highway Construction/Rehabilitation Rural Highways PMRAP DOT Pugmill	Route 73	Beginning 0.03 of a mile south of Island F and extending west 3.43 miles.	toad \$1,330,000
026290.00 2022	Thomaston	Bicycle/Pedestrian On-Road Sidewalk/Trail New Construction - PE Only	Mill River Multiuse Pathway	Multiuse pathway across Mill River to connect existing walking and biking trails the east-bank residential district.	to \$90,000
023619.00 2022 HCP 1	Thomaston, Warren	Highway-Bridges Bridge Substructure Rehabilitation	Route 1	James Andrew Griffith Bridge (#2786) ove St. George River. Located on the Warren Thomaston town line.	
024237.00 2022 HCP 2	Union	Highway Safety and Spot Improvements Rural Highways Large Culvert Rehabilitation	Route 17	Large culvert (#46462) located 0.06 of a reast of Town House Road.	nile \$725,000
WR 43573 2022 HCP 4	Union	Drainage Maintenance	Route 235	Ditching and replacing of culverts in vario places on Route 235 in Union. Beginning the Warren-Union town line and extending north 2.92 miles to Route 17.	at
025861.00 2023 HCP 4	Union, Waldoboro, Warren	Highway Paving Light Capital Paving	Route 235	Beginning at Route 1 and extending north 9.38 miles to Route 17.	
023821.00 2022	Vinalhaven	Department Building and Lot Maintenance Department Buildings and Lots Construction Of New Building	Crew Quarters	Vinalhaven crew quarters expansion.	\$275,000
WR 43621 2022	Vinalhaven	Bridge and Structural Maintenance	Lane Island Road	Repairing piers on Lanes Island Bridge (#5270) in Vinalhaven which carries Lane Island Road over Tidal Flow. Located 315 feet south of the Round The Mountain Ro	\$45,000
021835.00 2023/24 HCP 4	Warren	Highway Safety and Spot Improvements Urban Highways Large Culvert Replacement	Route 235	Large culvert (#46645) located 0.06 of a r north of the Waldoboro town line.	nile \$880,000
023230.00 2023/24 HCP 5	Warren	Highway-Bridges Bridge Replacement	Western Road	Fuller Bridge (#3784) over Fuller Brook. Located 0.25 of a mile north of the North Pond Road.	\$2,000,000

ID/Year	Municipality	Scope	Name	Description To	otal Project Cost
023649.00 2022 HCP 2	Warren	Highway-Bridges Bridge Substructure Rehabilitation	Route 90	St. George River Bridge (#5654) over St. George River. Located 0.04 of a mile southwest of Company Lane.	\$391,000
025471.00 2023/24 HCP 4	Warren	Highway Safety and Spot Improvements Rural Highways Drainage Improvements	Main Street	Beginning 0.09 of a mile east of Western Road and extending east 0.25 of a mile.	\$350,000
026154.00 2023/24 HCP 2	Warren	Highway-Bridges Bridge Deck Replacement	Route 90	St. George River Bridge (#5654) over St. George River. Located 0.32 of a mile southwest of Route 131.	\$3,300,000
026396.00 2023/24 HCP 2	Warren	Highway Safety and Spot Improvements Rural Highways Large Culvert Replacement	Route 90	Large culvert (#46641) located 1.19 miles north of Billings Road.	\$910,000
026168.00 2023/24 HCP 4	Washington	Highway-Bridges Bridge Replacement	Route 105	Farrar Bridge (#3929) over Jackson Strear Located 0.51 of a mile west of Vanner Roa	

Lincoln

Lincoln



Lincoln ID/Year	Municipality	Scope	Name	Description 1	otal Project Cost
025861.00 2023 HCP 4	Alna, Newcastle	Highway Paving Light Capital Paving	Sheepscot Road	Beginning at Route 27 and extending northwest 4.04 miles to Route 218.	
WR 43585 2022 HCP 4	Alna, Wiscasset	Drainage Maintenance	Route 218	Ditching on Route 218 in Wiscasset and Alna. Beginning at the Wiscasset-Alna tow line and extending north 6.52 miles to the Alna-Whitefield town line.	vn \$118,000
024965.00 2022 HCP 4	Boothbay	Highway Paving Light Capital Paving	Barters Island Road/Corey Lane	Beginning at Kimbleton Town Road and extending east 2.61 miles to Route 27.	
024965.00 2022 HCP 4	Boothbay	Highway Paving Light Capital Paving	Route 96	Beginning at the Boothbay Harbor town line and extending south 4.40 miles.	ne
WR 38817 2022 HCP 4	Boothbay	Drainage Maintenance	River Road	Replacing culverts (#123931, #123930) or River Road in Boothbay.	n \$300,000
023807.00 2023/24	Boothbay Harbor	Ports-Harbors Piers, Floats and Fenders Rehabilitation	The Footbridge and Town Landing	Located at the intersection of Boothbay House Hill and Commercial Street.	\$563,000
024619.00 2023/24	Boothbay Harbor	Ports-Harbors Piers, Floats and Fenders Rehabilitation	Fishermen's Co-op	Station improvements. Located off Atlantic Avenue.	\$521,000
024965.00 2022 HCP 2	Boothbay Harbor	Highway Paving Light Capital Paving	Route 27S	Beginning at the north intersection of Rou 27 and extending south 0.44 of a mile to t south intersection of Route 27.	te he
025861.00 2023 HCP 4	Boothbay Harbor	Highway Paving Light Capital Paving	Atlantic Avenue	Beginning at Sunset Road and extending north 1.10 miles to Oak Street.	
021751.01 2022 HCP 4	Boothbay Harbor, Southport	Highway-Bridges Bridge Rehabilitation	Route 27	Southport Bridge (#2789) over Townsend Gut. Located at Boothbay Harbor - Southp town line. FHWA BUILD Grant recipient.	oort \$13,000,000

ID/Year	Municipality	Scope	Name	Description 1	otal Project Cost
024965.00 2022 HCP 2, 4	Boothbay Harbor, Southport	Highway Paving Light Capital Paving	Route 27	Beginning at Town Landing Road and extending north 7.62 miles to Route 96.	
024965.00 2022 HCP 4	Boothbay, Boothbay Harbor	Highway Paving Light Capital Paving	Lake Side/Mckown Point Road	Beginning 0.04 of a mile east of Rock Roa and extending west 3.19 miles to Barters Island Road.	ad
025749.00 2023/24 HCP 2	Boothbay, Boothbay Harbor, Edgecomb	Highway Paving Rural Highways Cold-In-Place Recycle	Route 27/Cross Road	Beginning 0.05 of a mile south of Route 9 and extending north 1.09 miles. Beginning 0.49 of a mile north of Route 96 and extending north 9.16 miles. Project fundin contingent on Congressionally Designated Spending approval.	g is
024965.00 2022 HCP 4	Boothbay, Edgecomb, Newcastle	Highway Paving Light Capital Paving	River Road	Beginning at Route 27 and extending nort 9.39 miles.	h
024283.00 2022 HCP 4	Bremen	Highway Safety and Spot Improvements Rural Highways Large Culvert Replacement	Route 32	Large culvert (#900617) located 0.44 of a mile north of Biscay Road.	\$638,000
024965.00 2022 HCP 4	Bremen	Highway Paving Light Capital Paving	Turner Road	Beginning at Biscay Road and extending 3.03 miles to Route 32.	east
024965.00 2022 HCP 4	Bremen, Damariscotta	Highway Paving Light Capital Paving	Biscay Road	Beginning at Route 32 and extending northwest 5.10 miles to Route 1B.	
024965.00 2022 HCP 4	Damariscotta	Highway Paving Light Capital Paving	School Street	Beginning at Route 129 and extending no 0.86 of a mile to Route 1B.	rth
025337.00 2022 HCP 2	Damariscotta	Bicycle/Pedestrian On-Road Sidewalk/Trail New Construction - PE Only	Main Street	Beginning 0.01 of a mile south of Church Street and extending north 0.36 of a mile.	\$60,000
026019.00 2023/24 HCP 1	Damariscotta	Highway Safety and Spot Improvements Rural Highways Safety Improvements	Route 1	Located at the intersection of Route 1 and Belvedere Road.	\$3,100,000

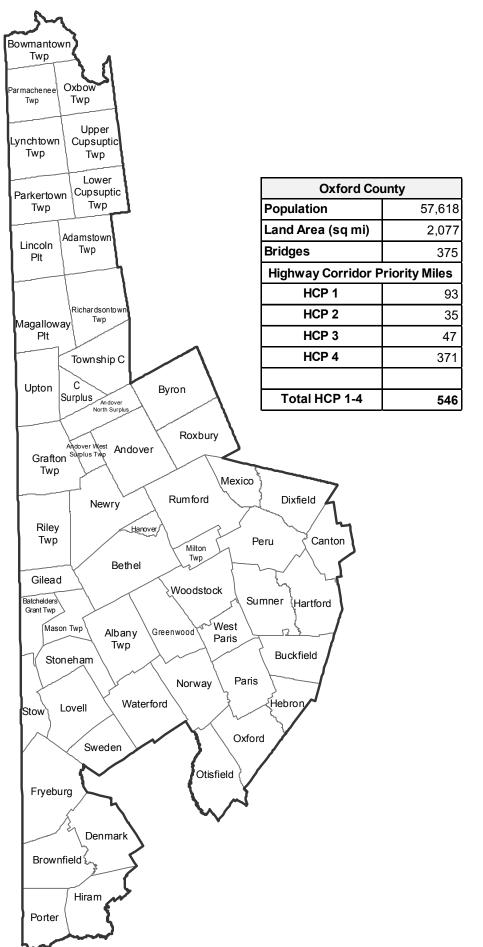
ID/Year	Municipality	Scope	Name	Description	Total Project Cost
025289.00 2022 HCP 1	Damariscotta, Newcastle	Highway-Bridges Bridge Joint Replacement	Route 1	Various bridge joint improvements on bri (#5887, #5888, #5889, and #5890).	dges \$700,000
025445.00 2022 HCP 1, 2	Damariscotta, Newcastle, Nobleboro	Highway Paving Rural Highways Mill And Fill	Route 1	Beginning 0.05 of a mile north of Lynch F and extending north 9.36 miles.	Road
023132.00 2023/24 HCP 4	Dresden	Highway-Bridges Bridge Replacement	Route 197	Middle Bridge (#3341) over Eastern Rive Located 0.28 of a mile west of Route 127	
024965.00 2022 HCP 4	Edgecomb	Highway Paving Light Capital Paving	Eddy Road	Beginning at Route 27 and extending nor 1.55 miles to Route 1.	th
024965.00 2022 HCP 4	Edgecomb	Highway Paving Light Capital Paving	McKay Road	Beginning at Route 27 and extending eas	st
026799.00 2023/24 HCP 4	Edgecomb	Highway Safety and Spot Improvements Urban Highways Large Culvert Replacement	River Road	Large culvert (#123913) located 0.94 of a mile north of McKay Road.	\$725,000
WR 40871 2022 HCP 4	Edgecomb	Drainage Maintenance	River Road	Replacing culvert (#123913) on River Ro Located 220 feet south of the Khole Roa Edgecomb.	
WR 43550 2022	Edgecomb	Bridge and Structural Maintenance	Mill Road	Replace wearing surface on West Cove Bridge (#0613) in Edgecomb which carrie Mill Road over Back River. Located 0.47 mile southwest of Nichols Road.	
025283.00 2022 HCP 1	Edgecomb, Wiscasset	Highway Paving Rural Highways Mill And Fill	Route 1	Beginning 0.01 of a mile southwest of Le Street and extending northeast 0.43 of a mile. Continuing at Railroad Avenue and extending east 1.28 miles. Including Dor E. Davey Bridge (#2262) and Cod Cove Bridge (#2160).	
023092.00 2022 HCP 2	Jefferson	Highway-Minor Spans Bridge Replacement	Route 17	Davis No.1 Bridge (#2218) over Brann B Located 0.51 of a mile east of Route 32.	rook. \$1,770,000

ID/Year	Municipality	Scope	Name	Description To	tal Project Cost
024197.00 2023/24 HCP 4	Jefferson	Highway Construction/Rehabilitation Rural Highways PMRAP DOT Pugmill	Route 126	Beginning at Gardiner Road and extending northeast 0.45 of a mile.	\$164,000
024965.00 2022 HCP 4	Jefferson, Newcastle	Highway Paving Light Capital Paving	Route 213	Beginning at Jones Woods Road and extending north 9.26 miles.	
025861.00 2023 HCP 2, 4	Jefferson, Newcastle, Nobleboro	Highway Paving Light Capital Paving	Route 215	Beginning at Route 1B and extending north 17.23 miles to Route 32.	
024355.00 2023/24 HCP 2	Newcastle	Highway Safety and Spot Improvements Urban Highways Drainage Improvements	Route 1B/Route 215	Beginning at Pump Street and extending northwest 0.09 of a mile, including the Rou 1B ramp and 0.07 of a mile on Route 215 beginning at Route 1B.	e \$955,000
025449.00 2023/24 HCP 4	Newcastle	Highway-Minor Spans Bridge Replacement	Route 215	Meadow Brook Bridge (#2535) over Deer Meadow Brook. Located 4.09 miles west of Bunker Hill Road.	\$1,500,000
025861.00 2023 HCP 4	Newcastle	Highway Paving Light Capital Paving	Route 215S	Beginning at the north intersection of Route 215 and extending south 0.27 of a mile to t south intersection of Route 215.	
WR 43581 2022 HCP 4	Newcastle, Nobleboro	Drainage Maintenance	Route 215	Replacing culverts in various places on Route 215 in Newcastle and Nobleboro. Beginning with the intersection of Route 1 and Route 215 and extending north 3.79 miles to the Bunker Hill Road.	\$24,000
025361.00 2023/24 HCP 4	Nobleboro	Highway Construction/Rehabilitation Minor Collectors Highway Rehabilitation	East Pond Road	Beginning 0.43 of a mile south of S Shore Road and extending south 0.16 of a mile.	\$635,000
024161.10 2022 HCP 1	Nobleboro, Waldoboro	Highway Paving Rural Highways 1 1/4" Overlay	Route 1	Beginning 0.07 of a mile east of East Pond Road and extending east 3.31 miles.	
WR 43575 2022 HCP 4	Somerville, Washington	Drainage Maintenance	Route 105	Ditching and replacing of culverts in various places on Route 105 in Somerville and Washington. Beginning at the Windsor-Somerville town line and extending east 9. miles to the intersection of Route 105 and Route 220.	

ID/Year	Municipality	Scope	Name	Description 1	otal Project Cost
024253.00 2023/24 HCP 4	South Bristol	Highway Safety and Spot Improvements Rural Highways Large Culvert Replacement	Route 129	Large culvert (#890444) located 0.19 of a mile south of Clarks Cove Road.	\$560,000
024965.00 2022 HCP 4	Southport	Highway Paving Light Capital Paving	Route 238	Beginning at Route 27 and extending sou 3.73 miles to Town Landing Road.	th
024243.00 2023/24 HCP 4	Waldoboro	Highway Safety and Spot Improvements Rural Highways Large Culvert Replacement	Route 220	Large culvert (#124776) located 0.51 of a mile northwest of Mayo Road.	\$753,000
024251.00 2023/24 HCP 4	Waldoboro	Highway Safety and Spot Improvements Rural Highways Large Culvert Replacement	Finntown Road	Large culvert (#46646) located on the Waldoboro-Friendship town line and extending into Friendship.	\$745,000
WR 35028 2022 HCP 4	Waldoboro	Drainage Maintenance	Route 32, Bremen Road	Replacing culvert (#92889) on Route 32. Located 370 feet southwest of Noahs Way Waldoboro.	y in \$75,000
WR 43517 2022 HCP 4	Waldoboro, Warren	Drainage Maintenance	Route 235	Ditching and replacing of culverts in various places on Route 235 in Waldoboro and Warren. Beginning at Route 1 and extend northeast 6.36 miles to the Warren-Union town line.	
025861.00 2023 HCP 4	Westport Island, Wiscasset	Highway Paving Light Capital Paving	Route 144	Beginning at Route 27 and extending sou 8.32 miles to West Shore Road.	th
WR 43580 2022 HCP 4	Westport Island, Wiscasset	Drainage Maintenance	Route 144	Replacing culverts in various places on Route 144 in Wiscasset and Westport Isla Beginning with the intersection of Birch Po Road and Route 144 and extending southeast 4.10 miles to Fowles Cove Roa	pint \$28,000
025513.00 2023/24 HCP 4	Whitefield	Highway Safety and Spot Improvements Rural Highways Large Culvert Replacement	Route 194	Large culvert (#894509) located 0.38 of a mile northwest of Radden Lane.	\$619,000
026158.00 2023/24 HCP 4	Whitefield	Highway-Minor Spans Bridge Replacement	Route 194	Jewett Bridge (#5460) over Albee Stream Located 0.24 of a mile west of Townhouse Road.	

ID/Year	Municipality	Scope	Name	Description 7	otal Project Cost
WR 42226 2022 HCP 4	Whitefield	Drainage Maintenance	Route 218	Ditching and replacing culverts in various places on Route 218 in Whitefield. Beginr with the intersection of Route 126 and Ro 218 and extending northeast 3.10 miles to Route 17.	ute \$47,000
025861.00 2023 HCP 4	Wiscasset	Highway Paving Light Capital Paving	Birchpoint Road	Beginning at Westport Bridge Road and extending north 1.90 miles to Bath Road.	
025305.00 2023/24 HCP 5	Wiscasset, Woolwich	Highway-Bridges Bridge Superstructure Replacement	Old Stage Road	New Bridge (#0627) over Monstweag Bro Located on the Wiscasset-Woolwich town line.	

Oxford





Oxford ID/Year	Municipality	Scope	Name	Description Total	l Project Cost
026122.00 2023/24 HCP 4	Albany Twp	Highway-Bridges Bridge Deck Replacement	Route 5	Crooked River Bridge (#5079) over Crooked River. Located 0.08 of a mile northwest of Route 35.	\$600,000
WR 42978 2022 HCP 4	Albany Twp, Bethel	Drainage Maintenance	Route 5	Ditching and replacing drainage structures or Route 5 in Bethel and Albany Twp. Beginning at the intersection of Route 2 in Bethel and extending south 4.69 miles.	
018724.00 2022 HCP 4	Batchelders Grant Twp	Highway-Bridges Bridge Deck Replacement	Route 113	Evans Brook Bridge (#5506) over Evans Brook. Located 1.44 miles south of the Gilead town line.	\$1,200,000
008869.20 2022 HCP 4	Batchelders Grant Twp, Gilead	Highway Safety and Spot Improvements Rural Highways Highway Improvement - PE Only	Route 113	Beginning 3.32 miles north of the Stow town line and extending north 6.46 miles.	\$80,000
018686.02 2022	Bethel	Aviation Navigation Aids/Lights Removal Of Obstructions	Bethel Regional Airport	Safety and infrastructure improvements that may include design and construction for obstruction removal and fence relocation.	\$258,000
018686.05 2022	Bethel	Policy, Planning and Research Airport - General Planning Studies	Bethel Regional Airport	Safety and infrastructure improvements that may include a Wildlife Site Visit and siting work for AWOS III equipment.	\$82,000
018686.07 2023/24	Bethel	Aviation Navigation Aids/Lights New Construction	Bethel Regional Airport	Safety improvements to include design and construction of AWOS III system: Automatic weather reporting to meet FAA and national weather service accuracy and reliability standards.	\$567,000
018686.08 2023/24	Bethel	Aviation Airport - General Sale Or Purchase Of Lot Or Building	Bethel Regional Airport	Acquire easement for drainage purposes.	\$77,000
021667.00 2022 HCP 1	Bethel	Bicycle/Pedestrian On-Road Sidewalk/Trail New Construction	Route 26	Beginning at existing sidewalk and extending south 0.09 of a mile to Railroad Street.	\$565,000
021667.10 2022	Bethel	Rail Rail/Highway Crossings Rail Crossing Improvements	Route 26	Pedestrian at-grade crossing protection, located at the intersection of Route 26 (Main Street) and Railroad Street.	\$285,000

ID/Year	Municipality	Scope	Name	Description	Total Project Cost
024367.00 2022 HCP 1	Bethel	Bicycle/Pedestrian On-Road Sidewalk/Trail Multimodal Improvements - PE Only	Route 2	Beginning at Route 2 overpass and extending north 0.30 of a mile.	\$70,000
025179.00 2023/24	Bethel	Highway Safety and Spot Improvements Rural Highways Rest Area Construction/Improvements	Visitor Information Center	Climate control at the Bethel visitor information center.	\$10,000
025845.00 2023/24 HCP 3	Bethel	Highway Paving Rural Highways Highway Cyclical Pavement Resurfacing	Parkway	Beginning at Route 2 and extending eas 0.43 of a mile to Route 26.	st
025915.00 2022 HCP 1	Bethel	Highway Paving Rural Highways 3/4" Overlay	Route 26	Beginning 0.03 of a mile south of Taylor Smith Road and extending west 2.73 mi	
WR 43172 2022 HCP 1	Bethel	Bridge and Structural Maintenance	Route 2	Replacing joint seal on C.N. RR Crossin Bridge (#3791) in Bethel which carries R 2 over C.N. RR and Route 26. Located 5 feet north of C.N. RR and Railroad Street	Route 50 \$85,000
024969.00 2022 HCP 1	Bethel, Hanover, Newry	Highway Paving Light Capital Paving	Route 2	Beginning at Route 35 and extending no 6.79 miles.	orth
025477.00 2022 HCP 4	Brownfield	Highway-Bridges Bridge Improvements - PE Only	Route 160	Charles E Hill Bridge (#3417) over the S River. Located 0.08 of a mile north of Woodland Acres Drive.	saco \$500,000
025853.00 2023 HCP 4	Brownfield	Highway Paving Light Capital Paving	Center Conway Road	Beginning at the New Hampshire state li and extending east 5.04 miles to Route	
025853.00 2023 HCP 4	Brownfield	Highway Paving Light Capital Paving	Pig Street	Beginning at Route 160 and extending e 0.88 of a mile to Route 5.	east
025853.00 2023 HCP 4	Brownfield, Denmark	Highway Paving Light Capital Paving	Route 160	Beginning at Route 5 and extending eas 5.32 miles to Route 117.	st

ID/Year	Municipality	Scope	Name	Description	Total Project Cost
025831.00 2023/24 HCP 3	Brownfield, Fryeburg, Hiram	Highway Paving Rural Highways Highway Cyclical Pavement Resurfacing	Route 5	Beginning at Bullring Road ar north 13.56 miles.	d extending
023533.00 2022 HCP 5	Buckfield	Highway-Bridges Bridge Substructure Rehabilitation	Paris Hill Road	River Bridge (#5450) over We Nezinscot River. Located 0.10 southwest of North Buckfield	of a mile \$374,000
023537.00 2022 HCP 4	Byron	Highway Construction/Rehabilitation Rural Highways Reconstruction	Route 17	Beginning 0.04 of a mile north Village Road and extending w mile.	
026414.00 2023/24 HCP 4	Byron	Highway-Bridges Bridge Painting	Route 17	New Coos Bridge (#5847) over River. Located 0.11 of a mile Village Road.	
WR 43277 2022 HCP 4	Byron	PMRAP	Route 17	Producing, hauling, and provious support activities for the place mix recycled asphalt pavemer Beginning 0.13 of a mile north Village Road and extending n miles.	ment of plant nt (PMRAP). of Byron \$500,000
024969.00 2022 HCP 4	Canton	Highway Paving Light Capital Paving	Route 140	Beginning 0.13 of a mile north Point Road and extending sou mile.	of Canton uth 0.76 of a
023166.00 2022 HCP 5	Cornish, Hiram	Highway-Bridges Bridge Rehabilitation	Bridge Street	Hiram Bridge (#5087) over Os Located 0.16 of a mile north o	
024305.00 2023/24 HCP 4	Denmark	Highway Safety and Spot Improvements Rural Highways Drainage Improvements	Route 160	Beginning at Denmark Road a southeast 0.24 of a mile.	and extending \$267,000
025393.00 2023/24 HCP 4	Denmark	Highway Safety and Spot Improvements Rural Highways Large Culvert Replacement	Route 117	Large culvert (#46559) locate south of Moose Pond Road.	d 0.02 of a mile \$630,000
025853.00 2023 HCP 4	Denmark, Hiram	Highway Paving Light Capital Paving	Route 117	Beginning at Route 5 and external formula 7.19 miles to Route 160.	ending north

ID/Year	Municipality	Scope	Name	Description To	tal Project Cost
WR 43636 2022 HCP 4	Denmark, Hiram	Drainage Maintenance	Route 117	Ditching on Route 117 in Hiram and Denmark. Beginning 0.10 of a mile south of the Hiram-Denmark town line in Hiram and extending north 2.34 miles.	\$20,000
025403.00 2023/24 HCP 4	Dixfield	Highway Safety and Spot Improvements Rural Highways Drainage Improvements	Route 142	Beginning 0.04 of a mile north of Route 2 are extending north 1.13 miles.	nd \$1,400,000
026372.00 2023/24 HCP 4	Dixfield	Highway Safety and Spot Improvements Rural Highways Large Culvert Improvements	Route 142	Large culvert (#47306) located 0.06 of a mil north of Holt Hill Road.	e \$720,000
WR 41281 2022	Dixfield	Department Building and Lot Maintenance	Route 2	Constructing a new salt shed at the Dixfield maintenance lot. Located on Route 2 in Dixfield 0.83 of a mile east of Whittemore Drive.	\$300,000
018693.01 2023/24	Fryeburg	Aviation Runway/Taxiway Reconstruction	Eastern Slope Regional Airport	Safety and infrastructure improvements that may include design and reconstruct in place Parallel Taxiway "A", stub Taxiway "B" and and crack repair and mark Runway 14-32.)
018693.03 2022	Fryeburg	Aviation Runway/Taxiway Crack Sealing	Eastern Slope Regional Airport	Safety and infrastructure improvements that may include crack seal and crack repair to include wildlife hazard site visit.	\$155,000
018693.04 2022	Fryeburg	Aviation Runway/Taxiway New Construction	Eastern Slope Regional Airport	Extend the runway in accordance with the FAA-approved Master Plan to permit aircraft to operate under wet or contaminated conditions.	t \$3,610,000
018820.00 2023/24 HCP 4	Fryeburg	Highway Construction/Rehabilitation Rural Highways PMRAP DOT Pugmill	Route 5	Beginning 0.15 of a mile north of Melanie Lane and extending north 2.14 miles.	\$247,000
018820.10 2023/24 HCP 4	Fryeburg	Highway Construction/Rehabilitation Rural Highways PMRAP Laydown/Surface HMA	Route 5	Beginning 0.15 of a mile north of Melanie Lane and extending north 2.14 miles.	\$609,000
WR 43699 2022	Fryeburg	Bridge and Structural Maintenance	Hemlock Bridge Road	Replace wearing surface and approach rail on Hemlock Bridge (#1004) in Fryeburg which carries Hemlock Bridge Road over th Old Course Saco River. Located 2.37 miles north of Sanborn Road.	

ID/Year	Municipality	Scope	Name	Description Total	Project Cost
026416.00 2023/24 HCP 5	Gilead	Highway-Bridges Bridge Painting	Bridge Street	Androscoggin River Bridge (#5084) over the Androscoggin River. Located 0.32 of a mile north of Route 2.	\$600,000
WR 42802 2022 HCP 1	Gilead	Drainage Maintenance	Route 2	Cleaning under guardrail on Route 2 in Gilead. Beginning at the New Hampshire state line and extending east 12.93 miles into Bethel.	\$72,000
WR 41639 2022 HCP 4	Greenwood	Operational and Safety Maintenance	Route 219	Installing approach rail on Morgan Brook #2 Bridge (#3381) which carries Route 219 over Twitchell (Morgan) Brook in Greenwood. Located 0.42 of a mile southwest of Kangas Road.	\$22,000
025129.00 2022 HCP 1	Greenwood, Woodstock	Highway Paving Rural Highways 1 1/4" Overlay	Route 26	Beginning 0.75 of a mile north of Mills Road and extending north 1.64 miles.	
WR 41704 2022 HCP 4	Hartford	Drainage Maintenance	Route 140	Replacing culvert (#162098) on Route 140 in Hartford. Located 360 feet north of Currier Drive.	\$140,000
WR 43131 2022	Hebron	Operational and Safety Maintenance	Station Road	Installing approach rail on Bicknell Bridge (#3574) which carries Station Road over Bicknell Brook in Hebron. Located 260 feet east of the junction of Route 124.	\$28,000
025853.00 2023 HCP 4	Hiram	Highway Paving Light Capital Paving	Sebago Road	Beginning at Route 117 and extending east 2.23 miles to the Baldwin town line.	
025853.00 2023 HCP 4	Hiram	Highway Paving Light Capital Paving	South Hiram Road	Beginning at Route 160 and extending east 2.71 miles to the Cornish town line.	
WR 43637 2022 HCP 4	Hiram	Drainage Maintenance	South Hiram Road	Ditching on South Hiram Road in Hiram. Beginning at the Cornish-Hiram town line and extending west 2.70 miles to the intersection of Route 160.	\$50,000
WR 42636 2022 HCP 4	Jay	Drainage Maintenance	Route 140	Cleaning under guardrails on Route 140. Beginning in Jay at the intersection of Bridge Street and extending north 2.91 miles to the Jay-Canton town line.	\$45,000

ID/Year	Municipality	Scope	Name	Description Total	Project Cost
025509.00 2023/24 HCP 4	Lincoln Plt	Highway Safety and Spot Improvements Rural Highways Large Culvert Replacement	Route 16	Large culvert (#1032130) located 0.83 of a mile north of Littlehale Road.	\$600,000
WR 43185 2022 HCP 4	Lincoln Plt	Drainage Maintenance	Route 16	Ditching on Route 16 in Lincoln Plt. Beginning at the junction of Cameron Road and extending north 2.10 miles.	\$16,000
021798.00 2023/24 HCP 4	Lovell	Highway Construction/Rehabilitation Rural Highways PMRAP DOT Pugmill	Route 5	Beginning 0.38 of a mile north of Shave Hill Road and extending north 1.23 miles to Perkins Road.	\$142,000
021798.10 2023/24 HCP 4	Lovell	Highway Construction/Rehabilitation Rural Highways PMRAP Laydown/Surface HMA	Route 5	Beginning 0.38 of a mile north of Shave Hill Road and extending north 1.23 miles to Perkins Road.	\$350,000
021797.00 2023/24 HCP 4	Lovell, Stoneham	Highway Construction/Rehabilitation Rural Highways PMRAP DOT Pugmill	Route 5	Beginning at West Stoneham Road and extending north 4.41 miles to the Albany Twp. town line.	\$509,000
021797.10 2023/24 HCP 4	Lovell, Stoneham	Highway Construction/Rehabilitation Rural Highways PMRAP Laydown/Surface HMA	Route 5	Beginning at West Stoneham Road and extending north 4.41 miles to the Albany Twp. town line.	\$1,250,000
025381.00 2023/24 HCP 4	Lovell, Stoneham	Highway Safety and Spot Improvements Rural Highways Safety Improvements	Route 5	Beginning at West Stoneham Road and extending east 4.42 miles to the Waterford town line.	\$205,000
WR 43184 2022 HCP 4	Lower Cupsuptic Twp	Bridge and Structural Maintenance	Route 16	Repairing bridge curb on Cold Brook Bridge (#3541) in Lower Cupsuptic Twp. which carries Route 16 over Cold Brook. Located 2.00 miles west of the Lower Cupsuptic TwpAdamstown Twp. town line.	\$55,000
WR 42926 2022 HCP 4	Lower Cupsuptic Twp, Rangeley	Drainage Maintenance	Route 16	Ditching on Route 16 in Rangeley. Beginning at the junction of Route 4 and extending north 2.33 miles in Lower Cupsuptic Twp. and beginning 0.24 of a mile east of Morton Cutoff Road and extending east 100 feet.	\$143,000
024347.00 2022 HCP 4	Mexico	Highway Safety and Spot Improvements Rural Highways Drainage Improvements	Route 17	Beginning at Route 2 and extending north 0.41 of a mile to Porter Bridge Road.	\$202,000

ID/Year	Municipality	Scope	Name	Description Tot	al Project Cost
025429.00 2023/24 HCP 1	Mexico	Highway Safety and Spot Improvements Rural Highways Install Or Replace Traffic Signals	Route 2	Located at the intersections of Route 2 and Walmart and Route 2 and Route 17.	\$830,000
WR 42552 2022 HCP 1	Mexico	Drainage Maintenance	Route 2	Cleaning under guardrail on Route 2. Beginning at the Mexico-Rumford town line and extending southeast 5.06 miles to the Dixfield-Mexico town line.	\$45,000
WR 43171 2022 HCP 2	Mexico	Bridge and Structural Maintenance	Veterans Street	Installing joint curtains on Veterans Memoria Bridge (#3327) which carries Veterans Stree over the Androscoggin River in Rumford. Located 50 feet south of Route 2.	
021700.01 2023/24 HCP 1	Mexico, Rumford	Highway-Bridges Bridge Replacement	Route 2	Red Bridge (#2707) over Swift River. Locate at the Rumford-Mexico town line. FHWA INFRA Grant recipient.	d \$8,850,000
WR 42598 2022 HCP 4	Mexico, Sumner	Drainage Maintenance	Route 17, Greenwoods Road	Ditching and replacing culverts on Route 17 in Mexico. Beginning at the Recreational Park and extending north 1.13 miles. Also, ditching on Greenwoods Road. Beginning in Sumner at the junction of Route 219 and extending north 9.77 miles.	\$278,000
022936.00 2023/24 HCP 4	Newry	Highway Safety and Spot Improvements Rural Highways Large Culvert Replacement	Route 26	Large culvert (#900175) located 0.57 of a mile south of Branch Road.	\$600,000
WR 41235 2022 HCP 4	Newry	Drainage Maintenance	Route 26	Ditching on Route 26 in Newry. Beginning at the junction of Route 2 and extending north 17.65 miles.	\$116,000
023116.00 2023/24 HCP 2	Norway	Highway-Minor Spans Bridge Replacement	Route 117	Tannery Brook Bridge (#3610) over Tannery Brook. Located 0.14 of a mile northwest of Paris Street.	\$2,400,000
025287.00 2023/24 HCP 1	Norway, Oxford	Highway Paving Rural Highways Mill And Fill	Route 26	Beginning 0.02 of a mile north of Skeetfield Road and extending northwest 3.49 miles to 0.02 of a mile south of Fair Street.	
025991.00 2023/24 HCP 4	Otisfield	Highway-Minor Spans Bridge Replacement	Bolsters Mills Road	College Swamp Bridge (#3475) located on Bolsters Mills Road over College Swamp.	\$1,500,000

ID/Year	Municipality	Scope	Name	Description To	otal Project Cost
WR 43633 2022 HCP 4	Otisfield	Drainage Maintenance	Bolsters Mills Road	Ditching on Bolsters Mill Road in Otisfield. Beginning at the intersection of Route 121 and extending north 4.25 miles to the intersection of Jesse Mill Road.	\$25,000
018702.02 2023/24	Oxford	Aviation Apron Reconstruction	Oxford County Regional Airport	Safety and infrastructure improvements the may include the design and reconstruction the terminal apron.	
018702.03 2023/24	Oxford	Aviation Airport Buildings New Construction	Oxford County Regional Airport	Safety and infrastructure improvements the include taxiway hangar - Phase 1	at \$172,000
022952.00 2022 HCP 1	Oxford	Highway Safety and Spot Improvements Rural Highways Intersection Improvements W/ Signal	Route 26	Located at the intersection of Route 26 and Skeetfield Road.	\$985,000
025855.00 2023 HCP 1, 4	Oxford	Highway Paving Light Capital Paving	Route 121	Beginning at the Otisfield town line and extending north 3.58 miles to Route 26.	
025855.00 2023 HCP 4	Oxford	Highway Paving Light Capital Paving	Roller Rink Road	Beginning at Route 121 and extending nor 0.50 of a mile to Route 26.	th
WR 43668 2022	Oxford	Drainage Maintenance	Route 121	Ditching and replacing culverts (#1070355 #1070358) on Route 121 Oxford. Beginnin at the Otisfield-Oxford town line and extending 6.50 miles east to the Oxford-Mechanic Falls town line.	
025443.00 2022 HCP 2	Peru	Highway Paving Rural Highways 1 1/4" Overlay	Route 108	Beginning 0.04 of a mile west of River Roa and extending northwest 5.54 miles.	d
026378.00 2023/24 HCP 2	Porter	Highway Safety and Spot Improvements Rural Highways Large Culvert Rehabilitation	Route 25	Large culvert (#46052) located 0.37 of a m west of Colcord Pond Road. Large culvert (#46053) located 0.08 of a mile east of New Hampshire state line.	
023745.00 2022 HCP 4	Roxbury	Highway Safety and Spot Improvements Rural Highways Shoulder Improvements	Route 120	Beginning 0.29 of a mile south of Main Strand extending south 0.49 of a mile. Continuing 0.43 of a mile south of Mine Notch Road and extending south 0.54 of a mile. Continuing at Horseshoe Valley Road and extending east 1.80 miles.	\$119,000

ID/Year	Municipality	Scope	Name	Description T	otal Project Cost
025405.00 2023/24 HCP 4	Roxbury	Highway Safety and Spot Improvements Rural Highways Large Culvert Replacement	Route 120	Large culvert (#202711) located 0.92 of a mile northeast of Horseshoe Valley Road.	\$710,000
022621.00 2023/24 HCP 4	Rumford	Highway-Bridges Bridge Replacement	South Rumford Road	High Bridge (#5188) over Androscoggin River. Located 0.11 of a mile east of Route	e 2. \$6,820,000
023196.00 2023/24 HCP 4	Rumford	Highway-Bridges Bridge Rehabilitation	Portland Street	Chisholm Park Bridge (#2990) over Androscoggin River West Chanel. Located 0.04 of a mile east of River Road.	\$2,500,000
024775.00 2023/24 HCP 1	Rumford	Highway-Bridges Bridge Replacement	Route 2	Martins Bridge (#2514) over Ellis River. Located 0.05 of a mile north of Ellis River Road.	\$5,500,000
025293.00 2023/24 HCP 2	Rumford	Highway-Bridges Bridge Wearing Surface Replacement	Route 108	Morse Bridge (#2585) over the Androscog River. Located 0.04 of a mile east of Route	
025431.00 2023/24 HCP 1, 2, 4	Rumford	Highway Safety and Spot Improvements Rural Highways Install Or Replace Traffic Signals	Route 2	Located at the intersections of Route 2 and Route 120, Portland and River Streets, and Congress and Bridge Streets.	
026118.00 2023/24	Rumford	Highway-Bridges Bridge Deck Replacement	Railroad Street	MCRR Overpass Bridge (#5754) over RMCRR Siding. Located 0.05 of a mile northeast of Route 108.	\$2,400,000
WR 42956 2022 HCP 4	Stow	Drainage Maintenance	Route 113	Ditching on Route 113 in Stow. Beginning the Maine-New Hampshire state line and extending north 4.50 miles to Batchelders Grant.	at \$95,000
WR 43496 2022 HCP 4	Stow	Bridge and Structural Maintenance	Route 113	Repairing wingwalls, fascia, curb, and brid rail. Little Cold River Bridge (#3581) which carries Route 113 over Little Cold River in Stow. Located 480 feet north of Nutmeg Avenue.	
022360.00 2022 HCP 3	Sumner	Highway-Bridges Bridge Substructure Rehabilitation	Main Street	West Sumner Meadow Bridge (#5843) over the West Branch Nezinscot River. Located 0.25 of a mile northeast of Front Street.	

ID/Year	Municipality	Scope	Name	Description Total	Project Cost
WR 43493 2022 HCP 4	Sweden	Bridge and Structural Maintenance	Waterford Road	Repairing wearing surface treatment. Duck Pond Brook Bridge (#6104) in Sweden which carries Waterford Road over Duck Pond Brook. Located 0.20 of a mile south of Hapgood Road.	\$30,000
WR 43494 2022 HCP 4	Sweden	Bridge and Structural Maintenance	Waterford Road	Repairing wearing surface and replacing guardrail on Black Pond Brook Bridge (#6105) in Sweden which carries Waterford Road over Black Pond Brook. Located 0.31 of a mile south of Hapgood Road.	\$35,000
WR 43857 2022 HCP 4	Sweden	Drainage Maintenance	Knights Hill Road	Replacing cross culvert instream work requiring permits on Knights Hill Road in Sweden.	\$200,000
024617.00 2023/24 HCP 4	Waterford	Highway Safety and Spot Improvements Rural Highways Large Culvert Replacement	Route 118	Large culvert (#46194) located 1.21 miles west of Hersey Road.	\$815,000
026188.00 2023/24 HCP 4	Waterford	Highway-Bridges Bridge Deck Replacement	Route 118	Knightly Bridge (#3797) over Cooked River. Located 0.79 of a mile east of Route 37.	\$1,200,000
WR 43413 2022 HCP 4	Waterford	Drainage Maintenance	Route 35	Ditching, cleaning culverts, replacing entrance culverts on Valley Road in Waterford. Beginning north of MacDonald Road and extending north to the intersection of Route 35 and Route 118.	\$112,000
025131.00 2022 HCP 1	Woodstock	Highway Paving Rural Highways 1 1/4" Overlay	Route 26	Beginning at the West Paris town line and extending northwest 4.56 miles.	
WR 43129 2022	Woodstock	Operational and Safety Maintenance	Andrews Road	Installing approach rail. Andrews #2 Bridge (#1516) which carries Andrews Road over Andrews Brook in Norway. Located 160 feet east of the junction of Route 26.	\$28,000

Penobscot C	ounty			
Population	151,096			
Land Area (sq mi)	3,397			
Bridges	437			
Highway Corridor Priority Miles				
HCP 1	297			
HCP 2	123			
HCP 3	201			
HCP 4	549			
Total HCP 1-4	1,170			

Garland

Exeter

Stetson

Etna

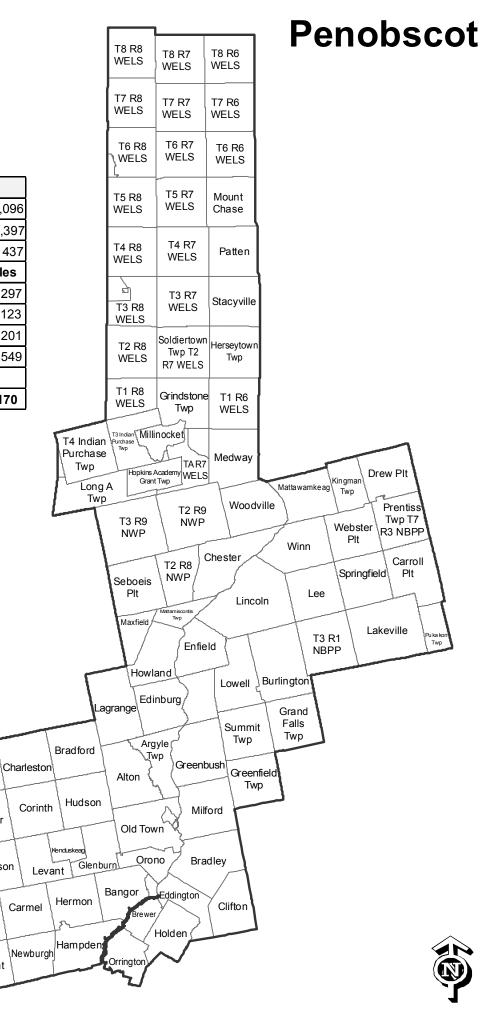
Dixmont

Dexter

Corinna

Newport

Plymouth[\]



Penobscot ID/Year	Municipality	Scope	Name	Description Total	ıl Project Cost
024123.00 2022 HCP 2	Alton	Highway Paving Rural Highways 1 1/4" Overlay	Route 16	Beginning 0.37 of a mile south of Hatch Road and extending south 1.78 miles.	d
021687.00 2023/24 HCP 4	Argyle Twp	Highway-Bridges Bridge Replacement	Route 116	Hemlock Stream Bridge (#3735) over Hemlock Stream. Located 2.22 miles north o Argyle Road.	f \$2,970,000
002163.22 2022	Bangor	Policy, Planning and Research Planning MPO Program Management	BACTS Planning	Bangor Area Comprehensive Transportation System (BACTS) Unified Planning Work Program: Federally mandated program associated with Maine's U.S. Census-defined metropolitan planning area in the Greater Bangor region. Years 2022-2023.	ı \$780,000
002163.24 2024	Bangor	Policy, Planning and Research Planning MPO Program Management	BACTS Planning	Bangor Area Comprehensive Transportation System (BACTS) Unified Planning Work Program: Federally mandated program associated with Maine's U.S. Census-defined metropolitan planning area in the Greater Bangor region. Years 2024-2025.	i \$780,000
014853.22 2022	Bangor	Policy, Planning and Research Planning Statewide Program Development	Planning Support	Penobscot/Piscataquis Regional Planning Organization support.	\$10,000
014853.23 2023	Bangor	Policy, Planning and Research Planning Statewide Program Development	Planning Support	Penobscot/Piscataquis Regional Planning Organization support.	\$10,000
014853.24 2024	Bangor	Policy, Planning and Research Planning Statewide Program Development	Planning Support	Penobscot/Piscataquis Regional Planning Organization support.	\$10,000
018595.10 2022 HCP 1, 2	Bangor	Highway Safety and Spot Improvements Urban Highways Intersection Improvements W/ Signal - PE Only	Hogan Road	Diverging diamond interchange on Hogan Road/ Interstate 95 Exit 187 and Hogan Road/ I-95 Bridge (#5823) over Interstate 95. Located 0.26 of a mile north of Haskell Road FHWA AID Demo Grant recipient.	
018595.11 2023/24 HCP 1, 2	Bangor	Highway Safety and Spot Improvements Urban Highways Intersection Improvements W/ Signal	Hogan Road	Construction of diverging diamond interchange on Hogan Road/ Interstate 95 Exit 187 and Hogan Road/ I-95 Bridge (#5823). This project is only partially funded for construction and is contingent upon a successful future competitive grant application.	\$7,850,000
018709.03 2023/24	Bangor	Aviation Runway/Taxiway Reconstruction	Bangor International Airport	Safety and infrastructure improvements that may include rehabilitation of Runway 15-33 - Phase 1.	\$10,300,000

ID/Year	Municipality	Scope	Name	Description Total	al Project Cost
018709.10 2023/24	Bangor	Aviation Runway/Taxiway Rehabilitation	Bangor International Airport	Safety and infrastructure improvements that may include rehabilitation of Runway 15-33 - Phase 2.	\$18,600,000
018709.11 2022	Bangor	Aviation Runway/Taxiway Rehabilitation	Bangor International Airport	Safety and infrastructure improvements that may include design and permitting for the rehabilitation of Runway 15-33.	\$515,000
020270.22 2022	Bangor	System Operations by Others Transit - General Operating Assistance	Urban Transit Operations	Transit American with Disabilities Act (ADA) Operating Assistance for Bangor, Communit Connector, Federal Transit Administration §5307 for urbanized area transit.	/ \$213,000
020720.21 2022	Bangor	System Operations by Others Transit - General Operating Assistance	Urban Transit Operations	Transit American with Disabilities Act (ADA) Operating Assistance for Bangor, Community Connector, Federal Transit Administration §5307 for urbanized area transit.	/ \$213,000
021663.00 2023/24 HCP 1, 2, 4	Bangor	Highway Safety and Spot Improvements Urban Highways Safety Improvements	Broadway	Beginning at Center Street and extending north 0.14 of a mile to Alden Street. Includes intersection improvements at northbound and southbound Interstate 95 ramps. FHWA RAISE Grant Recipient.	
022276.01 2023/24 HCP 1	Bangor	Highway-Bridges Bridge Replacement	Interstate 95	I-95/ Broadway Bridge (#5789) over Route 15. Located 0.06 of a mile west of Interstate 95 northbound Exit 187. FHWA INFRA Gran recipient.	
022757.22 2022	Bangor	Transit Service Area Transit - General Capital-Eligible Maintenance	Urban Transit Capital	Transit Capital Assistance for Bangor, Community Connector, Federal Transit Administration §5307 for urbanized area transit.	\$647,000
022761.22 2022	Bangor	System Operations by Others Transit - General Operating Assistance	Urban Transit Operations	FTA Section 5307 for Operating Assistance - Community Connector.	\$1,610,000
022769.19 2022	Bangor	Transit Service Area Transit - General Capital Equipment Purchase	Urban Transit Capital	Transit Capital Assistance for the Bangor area Small Urban Transit Agencies, Federal Transit Administration §5339 for urbanized area transit.	\$146,000
022769.20 2022	Bangor	Transit Service Area Transit - General Capital Equipment Purchase	Urban Transit Capital	Transit Capital Assistance for the Bangor area Small Urban Transit Agencies, Federal Transit Administration §5339 for urbanized area transit.	\$152,000

ID/Year	Municipality	Scope	Name	Description Tot	al Project Cost
022769.21 2022	Bangor	Transit Service Area Transit - General Capital Equipment Purchase	Urban Transit Capital	Transit Capital Assistance for the Bangor area Small Urban Transit Agencies, Federal Transit Administration §5339 for urbanized area transit.	\$146,000
022769.22 2022	Bangor	Transit Service Area Transit - General Capital Equipment Purchase	Urban Transit Capital	Transit Capital Assistance for the Bangor area Small Urban Transit Agencies, Federal Transit Administration §5339 for urbanized area transit, Fiscal Year 2022.	\$159,000
023114.00 2022 HCP 1, 2	Bangor	Highway Safety and Spot Improvements Urban Highways Intersection Improvements W/ Signal	Route 2	Located at the intersection of Broadway and State Street; Hancock Street and Oak Street Washington Street, Oak Street and Penobscot Bridge; Washington Street, Exchange Street and Penobscot Plaza. BACTS Sponsored.	
023342.22 2022	Bangor	System Operations by Others Transit - General Administrative Assistance	Urban Transit Planning	Bangor Area Comprehensive Transportation System (BACTS), Federal Transit Administration §5303 for metropolitan planning, Fiscal Year 2022.	\$101,000
023521.00 2022 HCP 2	Bangor	Highway Paving Urban Highways Mill And Fill	State Street	Beginning at Hancock Street and extending northeast 0.96 of a mile. BACTS Sponsored	
023573.00 2023/24 HCP 2	Bangor	Highway Safety and Spot Improvements Urban Highways Intersection Improvements W/ Signal	State Street	Located at the intersection of State Street and Forest Avenue. BACTS Sponsored.	\$310,000
024131.00 2022 HCP 2, 3	Bangor	Highway Paving Urban Highways 1 1/4" Overlay	Route 2/Hogan Road	Beginning at Route 2 and extending north 0.44 of a mile. Includes Hogan Road/Route 2 intersection.	
024641.12 2022 HCP 2	Bangor	Highway Paving Urban Highways Mill And Fill	Hancock Street	Municipal Partnership Initiative Program. Beginning at Route 2 and extending southwest 0.81 of a mile to Oak Street.	
024651.08 2022	Bangor	System Operations by Others Transit - General Operating Assistance	Rural Transit Admin and Operations Assistance	Transit Administrative and Operating Assistance for Federal Transit Administration §5311 for statewide non-urbanized transit. Penquis ME-2020-027.	n \$899,000
024695.00 2023	Bangor	Policy, Planning and Research Transit - General Planning Studies	Urban Transit Planning	Bangor Area Comprehensive Transportation System (BACTS), Federal Transit Administration §5303 for metropolitan planning, Fiscal Year 2023. Funds are transferred to FHWA.	\$103,000

D/Year	Municipality	Scope	Name	Description T	otal Project Cost
024697.00 2023	Bangor	System Operations by Others Transit - General Operating Assistance	Urban Transit Operations	Transit Capital Assistance (preventive maintenance) for Bangor, Community Connector, Federal Transit Administration §5307 for urbanized area transit.	\$213,000
024717.00 2023/24	Bangor	Transit Service Area Transit - General Capital-Eligible Maintenance	Urban Transit Capital	Transit Capital Assistance (preventive maintenance) for Bangor, Community Connector, Federal Transit Administration §5307 for urbanized area transit.	\$687,000
024719.00 2023	Bangor	System Operations by Others Transit - General Operating Assistance	Urban Transit Operations	Transit Operating Assistance for Bangor, Community Connector, Federal Transit Administration §5307 for urbanized area transit.	\$1,620,000
024739.00 2023/24	Bangor	Transit Service Area Transit - General Capital Equipment Purchase	Urban Transit Capital	FTA Section 5339 for Capital Assistance - Bangor, Community Connector bus service will apply to FTA directly.	^{9 -} \$159,000
024771.00 2023/24	Bangor	Bicycle/Pedestrian Off-Road Trail/Path New Construction	Riverfront Trail	Enhancements to the Bangor Riverfront tra system to include lighting, restroom, and a new trail spur.	
025063.00 2023/24 HCP 1	Bangor	Highway-Bridges Bridge Joint Replacement	Interstate 395	I-395 / Main Street Bridge (#5799) over Ma Street. Located 0.23 of a mile west of the Brewer town line.	ain \$400,000
025141.00 2022 HCP 2	Bangor	Highway Paving Rural Highways Mill And Fill	Route 15	Beginning 0.36 of a mile west of Pushaw Road and extending northwest 0.83 of a m	iile.
025233.00 2023	Bangor	System Operations by Others Transit - General Operating Assistance	Rural Transit Admin/ Operations	Transit Administrative and Operating Assistance for Federal Transit Administrati §5311 for non-urbanized transit. Penquis, The Lynx.	ion \$959,000
025351.00 2022	Bangor	Transit Service Area Transit - General Capital Equipment Purchase	Urban Transit Capital	Transit Capital Assistance for Federal Transit Capital Assistance for Federal Transaction §5339 Bus and Bus Facilities FTA Discretionary Grant Award. The Community Connector Public Transit System Bangor received \$396,800 to implement fixed route bus stops, build bus shelters.	es, em \$496,000
025379.00 2023/24 HCP 1	Bangor	Highway Paving Urban Highways Mill And Fill	Oak Street	Beginning at Washington Street and extending north 0.24 of a mile to State Street BACTS Sponsored.	eet.

ID/Year	Municipality	Scope	Name	Description	Total Project Cost
025437.00 2023/24	Bangor	Highway Safety and Spot Improvements Urban Highways Install Or Replace Traffic Signals	Various Locations	Pilot project for traffic signal operations.	\$53,000
025553.00 2023/24	Bangor	Transit Service Area Transit - General Capital Equipment Purchase	Urban Transit Capital	FTA Section 5339 for Capital Assistance Bangor, Community Connector bus service will apply to FTA directly.	
025589.00 2023/24	Bangor	Transit Service Area Transit - General Capital-Eligible Maintenance	Urban Transit Capital	Transit Capital Assistance for Bangor, Community Connector, Federal Transit Administration §5307 for urbanized area transit.	\$687,000
025593.00 2024	Bangor	System Operations by Others Transit - General Operating Assistance	Urban Transit Operating	Transit American with Disabilities Act (AD Operating Assistance for Bangor, Commu Connector, Federal Transit Administration §5307 for urbanized area transit.	unity
025607.00 2024	Bangor	Policy, Planning and Research Transit - General Planning Studies	Urban Transit Planning	Bangor Area Comprehensive Transportat System (BACTS), Federal Transit Administration §5303 for metropolitan planning Fiscal Year 2024. Funds are transferred to FHWA.	ion \$103,000
025617.00 2023/24 HCP 2	Bangor	Bicycle/Pedestrian On-Road Sidewalk/Trail New Construction	Broadway	Sidewalk improvements and signal modifications. Beginning at Husson Aven and extending north 0.15 of a mile to Grandview Avenue.	ue \$155,000
025775.00 2022 HCP 2	Bangor	Highway Paving Urban Highways Ultra-Thin Bonded Wearing Course	Route 15	Beginning 0.07 of a mile north of Husson Avenue and extending north 2.72 miles.	
026095.00 2023/24 HCP 1	Bangor	Highway-Bridges Bridge Substructure Rehabilitation	Kenduskeag Avenue	Kenduskeag Avenue/I-95 Bridge (#5798) over Interstate 95 . Located 0.19 of a mile north of Linden Street.	\$400,000
026103.00 2023/24 HCP 1, 2	Bangor	Highway Paving Urban Highways Mill And Fill	Washington Street	Beginning at the Washington Street Bridg and extending east 0.37 of a mile. Include an additional 0.22 of a divided highway.	
026128.00 2024	Bangor	Highway System Operations Interstate Intelligent Transportation Systems	Interstate 395	Over Height Detection.	\$300,000

ID/Year	Municipality	Scope	Name	Description	Total Project Cost
026144.00 2024	Bangor	Highway System Operations Highways - General System Operations	Various Locations	Pilot project for Traffic Signal Operations.	\$105,000
026346.00 2023/24	Bangor	Highway Safety and Spot Improvements Urban Highways Highway Improvement	BACTS Allocation	Bangor Area Comprehensive Transportat System (BACTS) Capital Improvement funding remaining allocation. Calendar Yo 2024.	
026354.00 2023/24 HCP 3	Bangor	Highway Safety and Spot Improvements Urban Highways Intersection Improvements W/ Signal	Kenduskeag Avenue/Griffin Road	Located at the intersection of Kenduskea Avenue and Griffin Road. BACTS Sponsored.	g \$266,000
021713.00 2022	Bangor, Brewer	Highway-Bridges Bridge Improvements - PE Only	Interstate 395	Interstate 395 Bridges Study.	\$250,000
022278.00 2022	Bangor, Brewer	Highway-Bridges Bridge Rehabilitation	Interstate 395	Veterans Remembrance Bridge (#1558) of the Penobscot River. Located at the Bang Brewer town line.	
025311.00 2023/24	Bangor, Brewer	Highway-Bridges Bridge Substructure Rehabilitation	Route 1C	Penobscot Bridge (#2038) over Penobscot River. Located on the Brewer-Bangor tow line.	
025313.00 2023/24	Bangor, Brewer	Highway-Bridges Bridge Rehabilitation	Route 1A	Joshua Chamberlain Bridge (#5312) over Penobscot River and Railroad Yard. Loca 0.06 of a mile northwest of the Brewer too line.	ited
025481.00 2023/24 HCP 1	Bangor, Brewer	Highway Paving Interstate Ultra-Thin Bonded Wearing Course	Interstate 395 Westbound	Beginning at Route 1A and extending we 4.93 miles.	st
025483.00 2023/24 HCP 1, 2	Bangor, Brewer	Highway Paving Interstate Ultra-Thin Bonded Wearing Course	Interstate 395 Eastbound	Beginning at Odlin Road and extending e 4.76 miles.	ast
025139.00 2022 HCP 2	Bangor, Glenburn, Kenduskeag	Highway Paving Urban Highways 1 1/4" Overlay	Route 15	Beginning 0.10 of a mile north of Route 2 and extending north 4.38 miles.	21

ID/Year	Municipality	Scope	Name	Description Total	Il Project Cost
026464.00 2022	Bradley	Bicycle/Pedestrian On-Road Sidewalk/Trail	Route 178	Beginning 0.10 of a mile south of Boynton	# 00.000
HCP 4	2.44.6)	Rehabilitation - PE Only		Street and extending north 0.57 of a mile.	\$93,000
WR 42168 2022 HCP 4	Bradley, Eddington, Milford	Drainage Maintenance	Route 178	Ditching on Route 178 in Milford, Bradley and Eddington. Beginning at the intersection of Route 9 in Eddington and extending north 9.21 miles to the intersection of Route 2 in Milford.	\$240,000
022833.00		Highway Safety and Spot Improvements			
2022	Brewer	Rural Highways	Route 15	Located 0.13 of a mile north of Abbott Street.	\$75,000
HCP 1		Slope Stabilization/Protection - PE Only			
023112.00		Highway Safety and Spot Improvements		Located at the intersection of State Street,	
2022	Brewer	Urban Highways	Route 9	Penobscot Street and Penobscot Bridge; and State Street and North Main Street. BACTS Sponsored.	1 \$189,000
HCP 1		Intersection Improvements W/ Signal	\$		
024773.00		Bicycle/Pedestrian	Brewer Riverwalk	Design and construction of Phase 3 of the Brewer Riverwalk. Beginning at Hardy Street and extending south 900 feet along the east side of the Penobscot River.	
2022	Brewer	Off-Road Trail/Path			\$625,000
		New Construction			
025103.00	0 High	Highway Safety and Spot Improvements	Interstate 395 Eastbound Locat		
2022	Brewer	Rural Highways		Located at Exit 5.	\$1,290,000
HCP 1		Lighting			
025377.00		Highway Paving		Beginning at Abbott Street and extending	
2023/24	Brewer	Urban Highways	South Main Street	0.95 of a mile to Wilson Street. BACTS Sponsored.	
HCP 1, 2		Mill And Fill		oponsorea.	
026330.00		Bicycle/Pedestrian			
2023/24	Brewer	On-Road Sidewalk/Trail	Parkway South	Beginning 0.16 of a mile east of Liberty Drive and extending east 0.41 of a mile.	\$125,000
HCP 3		Safety Improvements		, and the second	
026332.00		Bicycle/Pedestrian			
2023/24	Brewer	On-Road Sidewalk/Trail	Route 15B	Beginning 0.02 of a mile south of Burr Street and extending north 0.09 of a mile.	\$145,000
HCP 1		Safety Improvements		<u> </u>	•
026350.00		Highway Paving		Designing of Fosters Assessed and a "	
2023/24	Brewer	Urban Highways	State Street	Beginning at Eastern Avenue and extending northwest 0.70 of a mile to the Penobscot	
HCP 1		Mill And Fill		Bridge. BACTS Sponsored.	
HCP 1		WIIII AND FIII			

ID/Year	Municipality	Scope	Name	Description 1	otal Project Cost
026352.00 2023/24 HCP 3	Brewer	Highway Paving Urban Highways Mill And Fill	Parkway South	Beginning at Wilson Street and extending south 0.47 of a mile to the I-395 bridge joi BACTS Sponsored.	nt.
026356.00 2023/24 HCP 1	Brewer	Highway Safety and Spot Improvements Urban Highways Intersection Improvements W/ Signal	Parkway South/Route1A	Located at the intersection of Parkway So and Wilson Street. BACTS Sponsored.	uth \$74,000
WR 42633 2022	Brewer	Bridge and Structural Maintenance	Parkway South	Replacing bridge joints, repairing sidewall and painting beam ends on Parkway Sout 1395 Bridge (#1562) in Brewer which carri Parkway South over Interstate 395. Locat 0.10 of a mile east of Liberty Drive.	th- es _{\$40,000}
018915.90 2023/24 HCP 1, 5	Brewer, Eddington, Holden	Highway Safety and Spot Improvements Rural Highways Signing	Interstate 395/Route 9 Connector	Beginning 0.47 of a mile west of the intersection of Interstate 395 and Route 1 and extending north 6.05 miles to the Brewer-Holden town line and to Route 9 approximately 0.90 of a mile west of Cher Pond Road.	\$1,600,000
025823.00 2023/24 HCP 3	Carmel, Etna, Hermon, Newport, Plymouth	Highway Paving Rural Highways Highway Cyclical Pavement Resurfacing	Route 2	Beginning at the Palmyra town line and extending east 22.58 miles.	
025829.00 2023/24 HCP 3	Carroll Plt, Springfield	Highway Paving Rural Highways Highway Cyclical Pavement Resurfacing	Route 6	Beginning 0.93 of a mile west of the Springfield-Carroll Plt. town line and extending east 7.57 miles.	
024981.00 2022 HCP 4	Chester, Lincoln	Highway Paving Light Capital Paving	Chester/Bridge Road	Beginning at Route 116 and extending ea 1.00 mile to Route 2.	st
024981.00 2022 HCP 4	Chester, Woodville	Highway Paving Light Capital Paving	Route 116	Beginning 0.75 of a mile north of Chester Road and extending north 5.06 miles.	
026476.00 2023/24 HCP 4	Corinna	Highway-Minor Spans Bridge Replacement	Nokomis Road	Mulligan Stream Bridge (#6160) over Mulligan Stream. Located 0.66 of a mile northeast of Williams Drive.	\$1,500,000
025945.00 2022 HCP 4	Corinna, Corinth, Exeter	Highway Paving Light Capital Paving	Route 11	Beginning at Route 7 and extending northeast 15.75 miles to Route 15.	

ID/Year	Municipality	Scope	Name	Description Total	l Project Cost
025455.00 2023/24 HCP 5	Corinth	Highway-Bridges Bridge Painting	Covered Bridge Road	Robyville Bridge (#1003) over Kenduskeag Stream. Located 0.28 of a mile north of the Kenduskeag town line.	\$150,000
WR 42119 2022 HCP 4	Corinth, Hudson	Drainage Maintenance	Route 43	Ditching and replacing culverts on Route 43. Beginning at the intersection of Route 15 in Corinth and extending 12.00 miles to the Hudson-Alton town line.	\$102,000
018690.05 2022	Dexter	Aviation Runway/Taxiway Crack Sealing	Dexter Regional Airport	Safety and infrastructure improvements that may include crack sealing and pavement markings.	\$103,000
018690.17 2023/24	Dexter	Aviation Airport Buildings New Construction	Dexter Regional Airport	Safety and infrastructure improvements that may include construction of an arrivals building.	\$438,000
025945.00 2022 HCP 4	Dexter	Highway Paving Light Capital Paving	Cambridge Road	Beginning at Ripley town line and extending east 1.71 miles to Route 23.	
025163.00 2022 HCP 4	Dixmont	Highway Safety and Spot Improvements Rural Highways Large Culvert Replacement - PE Only	Simpson Corner Road	Large culvert (#188325) located 0.19 of a mile north of Kenniston Road.	\$60,000
026097.00 2023/24 HCP 3	Dixmont	Highway-Minor Spans Bridge Replacement	Route 202	Crocker Brook Bridge (#5424) over Crocker Brook. Located 0.40 of a mile east of Troy town line.	\$1,000,000
026358.00 2022 HCP 3	Dixmont	Highway Safety and Spot Improvements Rural Highways Large Culvert Rehabilitation - PE Only	Route 202	Large culvert (#18837) located 0.41 of a mile west of Route 143.	\$60,000
025875.00 2023 HCP 4	Dixmont, Etna	Highway Paving Light Capital Paving	Route 143	Beginning at Route 9 and extending east 9.53 miles to Route 2.	
WR 42350 2022 HCP 4	Dixmont, Newburgh	Drainage Maintenance	Kennebec Road	Ditching and replacing culverts on Kennebec Road. Beginning at the intersection of Route 9 in Dixmont and extending east 4.00 miles to the town of Newburg.	\$137,000

ID/Year	Municipality	Scope	Name	Description To	tal Project Cost
022304.00 2022 HCP 4	Drew Plt	Highway-Bridges Bridge Improvements - PE Only	Route 171	Mattawamkeag River Bridge (#5105) over Mattawamkeag River. Located 0.14 of a mil north of Eight Road.	e \$215,000
025521.00 2022 HCP 4	Drew Plt	Highway Safety and Spot Improvements Rural Highways Large Culvert Improvements - PE Only	Route 171	Cross culvert (#137691) located 0.67 of a mile south of Reed Plt.	\$60,000
021782.00 2023/24 HCP 2	Eddington	Highway Safety and Spot Improvements Rural Highways Large Culvert Replacement	Route 46	Large culvert (#46776) located 0.22 of a mil north of Hatcase Pond Road.	e \$875,000
026294.00 2022 HCP 3, 5	Enfield	Bicycle/Pedestrian On-Road Sidewalk/Trail New Construction - PE Only	Route 6/Old County Road	Beginning at Route 155 and extending north 0.50 of a mile.	1 \$120,000
WR 39040 2022 HCP 4	Enfield	Drainage Maintenance	Route 155	Ditching on Route 155 in Enfield. Beginning 0.15 of a mile south of the Enfield-Lincoln town line and extending south 0.56 of a mile to Millett Mallett Road in Lincoln.	
025731.00 2022 HCP 3	Enfield, Lincoln	Highway Paving Rural Highways Highway Cyclical Pavement Resurfacing	Route 2	Beginning 0.10 of a mile south of Mohawk Road and extending north 6.21 miles to Riv Road.	er
024279.00 2023/24 HCP 3	Etna	Highway Safety and Spot Improvements Rural Highways Large Culvert Improvements	Route 2	Large culvert (#47394) located 0.73 of a mil east of West Etna Road.	e \$670,000
021727.01 2022 HCP 3	Greenbush	Highway-Bridges Bridge Replacement	Route 2	Boom Bridge (#3587) over Beach Bridge Brook. Located 2.43 miles north of Milford town line. FHWA BUILD Grant recipient.	\$5,150,000
025877.00 2023 HCP 4	Greenbush, Greenfield Twp, Milford	Highway Paving Light Capital Paving	Greenfield Road	Beginning at Route 2 and extending east 8.74 miles to Crocker Turn Road.	
024797.00 2022	Hampden	Rail Rail/Highway Crossings Rail Crossing Improvements	Route 9	Railroad crossing (#051288Y) located 0.17 a mile north of the Winterport town line.	of \$375,000

ID/Year	Municipality	Scope	Name	Description 1	otal Project Cost
025181.00 2023/24	Hampden	Highway Safety and Spot Improvements Rural Highways	Visitor Information Center	New roof at the Hampden southbound vis information center.	itor \$50,000
		Rest Area Construction/Improvements			
025187.00		Highway Safety and Spot Improvements			
2022	Hampden	Rural Highways	Visitor Information Center	Paving at the Hampden northbound and southbound visitor information centers.	\$600,000
		Rest Area Construction/Improvements			
025193.00		Highway Safety and Spot Improvements			
2022	Hampden	Rural Highways	Visitor Information Center	New roof at the Hampden northbound visi information center.	tor \$44,000
		Rest Area Construction/Improvements			
025195.00		Highway Safety and Spot Improvements			
2022	Hampden	Rural Highways	Visitor Information Center	Gazebo roof at the Hampden northbound visitor information center.	\$10,000
		Rest Area Construction/Improvements			
025281.00		Highway Safety and Spot Improvements			
2023/24	Hampden	Rural Highways	Route 202	Beginning 0.39 of a mile north of Route 9 extending north 0.15 of a mile.	and \$430,000
HCP 1		Slope Stabilization/Protection			
026101.00		Highway Paving		Beginning 0.25 of a mile northeast of	
2023/24	Hampden	Rural Highways	Route 1A	Wheelden Heights and extending northea 1.13 miles.	st
HCP 2		1 1/4" Overlay			
026482.00		Highway Paving			
2023/24	Hampden	Urban Highways	Route 1A	Beginning at the Winterport town line and extending north 3.17 miles.	
HCP 1, 2		1 1/4" Overlay			
WR 41382				Ditching and replacing culverts on the	
2022	Hampden	Drainage Maintenance	Kennebec Road	Kennebec Road. Beginning at the intersection of Route 69 and extending ea	
HCP 4				5.79 miles to the intersection of Route 1A in Hampden.	111
WR 42535		Bridge and Structural		Replacing curb and wearing surface. Sucl	ker
2022	Hampden	Maintenance	Route 1A	Brook Bridge (#0157) on Route 1A in Hampden. Located 0.12 of a mile northea	
HCP 2				of Schoolhouse Lane.	. ,
024171.00		Highway Paving			
2022	Hampden, Hermon	Interstate	Interstate 95 Northbound and Southbound	Beginning at Exit 180 and extending south 3.75 miles.	n
HCP 1	Hellion	Ultra-Thin Bonded Wearing Course	and Southboulld	5.70 miles.	

ID/Year	Municipality	Scope	Name	Description T	otal Project Cost
022581.10 2022 HCP 4	Hampden, Newburgh	Highway Construction/Rehabilitation Rural Highways PMRAP Laydown/Surface HMA	Route 69	Beginning at Route 202 and extending sou 3.87 miles.	uth \$1,510,000
026059.00 2023/24 HCP 1	Hampden, Winterport	Highway Paving Rural Highways Mill And Fill	Route 1A	Beginning 0.01 of a mile south of Memoria Drive and extending north 3.75 miles.	I
WR 37102 2022 HCP 4	Hampden, Newburgh	PMRAP	Route 69	Producing, hauling, and providing addition support activities for the placement of plan mix recycled asphalt pavement (PMRAP). Beginning at Route 202 in Newburgh and extending south 3.87 miles to the Hampde Winterport town line.	t \$1,220,000
026302.00 2022	Hermon	Bicycle/Pedestrian Off-Road Trail/Path New Construction - PE Only	Billing Road	Pedestrian safety improvements including sidewalk on the west side of the road extending to Schoolhouse Lane.	a \$85,000
WR 41503 2022 HCP 4	Herseytown Twp, Stacyville	Drainage Maintenance	Route 11	Ditching on Route 11 in Stacyville and Herseytown. Beginning 1.95 miles south o the Siberia Road in Stacyville and extending 5.29 miles in Herseyville.	
018827.00 2023/24 HCP 4	Howland	Highway Safety and Spot Improvements Rural Highways Large Culvert Rehabilitation	Seboeis Road	Large culvert (#46277) located 5.73 miles north of North Howland Road.	\$607,000
025087.00 2022 HCP 1	Howland	Highway-Bridges Bridge Painting	Interstate 95 Southbound	I-95 SB/Piscataquis River Bridge (#6069) over the Piscataquis River. Located 1.81 miles north of the Exit 217 off-ramp.	\$1,200,000
025535.00 2022 HCP 1	Howland	Highway-Bridges Bridge Painting	Route 6	Route 155/ I-95 Bridge (#6068) over Interstate 95. Located 0.27 of a mile east of Maxfield Road.	of \$700,000
025543.00 2022 HCP 1	Howland	Highway-Bridges Bridge Painting	Interstate 95 Northbound	I-95 NB/ Piscataquis River Bridge (#1419) over Piscataquis River. Located 0.48 of a mile north of River Road.	\$1,200,000
026087.00 2023/24 HCP 1	Howland	Highway-Bridges Bridge Superstructure Replacement	Interstate 95 Southbound	I-95 SB Over Seboeis Road Bridge (#6070 over Seboeis Road. Located 19.69 miles north of Lagrange Road.	9) \$4,500,000

ID/Year	Municipality	Scope	Name	Description	Total Project Cost
025877.00 2023 HCP 4	Howland, Mattamiscontis Twp, Maxfield, Seboeis Plt	Highway Paving Light Capital Paving	North Howland Road/Seboeis Road	Beginning at Route 6 and extending nort 9.31 miles.	h
025877.00 2023 HCP 4	Howland, Maxfield, Medford, Milo	Highway Paving Light Capital Paving	Joe Raymond Road	Beginning at Route 6 and extending eas 15.67 miles to Route 155.	t
024915.00 2022 HCP 2	Kenduskeag	Highway Paving Rural Highways Ultra-Thin Bonded Wearing Course	Route 15	Beginning 0.84 of a mile north of the Kenduskeag Stream Bridge and extending northwest 2.30 miles to Southard Avenua	ng ə.
026384.00 2022 HCP 4	Kingman Twp	Highway Safety and Spot Improvements Rural Highways Large Culvert Replacement - PE Only	Route 170	Large culvert (#111470) located 0.10 of a mile west of Park Street.	a \$60,000
018786.00 2023/24 HCP 2	Lagrange	Highway Construction/Rehabilitation Rural Highways Highway Rehabilitation	Route 6	Beginning 0.11 of a mile west of Medford Road and extending south 0.93 of a mile	
025877.00 2023 HCP 2	Lagrange, Milo, Orneville Twp	Highway Paving Light Capital Paving	Route 6	Beginning at Paddy Hill Road and extend southeast 5.96 miles to the Medford Roa	
025887.00 2023 HCP 4	Lakeville, Springfield	Highway Paving Light Capital Paving	Bottle Lake Road	Beginning at Route 6 and extending sour 6.09 miles.	th
025827.00 2023/24 HCP 3	Lee	Highway Paving Rural Highways Highway Cyclical Pavement Resurfacing	Route 6	Beginning at Lincoln town line and exten east 3.71 miles.	ding
WR 43342 2022 HCP 4	Lee	Drainage Maintenance	Route 168	Ditching on Route 168 at various location Beginning 200 feet east of the Hook Roa and extending east 9.00 miles.	
021847.00 2022 HCP 3	Lincoln	Highway Safety and Spot Improvements Rural Highways Drainage Improvements	Route 2	Beginning at Goding Avenue and extend north 0.80 of a mile to Lee Road.	ing \$323,000

ID/Year	Municipality	Scope	Name	Description To	tal Project Cost
022018.00 2023/24 HCP 3, 4	Lincoln	Bicycle/Pedestrian On-Road Sidewalk/Trail Multimodal Improvements	Route 2/Route 6/Route 155	Beginning 0.06 of a mile south of the intersection of Route 2 on Route 155 and continuing north 0.24 of a mile on Route 2, and 0.03 of a mile on Route 6. Includes sidewalks on both sides of the roads, for a total project length of 3,100 feet.	\$862,000
022653.00 2023/24 HCP 4	Lincoln	Highway Safety and Spot Improvements Urban Highways Drainage Improvements	Route 155	Beginning at Hale Street and extending sou 0.57 of a mile to Transalpine Road.	th \$60,000
025733.00 2022 HCP 3	Lincoln	Highway Paving Rural Highways Highway Cyclical Pavement Resurfacing	Route 2	Beginning 0.29 of a mile northeast of Kelley Avenue and extending east 0.68 of a mile.	
025735.00 2022 HCP 3	Lincoln	Highway Paving Rural Highways Highway Cyclical Pavement Resurfacing	Route 2	Beginning at Lee Road and extending north 6.21 miles to the Winn town line.	
025737.00 2022 HCP 3	Lincoln	Highway Paving Rural Highways Highway Cyclical Pavement Resurfacing	Route 6	Beginning at Main Street and extending eas 7.95 miles to the Lee town line.	ıt
WR 41735 2022 HCP 4	Mattamiscontis Twp, Maxfield, Seboeis Plt	Drainage Maintenance	North Howland Road, Seboeis Road	Ditching on North Howland Road and Seboeis Road in Howland, Mattamiscontis Twp., Maxfield, and Seboeis Plt. Beginning the intersection of Route 6 in Howland and extending north 11.64 miles to the Mountair Road in Seboeis Plt.	\$141,000
022922.00 2023/24 HCP 3	Mattawamkeag	Highway Safety and Spot Improvements Rural Highways Large Culvert Improvements	Route 157	Large culvert (#46619) located 0.37 of a minorth of Jordan Mills Road.	e \$433,000
025425.00 2022 HCP 3	Mattawamkeag	Highway Safety and Spot Improvements Rural Highways Large Culvert Replacement - PE Only	Route 2	Cross culvert (#184299) located 0.38 of a mile northeast of the Winn town line.	\$179,000
025183.00 2023/24	Medway	Highway Safety and Spot Improvements Rural Highways Rest Area Construction/Improvements	Visitor Information Center	Shingle staining at the Medway northbound and southbound visitor information centers.	\$15,000
025331.00 2022	Medway	Bus Parking Lots Reconstruction	Park and Ride Lot	Located 0.36 of a mile south of Village Lane	÷. \$60,000

ID/Year	Municipality	Scope	Name	Description To	otal Project Cost
WR 42775 2022 HCP 4	Medway	Drainage Maintenance	Route 116	Replacing culvert (#107754) located 0.53 cmile east of the Turnpike Road on Route 1 in Medway.	
018699.05 2023/24	Millinocket	Aviation Navigation Aids/Lights Lighting	Millinocket Municipal Airport	Safety and infrastructure improvements that may include an FAA reimbursable agreements for the construction work associated with the reconstruction of Runway 11-29.	ent
018699.06 2023/24	Millinocket	Aviation Runway/Taxiway Reconstruction	Millinocket Municipal Airport	Safety and infrastructure improvements that may include the reconstruction of Runway 11-29 and partial parallel Taxiway "D".	st \$6,180,000
025647.00 2022	Millinocket	Policy, Planning and Research Planning Feasibility Studies	Central Street/Penobscot Avenue	Planning Partnership Initiative Program. Feasibility study regarding bicycle and pedestrian safety within the busiest downtown corridors on Central Street and Penobscot Avenue.	\$75,000
026298.00 2022 HCP 2	Millinocket	Bicycle/Pedestrian On-Road Sidewalk/Trail New Construction - PE Only	Route 11	Beginning at Congress Street and extendir east 0.20 of a mile to Ash Street.	g \$75,000
WR 41546 2022 HCP 4	Millinocket	Bridge and Structural Maintenance	Granite Street	Repairing wearing surface on Granite Street Bridge (#0902) in Millinocket which carries Granite Street over Millinocket Stream. Located 100 feet south of York Street.	et \$182,000
024981.00 2022 HCP 4	Millinocket, T3 Indian Purchase Twp, T4 Indian Purchase Twp	Highway Paving Light Capital Paving	Route 11	Beginning at the T4 Indian Purchase Twp. town line and extending northeast 4.81 mile	es.
WR 42895 2022 HCP 4	Mount Chase	Drainage Maintenance	Route 159	Ditching on Route 159 at various locations. Beginning at Owlsboro Road and extending west 3.07 miles to the Shin Pond Bridge (#2760).	
026304.00 2023/24	Newburgh	Bus Parking Lots New Construction	Park and Ride Lot	Located at Carmel Road North and North County Road.	\$400,000
023689.00 2023/24 HCP 1	Newport, Palmyra	Highway Safety and Spot Improvements Rural Highways Safety Improvements	Route 2	Beginning at the Palmyra town line and extending east 0.22 of a mile. Project funding is contingent on Congressionally Designated Spending approval.	\$4,820,000

ID/Year	Municipality	Scope	Name	Description T	otal Project Cost
024133.00 2022 HCP 1	Newport, Palmyra, Pittsfield	Highway Paving Rural Highways 1 1/4" Overlay	Route 2	Beginning 0.03 of a mile northeast of Pool Road and extending east 9.00 miles. Including 0.32 of a mile on Route 2W.	er
025825.00 2023/24 HCP 3	Newport, Plymouth	Highway Paving Rural Highways Highway Cyclical Pavement Resurfacing	Route 7	Beginning at the Interstate 95 Exit #161 of ramp and extending north 1.12 miles.	f-
018701.04 2022	Old Town	Aviation Runway/Taxiway Reconstruction	Dewitt Field, Old Town Municipal Airport	Safety and infrastructure improvements th may include design, permitting and construction of Taxiway "B".	at \$1,340,000
022445.00 2022 HCP 2	Old Town	Highway Paving Urban Highways Mill And Fill	Route 2A	Beginning at Abbot Street and extending northeast 0.34 of a mile to Jefferson Stree BACTS Sponsored.	t.
023971.00 2022 HCP 3	Old Town	Highway Safety and Spot Improvements Urban Highways Intersection Improvements W/ Signal	Center Street	Located at the intersection of Route 2A an Main Street and Route 2A and Water Stre	
025101.00 2022 HCP 1	Old Town	Highway-Bridges Bridge Painting	Route 16	I-95 Interchange 53 Bridge (#6062) over Interstate 95. Located 0.33 of a mile north Old Bennoch Road.	of \$850,000
025531.00 2022 HCP 1	Old Town	Highway-Bridges Bridge Painting	Interstate 95 Northbound	I-95 NB/ Kirkland Road Bridge (#6059) ov Kirkland Road. Located 0.79 of a mile nor of the Orono town line.	
025533.00 2022 HCP 1	Old Town	Highway-Bridges Bridge Painting	Route 43	Route 43/ I-95 Bridge (#6061) over Interst 95. Located 0.63 of a mile north of Bennoc Road.	
025611.00 2023/24 HCP 4	Old Town	Highway Safety and Spot Improvements Rural Highways Large Culvert Replacement	Route 43	Large culvert (#46853) located 0.40 of a meast of the intersection of Kirkland Road.	nile \$900,000
025777.00 2022 HCP 2	Old Town	Highway Paving Rural Highways Ultra-Thin Bonded Wearing Course	Route 2A	Beginning 0.11 of a mile north of College Avenue and extending north 0.94 of a mile	3 .

ID/Year	Municipality	Scope	Name	Description T	otal Project Cost
025945.00 2022 HCP 2	Old Town	Highway Paving Light Capital Paving	Route 2A	Beginning 0.34 of a mile northeast of Pembroke Drive and extending northeast 1.34 miles to Route 2.	
025999.00 2023/24 HCP 1	Old Town, Orono	Highway Safety and Spot Improvements Rural Highways Lighting	Interstate 95	Begining 0.05 of a mile south of Interstate Exit 193 northbound and extending north 0.60 of a mile. Continuing 0.08 of a mile no of Interstate 95 Exit 193 southbound and extending south 0.50 of a mile.	
024601.00 2022	Old Town, Pittsfield	Highway Construction/Rehabilitation Interstate Highway Rehabilitation	Various Locations	State Police Weigh Station improvements.	\$1,010,000
025619.00 2022 HCP 2, 3, 5	Orono	Bicycle/Pedestrian On-Road Sidewalk/Trail New Construction - PE Only	Route 2/Pine Street	New pedestrian crossings and sidewalk repairs on Main Street between Westwood Drive and Forest Avenue for 0.29 of a mile Improved pedestrian access on Pine Street for 0.06 of a mile.	s100,000
026316.00 2022 HCP 2, 5	Orono	Bicycle/Pedestrian On-Road Sidewalk/Trail Safety Improvements - PE Only	Godfrey Drive/Stillwater Avenue	Pedestrian crossing improvements on Godfrey Drive. Install sidewalk on the eas side of Stillwater Avenue for 0.18 of a mile	
026348.00 2023/24 HCP 3	Orono	Highway Paving Urban Highways Mill And Fill	Route 2	Beginning at the north intersection of Boul Drive and extending north 0.76 of a mile to the Old Town town line. BACTS Sponsore)
022960.00 2022 HCP 2	Patten	Highway Safety and Spot Improvements Rural Highways Drainage Improvements	Route 11	Beginning 0.06 of a mile south of the Patte town line and extending north 0.06 of a mi	
024241.00 2022 HCP 2	Patten	Highway Safety and Spot Improvements Rural Highways Large Culvert Improvements - PE Only	Route 11	Large culvert (#46557) located 0.51 of a morth of the Shin Pond Road.	nile \$100,000
025887.00 2023 HCP 4	Prentiss Twp T7 R3 NBPP, Springfield	Highway Paving Light Capital Paving	Route 169	Beginning at Route 6 and extending northeast 11.97 miles to the T8 R3 NBPP town line.	
025111.00 2023/24 HCP 4	Stacyville	Highway Safety and Spot Improvements Rural Highways Shoulder Improvements	Route 11	Beginning 0.47 of a mile north of the Herse Town Twp. town line and extending northe 0.15 of a mile.	

ID/Year	Municipality	Scope	Name	Description To	tal Project Cost
025875.00 2023 HCP 4	Stetson	Highway Paving Light Capital Paving	Route 222	Beginning at Route 143 and extending east 2.78 miles.	:
024263.00 2022 HCP 4	T6 R8 WELS	Highway Safety and Spot Improvements Rural Highways Large Culvert Improvements - PE Only	Grand Lake Road	Large culvert (#995797) located 0.70 of a mile east of the T5 R8 WELS town line.	\$45,000
024247.00 2022 HCP 4	T6 R8 Wels	Highway Safety and Spot Improvements Rural Highways Large Culvert Improvements - PE Only	Grand Lake Road	Large culvert (#46554) located 0.43 of a mi east of T5 R8 WELS town line.	le \$60,000
023028.00 2022 HCP 3	Veazie	Highway Safety and Spot Improvements Rural Highways Slope Stabilization/Protection - PE Only	Route 2	Located 0.07 of a mile north of Main Street	\$75,000
022266.00 2023/24 HCP 4	Webster Plt	Highway-Bridges Bridge Replacement	Route 170	Mattagodus Bridge (#5116) over Mattagodu Stream. Located 0.43 of a mile southeast o the Kingman Twp. town line.	

Piscataquis

	-	r	\rightarrow		,			ı
	T10 R15 WELS	T10 R14 WELS	T10 R13 WELS	T10 R12 WELS	T10 R11 WELS	T10 R10 WELS	T10 R9 WELS	
	T9 R15 WELS	T9 R14 WELS	T9 R13 WELS	T9 R12 WELS	T9 R11 WELS	T9 R10 WELS	T9 R9 WELS	
	T8 R15 WELS	T8 R14 WELS	Eagle Lake Twp	Soper Mountain Twp	T8 R11 WELS	T8 R10 WELS	T8 R9 WELS	
	T7 R15 WELS	T7 R14 WELS	T7 R13 WELS	T7 R12 WELS	T7 R11 WELS	T7 R10 WELS	T7 R9 WELS	
	T6 R15 WELS	T6 R14 WELS	T6 R13 WELS	T6 R12 WELS	T6 R11 WELS	T6 R10 WELS	Trout Brook Twp	
	T5 R15 WELS	T5 R14 WELS	Chesuncook Twp	T5 R12 WELS	T5 R11 WELS	Ne so urdn ahun k Twp	T5 R9 WELS	
	T4 R15 WELS	T4 R14 WELS	T4 R13 WELS	T4 R12 WELS	T4 R11 WELS	T4 R10 WELS	T4 R9 WELS	
۲	Northe Carr	y Lobster	T3 R13 WELS	T3 R12 WELS	T3 R11 WELS	T3 R10 WELS	Mount Katahdin Twp	
25	1	Middlesex Canal	T2 R13 WELS	T2 R12 WELS	Rainbow Twp	T2 R10 WELS	T2 R9 WELS	Рорг
30	Days Academy Grant Twp	Spence Bay Tw		T1 R12 WELS	T1 R11 WELS	T1 R10 WELS	T1 R9 WELS	Land Brid
		Lily Bay Twp	Frenchtowr Twp	Shawtown Twp	TA R11 WELS	TA R10 WELS		Higl
\ Mo	ig lose wp	Col	llege Grant∖	Bowdoin ollege Grant East Twp	TB R11 WELS	TB R10 WELS		
	oosehead unction Twp	reenville	Vest Twp	T7 R9 I	Katahdin ron Works Twp	Ebeemee Twp	T4 R9 NWP	<u> </u>
1	Shirley	-	Twp	Bowerbanl	\Barnard Ч	Brownville	View Plt	
	Blanchar Twp	Monson	Guilfo	ard	Twp	c Milo	Medford	d
	Kingsb	1	Sar	1	Foxcroft		neville Twp	
	Well	ington	rkman					
	سا							

Piscataquis County				
Population	16,800			
Land Area (sq mi)	3,961			
Bridges	127			
Highway Corridor Priority Mile				
HCP 2	70			
HCP 3	28			
HCP 4	174			
Total HCP 1-4	272			

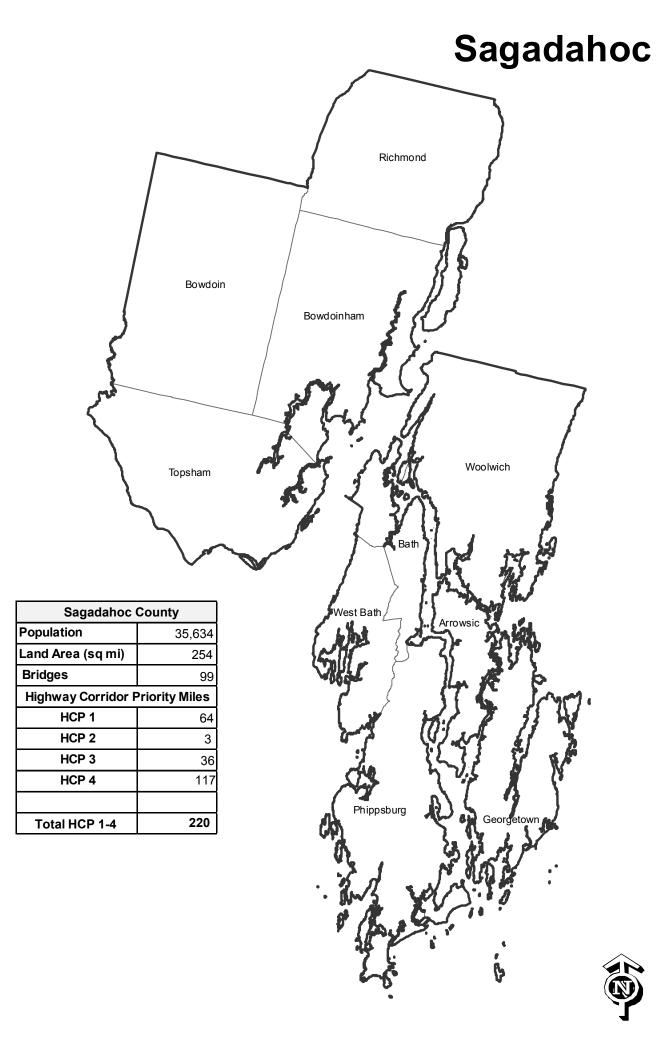


Piscataquis D/Year	Municipality	Scope	Name	Description T	otal Project Cost
024971.00 2022 HCP 2	Abbot	Highway Paving Light Capital Paving	Route 6	Beginning 0.98 of a mile southeast of Gale Road and extending east 0.56 of a mile.	s
024971.00 2022 HCP 2	Abbot, Greenville, Monson, Shirley	Highway Paving Light Capital Paving	Route 6	Beginning at Lily Bay Road and extending south 21.45 miles.	
025707.00 2022 HCP 2	Abbot, Greenville, Monson, Shirley	Highway Construction/Rehabilitation Rural Highways Full Depth Reclaim W/Emulsion - PE Only	Route 6	Beginning at Lily Bay Road and extending south 21.45 miles, then beginning 0.98 of mile south of Gales Road and extending south 0.56 of a mile.	a \$100,000
025763.00 2022 HCP 2	Abbot, Guilford	Highway Paving Rural Highways Ultra-Thin Bonded Wearing Course	Route 6	Beginning 0.03 of a mile west of the Guilfo town line and extending east 0.92 of a mile	
025941.00 2022 HCP 4	Barnard Twp, Bowerbank, Sebec	Highway Paving Light Capital Paving	Bowerbank Road	Beginning at Clark Cove Road and extend east 5.06 miles to Barnard Road.	ing
025941.00 2022 HCP 4	Barnard Twp, Brownville, Sebec, Williamsburg Twp	Highway Paving Light Capital Paving	Sebec Village Road/Barnard Road	Beginning at Route 6 and extending north 10.56 miles to Route 11.	
WR 42646 2022 HCP 4	Barnard Twp, Sebec, Williamsburg Twp	Drainage Maintenance	Sebec Village Road, Barnard Road, Williamsburg Road	Ditching on the Sebec Village Road in Seb Barnard Road in Barnard Twp. and Williamsburg Twp., and Williamsburg Road Brownville. Beginning at the intersection o Route 6 in Sebec and extending 10.63 mile to the intersection of Route 11.	d in \$146,000
024971.00 2022 HCP 4	Beaver Cove, Frenchtown Twp, Greenville, Lily Bay Twp	Highway Paving Light Capital Paving	Lily Bay Road	Beginning at Pritham Avenue and extendir north 18.86 miles.	ng
WR 43476 2022 HCP 4	Beaver Cove, Greenville	Drainage Maintenance	Lily Bay Road	Replacing culverts on Lily Bay Road In Greenville. Beginning 320 feet south of Shoals Road and extending north 14.79 miles to the Lily Bay TwpFrenchtown Tw town line.	\$24,000 o.
025867.00 2023 HCP 4	Brighton Plt, Harmony, Wellington	Highway Paving Light Capital Paving	Route 154	Beginning at Route 151 and extending southeast 10.59 miles to Route 150.	

ID/Year	Municipality	Scope	Name	Description	Total Project Cost
018810.00 2023/24 HCP 4	Brownville	Highway Safety and Spot Improvements Rural Highways Drainage Improvements	Church Street	Located at the intersection of Churc and Stickney Hill Road.	ch Street \$300,000
020415.00 2023/24 HCP 4	Brownville	Highway Safety and Spot Improvements Rural Highways Slope Stabilization/Protection	Route 11	Located 0.75 of a mile south of Airp	ort Road. \$672,000
025877.00 2023 HCP 4	Brownville	Highway Paving Light Capital Paving	Church Street	Beginning at Route 11 and extendir 3.86 miles.	ig north
025877.00 2023 HCP 4	Brownville	Highway Paving Light Capital Paving	Schoodic Lake Road	Beginning at Church Street and extreat 4.39 miles to Lake Avenue.	ending
025941.00 2022 HCP 4	Brownville, Ebeemee Twp, T4 R9 NWP	Highway Paving Light Capital Paving	Route 11	Beginning 0.18 of a mile north of Ch Street and extending north 14.75 m Long A Twp. town line.	
025877.00 2023 HCP 4	Brownville, Milo	Highway Paving Light Capital Paving	Pleasant Street	Beginning at Park Street and extend 6.99 miles to Church Street.	ding north
WR 41356 2022 HCP 2	Charleston, Dover-Foxcroft	Drainage Maintenance	Route 15	Ditching on Route 15 in Charleston Dover-Foxcroft. Beginning 0.28 of a north of Old State Road in Charlest extending to the intersection of Bea Road in Dover-Foxcroft.	ı mile on and
023120.00 2023/24 HCP 4	Dover-Foxcroft	Highway-Bridges Bridge Replacement	Essex Street	Dover Bridge (#5118) over Piscatac Located 0.04 of a mile east of River	
023555.00 2022 HCP 2	Dover-Foxcroft	Highway Paving Rural Highways Mill And Fill	Route 6	Beginning at Lincoln Street and extendent of the second street and extendent street and extendent of the second street an	ending
025329.00 2023/24 HCP 3	Dover-Foxcroft	Highway Safety and Spot Improvements Rural Highways Safety Improvements	Route 15	Located at the intersection of Route Route 15.	a 7 and \$605,000

ID/Year	Municipality	Scope	Name	Description	Total Project Cost
025773.00 2022 HCP 2	Dover-Foxcroft	Highway Paving Rural Highways Ultra-Thin Bonded Wearing Course	Route 15	Beginning 0.19 of a mile south of Dyer R and extending north 4.79 miles.	oad
026075.00 2023/24 HCP 2	Dover-Foxcroft	Highway Paving Rural Highways Mill And Fill	Route 15	Beginning 0.15 of a mile southeast of Be Hill Road and extending northwest 0.95 of mile.	
WR 41086 2022 HCP 4	Dover-Foxcroft	Bridge and Structural Maintenance	Pine Street	Painting beam ends under Cass Notch Crossing Bridge (#5287) on Pine Street i Dover-Foxcroft. Located 370 feet east of Sangerville town line.	n \$65,000
026480.00 2023/24 HCP 2	Dover-Foxcroft, Guilford	Highway Paving Rural Highways 1 1/4" Overlay	Route 6	Beginning 0.02 of a mile east of Sebec S Road and extending east 2.25 miles.	hore
018694.02 2023/24	Greenville	Aviation Runway/Taxiway Reconstruction	Greenville Municipal Airport	Safety and infrastructure improvements t includes design and permitting Taxiway	
018694.03 2022	Greenville	Policy, Planning and Research Airport - General Planning Studies	Greenville Municipal Airport	Safety and infrastructure improvements t may include an environmental assessme for the taxiway and apron.	
018694.06 2023/24	Greenville	Aviation Navigation Aids/Lights New Construction	Greenville Municipal Airport	Safety and infrastructure improvements including the design, permitting, and construction of AWOS III	\$567,000
024217.00 2023/24 HCP 2	Greenville	Highway Safety and Spot Improvements Rural Highways Flashing Beacon	Route 6/15	Located at the intersection of Route 6/15 Lily Bay Road.	and \$161,000
WR 43045 2022 HCP 4	Greenville	Drainage Maintenance	Route 6	Ditching on Lily Bay Road. Beginning 0.2 a mile north of the junction of Cemetery Fand extending south 13.89 miles.	
WR 43199 2022 HCP 3	Greenville	Bridge and Structural Maintenance	Route 6	Repairing wingwall on West Cove Bridge (#3752) in Greenville which carries Route over Wiggin Stream. Located 53 feet eas Greenville-Moosehead Junction Twp. tov line.	es 6 et of \$78,000

ID/Year	Municipality	Scope	Name	Description To	tal Project Cost
025303.00 2023/24 HCP 2	Guilford	Highway-Bridges Bridge Painting	Route 6	Guilford Memorial Bridge (#2337) over the Piscataquis River. Located 0.06 of a mile north of Elm Street.	\$300,000
025875.00 2023 HCP 4	Guilford, Sangerville	Highway Paving Light Capital Paving	Hudson/Pleasant Avenue	Beginning at Route 6 and extending east 1.45 miles to Main Street.	
021794.00 2023/24 HCP 4	Kingsbury Plt	Highway Safety and Spot Improvements Rural Highways Large Culvert Replacement	Route 16	Large culvert (#46502) located 0.22 of a mi east of the Mayfield Twp. town line.	le \$908,000
WR 42025 2022	Kingsbury Plt	Bridge and Structural Maintenance	Hotel Drive	Replace wearing surface on Kingsbury Bridge (#3290) in Kingsbury Plt. which carries Hotel Drive over Kingsbury Stream. Located 210 feet north of Wellington Road Kingsbury Plt.	
020502.01 2022 HCP 2	Milo	Highway-Bridges Bridge Replacement	Route 6	Old Toll Bridge (#2867) over Piscataquis River. Located 0.35 of a mile northwest of Route 11. FHWA BUILD Grant recipient.	\$10,800,000
025209.00 2022 HCP 2	Milo	Highway-Bridges Bridge Improvements - PE Only	Route 6	Canal Bridge (#2124), Second West Openin Bridge (#2931), Milo West Opening Bridge (#2573), East Opening Bridge (#2572) over the Sebec River. Various locations on Rou 6.	. \$300,000
025911.00 2022	Milo	Rail Rail/Highway Crossings Signal Improvements (Rail/Highway Xing)	First Street	Railroad crossing (#051206P) located 0.20 a mile east of Ferry Road.	of \$375,000
WR 43110 2022 HCP 2	Monson, Shirley	Drainage Maintenance	Route 6	Replacing culverts (#111032), (#116605), (#116599), (#110988) on Route 6 in Shirley and Monson.	s17,000
022958.00 2023/24 HCP 3	Parkman	Highway Safety and Spot Improvements Rural Highways Large Culvert Improvements	Route 150	Large culvert (#46300) located 0.26 of a minorth of Wellington Road.	le \$1,210,000
026578.00 2023/24	T1 R9 WELS	Highway Safety and Spot Improvements Rural Highways Rest Area Construction/Improvements	Scenic Byway Gateway	Site improvements that will serve the gener public.	al \$300,000

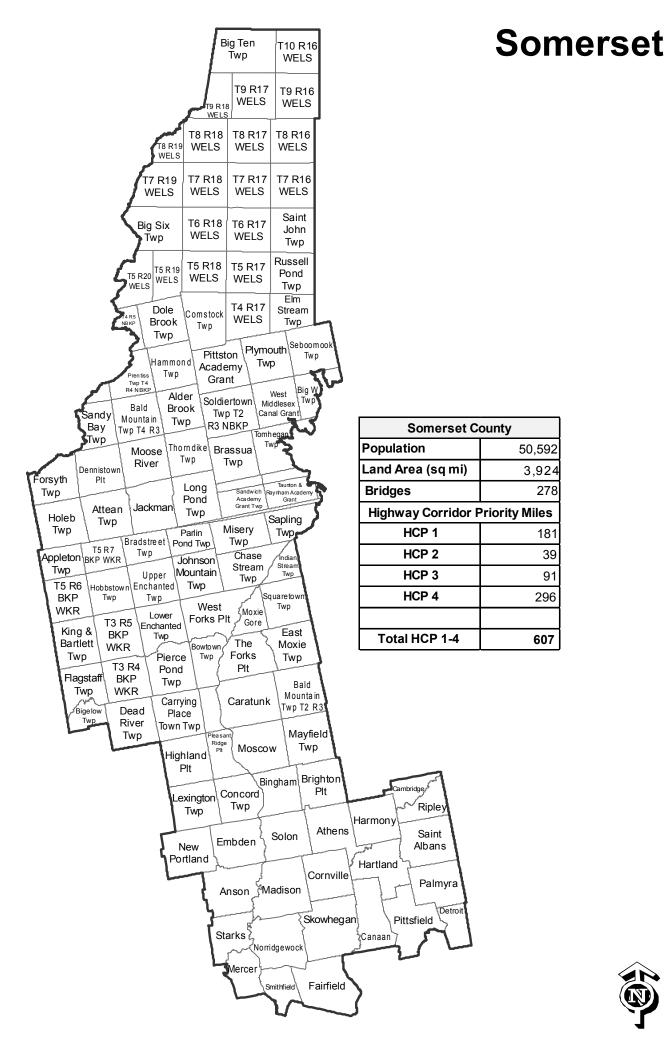


Sagadahoc ID/Year	Municipality	Scope	Name	Description Total	Project Cost
025663.00 2022	Arrowsic	Highway Safety and Spot Improvements Rural Highways	6	Beginning 0.08 of a mile south of Vale Road and extending south 0.39 of a mile. Including large culvert (#46976). Continuing 2.95 miles	
HCP 4	Allowsic	Highway Improvement - PE Only	Noute 121	south and extending south 0.25 of a mile. Including large culvert (#270179).	\$105,000
WR 43619	A	Bridge and Structural Maintenance	Davida 407	Replacing beam supports on Max L. Wilder Memorial Bridge (#2026) in Arrowsic which	
2022 HCP 4	Arrowsic		Route 127	carries Arrowsic Road over Sasonoa River. Located 280 feet southeast of Bailey Bluff Drive.	\$300,000
021664.00 2023/24 HCP 1, 3, 4	Bath	Highway Construction/Rehabilitation Rural Highways Intersection Reconstruction	State Road	Beginning 0.08 of a mile southeast of Richardson Street and extending northwest 0.15 of a mile, including 0.02 of a mile on Richardson Street.	\$1,550,000
024651.02 2022	Bath	System Operations by Others Transit - General Operating Assistance	Rural Transit Admin/ Operations	Transit Administrative and Operating Assistance for Federal Transit Administration §5311 for statewide non-urbanized transit. West's Transportation ME-2020-027.	\$143,000
024959.00 2022 HCP 4	Bath	Highway Paving Light Capital Paving	Old Brunswick Road	Beginning 0.28 of a mile north of New Meadows Road and extending south 1.55 miles.	
025245.00 2023	Bath	System Operations by Others Transit - General Operating Assistance	Rural Transit Admin/ Operations	Transit Administrative and Operating Assistance for Federal Transit Administration §5311 for non-urbanized transit. City of Bath.	\$143,000
025487.00 2022 HCP 1	Bath	Bicycle/Pedestrian On-Road Sidewalk/Trail New Construction - PE Only	Leeman Highway	New sidewalks along the north and southbound sections of Leeman Highway to close gaps in the city's existing sidewalk network.	\$180,000
026334.00 2022 HCP 4, 5	Bath	Bicycle/Pedestrian On-Road Sidewalk/Trail Safety Improvements - PE Only	Washington Street/Union Street/Castine Avenue	Sidewalks on Washington Street, Union Street, and Castine Avenue. Including pedestrian crossing improvements.	\$100,000
024959.00 2022 HCP 3	Bath, Phippsburg	Highway Paving Light Capital Paving	Route 209	Beginning 0.08 of a mile south of High Street and extending south 2.58 miles.	
026160.00 2023/24 HCP 4	Bowdoin	Highway-Minor Spans Bridge Replacement	Route 125	Lewis Bridge (#5396) over West Cathance Stream. Located 0.41 of a mile west of Deer Run Road.	\$1,500,000

ID/Year	Municipality	Scope	Name	Description	Total Project Cost
025099.00 2022 HCP 4	Bowdoinham	Highway-Bridges Bridge Improvements - PE Only	Route 24	Abagadasset Bridge (#5493) over the Abagadasset River. Located 0.15 of a mil east of Carding Machine Road.	e \$150,000
025203.00 2022	Bowdoinham	Ports-Harbors Piers, Floats and Fenders New Construction	Railroad Avenue	Located on Railroad Avenue off of River Road.	\$240,000
WR 43959 2022 HCP 4	Bowdoinham	Custodial Maintenance	Route 25	Tree and Brush removal on Route 24 in Bowdoinham. Beginning at the Topsham-Bowdoinham town line extending west 10 miles to the Bowdoinham-Richmond town line.	.42 \$125,000
025863.00 2023 HCP 4	Bowdoinham, Richmond	Highway Paving Light Capital Paving	Route 24	Beginning at the Topsham town line and extending north 10.43 miles.	
024959.00 2022 HCP 4	Bowdoinham, Topsham	Highway Paving Light Capital Paving	Route 24	Beginning 0.01 of a mile north of Loop Roand extending north 3.08 miles.	ad
WR 42014 2022 HCP 4	Bowdoinham, Gardiner, Richmond	Drainage Maintenance	Route 24	Ditching on Route 24 in Bowdoinham, Richmond and Gardiner. Beginning at the Bowdoinham-Topsham town line and extending north 18.00 miles.	\$75,000
026218.00 2023/24	Perkins Twp Swan Island	Ports-Harbors Piers, Floats and Fenders Rehabilitation	Swan Island Pier	Located on Swans Island.	\$400,000
020848.00 2023/24	Phippsburg	Ports-Harbors Piers, Floats and Fenders Rehabilitation	Popham Road Pier	Pier rehabilitation, located on Fort Pophal Pier.	m \$240,000
024959.00 2022 HCP 3, 4	Phippsburg	Highway Paving Light Capital Paving	Route 209	Beginning 0.40 of a mile north of Sam Da Hill Road and extending south 7.32 miles	
024959.00 2022 HCP 4	Phippsburg	Highway Paving Light Capital Paving	Route 216	Beginning at Popham Road and extendin south 2.28 miles.	g

ID/Year	Municipality	Scope	Name	Description Tot	al Project Cost
025665.00		Highway Safety and Spot Improvements		Beginning 0.71 of a mile east of Route 216 extending east 0.16 of a mile including large culvert (#1017939); Beginning 1.01 miles	
2022	Phippsburg	Rural Highways	Route 209	east of Parker Head Road extending east	\$105,000
HCP 4		Highway Improvement - PE Only		0.73 of a mile; Beginning at Fort Baldwin Road extending east 0.11 of a mile.	
024309.00		Highway Safety and Spot Improvements		Development I control 0.04 o	4
2022	Richmond	Rural Highways	Route 24	Remove railroad abutments. Located 0.04 o a mile north of Route 197.	\$102,000
HCP 4		Safety Improvements			
025069.00				Chausert Deiders (#CACC) aver Albarradassatt	
2023/24	Richmond	Highway-Bridges	Alexander Reed Road	Stewart Bridge (#6186) over Abagadassett River. Located 0.52 of a mile southeast of	\$1,200,000
HCP 4		Bridge Replacement		Brown Road.	ψ.,=σσ,σσσ
023783.00		Highway Safety and Spot Improvements			
2022	Topsham	Urban Highways	Route 201	Located at the intersection of Route 201 and Route 24.	l \$421,000
HCP 2		Intersection Improvements W/ Signal			
024641.01		Highway Paving		Municipal Partnership Initiative Program. Beginning 0.58 of a mile north of Route 24B and extending north 1.00 mile to 295 Overpass Bridge (#6308).	
2022	Topsham	Urban Highways	Route 201		
HCP 2, 3		1 1/4" Overlay			
025395.00	Highway Safety and Spot Improvements		Lawrench and (#2070200 Lawrench 4.00 at law		
2023/24	Topsham	Rural Highways	Interstate 295 Northbound	Large culvert (#927086) located 1.26 miles north of Interstate 295 Exit 31 on-ramp.	\$400,000
HCP 1		Large Culvert Rehabilitation			
025719.00		Highway Paving		Beginning 0.02 of a mile north of Old Augusta Road and extending north 3.67 miles to the	
2022	Topsham	Rural Highways	Route 201		a
HCP 3		Highway Cyclical Pavement Resurfacing		Bowdoin town line.	
026138.00		Highway System Operations			
2024	Topsham	Highways - General	Route 196/Topsham Fair Mall Road	Traffic Signal modifications on Route 196 ar Topsham Fair Mall Road.	d \$1,210,000
HCP 1, 2, 5		System Operations		- Sportan i di man i Gada	, , ,,,,,,,,
026268.00		Highway Paving			
2023/24	Topsham	Rural Highways	Route 196	Beginning at Smith Road and extending southeast 0.99 of a mile.	
HCP 1		Mill And Fill		countries of a fillio.	
WR 43350 2022	Topsham	Bridge and Structural Maintenance	Foreside Road	Repairing wearing surface. Muddy River Bridge (#3825) in Topsham which carries Foreside Road over the Muddy River in Topsham. Located 0.24 of a mile north of Philippon Drive.	\$45,000

ID/Year	Municipality	Scope	Name	Description	Total Project Cost
024959.00 2022 HCP 4	West Bath	Highway Paving Light Capital Paving	Berry's Mill Road	Beginning at Meadow Brook Road and extending north 4.51 miles to State Road	l.
024959.00 2022 HCP 4	West Bath	Highway Paving Light Capital Paving	Campbell Pond Road	Beginning at Brighams Cove Road and extending north 0.26 of a mile to Birch Portion Road.	pint
024959.00 2022 HCP 4	West Bath	Highway Paving Light Capital Paving	New Meadows Road	Beginning at Old Brunswick Road and extending south 0.76 of a mile.	
025267.00 2023/24 HCP 1	Woolwich	Highway Construction/Rehabilitation Rural Highways Intersection Reconstruction	Route 1	Located at the intersection of Route 1 an Nequasset Road.	d \$900,000





Somerset ID/Year	Municipality	Scope	Name	Description To	al Project Cost
023200.00 2023/24 HCP 2	Anson	Highway-Bridges Bridge Wearing Surface Replacement	Route 201A	Robert Garland Bridge (#2615) over Carrabassett River. Located 0.12 of a mile north of Route 234.	\$1,060,000
025931.00 2022 HCP 3	Anson	Highway Paving Light Capital Paving	Route 16	Beginning at Embden Pond Road and extending east 0.43 of a mile to Route 8.	
026069.00 2023/24 HCP 2	Anson	Highway Paving Rural Highways 1 1/4" Overlay	Route 201A	Beginning at Main Street and extending nor 4.60 miles.	th
026113.00 2023/24 HCP 2	Anson, Madison	Highway-Bridges Bridge Wearing Surface Replacement	Route 8/43/148/201A	Bicentennial Memorial Bridge (#2491) over Kennebec River. Located on the Madison- Anson town line.	\$1,000,000
WR 43252 2022 HCP 4	Athens	Drainage Maintenance	Route 43	Ditching on Route 43 in Athens. Beginning a the junction of Route 150 and extending southeast 11.25 miles.	at \$60,000
025867.00 2023 HCP 3, 4	Athens, Brighton Plt, Mayfield Twp	Highway Paving Light Capital Paving	Route 151	Beginning at Route 150 and extending north 12.90 miles to Route 16.	1
025839.00 2023/24 HCP 3	Athens, Cornville	Highway Paving Rural Highways Highway Cyclical Pavement Resurfacing	Route 150	Beginning 0.72 of a mile south of James Road and extending north 4.00 miles.	
025867.00 2023 HCP 4	Athens, Cornville, Hartland	Highway Paving Light Capital Paving	Route 43	Beginning at Route 150 and extending east 11.95 miles to Route 152.	
025841.00 2023/24 HCP 3	Athens, Harmony	Highway Paving Rural Highways Highway Cyclical Pavement Resurfacing	Route 150	Beginning 0.04 of a mile north of Academy Street and extending east 8.91 miles.	
024905.00 2022 HCP 1	Bingham, Caratunk, Moscow	Highway Paving Rural Highways Ultra-Thin Bonded Wearing Course	Route 201	Beginning at the Austin Stream Bridge (#2027) and extending north 4.39 miles. Continuing 0.60 of a mile south of Spruce Grove Road and extending north 3.76 miles to The Forks Plt. town line.	

ID/Year	Municipality	Scope	Name	Description T	otal Project Cost
WR 42699 2022 HCP 1	Bingham, Moscow	Drainage Maintenance	Route 201	Repairing catch basins on Route 201 in Bingham. Beginning 50 feet south of Bate Street and extending north 1.00 mile into Moscow.	\$ \$20,000
022835.00 2023/24 HCP 4	Brighton Plt	Highway Safety and Spot Improvements Rural Highways Large Culvert Replacement	Route 154	Large culvert (#46672) located 0.67 of a mest of the Wellington town line.	nile \$725,000
025987.00 2023/24 HCP 3	Cambridge	Highway-Bridges Bridge Improvements	Route 150	Parkman Road Bridge (#2276) over Ferguson Stream. Located 0.12 of a mile north of Route 152.	\$1,500,000
026478.00 2023/24 HCP 4	Cambridge	Highway-Minor Spans Bridge Replacement	Chandler Hill Road	Hilton Bridge (#1069) over Jimmy Brook. Located 0.52 of a mile southwest of Goose Flat Road.	\$1,500,000
WR 42951 2022 HCP 3	Cambridge	Drainage Maintenance	Route 150	Ditching and replacing culverts on Route 1 in Cambridge. Beginning 320 feet south of North Road and extending south 0.70 of a mile.	
025945.00 2022 HCP 4	Cambridge, Ripley	Highway Paving Light Capital Paving	Dexter Road/Chandler Hill Road	Beginning at Ripley Road and extending northeast 7.06 miles to the Dexter town lin	e.
025867.00 2023 HCP 4	Canaan, Hartland	Highway Paving Light Capital Paving	Route 23	Beginning at Route 2 and extending north 10.42 miles to Route 43.	
WR 42698 2022 HCP 4	Concord Twp	Drainage Maintenance	Route 16	Cleaning under guardrail on Route 16. Beginning at the Concord-Embden town li and extending north 4.30 miles to Cool Ro	
025729.00 2022 HCP 3	Cornville, Skowhegan	Highway Paving Rural Highways Highway Cyclical Pavement Resurfacing	Route 150	Beginning 0.03 of a mile north of Libby La and extending north 5.72 miles.	ne
025871.00 2023 HCP 4	Cornville, Skowhegan	Highway Paving Light Capital Paving	West Ridge Road	Beginning 1.17 miles north of Route 2 and extending north 8.61 miles to Route 150.	

ID/Year	Municipality	Scope	Name	Description Total	al Project Cost
023659.00 2023/24 HCP 4	Detroit	Highway-Bridges Bridge Improvements	Route 69	Village Bridge (#3309) over East Branch Sebasticook River. Located 0.26 of a mile northwest of Troy Road.	\$1,620,000
025869.00 2023 HCP 4	Embden	Highway Paving Light Capital Paving	Katie Crotch Road	Beginning at the New Portland town line and extending southeast 0.54 of a mile to Route 16.	
026370.00 2023/24 HCP 4	Embden	Highway Safety and Spot Improvements Rural Highways Large Culvert Replacement	Crosstown Road	Large culvert (#46730) located 0.36 of a mile east of Dunbar Hill Road.	\$610,000
WR 42781 2022 HCP 4	Embden	Bridge and Structural Maintenance	Route 16	Repairing abutment on Boyington Bridge (#2090) in Embden which carries Route 16 over Martin Stream. Located 260 feet north of the junction of 201A.	of \$23,000
023192.00 2023/24	Fairfield	Highway-Bridges Bridge Painting	Interstate 95 Northbound	I-95/ MCRR Bridge (#5999) over Lower Kennebec River. Located 0.10 of a mile east of Interstate 95 northbound Exit 133.	\$600,000
025123.00 2023/24 HCP 2	Fairfield	Highway Paving Urban Highways Mill And Fill	Route 139	Beginning at Route 201 and extending north 3.06 miles. Continuing at Middle Road and extending north 2.04 miles.	
026432.00 2023/24 HCP 1, 2	Fairfield	Highway Paving Rural Highways Mill And Fill	Route 201/201S	Beginning 0.01 of a mile north of the Waterville town line and extending north 2.77 miles.	,
WR 43543 2022 HCP 4	Fairfield	Bridge and Structural Maintenance	Route 104	Repairing and painting on Black Mills Bridge (#3968) in Fairfield which carries Middle Road over Martin Stream. Located 315 feet north of Breton Hill Road.	\$75,000
WR 42786 2022 HCP 4	Farmington, Industry, Starks	Drainage Maintenance	Route 43	Ditching and replacing culverts. Beginning at the Farmington urban compact line on Route 43 and extending northeast 8.88 miles to the Anson-Starks town line.	
025081.00 2022	Hartland	Communication and Outreach Planning Municipal/Public Outreach	Water Street	Water Street Bridge (#1097) over Overflow BR Sebasticook. Located 0.05 of a mile west of Commercial Street.	\$25,000

ID/Year	Municipality	Scope	Name	Description Total	al Project Cost
WR 40957 2022 HCP 4	Hartland	Drainage Maintenance	Route 152	Cleaning under guardrails and grading shoulders on Route 152 in Hartland. Beginning at the intersection of Route 43 and extending south 1.48 miles.	\$21,000
025115.00 2023/24 HCP 4	Hartland, Palmyra	Highway Construction/Rehabilitation Rural Highways PMRAP DOT Pugmill	Route 152	Beginning 0.22 of a mile north of Ford Hill Road and extending north 1.44 miles.	\$455,000
WR 43193 2022 HCP 4	Highland Plt	Drainage Maintenance	Long Falls Dam Road	Ditching and replacing culverts on Long Falls Dam Road. Beginning at the Highland Plt Lexington Twp. town line and extending south 6.17 miles to the Carrabassett Valley- Highland Plt. town line.	\$177,000
WR 40891 2022 HCP 4	Industry, Starks	Drainage Maintenance	Route 43	Replacing culvert (#165012) in Industry on Route 43. Located at the intersection of Church Street and Industry Road. Replacing culvert (#1039414) on Route 43 in Starks. Located 0.44 of a mile northeast of Branns Mill Road.	\$16,000
018696.04 2022	Jackman	Airport Airport - General Capital Equipment Purchase	Newton Field Airport	Safety and infrastructure improvements that may include acquisition of snow removal equipment.	\$155,000
018696.09 2023/24	Jackman	Aviation Runway/Taxiway Rehabilitation	Newton Field Airport	Safety and infrastructure improvements that include design, construct, and overlay of terminal apron. (phase 2).	\$412,000
018696.17 2022	Jackman	Aviation Runway/Taxiway Reconstruction	Newton Field Airport	Safety and infrastructure improvements that include design, construct, and overlay of terminal apron and taxiway.	\$587,000
026150.00 2023/24 HCP 4	Lexington Twp	Highway-Bridges Bridge Replacement	Long Falls Dam Road	A.J. Albee Bridge (#3042) over Michael Brook. Located 0.03 of a mile north of Old County Road.	\$2,100,000
026368.00 2023/24 HCP 4	Lexington Twp	Highway Safety and Spot Improvements Rural Highways Large Culvert Replacement	Long Falls Dam Road	Large culvert (#46348) located 0.34 of a mile north of Back Road.	\$136,000
023637.00 2022 HCP 3	Long Pond Twp	Highway-Bridges Bridge Substructure Rehabilitation	Route 6	Parlin Stream No. 2 Bridge (#6025) over Parlin Pond Stream. Located 3.14 miles wes of the Sandwich Academy Grant Twp. town line.	t \$423,000

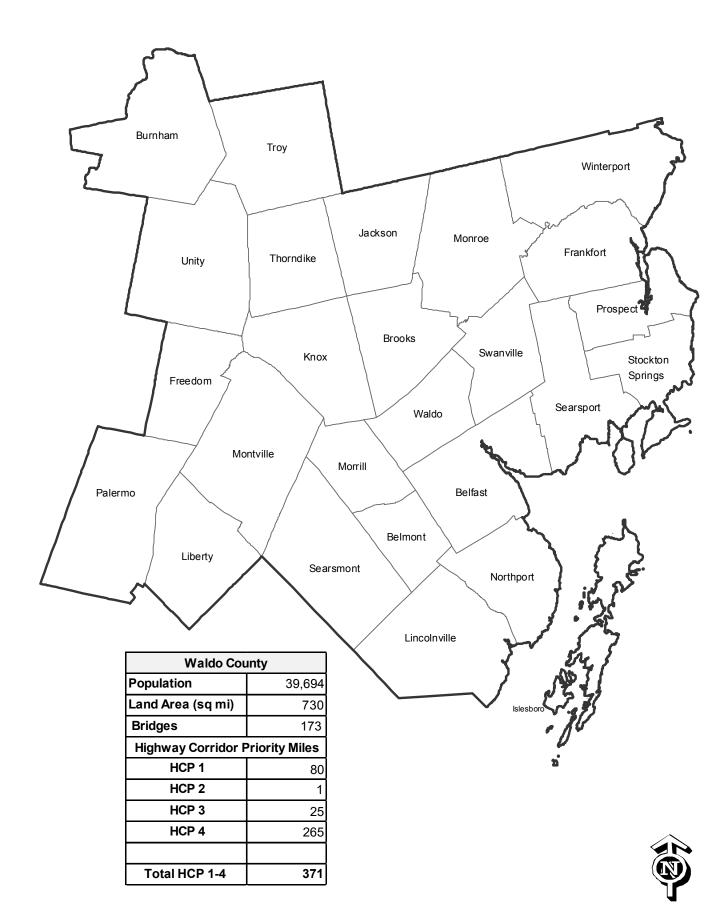
ID/Year	Municipality	Scope	Name	Description	Total Project Cost
025399.00 2022 HCP 4	Madison	Highway Safety and Spot Improvements Rural Highways Drainage Improvements - PE	Route 43	Beginning at the intersection of Routes 8/148/201A and extending east 0.68 of a mile.	\$60,000
025401.00 2022 HCP 2	Madison	Only Highway Safety and Spot Improvements Rural Highways Drainage Improvements - PE Only	Route 201A	Beginning 0.12 of a mile north of Father Rasle Road and extending north 0.93 of a mile.	\$120,000
WR 42944 2022 HCP 4	Madison	Drainage Maintenance	East Madison Road	Ditching and installing underdrain on East Madison Road. Beginning 0.60 of a mile north of Bagley Road and extending north 0.50 of a mile.	
WR 43119 2022 HCP 3	Madison	Drainage Maintenance	Route 148	Ditching and replacing culverts on Route in Madison. Beginning at the intersection Route 201 and extending west 4.61 miles	of ¢55,000
026496.00 2023/24 HCP 2	Madison, Norridgewock	Highway Paving Rural Highways 1 1/4" Overlay	Route 201A	Beginning 0.09 of a mile north of Sophie Nane and extending north 6.32 miles.	Мау
025871.00 2023 HCP 4	Madison, Skowhegan	Highway Paving Light Capital Paving	East Madison Road	Beginning at Route 201 and extending no 7.97 miles to Route 43.	rth
022254.00 2023/24 HCP 4	New Portland	Highway-Bridges Bridge Rehabilitation	Route 146	Carrabassett Bridge (#5131) over the Carrabassett River. Located 0.02 of a mile north of New Portland Road.	e \$1,250,000
025869.00 2023 HCP 4	New Portland	Highway Paving Light Capital Paving	Katie Crotch Road	Beginning at the Embden town line and extending northwest 1.46 miles to Route	146.
025869.00 2023 HCP 4	New Portland	Highway Paving Light Capital Paving	Route 146	Beginning at Bog Road and extending southwest 6.27 miles to Route 27.	
018700.04 2023/24	Norridgewock	Aviation Runway/Taxiway Reconstruction	Central Maine Regional Airport	Safety and infrastructure improvements the may include taxilane reconstruction - phase 1.	

ID/Year	Municipality	Scope	Name	Description	Γotal Project Cost
018700.07 2022	Norridgewock	Aviation Runway/Taxiway Crack Sealing	Central Maine Regional Airport	Airfield crack sealing and pavement markings.	\$130,000
026300.00 2022 HCP 1	Norridgewock	Bicycle/Pedestrian On-Road Sidewalk/Trail Rehabilitation - PE Only	Route 2	Beginning at Perkins Street and extending east 0.53 of a mile.	9 \$135,000
026366.00 2023/24 HCP 1	Norridgewock	Highway Safety and Spot Improvements Rural Highways Large Culvert Rehabilitation	Route 2	Beginning 0.03 of a mile west of Mechanic Street and extending east 0.02 of a mile.	c \$395,000
026500.00 2023/24 HCP 1, 2	Norridgewock	Highway Paving Rural Highways Mill And Fill	Route 2/Route 201A	Beginning at Upper Main Street and extending northeast 0.64 of a mile on Rou 2. Beginning at Route 2 and extending no 0.19 of a mile on Route 201A. Beginning of a mile south of River Road and extendinorth 0.10 of a mile on Route 201A.	orth 0.01
022256.00 2023/24 HCP 4	Palmyra	Highway-Minor Spans Bridge Replacement	Palmyra Road	Hanson Bridge (#1035) over Smith Brook Located 0.34 of a mile south of Spring Hil Road.	
024209.00 2022 HCP 1	Palmyra	Highway Safety and Spot Improvements Rural Highways Safety Improvements	Route 2	Located at the intersection of Route 2 and Route 152.	\$744,000
025315.00 2023/24 HCP 1	Palmyra	Highway-Bridges Bridge Replacement	Route 100	Route 100 / I-95 Bridge (#5957) over Interstate 95. Located 0.86 of a mile north Karen Street.	of \$6,520,000
026468.00 2023/24 HCP 1	Palmyra, Pittsfield	Highway Paving Interstate 1 1/2" Overlay	Interstate 95 Southbound	Beginning 0.14 of a mile west of Route 11 and extending south 7.15 miles.	
018703.01 2023/24	Pittsfield	Aviation Runway/Taxiway Crack Sealing	Pittsfield Municipal Airport	Safety and infrastructure improvements the may include crack seal and pavement markings.	nat \$361,000
021812.00 2022 HCP 4	Pittsfield	Highway Construction/Rehabilitation Rural Highways Highway Rehabilitation	Route 11	Beginning 0.02 of a mile south of Nichols Street and extending north 1.85 miles. Project funding is contingent on Congressionally Designated Spending approval.	\$4,420,000

ID/Year	Municipality	Scope	Name	Description 1	otal Project Cost
023603.00 2022	Pittsfield	Highway-Bridges Bridge Deck Replacement	Interstate 95 Southbound	I-95 SB/ Route 152 and MCRR Bridge (#5986) over Route 152. Located 1.24 mil west of the Palmyra town line.	es \$3,710,000
023607.00 2022 HCP 1	Pittsfield	Highway-Bridges Bridge Deck Replacement	Interstate 95 Northbound	I-95 NB/ North Main Street Bridge (#5989 over Madawaska Avenue. Located 0.38 o mile west of the Palmyra town line.	
023609.00 2022 HCP 1	Pittsfield	Highway-Bridges Bridge Rehabilitation	Interstate 95 Southbound	I-95 SB/ North Main Street Bridge (#1445 over Madawaska Avenue. Located 0.36 o mile west of the Palmyra town line.	
023613.00 2022 HCP 1	Pittsfield	Highway-Bridges Bridge Rehabilitation	Interstate 95 Southbound	I-95 SB/ Sebasticook River Bridge (#1446 over Interstate 95 southbound. Located 1 miles south of the Palmyra town line.	
026109.00 2023/24 HCP 4	Pittsfield	Highway-Minor Spans Bridge Replacement	Route 11/100	Farnham Bridge (#2274) over Farnham Brook. Located 0.12 of a mile north of We Road.	bb \$1,500,000
026111.00 2023/24 HCP 4	Pittsfield	Highway-Minor Spans Bridge Replacement	Route 11/100	Osborne Bridge (#2634) over Farnham Brook. Located 0.18 of a mile north of We Road.	bb \$1,500,000
WR 43821 2022 HCP 4	Pittsfield	Bridge and Structural Maintenance	Route 69	Replacing curb, repairing rail, and piers of Hunnewell Bridge (#5778) in Pittsfield whit carries Route 69 over West Branch Sebasticook River.	n ch \$56,000
025067.00 2022	Saint Albans	Communication and Outreach Planning Municipal/Public Outreach	Webb Ridge Road	Fish Bridge (#1034) over Indian Stream. Located 0.32 of a mile east of Route 23.	\$25,000
026586.00 2022 HCP 5	Saint Albans	Highway-Bridges Bridge Improvements - PE Only	Webb Ridge Road	St. Albans Fish Bridge (#1034) over India Stream. Located 0.35 of a mile northeast Route 152.	
WR 43227 2022 HCP 4	Saint Albans	Drainage Maintenance	Route 43	Replacing culverts on Route 43 in Saint Albans. Beginning 0.34 of a mile east of Hartland Road and extending east 4.45 miles.	\$34,000

ID/Year	Municipality	Scope	Name	Description T	otal Project Cost
022978.00		Highway Safety and Spot Improvements		Large culvert (#47168) located 0.09 of a n	nile
2022	Skowhegan	Rural Highways	Route 104	north of Heritage Drive.	\$95,000
HCP 4		Large Culvert Improvements - PE Only			
024339.00		Highway Safety and Spot Improvements			
2023/24	Skowhegan	Urban Highways	Route 2W	Located at the intersection of Madison Avenue and Commercial Street.	\$902,000
HCP 1		Intersection Improvements W/ Signal			
025277.00		Bicycle/Pedestrian		Beginning 0.38 of a mile northeast of Mary	
2022	Skowhegan	On-Road Sidewalk/Trail	Norridgewock Avenue/Pleasant Street	Street and extending northeast 0.29 of a r on Norridgewock Avenue, and 0.09 of a m	nile \$164,000
HCP 4, 5		Multimodal Improvements - PE Only	/ Worldon Tododin Guroot	on Pleasant Street and extending to Cobu Avenue.	rn + · · · · · · · · · · · · · · · · · ·
026115.00				0 11 B 1 B 1 L (110450) W 1	
2023/24	Skowhegan	Highway-Bridges	Route 150	Smith Pond Bridge (#6152) over West Branch Wesserunsett Stream. Located 0.3	³⁶ \$1,400,000
HCP 3		Bridge Deck Replacement		of a mile north of Molunkus Road.	, , , , , , , , , , , , , , , , , , , ,
WR 42652 2022	Skowhegan	Drainage Maintenance	Malbons Mills Road	Ditching and grading shoulders on Malbor Mills Road in Skowhegan. Beginning at th Skowhegan-Cornville town line and	ns e \$44,000
HCP 4				extending south 2.08 miles.	
022260.01		Highway-Bridges		Main Street Bridge (#2504) over Fall Broo	
2022 HCP 1	Solon	Bridge Replacement	Route 201	Located 0.01 of a mile west of Brook Stree FHWA INFRA Grant recipient.	^{et.} \$4,730,000
WR 42807		Drainage Maintenance		Ditching and replacing culverts on Route	148
2022 HCP 4	Starks	Diamage Maniteriance	Route 148	in Starks. Beginning in Industry near the Industry-Starks town line and extending notes of a mile.	orth \$69,000
025907.00		Rail			
2022	Taunton & Raynham	Rail/Highway Crossings	Route 6	Railroad crossing (#847792N) located 2.5 miles northeast of Adams Dam Road.	3 \$375,000
	Academy Grant	Signal Improvements (Rail/Highway Xing)		miles notated of Adding Daily read.	***********
022362.00				The Forks Bridge (#2841) over the Upper	
2023/24	The Forks Plt, West Forks Plt	Highway-Bridges	Route 201	Kennebec River. Located 0.03 of a mile not Lake Moxie Road.	orth \$790,000
HCP 1		Bridge Rehabilitation		OI LAKE IVIOXIE ROAU.	
025771.00		Highway Paving			
2022	West Forks Plt	Rural Highways	Route 201	Beginning 0.06 of a mile north of The Fork Plt. town line and extending north 7.41 mil	
HCP 1		Ultra-Thin Bonded Wearing Course		com into and extending notur 7.41 IIII	

Waldo



Waldo D/Year	Municipality	Scope	Name	Description T	otal Project Cost
018685.05 2023/24	Belfast	Aviation Runway/Taxiway Crack Sealing	Belfast Municipal Airport	Safety and infrastructure improvements th include crack seal work.	at \$47,000
024651.10 2022	Belfast	System Operations by Others Transit - General Operating Assistance	Rural Transit Admin/ Operations	Transit Administrative and Operating Assistance for Federal Transit Administrat §5311 for statewide non-urbanized transit Waldo Community Action Partners dba Mi Coast Public Transportation ME-2020-027	\$707,000
025229.00 2023	Belfast	System Operations by Others Transit - General Operating Assistance	Rural Transit Admin/ Operations	Transit Administrative and Operating Assistance for Federal Transit Administrat §5311 for non-urbanized transit. Waldo Community Action Partners dba Mid-Coas Public Transportation.	\$707 000
025295.00 2023/24	Belfast	Highway-Bridges Bridge Superstructure Rehabilitation	Route 1	Veterans Memorial Bridge (#5750) over th Passagassawaukeag River. Located 0.27 a mile east of High Street.	of \$250,000
025865.00 2023 HCP 4	Belfast, Morrill, Waldo	Highway Paving Light Capital Paving	Poors Mill Road	Beginning at Route 131 and extending ea 5.87 miles.	st
026454.00 2023/24 HCP 1	Belmont	Highway Safety and Spot Improvements Rural Highways Drainage Improvements	Route 3	Beginning 0.12 of a mile west of Lincolnvil Road and extending east 0.17 of a mile.	le \$100,000
025865.00 2023 HCP 4	Belmont, Morrill, Swanville, Waldo	Highway Paving Light Capital Paving	Route 131	Beginning at Route 3 and extending northeast 15.56 miles to Route 141.	
025939.00 2022 HCP 4	Belmont, Searsmont	Highway Paving Light Capital Paving	Linconville Road	Beginning at Route 173 and extending northeast 2.69 miles to Augusta Road.	
WR 43222 2022 HCP 4	Belmont, Morrill, Waldo	Drainage Maintenance	Route 131	Ditching and replacing of culverts in various places on Route 131 in Belmont, Morrill at Waldo. Beginning with Route 3 and extending north 6.21 miles to Route 137 in Waldo.	nd \$156,000
WR 38825 2022 HCP 4	Belmont, Searsmont	Drainage Maintenance	Lincolnville Road, Howard Road, Lincolnville Road	Replacing culverts (#132466, #132444) or Howard Road and Lincolnville Road in Belmont. Also replacing culvert (#214744) Route 173 in Searsmont.	

ID/Year	Municipality	Scope	Name	Description	Total Project Cost
026398.00 2023/24 HCP 4	Brooks	Highway Safety and Spot Improvements Rural Highways Large Culvert Replacement	Route 7	Large culvert (#51171) locate north of Morgan Pitch Road.	d 1.09 miles \$580,000
026502.00 2023/24 HCP 4	Brooks	Highway Safety and Spot Improvements Rural Highways Drainage Improvements	Route 7	Beginning 0.08 of a mile north Drive and extending north 0.1	
025859.00 2023 HCP 4	Brooks, Knox, Thorndike	Highway Paving Light Capital Paving	Route 139	Beginning 0.24 of a mile west Highway and extending west	
025859.00 2023 HCP 4	Brooks, Knox, Waldo	Highway Paving Light Capital Paving	Route 137	Beginning at Route 131 and e northwest 1.58 miles.	extending
025859.00 2023 HCP 4	Brooks, Monroe, Winterport	Highway Paving Light Capital Paving	Route 139	Beginning 3.73 miles southwe and extending southwest 11.5 Veterans Highway.	
WR 43577 2022 HCP 4	Burnham	Drainage Maintenance	Troy Road	Ditching and replacing of culv places on the Troy Road in Be Beginning with the intersectio 100 and Troy Road and exter miles to the Burnham-Troy to	urnham. n with Route ding east 6.10
022865.00 2023/24 HCP 4	Frankfort	Highway Safety and Spot Improvements Rural Highways Large Culvert Replacement	Loggin Road	Large culverts (#46840 and # 0.14 of a mile west of Old Sta	
025667.00 2022 HCP 1	Frankfort	Highway Safety and Spot Improvements Rural Highways Highway Improvement - PE Only	Route 1A	Beginning 0.01 of a mile soutl Waldo Road and extending no mile. Including large culvert (#	orth 0.42 of a \$155,000
WR 43551 2022 HCP 1	Frankfort	Bridge and Structural Maintenance	Route 1A	Replacing joints in Frankfort of (#2883) which carries 1A over Marsh River. Located 50 feet Lane.	North Branch
026057.00 2023/24 HCP 1	Frankfort, Prospect, Stockton Springs	Highway Paving Rural Highways 1 1/4" Overlay	Route 1A	Beginning at the Route 1-Rou interchange and extending no	

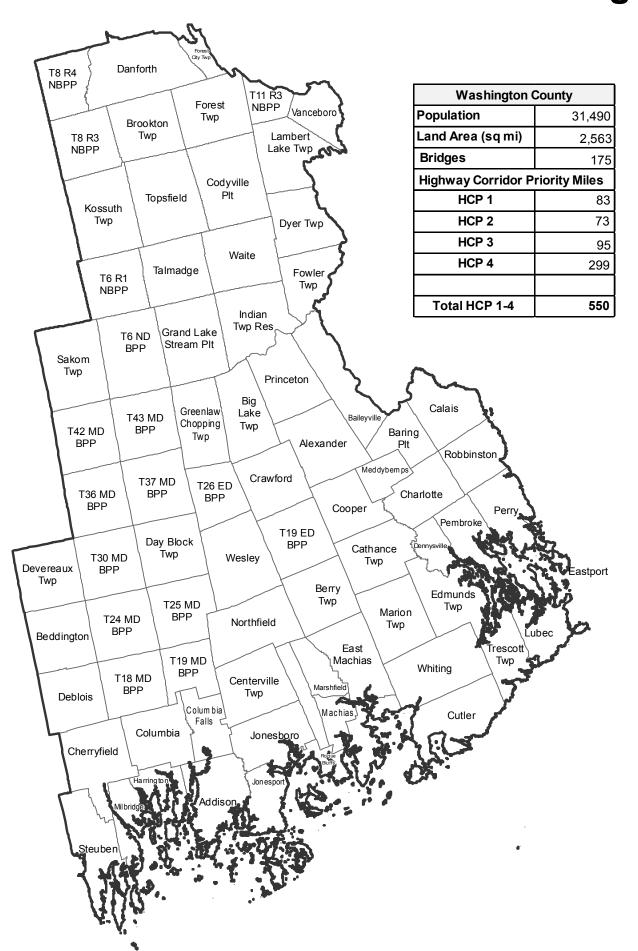
ID/Year	Municipality	Scope	Name	Description	Total Project Cost
025865.00 2023 HCP 4	Frankfort, Searsport	Highway Paving Light Capital Paving	North Searsport Road	Beginning at Black Hill Road and extending north 4.59 miles to Loggin Road.	ng
WR 40024 2022 HCP 4	Frankfort, Searsport	Drainage Maintenance	North Searsport Road, Mount Ephraim Road	Ditching on the Mount Ephraim Road and North Searsport Road in Searsport and Frankfort. Beginning at Route 1 and extending north 11.46 miles to Loggin Ro	\$83,000
026220.00 2023/24 HCP 4	Freedom	Highway-Minor Spans Bridge Replacement	Route 137	Lower Village Bridge (#2485) over Sandy Stream. Located 0.18 of a mile east of Pleasant Street.	\$1,500,000
WR 35439 2022 HCP 4	Knox	Drainage Maintenance	Webb Road	Replacing culvert (#153908) on Webb Ro in Knox. Located 50 feet east of the Old County Road. Replacing culvert (#131798 on Webb Road. Located 0.37 of a mile ea of Route 137.	3) \$300,000
025943.00 2022 HCP 4	Knox, Liberty, Montville	Highway Paving Light Capital Paving	Route 220	Beginning at Route 105 and extending no 18.18 miles to Route 137.	orth
WR 40030 2022 HCP 4	Knox, Thorndike, Troy, Unity	Drainage Maintenance	Route 220	Ditching and replacing culverts in various places on Route 220. Beginning at the Montville-Knox town line and extending no 16.43 miles to the Troy-Detroit town line.	
025865.00 2023 HCP 4	Liberty, Montville, Searsmont	Highway Paving Light Capital Paving	Route 173	Beginning at Route 131 and extending northwest 7.15 miles to Pinnacle Road.	
025859.00 2023 HCP 4	Lincolnville	Highway Paving Light Capital Paving	Route 173	Beginning at Route 1 and extending west 5.28 miles to Route 52.	
026568.00 2022	Lincolnville	Policy, Planning and Research Ferry - General Feasibility Studies	Lincolnville Ferry Service	Parking alternatives will be explored. Located 0.07 of a mile east of Route 1.	\$150,000
WR 43530 2022 HCP 4	Lincolnville	Drainage Maintenance	Route 173	Ditching and replacing of culverts in vario places on Route 173 in Lincolnville. Beginning at the intersection of Route 1 a Route 173 and extending northwest 8.10 miles to the Lincolnville-Searsmont town	and \$126,000

ID/Year	Municipality	Scope	Name	Description To	otal Project Cost
025939.00 2022 HCP 4	Lincolnville, Searsmont	Highway Paving Light Capital Paving	Route 173	Beginning at Route 52 and extending north 6.84 miles to Route 131.	
WR 43223 2022 HCP 4	Morrill, Waldo	Drainage Maintenance	Poors Mill Road	Replacing culverts in various places on the Poors Mill Road in Morrill and Waldo. Beginning at Route 131 and extending southeast 1.90 miles to the Waldo-Belfast town line.	\$28,000
024159.00 2022 HCP 1	Northport	Highway Paving Rural Highways Mill And Fill	Route 1	Beginning 0.23 of a mile north of Pound Hi Road and extending north 2.70 miles.	I
022966.00 2023/24 HCP 1	Prospect	Highway Safety and Spot Improvements Rural Highways Slope Stabilization/Protection	Route 1	Located 0.20 of a mile north of Switzer Spring Road.	\$1,260,000
025541.00 2023/24 HCP 1	Prospect	Highway-Bridges Bridge Improvements	Route 1A	Colson Bridge (#2168) over Colson Stream Located 0.38 of a mile north of Hawes Brid Road.	
026440.00 2023/24 HCP 4	Prospect	Highway-Bridges Bridge Deck Replacement	Route 174	Marsh Bridge (#2510) over Carley Brook. Located 0.40 of a mile east of Route 1A.	\$800,000
WR 42980 2022 HCP 4	Searsmont	Drainage Maintenance	Route 173	Ditching on Route 173 from Searsmont to Liberty. Beginning at the intersection with Route 131 and Route 173 and extending northwest 6.35 miles to Main Street in Liberty.	\$45,000
017281.00 2022 HCP 1	Searsport	Highway Construction/Rehabilitation Rural Highways Reconstruction	Route 1	Beginning at Savage Road and extending northeast 1.94 miles.	\$11,900,000
020805.00 2022	Searsport	Ports-Harbors Channels, Pier Berths Dredging	Searsport Channel	The commercial channel of Searsport, which serves Mack Point.	ch \$5,500,000
025645.00 2022	Searsport	Policy, Planning and Research Ports and Harbors - General Feasibility Studies	Port upgrades for Offshore Wind	Funding for further study, scoping, planning and design of port improvements in Searsport to support offshore wind development through public/private partnerships to facilitate sustainable renewable energy and jobs for Maine.	\$2,000,000

ID/Year	Municipality	Scope	Name	Description T	otal Project Cost
025865.00 2023 HCP 4	Searsport	Highway Paving Light Capital Paving	Mount Ephraim Road	Beginning at East Main Street and extendinorth 7.00 miles to North Searsport Road.	ng
026204.00 2022	Searsport	Ports-Harbors Ports and Harbors - General Multimodal Improvements - PE Only	Mack Point	Located off Trundy Road.	\$125,000
025865.00 2023 HCP 4	Searsport, Swanville	Highway Paving Light Capital Paving	North Searsport Road	Beginning at Route 141 and extending northeast 3.23 miles to Black Hill Road.	
023779.00 2022 HCP 1	Stockton Springs	Highway Safety and Spot Improvements Rural Highways Large Culvert Replacement	Route 1	Large culvert (#46702) located 0.03 of a morth of the Searsport town line.	nile \$1,250,000
025897.00 2023/24	Stockton Springs	Rail Rail/Highway Crossings Signal Improvements (Rail/Highway Xing)	Route 174	Railroad crossing (#051225U) located 0.0 a mile northeast of Route 1A.	7 of \$375,000
025899.00 2023/24	Stockton Springs	Rail Rail/Highway Crossings Signal Improvements (Rail/Highway Xing)	Steamboat Wharf Road	Railroad crossing (#051216V) located 0.13 a mile east of Route 1.	3 of \$375,000
023012.00 2022 HCP 4	Swanville	Highway Safety and Spot Improvements Rural Highways Slope Stabilization/Protection - PE Only	Route 141	Located 1.10 miles north of Town House Road.	\$75,000
WR 40022 2022 HCP 4	Swanville, Waldo	Drainage Maintenance	Route 131	Ditching on Route 131 in Waldo and Swanville. Beginning at Evans Corner and extending northeast 4.73 miles then southeast 2.37 miles to Swan Lake Avenu	\$50,000
WR 43359 2022 HCP 4	Thorndike, Unity	Drainage Maintenance	Route 139	Ditching on Route 139 in Thorndike and Unity. Beginning at the intersection of Eas Thorndike Road and Route 139 in Thorndiand extending northwest 5.15 miles to Dep Street in Unity.	ke \$59,000
WR 43221 2022 HCP 3	Troy	Drainage Maintenance	Route 202	Ditching and replacing of culverts in variouplaces on Route 202 in Troy. Beginning at the South Mitchell Road and extending ea 1.25 miles to the Rogers Road.	

ID/Year	Municipality	Scope	Name	Description	Total Project Cost
025835.00 2023/24	Troy, Unity	Highway Paving Rural Highways	Route 9	Beginning at Marina Road and extendin northeast 8.59 miles.	9
HCP 3		Highway Cyclical Pavement Resurfacing			
025859.00		Highway Paving			
2023	Unity		Route 139 Beginning at Route 220 and extending we 0.69 of a mile to Route 202.	5 5	vest
HCP 3, 4		Light Capital Paving			
026061.00		Highway Paving			
2023/24	Winterport	Rural Highways	Route 1A	Beginning at Mountain View Drive and extending northeast 1.18 miles.	
HCP 1		Mill And Fill		overland nothicast in our most.	
WR 37345				Ditching and replacing culverts in variou places on the Cove Road and Back	s
2022	Winterport	Drainage Maintenance	Back Winterport Road, Cove Road	Winterport Road in Winterport. Beginnin with the Hampden-Winterport town line	
HCP 4			001011000	extending south 1.10 miles then east 1.2 miles to Route 1A.	

Washington





Washington D/Year	Municipality	Scope	Name	Description To	otal Project Cos
016849.00 2022 HCP 5	Addison	Highway-Bridges Bridge Improvements - PE Only	Ridge Road	Dike Bridge (#3718) over West Branch Pleasant River. Located 0.06 of a mile southwest of Water Street.	\$415,000
WR 42398 2022 HCP 4	Addison	Drainage Maintenance	Basin Road, East Side Road, Wescogus Road	Ditching and replacing culverts on Basin Road, East Side Road, Wescogus Road in Addison. Beginning at the intersection of Route 187 and extending 13.11 miles to the intersection of Route 187.	¢333 000
024277.00 2023/24 HCP 1	Baileyville	Highway Safety and Spot Improvements Rural Highways Large Culvert Replacement	Route 9	Large culvert (#46925) located 0.39 of a m west of Route 1.	ile \$713,000
025873.00 2023 HCP 4	Baring Plt, Berry Twp, Cathance Twp, Cooper, East Machias, Marion Twp, Meddybemps	Highway Paving Light Capital Paving	Route 191	Beginning at Route 1A and extending north 34.11 miles to Route 1.	n
WR 42472 2022 HCP 4	Berry Twp, Cathance Twp, Cooper, East Machias	Drainage Maintenance	Route 191	Ditching and replacing culverts on Route 1 Beginning at the intersection of Route 1 in East Machias and extending 22.59 miles to 0.37 of a mile north of North Union Road in Cooper.) \$292 000
025739.00 2022 HCP 3	Brookton Twp, Danforth	Highway Paving Rural Highways Highway Cyclical Pavement Resurfacing	Route 1	Beginning 2.02 miles north of Forest City Road and extending north 9.33 miles.	
021846.00 2023/24 HCP 1	Calais	Highway Safety and Spot Improvements Rural Highways Drainage Improvements	Route 1	Beginning at Main Street and extending south 0.41 of a mile.	\$244,000
022649.00 2023/24 HCP 4	Calais	Highway Safety and Spot Improvements Urban Highways Drainage Improvements	South Street	Beginning 0.07 of a mile east of Washingto Street and extending northeast 0.01 of a mile.	on \$121,000
025503.00 2023/24 HCP 1	Calais	Highway Safety and Spot Improvements Urban Highways Drainage Improvements	Route 1	Located 0.04 of a mile north of Scholl Lane	e. \$150,000
026085.00 2022 HCP 2	Calais	Highway-Bridges Bridge Improvements - PE Only	Main Street	Ferry Point Bridge (#2279) over St. Croix River. Located 0.22 of a mile west of Route 1.	⁹ \$500,000

ID/Year	Municipality	Scope	Name	Description	Total Project Cost
025975.00 2022	Calais, Charlotte	Policy, Planning and Research Railroad - General Feasibility Studies	n Calais Branch	Public advisory process for rail corridor from Calais to A Charlotte.	
021686.10 2023/24 HCP 5	Charlotte	Highway-Bridges Bridge Replacement	Station Road	Moosehorn Bridge (#3332) (Creek. Located 0.17 of a mi Goodell Road.	
025507.00 2023/24 HCP 4	Charlotte	Highway Safety and Spot Improvements Rural Highways Large Culvert Replacement	Route 214	Large culvert (#88727) local north of Charlotte Road.	ed 0.41 of a mile \$480,000
026105.00 2023/24 HCP 4	Charlotte	Highway-Bridges Bridge Replacement	Charlotte Road	Round Pond Bridge (#3787) Pond Outlet. Located 1.10 n Ayers Junction Road.	
020405.00 2022 HCP 3	Cherryfield, Milbridge	Highway Safety and Spot Improvements Rural Highways Highway Improvement - PE Only	Route 1	Beginning 0.07 of a mile nor Street in Milbridge and exter miles.	
025387.00 2023/24 HCP 4	Codyville Twp	Highway-Bridges Bridge Replacement	Route 6	Little Tomah Bridge (#2472) Tomah Stream. Located 1.8 southwest of Todd Farm Ro	0 miles \$2,700,000
025887.00 2023 HCP 3, 4	Codyville Twp, Lambert Lake Twp, Topsfield, Vanceboro	Highway Paving Light Capital Paving	Route 6	Beginning at Route 1 and ex northeast 21.28 miles.	ctending
025165.00 2022 HCP 4	Columbia	Highway Safety and Spot Improvements Rural Highways Large Culvert Replacement - PE Only	Addison Road	Large culvert (#923533) loca mile northwest of the Addisc	
026486.00 2023/24 HCP 2	Columbia, Columbia Falls, Jonesboro	Highway Paving Rural Highways 1 1/4" Overlay	Route 1	Beginning 0.11 of a mile fro and extending east 9.84 mile	
024981.00 2022 HCP 4	Danforth	Highway Paving Light Capital Paving	Bancroft Road	Beginning at the Weston tov extending south 0.80 of a m	

ID/Year	Municipality	Scope	Name	Description To	tal Project Cost
025913.00 2022	Danforth	Rail Rail/Highway Crossings Signal Improvements (Rail/Highway Xing)	Route 169	Railroad crossing (#863160W) located 0.29 of a mile north of Horseback Road.	\$246,000
WR 33256 2022 HCP 3	Danforth	Drainage Maintenance	Route 1	Replacing culvert (#969004) in Danforth. Located 1.80 miles south of the intersection of Route 1 and Route 169.	¹ \$18,000
025297.00 2023/24 HCP 3	Deblois	Highway-Bridges Bridge Deck Replacement	Route 193	Deblois Bridge (#3152) over Narraguagus River. Located 0.14 of a mile east of Lane Road.	\$1,200,000
025529.00 2023/24 HCP 5	East Machias	Highway-Bridges Bridge Replacement	Chase Mills Road	Chase Mills Bridge (#5465) over Gardiner Lake Outlet. Located 0.03 of a mile north o Lakeside Road.	f \$2,000,000
WR 35154 2022 HCP 4	East Machias	Bridge and Structural Maintenance	Rim Road	Repairing piers and sealing Rim Memorial Bridge (#2253) over the Machias River. Located on the East Machias-Machiasport town line.	\$60,000
025137.00 2023/24 HCP 2	East Machias, Machias	Highway Construction/Rehabilitation Rural Highways Full Depth Reclaim W/Cement	Route 1	Beginning 0.03 of a mile east of the Whitneyville town line and extending north 6.59 miles.	\$6,890,000
024975.00 2022 HCP 2	East Machias, Whiting	Highway Paving Light Capital Paving	Route 1	Beginning 0.37 of a mile southeast of Chas Mill Road and extending southeast 1.60 miles.	es
018691.02 2022	Eastport	Aviation Navigation Aids/Lights Lighting	Eastport Municipal Airport	Safety and infrastructure improvements that may include a precision approach path indicator and a segmented circle.	t \$180,000
018691.03 2022	Eastport	Aviation Apron Rehabilitation	Eastport Municipal Airport	Pavement maintenance and pavement marking for the apron.	\$220,000
023038.00 2023/24 HCP 1	Eastport	Highway Safety and Spot Improvements Rural Highways Drainage Improvements	Route 190	Beginning at Deep Cove Road and extendi east 0.62 of a mile to Water Street.	ng \$446,000

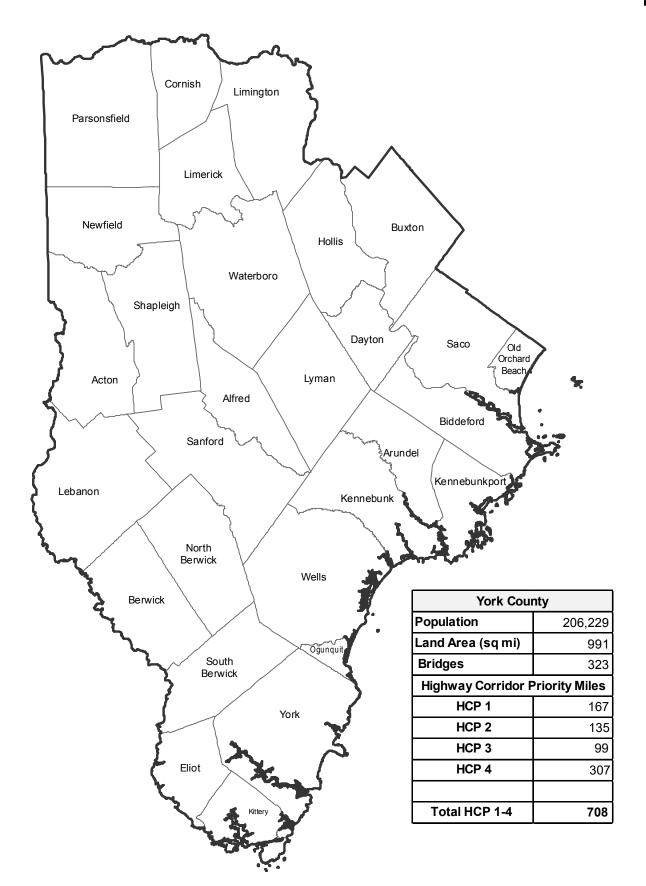
ID/Year	Municipality	Scope	Name	Description To	otal Project Cost
024357.00 2022 HCP 5	Eastport	Bicycle/Pedestrian On-Road Sidewalk/Trail Multimodal Improvements	High Street	Beginning at Battery Street and extending north 0.27 of a mile.	\$585,000
025201.00 2022	Eastport	Ports-Harbors Marine Buildings/Facilities Rehabilitation	Eastport Fish Pier	Located 0.02 of a mile north of Water Stree	rt. \$66,000
026208.00 2023/24	Eastport	Ports-Harbors Breakwaters Reconstruction	Breakwater Pier	Located off Sea Street. This project is only partially funded for construction and is contingent upon a successful future competitive grant application.	\$800,000
026210.00 2023/24	Eastport	Freight Facility Freight Facilities - General Capital Equipment Purchase	Barron Road	Located 0.35 of a mile south of Newport Road at Estes Head. This project is only partially funded for construction and is contingent upon a successful future competitive grant application.	\$150,000
025873.00 2023 HCP 4	Edmunds Twp	Highway Paving Light Capital Paving	South Edmunds Road	Beginning at Route 1 and extending east 0.46 of a mile to Park Road.	
WR 42346 2022 HCP 4	Harrington	Drainage Maintenance	Dorman Road	Ditching and replacing culverts on Dorman Road. Beginning at the intersection of Rou 1A and extending 1.77 miles to the intersection of Route 1 in Harrington.	e \$138,000
022651.00 2022 HCP 2	Harrington, Milbridge	Highway Safety and Spot Improvements Rural Highways Highway Improvement - PE Only	Route 1A	Beginning at Route 1 in Milbridge and extending north 0.16 of a mile. Beginning 0.25 of a mile north of Cross Road in Milbridge and extending north 3.39 miles.	\$415,000
WR 43487 2022 HCP 2	Jonesboro	Bridge and Structural Maintenance	Route 1	Replace wearing surface on Chandler Rive Bridge (#2149) in Jonesboro which carries over Chandler River on Route 1. Located 3 feet north of Looks Point Road.	
025989.00 2023/24 HCP 4	Jonesport	Highway-Bridges Bridge Replacement	Route 187	Cross Cove Bridge (# 2207) over Cross Cove. Located 0.01 of a mile northeast of Island Street.	\$2,500,000
025993.00 2023/24 HCP 4	Jonesport	Highway-Minor Spans Bridge Replacement	Route 187	Cummings Bridge (#2211) over Donovan Creek. Located 0.09 of a mile east of India River Road.	n \$1,500,000

ID/Year	Municipality	Scope	Name	Description T	otal Project Cost
026402.00 2022 HCP 4	Lambert Lake Twp	Highway Safety and Spot Improvements Rural Highways Large Culvert Replacement - PE Only	Route 6	Large culvert (#894499) located 2.83 mile northeast of Vanceboro town line.	s \$45,000
020497.00 2022 HCP 4	Lubec	Highway-Bridges Bridge Improvements - PE Only	Route 189	FDR Memorial Bridge (#5978) over Lubec Narrows. Located 0.11 of a mile northeas Water Street.	
025365.00 2023/24 HCP 4	Lubec	Highway Safety and Spot Improvements Minor Collectors Slope Stabilization/Protection	South Lubec Road	Beginning 0.47 of a mile west of Quoddy Farm Road and extending southwest 0.08 a mile.	of \$370,000
025367.00 2023/24 HCP 4	Lubec	Highway Safety and Spot Improvements Minor Collectors Slope Stabilization/Protection	South Lubec Road	Beginning 0.31 of a mile north of Bridges Lane and extending north 0.04 of a mile.	\$350,000
025873.00 2023 HCP 4	Lubec	Highway Paving Light Capital Paving	South Lubec Road	Beginning 0.69 of a mile east of Spark Plu Lane and extending northwest 4.60 miles.	
025873.00 2023 HCP 4	Lubec, Trescott Twp, Whiting	Highway Paving Light Capital Paving	Route 189	Beginning at Route 1 and extending northeast 11.12 miles the Canadian Borde	er.
016714.00 2024	Machias	Policy, Planning and Research Planning Enhanced Project Scoping	Route 1	Dike Bridge (#2246) over Middle River. Located 0.17 of a mile north of Route 1A.	\$1,140,000
016714.01 2023/24 HCP 2	Machias	Highway-Bridges Bridge Improvements	Route 1	Dike Bridge (#2246) over Middle River. Located 0.17 of a mile north of Route 1A. This project is only partially funded for construction and is contingent upon a successful future competitive grant application.	\$2,500,000
018698.05 2023/24	Machias	Aviation Runway/Taxiway New Construction	Machias Valley Regional Airport	Safety and infrastructure improvements th may include design and permitting for taxi lane construction.	
018698.06 2022	Machias	Policy, Planning and Research Airport - General Field Investigations, Studies, And Research	Machias Valley Regional Airport	Taxilane study - Environmental Assessme and NEPA review.	ent \$93,000

ID/Year	Municipality	Scope	Name	Description To	otal Project Cost
018698.07 2022	Machias	Aviation Airport - General Sale Or Purchase Of Lot Or Building	Machias Valley Regional Airport	To acquire land for a longer runway, which would facilitate LifeFlight, the lifesaving medical/emergency air transport for the region.	\$1,290,000
022655.00 2023/24 HCP 4	Machias	Highway Safety and Spot Improvements Urban Highways Drainage Improvements	Route 1A	Beginning 0.08 of a mile north of Center Street and extending north 0.29 of a mile to Route 1.	\$602,000
023673.00 2022 HCP 2	Machias	Highway Safety and Spot Improvements Rural Highways Safety Improvements - PE Only	Route 1	Beginning 0.28 of a mile north of Court Stream and extending north 0.38 of a mile.	eet \$60,000
025211.00 2023/24 HCP 4	Marion Twp	Highway-Minor Spans Bridge Replacement	Route 86	Clifford Bridge (#5223) over Clifford Stream Located 1.56 miles southwest of Marion Station Road.	n. \$1,500,000
024651.13 2022	Milbridge	System Operations by Others Transit - General Operating Assistance	Rural Transit Admin/ Operations	Transit Administrative and Operating Assistance for Federal Transit Administration §5311 for statewide non-urbanized transit. West's Transportation ME-2020-027.	on \$85,000
018704.03 2023/24	Princeton	Aviation Navigation Aids/Lights New Construction	Princeton Municipal Airport	Safety and infrastructure improvements that may include design and permitting of taxilanes for hangar development.	t \$361,000
018704.05 2022	Princeton	Aviation Runway/Taxiway Crack Sealing	Princeton Municipal Airport	Safety and infrastructure improvements tha may include a pavement maintenance proje (apron and runway) to include pavement markings.	
026093.00 2023/24 HCP 1	Robbinston	Highway-Minor Spans Bridge Replacement	Route 1	Mill Cove New Bridge (#6205) over Mill Cove. Located 0.08 of a mile north of Ridge Road.	\$1,800,000
025223.00 2023	Steuben	System Operations by Others Transit - General Operating Assistance	Rural Transit Admin/ Operations	Transit Administrative and Operating Assistance for Federal Transit Administration §5311 for non-urbanized transit. West's Transportation.	on \$96,000
WR 41576 2022 HCP 4	Topsfield, Vanceboro	Drainage Maintenance	Route 6	Ditching on Route 6 in Topsfield and Vanceboro. Beginning at the intersection of Route 1 in Topsfield and extending east to the Canadian border.	\$69,000

ID/Year	Municipality	Scope	Name	Description Tot	al Project Cost
026089.00 2023/24 HCP 4	Trescott Twp	Highway-Minor Spans Bridge Replacement	Route 191	Rice Bridge (#2714) over Rice Stream. Located 0.21 of a mile north of Moose River Road.	\$1,500,000
026224.00 2023/24 HCP 4	Vanceboro	Highway-Bridges Bridge Substructure Rehabilitation	Route 6	International Bridge (#2401) over Saint Croix River. Located 0.04 of a mile east of Water Street.	\$500,000
026091.00 2023/24 HCP 1	Wesley	Highway-Minor Spans Bridge Replacement	Route 9	B16 New Stream Bridge (#6289) over E. Branch B16 New Steam. Located 0.67 of a mile west of Junior Williams Road.	\$1,000,000
026230.00 2023/24 HCP 1	Wesley	Highway-Minor Spans Bridge Replacement	Route 9	Beaver Dam Bridge (#2061) over Beaver Dam Brook. Located 3.00 miles north of Junior Williams Road.	\$1,200,000
024975.00 2022 HCP 2	Whiting	Highway Paving Light Capital Paving	Route 1	Beginning 0.12 of a mile northeast of Bean Heath Road and extending northeast 2.98 miles.	

York







York ID/Year	Municipality	Scope	Name	Description	Total Project Cost
020267.00 2022 HCP 2	Acton	Highway Construction/Rehabilitation Rural Highways Highway Rehabilitation - PE	Route 109	Beginning 0.60 of a mile south of Garvin Road and extending north 2.21 miles.	\$750,000
025757.00 2022	Acton, Shapleigh	Only Highway Paving Rural Highways Ultra-Thin Bonded Wearing	Route 109	Beginning at Shapleigh Corner Road and extending north 3.84 miles.	ı
HCP 2 025459.00 2023/24 HCP 2	Alfred	Course Highway Safety and Spot Improvements Rural Highways Safety Improvements	Route 4	Beginning 0.56 of a mile north of the San town line and extending north 0.26 of a m	
026376.00 2023/24 HCP 1	Alfred	Highway Safety and Spot Improvements Rural Highways Large Culvert Replacement	Route 202	Large culvert (#46513) located 0.05 of a south of Brock Road.	mile \$500,000
022821.00 2022 HCP 1	Alfred, Lyman	Highway Safety and Spot Improvements Rural Highways Highway Improvement - PE Only	Route 111	Beginning 0.08 of a mile east of Graves F and extending west 0.96 of a mile.	Road \$210,000
024349.00 2022 HCP 1	Alfred, Lyman	Maintenance Rural Highways Maintenance - Vegetation	Route 111	Beginning at Walker Road and extending west 0.96 of a mile to Blueberry Hill Road	
022823.00 2023/24 HCP 2	Arundel	Highway Safety and Spot Improvements Rural Highways Install Or Replace Traffic Signals	Route 1	Located at the intersection of Route 1 and Log Cabin Road.	d \$435,000
023509.00 2023/24 HCP 2	Arundel	Highway Safety and Spot Improvements Rural Highways Install Or Replace Traffic Signals	Route 1	Beginning at River Road and extending r 0.03 of a mile to Limerick Road.	north \$415,000
025397.00 2023/24 HCP 4	Arundel	Highway Safety and Spot Improvements Rural Highways Large Culvert Replacement	Log Cabin Road	Large culvert (#46490) located 0.04 of a south of Old Post Road.	mile \$480,000
026226.00 2023/24 HCP 4	Arundel, Kennebunk	Highway-Bridges Bridge Replacement	Route 35	Days Mill Bridge (#2221) over Kennebun River. Located 0.02 of a mile north of Day Mills Road.	

ID/Year	Municipality	Scope	Name	Description T	otal Project Cost
020249.00		Highway Safety and Spot Improvements			
2022	Arundel, Lyman	Rural Highways	Route 111	Beginning at Route 35 and extending east 1.00 mile to Thompson Road.	\$450,000
HCP 1		Highway Improvement - PE Only			
022284.00				New Dam Bridge (#6053) over Salmon Fa	lle.
2023/24	Berwick	Highway-Bridges	New Dam Road	River. Located on the Berwick, Maine-	\$412,000
HCP 5		Bridge Rehabilitation		Somersworth, New Hampshire state line.	
022606.00				Eddy Bridge (#6048) over Salmon Falls	
2023/24	Berwick	Highway-Bridges	Rochester Street	River. Located on the Berwick, Maine - Somersworth, New Hampshire state line.	\$645,000
HCP 4		Bridge Rehabilitation		Somersworth, New Hampshire state line.	
023529.00		Highway Safety and Spot Improvements			
2022	Berwick	Rural Highways	Route 9	Large culvert (#189339) located 0.02 of a mile west of Old Sanford Road.	\$800,000
HCP 2		Large Culvert Replacement			
024647.00		Highway Safety and Spot Improvements			
2023/24	Berwick	Urban Highways	Route 9	Located at the intersection of Saw Mill Hill Road and Route 9/School Street. KACTS	\$890,000
HCP 2, 4		Intersection Improvements W/O Signal		Sponsored.	*****
026466.00		Highway Safety and Spot Improvements			
2022	Berwick	Urban Highways	Route 9	Beginning 0.14 of a mile north of Logan Street and extending north 4.09 miles.	\$250,000
HCP 2		Highway Improvement - PE Only		<u> </u>	
WR 43472		Drainage Maintenance		Ditching Route 236 Berwick. Beginning at	the
2022	Berwick	Drainage Maintenance	Route 236	South Berwick town line and extending no to Powerhouse Road.	
HCP 2				to Powernouse Road.	
018687.06		Aviation		Safety and infrastructure improvements th	at
2023/24	Biddeford	Apron	Biddeford Municipal Airport	may include General Aviation apron design and reconstruction.	
		Reconstruction		and reconstruction.	
018687.07		Airport			
2022	Biddeford	Airport - General	Biddeford Municipal Airport	Safety and infrastructure improvements th include snow removal equipment.	at \$206,000
		Capital Equipment Purchase	·		
024641.04		Highway Safety and Spot Improvements		Municipal Doubership Initiative Descrip	
2022	Biddeford	Urban Highways	Route 1	Municipal Partnership Initiative Program. Located at the intersection of Route 1, Pea	arl \$2,500,000
HCP 2		Intersection Improvements W/ Signal		Street and Spruce Street.	

ID/Year	Municipality	Scope	Name	Description Tot	al Project Cost
024651.03 2022	Biddeford	System Operations by Others Transit - General Operating Assistance	Rural Transit Operations and PM	Transit Operating Assistance for Federal Transit Administration §5311 for statewide non-urbanized transit. Biddeford-Saco-Old Orchard Beach Transit ME-2020-027.	\$274,000
025017.00 2022 HCP 4	Biddeford	Highway Paving Urban Highways Mill And Fill	South Street	Beginning at Main Street and extending wes 0.34 of a mile to 0.12 of a mile west of Cathedral Oaks Drive. PACTS Sponsored.	st
025043.00 2022	Biddeford	Policy, Planning and Research Planning Planning Studies	South Street	Study to evaluate transportation alternatives to improve connectivity between I-95 via Exi 32 South Street and downtown Biddeford in order to relieve congestion along Route 111 and to support economic development.	t
025051.00 2022	Biddeford	System Operations by Others Transit - General Operating Assistance	Urban Transit Operations	Biddeford Downtown Circulator Project.	\$359,000
025053.00 2023	Biddeford	System Operations by Others Transit - General Operating Assistance	Urban Transit Operations	Biddeford Downtown Circulator Project.	\$359,000
025243.00 2023	Biddeford	System Operations by Others Transit - General Operating Assistance	Rural Transit Operations/ Preventive Maintenance	Transit Operating Assistance for Federal Transit Administration §5311 for non-urbanized transit. Biddeford, Saco, Old Orchard Beach (BSOOB) Transit.	\$313,000
025653.00 2022 HCP 2	Biddeford	Highway Construction/Rehabilitation Urban Highways Intersection Reconstruction - PE Only	Elm Street	Beginning at St. Mary Street and extending northeast 0.12 of a mile to Lincoln Street. PACTS Sponsored	\$200,000
025805.00 2022 HCP 4	Biddeford	Highway Paving Urban Highways Mill And Fill	South Street	Beginning at Jefferson Street and extending west 0.22 of a mile to Elm Street. PACTS MPI Sponsored.	
025959.00 2023/24 HCP 4	Biddeford	Highway Paving Urban Highways Mill And Fill	Hill Street/Landry Street	Beginning at West Street and extending south 0.25 of a mile on Hill Street. Beginning at Precourt Street and extending east 0.17 of a mile to Hill Street. PACTS Sponsored.	
025963.00 2023/24 HCP 2	Biddeford	Highway Paving Urban Highways Mill And Fill	Route 111	Beginning at Pool Street and extending wes 0.20 of a mile to Birch Street. Beginning at Graham Street and extending west 0.22 of a mile to Route 1. PACTS Sponsored.	

ID/Year	Municipality	Scope	Name	Description To	otal Project Cost
WR 43914 2022 HCP 4	Biddeford	Bridge and Structural Maintenance	South Street	Repairing wearing surface and approaches South Street Crossing West Bridge (#6194 in Biddeford which carries South Street ove B&M Railroad Spur.)
024983.00 2022	Biddeford, Saco	Policy, Planning and Research Planning Planning Studies	Eastern Trail	Planning Partnership Initiative Program. Evaluation of a new section of the Eastern Trail, including a safe way for bicyclists and pedestrians to cross the Saco River between Biddeford and Saco.	
025713.00 2022 HCP 3	Buxton	Highway Paving Rural Highways Highway Cyclical Pavement Resurfacing	Portland Road	Beginning at Route 202 and extending eas 2.37 miles to Route 22.	t
025795.00 2022 HCP 3	Buxton	Highway Paving Rural Highways Highway Cyclical Pavement Resurfacing	Route 4A	Beginning at Route 112 and extending eas 0.75 of a mile to Route 4.	t
026380.00 2023/24 HCP 3	Buxton	Highway Safety and Spot Improvements Rural Highways Large Culvert Replacement	Route 22	Large culvert (#1063182) located 0.38 of a mile northwest of Dunnell Road.	\$180,000
026382.00 2023/24 HCP 3	Buxton	Highway Safety and Spot Improvements Rural Highways Large Culvert Replacement	Route 22	Large culvert (#1063141) located 0.01 of a mile southeast of Rankin Road.	\$800,000
WR 43389 2022 HCP 3	Buxton	Drainage Maintenance	Route 22	Ditching Route 22 in Buxton. Beginning at Broadturn Road and extending northwest to Route 202.	D \$100,000
023643.00 2022 HCP 1	Buxton, Hollis	Highway-Bridges Bridge Deck Replacement	Route 202	Salmon Falls Bridge (#3708) over Saco River. Located on the Hollis- Buxton town line.	\$3,000,000
025479.00 2022 HCP 4	Buxton, Hollis	Highway-Bridges Bridge Improvements - PE Only	West Buxton Road	West Buxton Bridge (#3340) over the Saco River. Located 0.07 of a mile west of Route 112.	
022847.00 2022 HCP 2	Cornish	Highway Safety and Spot Improvements Highway-Minor Spans Slope Stabilization/Protection	Route 25	Little River Bridge (#2465) over Little River. Beginning 0.01 of a mile east of Thompson Street and extending west 0.02 of a mile.	

ID/Year	Municipality	Scope	Name	Description	Total Project Cost
024963.00 2022 HCP 4	Cornish	Highway Paving Light Capital Paving	South Hiram Road	Beginning at the Hiram town line and extending east 0.62 of a mile to Route 25	
WR 43913 2022 HCP 3	Cornish	Bridge and Structural Maintenance	Depot Road	Mill and fill wearing surface and approach and replace joint headers to Depot Bridge (#3025) in Cornish which carries Route 5 over Saco River.)
023551.00 2023/24 HCP 3	Dayton	Highway Safety and Spot Improvements Rural Highways Large Culvert Rehabilitation	Route 5	Large culvert (#46526) located at the intersection of Route 5 and River Road.	\$805,000
019429.00 2022 HCP 2	Eliot	Highway Safety and Spot Improvements Urban Highways Intersection Improvements W/ Signal - PE Only	Route 236	Located at the intersection of Route 236 and Depot Road.	and \$235,000
025587.00 2024	Eliot	System Operations by Others Transit - General Operating Assistance	Urban Transit Operating	FTA Section 5307 for Operating Assistan Kittery Area Comprehensive Transportati System (KACTS) urban area (Dover-Rochester).	ce - on \$252,000
025857.00 2023 HCP 3, 4	Eliot	Highway Paving Light Capital Paving	State Road	Beginning at the Kittery town line and extending north 1.37 miles to Route 103.	
025857.00 2023 HCP 4	Eliot	Highway Paving Light Capital Paving	Beech Road	Beginning at State Road and extending n 2.54 miles to Route 236.	orth
025857.00 2023 HCP 4	Eliot	Highway Paving Light Capital Paving	Route 103	Beginning at Route 236 and extending so 3.66 miles to Old Road.	outh
WR 43463 2022 HCP 4	Eliot	Drainage Maintenance	Beech Ridge Road	Ditching on Beech Ridge Road in Eliot. Beginning at the intersection of Route 23 and extending south west 0.97 of a mile the intersection of State Road.	
WR 43477 2022 HCP 4	Eliot	Drainage Maintenance	Route 101	Ditching on Route 101 in Eliot. Beginning the Kittery-Eliot town line and extending r 6.18 miles to the Maine-New Hampshire border.	

ID/Year	Municipality	Scope	Name	Description	Total Project Cost
025857.00 2023 HCP 4	Eliot, Kittery	Highway Paving Light Capital Paving	Route 103	Beginning at State Road and e 2.54 miles to Kittery town line.	xtending south
024121.00 2022 HCP 1, 2	Eliot, Kittery, South Berwick	Highway Paving Urban Highways Hot-In-Place Recycle	Route 236	Beginning at the I-95 overpass north 10.43 miles to Route 4. I of a mile on Route 236S.	
025857.00 2023 HCP 4	Eliot, Kittery, South Berwick	Highway Paving Light Capital Paving	Route 101	Beginning at Kittery town line a west 6.19 miles to the New Ha line.	
022500.00 2022 HCP 4	Eliot, South Berwick, York	Highway Safety and Spot Improvements Rural Highways Highway Improvement - PE Only	Route 91	Beginning at Scotland Bridge F and extending northwest 3.75 i	
025857.00 2023 HCP 4	Eliot, South Berwick, York	Highway Paving Light Capital Paving	Route 91	Beginning at Scotland Bridge F extending north 5.62 miles to F	
025857.00 2023 HCP 4	Eliot, York	Highway Paving Light Capital Paving	Beech Ridge Road	Beginning at Route 101 and ex 1.63 miles to McIntire Lane.	tending north
WR 43475 2022 HCP 4	Eliot, York	Drainage Maintenance	Beech Ridge Road	Ditching Beech Ridge Road be and Eliot. Beginning at the urba line and extending to Route 10	an compact \$20,000
026021.00 2023/24 HCP 1	Hollis	Highway Safety and Spot Improvements Rural Highways Safety Improvements	Route 202	Located at the intersection of F Route 202.	oute 35 and \$275,000
024963.00 2022 HCP 4	Hollis, Waterboro	Highway Paving Light Capital Paving	Plains Road	Beginning at Route 5 and externortheast 5.20 miles to Route 2	
023629.00 2023/24 HCP 4	Kennebunk	Highway-Bridges Bridge Rehabilitation	Mill Street	Nash Mill Bridge (#5756) over River. Located 0.14 of a mile n Hammond Road.	

ID/Year	Municipality	Scope	Name	Description	Total Project Cost
026360.00 2023/24 HCP 4	Kennebunk	Highway Safety and Spot Improvements Rural Highways Roadside Improvements	Route 35	Beginning 0.05 of a mile south of Walker Road and extending north 0.13 of a mile.	\$100,000
024985.00 2022	Kennebunk, North Berwick, Wells	Policy, Planning and Research Planning Planning Studies	Eastern Trail	Planning Partnership Initiative Program. Evaluation of two new sections of the Eas Trail; 1) between Route 9 in North Berwic Perry Oliver Road in Wells, and 2) from Alfred Road to Route 35 in Kennebunk.	
023188.00 2023/24 HCP 4	Kennebunk, Wells	Highway-Minor Spans Bridge Substructure Rehabilitation	Route 9A	Branch Brook Bridge (#3091) over Branch Brook. Located on the Wells-Kennebunk town line.	n \$436,000
025857.00 2023 HCP 4	Kennebunk, Wells	Highway Paving Light Capital Paving	Route 9A	Beginning 0.75 of a mile north of Route 10 and extending north 3.88 miles. Includes paved shoulders.	09
025205.00 2023/24	Kennebunkport	Ports-Harbors Marine Buildings/Facilities Reconstruction	Cape Porpoise Pier - Phase 3	Bait shed demolition and reconstruction located at the end of Pier Road.	\$500,000
025207.00 2022	Kennebunkport	Ports-Harbors Piers, Floats and Fenders Rehabilitation	Cape Porpoise Pier - Phase 2	Wharf improvements located at the end o Pier Road.	f \$500,000
002173.22 2022	Kittery	Policy, Planning and Research Planning MPO Program Management	KACTS Planning	Kittery Area Comprehensive Transportation System (KACTS) Unified Planning Work Program: Federally mandated program associated with Maine's U.S. Census-defirmetropolitan planning area in the Greater Kittery region. Years 2022-2023.	
002173.24 2024	Kittery	Policy, Planning and Research Planning MPO Program Management	KACTS Planning	Kittery Area Comprehensive Transportation System (KACTS) Unified Planning Work Program: Federally mandated program associated with Maine's U.S. Census-defirmetropolitan planning area in the Greater Kittery region. Years 2024-2025.	ned \$338,000
014854.22 2022	Kittery	Policy, Planning and Research Planning Statewide Program Development	SMPDC RPO Support	Southern Maine Planning and Developme Commission (SMPDC) Regional Planning Organization support.	
014854.23 2023	Kittery	Policy, Planning and Research Planning Statewide Program Development	SMPDC RPO Support	Southern Maine Planning and Developme Commission (SMPDC) Regional Planning Organization support.	

ID/Year	Municipality	Scope	Name	Description To	otal Project Cost
014854.24 2024	Kittery	Policy, Planning and Research Planning Statewide Program Development	SMPDC RPO Support	Southern Maine Planning and Developmer Commission (SMPDC) Regional Planning Organization support.	nt \$12,500
016710.01 2022 HCP 1	Kittery	Highway Safety and Spot Improvements Urban Highways Intersection Improvements W/O Signal	Route 1A	Located at the intersection of Route 1 and Bridge Street.	\$25,000
018653.00 2023/24 HCP 1	Kittery	Highway Safety and Spot Improvements Urban Highways Safety Improvements	Route 103	Beginning 0.09 of a mile northwest of Main Street and extending east 0.31 of a mile; Wentworth Street extending north 0.19 of a mile to Whipple Road. Includes signal at Walker and Wentworth Streets. KACTS Sponsored.	
020644.22 2022	Kittery	System Operations by Others Transit - General Operating Assistance	Urban Transit Operations	FTA Section 5307 for Operating Assistance Kittery Area Comprehensive Transportation System (KACTS) urban area (Portsmouth)	1 \$372,000
022709.22 2022	Kittery	System Operations by Others Transit - General Operating Assistance	Urban Transit Operations	FTA Section 5307 for Operating Assistance Kittery Area Comprehensive Transportation System (KACTS) urban area (Dover-Rochester).	
023150.00 2023/24 HCP 2	Kittery	Highway-Bridges Bridge Improvements	Route 1	Badger Island Bridge (#2031) over Piscataqua River. Located 0.07 of a mile south of Water Street.	\$815,000
023348.22 2022	Kittery	System Operations by Others Transit - General Administrative Assistance	Urban Transit Planning	Kittery Area Comprehensive Transportation System (KACTS), Federal Transit Administration §5303 for metropolitan planning Fiscal Year 2022.	n \$40,000
024151.00 2022 HCP 1, 2	Kittery	Highway Paving Rural Highways Mill And Fill	Route 1/Route 1A/Route 236	Beginning 0.19 of a mile north of Bridge Street and extending north 1.08 miles. Beginning 0.05 of a mile north of Rogers Road and extending north 2.07 miles to Lewis Road. Including 1AS and Route 1S. Includes 0.20 of a mile on Routes 236 & 236S,	
024689.00 2023	Kittery	Policy, Planning and Research Transit - General Planning Studies	Urban Transit Planning	Kittery Area Comprehensive Transportation System (KACTS), Federal Transit Administration §5303 for metropolitan planning, Fiscal Year 2023. Funds are transferred to FHWA.	n \$41,000
024713.00 2023	Kittery	System Operations by Others Transit - General Operating Assistance	Urban Transit Operations	Transit Operating Assistance KACTS-MPC Region, Federal Transit Administration §53 for urbanized area transit.	

D/Year	Municipality	Scope	Name	Description To	otal Project Cost
024715.00 2023	Kittery	System Operations by Others Transit - General Operating Assistance	Urban Transit Operations	Transit Operating Assistance KACTS-MPC Region, Federal Transit Administration §53 for urbanized area transit.	
025189.00 2022	Kittery	Highway Safety and Spot Improvements Rural Highways Rest Area Construction/Improvements	Visitor Information Center	Garage roof replacement at the Kittery visi information center.	tor \$20,000
025249.00 2022	Kittery	System Operations by Others Transit - General Operating Assistance	Urban Transit Operations	Transit Operating Assistance for Cooperation Alliance for Seacoast Transportation (COAST).	ve \$33,000
025433.00 2023/24 HCP 1	Kittery	Highway Safety and Spot Improvements Rural Highways Install Or Replace Traffic Signals	Route 1 Bypass	Located at the Intersection or Route 1 Bypass and Gorges Road.	\$470,000
025435.00 2023/24 HCP 2	Kittery	Highway Safety and Spot Improvements Rural Highways Install Or Replace Traffic Signals	Route 1	Located at the intersections of Routes 1 ar 101 and Route 1 and Haley Drive, as well the entrances to the Kittery Outlet Centers both north and south of Dexter Lane.	
025577.00 2024	Kittery	System Operations by Others Transit - General Operating Assistance	Urban Transit Operating	FTA Section 5307 for Operating Assistance Kittery Area Comprehensive Transportation System (KACTS) urban area (Portsmouth)	n \$380,000
025649.00 2024	Kittery	System Operations by Others Transit - General Administrative Assistance	Urban Transit Planning	Kittery Area Comprehensive Transportation System (KACTS), Federal Transit Administration §5303 for metropolitan planning Fiscal Year 2024.	n \$41,000
025917.00 2022 HCP 1	Kittery	Highway System Operations Interstate Intelligent Transportation Systems	Various Locations	A study to identify traffic patterns and available detours between Kittery and Portsmouth NH, for extended closure due bridge improvements.	to \$100,000
026172.00 2023/24 HCP 1	Kittery	Highway-Bridges Bridge Superstructure Rehabilitation	Route 1 Bypass	Sarah Mildred Long Bridge (#3641) over Piscataqua River and Roads. Located on t Kittery and New Hampshire State line.	he \$1,000,000
026043.00 2022	Kittery, York	Highway Paving Interstate 3/4" Overlay	Interstate 95 Northbound and Southbound	Weigh Stations on Interstate 95 northboun and southbound.	d

ID/Year	Municipality	Scope	Name	Description T	otal Project Cost
022244.00 2023/24	Lebanon	Highway-Bridges Bridge Replacement	New Bridge Road	New Bridge (#3717) over Salmons Falls. Located 0.08 of a mile north of Hillside Dri	ve. \$1,520,000
025955.04 2023/24 HCP 1	Lebanon	Highway Safety and Spot Improvements Rural Highways Intersection Improvements W/ Signal	Route 202	Located at the intersection of Route 202 a Depot Road.	nd \$24,000
026288.00 2023/24 HCP 1	Lebanon	Highway Safety and Spot Improvements Rural Highways Safety Improvements	Route 202	Located at the intersection of Route 202, Center Street and Long Swamp Road.	\$2,500,000
WR 43430 2022	Lebanon	Bridge and Structural Maintenance	Little River Road	Replacing wearing surface, repairing center pier, abutments, and pave approaches. Gristmill Bridge (#5258) which carries Little River Road over Little River in Lebanon. Located 0.32 of a mile north of Chick Road	\$60,000
WR 43470 2022 HCP 2	Limington	Drainage Maintenance	Route 25	Ditching on Route 25 in Limington. Beginn at the intersection of Route 11 and extend north 4.60 miles north to the intersection of Cape Road.	ing
020248.00 2022 HCP 1	Lyman	Highway Safety and Spot Improvements Rural Highways Highway Improvement - PE Only	Route 111	Beginning at Route 35 and extending wes 0.86 of a mile.	\$210,000
022895.00 2023/24 HCP 4	Lyman	Highway Safety and Spot Improvements Rural Highways Flashing Beacon	Route 35	Located at the intersection of Route 35 an South Street.	d \$185,000
025857.00 2023 HCP 4	Lyman	Highway Paving Light Capital Paving	Kennebunk Pond Road	Beginning at Route 111 and extending not 2.11 miles to the South Waterboro Road.	th
026282.00 2023/24 HCP 1	Lyman	Highway Safety and Spot Improvements Rural Highways Safety Improvements	Route 111	Located at the intersection of Route 111 a Day Road.	nd \$1,100,000
WR 43366 2022 HCP 4	Lyman	Drainage Maintenance	Kennebunk Pond Road	Ditching on Kennebunk Pond Road. Beginning at Route 111 and extending not 2.11 miles to South Waterboro.	th \$55,000

ID/Year	Municipality	Scope	Name	Description	Total Project Cost
024963.00 2022 HCP 4	Lyman, Waterboro	Highway Paving Light Capital Paving	South Waterboro Road	Beginning at May Street and extendi southeast 7.67 miles.	ng
023687.00 2022 HCP 4	Newfield	Highway Safety and Spot Improvements Rural Highways Highway Improvement - PE Only	Route 11	Beginning at Bridge Street and exter east 0.14 of a mile.	nding \$80,000
024963.00 2022 HCP 4	Newfield	Highway Paving Light Capital Paving	Route 110	Beginning at the New Hampshire sta and extending east 3.57 miles to Ro	
WR 43367 2022 HCP 4	Newfield	Drainage Maintenance	Route 11	Ditching on Route 11 in Newfield. Be at the intersection of Route 110 exte 3.95 miles to the Newfield-Limerick t	nding \$21,000
WR 43571 2022 HCP 4	Newfield	Drainage Maintenance	Route 110	Ditching on Route 110 in Newfield. E at the New Hampshire-Maine State to and extending west 3.60 miles to Ro	order \$30,000
024963.00 2022 HCP 4	Newfield, Shapleigh	Highway Paving Light Capital Paving	Newfield Road	Beginning at Route 11 and extending 5.25 miles to West Road.	g south
025901.00 2022	North Berwick	Rail Rail/Highway Crossings Rail Crossing Improvements	Route 4	Railroad crossing (#053153A) locate intersection of Route 4 and Buffum F	
025119.00 2022 HCP 2	North Berwick, Sanford	Highway Paving Rural Highways Hot-In-Place Recycle	Route 4	Beginning 0.12 of a mile north of Let Road and extending north 7.02 miles	
023084.00 2023/24	Ogunquit	Ports-Harbors Piers, Floats and Fenders Rehabilitation	Pedestrian Draw Bridge	Replacement of the Pedestrian Draw at Perkins Cove. Located 0.14 of a n of the Whistling Oyster Lane.	
025857.00 2023 HCP 4	Ogunquit	Highway Paving Light Capital Paving	Shore Road	Beginning at the York town line and extending north 1.36 miles to Route	1.

ID/Year	Municipality	Scope	Name	Description	Total Project Cost
025903.00 2022	Old Orchard Beach	Rail Rail/Highway Crossings Signal Improvements (Rail/Highway Xing)	Walnut Street	Railroad crossing (#053204H) located 0.0 a mile north of Route 9.	03 of \$352,000
025961.00 2023/24 HCP 4	Old Orchard Beach	Highway Paving Urban Highways Mill And Fill	Union Avenue	Beginning at Saco Avenue and extending east 0.60 of a mile to West Grand Avenu PACTS Sponsored.	
025965.00 2023/24 HCP 2	Old Orchard Beach	Highway Paving Urban Highways Mill And Fill	Route 5	Beginning at Washington Avenue and extending east 0.30 of a mile to Old Orch Street. PACTS Sponsored.	ard
025853.00 2023 HCP 4	Parsonsfield	Highway Paving Light Capital Paving	Merrill Hill Road	Beginning at South Road and extending north 5.07 miles to Route 160.	
021938.04 2022 HCP 2	Saco	Highway Safety and Spot Improvements Urban Highways Intersection Improvements W/ Signal	Route 1	Business Partnership Initiative Program. Located at the intersection of Route 1 an Flag Pond Road.	d \$480,000
023274.00 2023/24	Saco	Bus Parking Lots Rehabilitation	Park and Ride Lot	Located 0.60 of a mile north of North Stre	eet. \$430,000
024163.00 2023/24 HCP 2	Saco	Highway Paving Urban Highways Mill And Fill	Route 1	Beginning 0.02 of a mile south of Casca Road and extending north 1.06 miles.	de
025857.00 2023 HCP 4	Saco	Highway Paving Light Capital Paving	Louden Road	Beginning at Route 5 and extending north 0.57 of a mile.	h
018706.02 2022	Sanford	Policy, Planning and Research Airport - General Planning Studies	Sanford Seacoast Regional Airport	Safety and infrastructure improvements t may include a Master Plan Update at the Sanford Seacoast Regional Airport (SFM	\$172,000
018706.05 2023/24	Sanford	Aviation Apron Reconstruction	Sanford Seacoast Regional Airport	Safety and infrastructure improvements t may include design, permitting and construction of the apron.	hat \$2,290,000

ID/Year	Municipality	Scope	Name	Description	Total Project Cost
018706.06 2022	Sanford	Policy, Planning and Research Airport - General Field Investigations, Studies, And Research	Sanford Seacoast Regional Airport	Targeted Master Plan Update.	\$172,000
019001.00 2023/24 HCP 2	Sanford	Highway Safety and Spot Improvements Rural Highways Intersection Improvements W/ Signal	Route 4	Located at the intersection of Route 4 an School Street.	d \$1,840,000
022642.00 2023/24 HCP 1	Sanford	Highway Construction/Rehabilitation Rural Highways Reconstruction	Route 202	Beginning at River Street and extending north 0.72 of a mile.	\$6,200,000
022678.00 2022 HCP 1, 3	Sanford	Highway Safety and Spot Improvements Urban Highways Intersection Improvements W/ Signal - PE Only	Various Locations	Intersections of Route 109/ Emery Street Washington Street, Lebanon/Winter Street Route 11A /224, Route 4 and Cottage Street 109 at Walmart, Jagger Mill at Shawestview at Mardens, Route 4A and Rou 224, Route 224 and River Street.	et, reet, w's, \$180,000
023747.00 2023/24 HCP 1	Sanford	Highway Safety and Spot Improvements Rural Highways Large Culvert Rehabilitation	Route 202	Large culvert (#46484) located 0.19 of a northeast of Jellerson Road.	mile \$180,000
024395.01 2022 HCP 1, 2, 4,	Sanford	Highway Safety and Spot Improvements Urban Highways Highway Improvement - PE Only	Main Street/School Street/Washington Street	Main Street beginning at Emery Street extending north 0.53 of a mile. School St beginning at Elm Street extending north 0 of a mile. Washington Street beginning a Main Street extending north 0.21 of a mile.	0.21 \$400,000
024641.06 2022 HCP 4	Sanford	Highway Construction/Rehabilitation Urban Highways Highway Rehabilitation	River Street	Municipal Partnership Initiative Program. Beginning at High Street and extending r 0.80 of a mile to Votech Drive.	orth \$1,660,000
024651.12 2022	Sanford	System Operations by Others Transit - General Operating Assistance	Rural Transit Admin/ Operations	Transit Administrative and Operating Assistance for Federal Transit Administra §5311 for statewide non-urbanized transi York County Community Action Corporat ME-2020-027.	t. \$1,650,000
025225.00 2023	Sanford	System Operations by Others Transit - General Operating Assistance	Rural Transit Admin/ Operations	Transit Administrative and Operating Assistance for Federal Transit Administra §5311 for non-urbanized transit. York Co Community Action Corporation (YCCAC)	unty \$1,880,000
025317.00 2023/24 HCP 2	Sanford	Highway-Bridges Bridge Replacement	Route 4	Powers Bridge (#3827) over Mousam Riv Located 0.12 of a mile southwest of Gave Road.	

ID/Year	Municipality	Scope	Name	Description Tot	al Project Cost
025335.00 2023/24 HCP 4, 5	Sanford	Bicycle/Pedestrian On-Road Sidewalk/Trail New Construction	Riverside Avenue/ William Oscar Emery Drive	Beginning at Washington Street and extending northwest 0.89 of a mile. Including the intersection of William Oscar Emery Driv and River Street.	
026306.00 2023/24	Sanford	Bus Parking Lots New Construction	Park and Ride Lot	Located on Emerson Street.	\$210,000
026310.00 2022	Sanford	Bicycle/Pedestrian On-Road Sidewalk/Trail Safety Improvements	Various locations	Purchase and installation of new and replacement regulatory and warning signage at various locations.	\$75,000
WR 43819 2022 HCP 2	Sanford	Bridge and Structural Maintenance	Route 4	Replacing bearing plates on Powers Bridge (#3827) located in Sanford which carries Route 4 over the Mousam River.	\$30,000
024963.00 2022 HCP 2	Shapleigh	Highway Paving Light Capital Paving	Route 109	Beginning 0.05 of a mile north of the Sanford town line and extending north 1.90 miles.	i
021829.00 2022 HCP 2	South Berwick	Highway Safety and Spot Improvements Urban Highways Intersection Improvements W/ Signal	Route 91	Located at the intersection of Routes 236 ar 91.	d \$2,750,000
023136.00 2022 HCP 4	South Berwick	Highway-Bridges Bridge Improvements - PE Only	Route 101	Toll Bridge (#3017) over Salmon Falls River Located 0.27 of a mile northwest of Waterside Lane.	\$100,000
023645.00 2022 HCP 4	South Berwick	Highway-Bridges Bridge Improvements - PE Only	Main Street	Salmon Falls Bridge (#5700) over Salmon Falls River. Located on the South Berwick, Maine- Rollinsford, New Hampshire state line.	\$200,000
024281.00 2022 HCP 1	Waterboro	Highway Safety and Spot Improvements Rural Highways Large Culvert Improvements	Route 202	Large culvert (#46515) located 0.17 of a mile west of Old Alfred Road.	e \$560,000
024963.00 2022 HCP 4	Waterboro	Highway Paving Light Capital Paving	West Road	Beginning 0.06 of a mile northeast of the Shapleigh town line and extending south 6.3 miles.	:1

ID/Year	Municipality	Scope	Name	Description To	otal Project Cost
023535.00 2023/24 HCP 2	Wells	Highway-Minor Spans Bridge Replacement	Post Road	Buffam Bridge (#2107) over Webhannet River. Located 0.02 of a mile south of Falls Park.	\$1,770,000
023791.00 2022 HCP 1	Wells	Highway Safety and Spot Improvements Rural Highways Safety Improvements - PE Only	Route 109	Located at the intersection of Route 109 ar Garden Street.	d \$110,000
023913.10 2023/24 HCP 5	Wells	Highway Safety and Spot Improvements Rural Highways Drainage Improvements	Rachel Carson Sanctuary	Improvements to Furbish Road within the Rachel Carson National Wildlife Refuge. Federal Lands Access Program.	\$64,000
024321.00 2022	Wells	Rail Sidings New Construction	Wells Siding and Platform	Expanded platform project at the site of the existing Wells Amtrak stop, and construct a second, parallel track continuing south for approximately 6.00 miles.	
025857.00 2023 HCP 4	Wells	Highway Paving Light Capital Paving	Route 9A	Beginning at Route 9 and extending north 0.88 of a mile to Route 109.	
025905.00 2022	Wells	Rail Rail/Highway Crossings Signal Improvements (Rail/Highway Xing)	Burnt Mill Road	Railroad crossing (#053168P) located 0.36 a mile northwest of Route 9.	of \$348,000
021651.00 2023/24 HCP 3, 4	York	Highway Construction/Rehabilitation Urban Highways Intersection Reconstruction	Route 1A/Long Sands Road	Beginning 0.04 of a mile south of Lindsay Road extending north 0.15 of a mile then northeast 0.17 of a mile on Long Sands Road. Also includes 0.29 of a mile of Rout 1A from intersection to Moulton Lane; construction in WIN 21651.01. KACTS Sponsored.	e \$3,240,000
021651.01 2023/24 HCP 3	York	Highway Construction/Rehabilitation Urban Highways Highway Rehabilitation	Route 1A	Beginning at Hospital Drive and extending south 0.29 of a mile to Moulton Lane. KACTS Sponsored.	\$795,000
021904.00 2022 HCP 3	York	Highway Safety and Spot Improvements Rural Highways Intersection Improvements W/ Signal - PE Only	Route 1A	Located at the intersection of Route 1A and Long Sands Road.	\$38,000
024843.15 2022	York	System Operations by Others Transit - General System Operations	Urban Transit Operations	Transit Capital and Operating Assistance from Federal Transit Administration §5307 Urban Program. American Rescue Plan – Dover/Rochester and Portsmouth apportionment.	\$377,000

ID/Year	Municipality	Scope	Name	Description	Total Project Cost
025857.00 2023 HCP 4	York	Highway Paving Light Capital Paving	Route 103	Beginning at the Kittery town li extending north 2.01 miles to F Road.	

Statewide Capital Projects

Statewide Ca	apital Municipality	Scope	Name	Description	Total Project Cost
018896.16 2023	1 - Southern Region	Highway Preservation Paving	Various Locations	Light Pavement Treatment.	\$6,190,000
018896.17 2024	1 - Southern Region	Highway Preservation Paving	Various Locations	Light Pavement Treatment.	\$7,300,000
018995.15 2022	1 - Southern Region	Highway Preservation Paving	Various Locations	Crack Seal.	\$100,000
018995.16 2023	1 - Southern Region	Highway Preservation Paving	Various Locations	Crack Seal.	\$100,000
018995.17 2024	1 - Southern Region	Highway Preservation Paving	Various Locations	Crack Seal.	\$100,000
022196.16 2024	1 - Southern Region	Highway Preservation Paving	Various Locations	Cyclical Pavement Resurfacing.	\$4,330,000
024813.00 2022	1 - Southern Region	Highway Safety and Spot Improvements	Various Locations	ADA Improvements for LCP and CPR in Region 1.	1 \$415,000
025527.00 2022 HCP 2	1 - Southern Region	Highway Safety and Spot Improvements	Various Locations	Truck Weigh Areas.	\$100,000
026592.00 2023	1 - Southern Region	Highway Safety and Spot Improvements	Various Locations	ADA Improvements for LCP and CPR in Region 1.	\$10,000
024097.00 2022	1 - Southern Region, 2 - Mid- Coast Region	Rail Line/Track	Pan Am Rail	Upgrades to the Pan Am Mainline from Yarmouth to Waterville. This project is a partially funded for construction. CRISI recipient.	only Grant \$35,500,000

ID/Year	Municipality	Scope	Name	Description To	otal Project Cost
025321.00 2023 HCP 1, 2, 3, 4	1 - Southern Region, 2 - Mid- Coast Region, 3 - Western Region, 4 - Eastern Region, 5 - Northern Region	Highway Safety and Spot Improvements	Various Locations	Maine Advanced Signal Control and Connected Vehicle System for safe, efficie and equitable rural transportation (MAST) Project. This project is a successful ATCM grant recipient.	\$6,970,000
024261.00 2022 HCP 1, 2, 3, 4	1 - Southern Region, 3 - Western Region, 4 - Eastern Region, 5 - Northern Region	Highway Safety and Spot Improvements	Various Locations	Procurement of sign equipment and accessories.	\$112,000
018896.26 2023	2 - Mid-Coast Region	Highway Preservation Paving	Various Locations	Light Pavement Treatment.	\$4,570,000
018896.27 2024	2 - Mid-Coast Region	Highway Preservation Paving	Various Locations	Light Pavement Treatment.	\$4,710,000
018995.25 2022	2 - Mid-Coast Region	Highway Preservation Paving	Various Locations	Crack Seal.	\$123,000
018995.26 2023	2 - Mid-Coast Region	Highway Preservation Paving	Various Locations	Crack Seal.	\$100,000
018995.27 2024	2 - Mid-Coast Region	Highway Preservation Paving	Various Locations	Crack Seal.	\$100,000
022196.26 2024	2 - Mid-Coast Region	Highway Preservation Paving	Various Locations	Cyclical Pavement Resurfacing.	\$2,830,000
023727.00 2022	2 - Mid-Coast Region	Highway Safety and Spot Improvements	Various Locations	Replace guardrail.	\$165,000
023729.00 2022	2 - Mid-Coast Region	Highway Safety and Spot Improvements	Various Locations	Guardrail upgrades.	\$117,000

ID/Year	Municipality	Scope	Name	Description	Total Project Cost
024809.00 2022	2 - Mid-Coast Region	Highway Safety and Spot Improvements	Various Locations	ADA Improvements for CPR and LCP in Region 3.	\$56,000
024811.00 2022	2 - Mid-Coast Region	Highway Safety and Spot Improvements	Various Locations	ADA Improvements for CPR and LCP in Region 2.	\$716,000
026594.00 2023	2 - Mid-Coast Region	Highway Safety and Spot Improvements	Various Locations	ADA Improvements for CPR and LCP in Region 2.	\$115,000
026456.00 2023 HCP 1	2 - Mid-Coast Region, 4 - Eastern Region	Highway Preservation Paving	Various Locations	Statewide interstate ramp paving.	\$2,000,000
018896.36 2023	3 - Western Region	Highway Preservation Paving	Various Locations	Light Pavement Treatment.	\$3,310,000
018896.37 2024	3 - Western Region	Highway Preservation Paving	Various Locations	Light Pavement Treatment.	\$5,010,000
018995.35 2022	3 - Western Region	Highway Preservation Paving	Various Locations	Crack Seal.	\$100,000
018995.36 2023	3 - Western Region	Highway Preservation Paving	Various Locations	Crack Seal.	\$100,000
018995.37 2024	3 - Western Region	Highway Preservation Paving	Various Locations	Crack Seal.	\$100,000
022196.36 2024	3 - Western Region	Highway Preservation Paving	Various Locations	Cyclical Pavement Resurfacing.	\$3,120,000

ID/Year	Municipality	Scope	Name	Description	Total Project Cost
026596.00 2023	3 - Western Region	Highway Safety and Spot Improvements	Various Locations	ADA Improvements for CPR and LCP in Region 3.	\$10,000
018896.46 2023	4 - Eastern Region	Highway Preservation Paving	Various Locations	Light Pavement Treatment.	\$5,580,000
018896.47 2024	4 - Eastern Region	Highway Preservation Paving	Various Locations	Light Pavement Treatment.	\$6,000,000
018995.45 2022	4 - Eastern Region	Highway Preservation Paving	Various Locations	Crack Seal.	\$100,000
018995.46 2023	4 - Eastern Region	Highway Preservation Paving	Various Locations	Crack Seal.	\$100,000
018995.47 2024	4 - Eastern Region	Highway Preservation Paving	Various Locations	Crack Seal.	\$100,000
022196.46 2024	4 - Eastern Region	Highway Preservation Paving	Various Locations	Cyclical Pavement Resurfacing.	\$4,210,000
024807.00 2022	4 - Eastern Region	Highway Safety and Spot Improvements	Various Locations	ADA Improvements for LCP in Region 4	\$606,000
026598.00 2023	4 - Eastern Region	Highway Safety and Spot Improvements	Various Locations	ADA Improvements for LCP in Region 4	\$35,000
025631.00 2024	4 - Eastern Region, 5 - Northern Region	Bridge Construction	Various Locations	Interstate, NHS, and Freight Network brideck replacements. FHWA INFRA Gran recipient.	

ID/Year	Municipality	Scope	Name	Description	Total Project Cost
018896.56 2023	5 - Northern Region	Highway Preservation Paving	Various Locations	Light Pavement Treatment.	\$4,280,000
018896.57 2024	5 - Northern Region	Highway Preservation Paving	Various Locations	Light Pavement Treatment.	\$3,780,000
018995.55 2022	5 - Northern Region	Highway Preservation Paving	Various Locations	Crack Seal.	\$96,000
018995.56 2023	5 - Northern Region	Highway Preservation Paving	Various Locations	Crack Seal.	\$100,000
018995.57 2024	5 - Northern Region	Highway Preservation Paving	Various Locations	Crack Seal.	\$100,000
022196.56 2024	5 - Northern Region	Highway Preservation Paving	Various Locations	Cyclical Pavement Resurfacing.	\$2,700,000
016336.22 2022	Statewide	Highway Safety and Spot Improvements	RSMS Sign Software	Enhance the MLRC Road System Management Software to include technic assistance and software adjustments.	cal \$25,000
016336.23 2023	Statewide	Highway Safety and Spot Improvements	RSMS Sign Software	Enhance the MLRC Road System Management Software to include technic assistance and software adjustments.	cal \$25,000
016336.24 2024	Statewide	Highway Safety and Spot Improvements	RSMS Sign Software	Enhance the MLRC Road System Management Software to include technic assistance and software adjustments.	cal \$25,000
018516.22 2022	Statewide	Bicycle/Pedestrian Off-Road Trail/Path	Down East Sunrise Trail	Management fee to Maine Department o Agriculture, Conservation, and Forestry f oversight of the Down East Sunrise Trail	for \$50,000

ID/Year	Municipality	Scope	Name	Description To	otal Project Cost
018516.23 2023	Statewide	Bicycle/Pedestrian Off-Road Trail/Path	Down East Sunrise Trail	Management fee to Maine Department of Agriculture, Conservation, and Forestry for oversight of the Down East Sunrise Trail.	\$50,000
018516.24 2024	Statewide	Bicycle/Pedestrian Off-Road Trail/Path	Down East Sunrise Trail	Management fee to Maine Department of Agriculture, Conservation, and Forestry for oversight of the Down East Sunrise Trail.	\$50,000
018517.22 2022	Statewide	Bus Parking Lots	Various Locations	Capital improvements to Park and Ride Lo	ts. \$100,000
018517.23 2023	Statewide	Bus Parking Lots	Various Locations	Capital improvements to Park and Ride Lo	ts. \$100,000
018517.24 2024	Statewide	Bus Parking Lots	Various Locations	Capital improvements to Park and Ride Lo	ts. \$100,000
018521.22 2022	Statewide	Rail Line/Track	Industrial Rail Access Program	A MaineDOT public/private matching program to support economic opportunity be improving freight rail-related infrastructure Maine businesses and shippers.	
018521.23 2023	Statewide	Rail Line/Track	Industrial Rail Access Program	A MaineDOT public/private matching program to support economic opportunity be improving freight rail-related infrastructure Maine businesses and shippers.	
018521.24 2024	Statewide	Rail Line/Track	Industrial Rail Access Program	A MaineDOT public/private matching program to support economic opportunity be improving freight rail-related infrastructure Maine businesses and shippers.	
018524.22 2022	Statewide	Bicycle/Pedestrian Off-Road Trail/Path	Recreational Trails Program	A Federal Highway Administration funding set-aside that MaineDOT transfers to the Maine Department of Agriculture, Conservation and Forestry for improvement o multi-use trails.	\$1,400,000 nts
018524.23 2023	Statewide	Bicycle/Pedestrian Off-Road Trail/Path	Recreational Trails Program	A Federal Highway Administration funding set-aside that MaineDOT transfers to the Maine Department of Agriculture, Conservation and Forestry for improvement o multi-use trails.	\$1,400,000 nts

ID/Year	Municipality	Scope	Name	Description Total	l Project Cost
018524.24 2024	Statewide	Bicycle/Pedestrian Off-Road Trail/Path	Recreational Trails Program	A Federal Highway Administration funding set-aside that MaineDOT transfers to the Maine Department of Agriculture, Conservation and Forestry for improvements to multi-use trails.	\$1,400,000
018599.22 2022	Statewide	Rail Line/Track	State-Owned Rail Lines	Operational improvements to state-owned rai lines.	l \$1,410,000
018599.23 2023	Statewide	Rail Line/Track	State-Owned Rail Lines	Operational improvements to state-owned rai lines.	l \$1,410,000
018599.24 2024	Statewide	Rail Line/Track	State-Owned Rail Lines	Operational improvements to state-owned rai lines.	I \$1,410,000
018717.05 2023	Statewide	Aviation Runway/Taxiway	Various Locations	Safety and infrastructure improvements that may include statewide crack sealing at multiple Airports across the State.	\$618,000
018717.07 2022	Statewide	Aviation Navigation Aids/Lights	Various Locations	Safety and infrastructure improvements that include siting and design for AWOS III at various airports.	\$691,000
018717.08 2023	Statewide	Aviation Navigation Aids/Lights	Various Locations	Safety and infrastructure improvements to include installation of AWOS III at various airports.	\$1,000,000
018898.00 2022	Statewide	Highway Safety and Spot Improvements	Selected Moose Corridors	Provide reflectorized delineators to mitigate moose crashes and install in-pavement solar lights at selected locations.	\$30,000
019518.22 2022	Statewide	Bus Parking Lots	Various Locations	Statewide maintenance of Park and Ride lots.	\$70,000
019518.23 2023	Statewide	Bus Parking Lots	Various Locations	Statewide maintenance of Park and Ride lots.	\$70,000

ID/Year	Municipality	Scope	Name	Description 1	otal Project Cost
019518.24 2024	Statewide	Bus Parking Lots	Various Locations	Statewide maintenance of Park and Ride lots.	\$70,000
020222.22 2022	Statewide	Non-Project Capital	Local Roads Assistance Program	This program disburses a portion of the S Highway Fund directly to municipalities primarily for capital improvement of local roads.	tate \$21,600,000
020222.23 2023	Statewide	Non-Project Capital	Local Roads Assistance Program	This program disburses a portion of the S Highway Fund directly to municipalities primarily for capital improvement of local roads.	\$21,300,000
020222.24 2024	Statewide	Non-Project Capital	Local Roads Assistance Program	This program disburses a portion of the S Highway Fund directly to municipalities primarily for capital improvement of local roads.	\$21,900,000
020237.23 2023	Statewide	Highway Safety and Spot Improvements	Various Locations	Improvements at MaineDOT Visitor Information Centers.	\$215,000
020237.24 2024	Statewide	Highway Safety and Spot Improvements	Various Locations	Improvements at MaineDOT Visitor Information Centers.	\$225,000
020773.22 2024	Statewide	Non-Project Capital	Rural Transit Capital	FTA Section 5311 for Capital Assistance transit agencies statewide RURAL.	\$100,000
020777.22 2022	Statewide	Non-Project Capital	Rural Transit Capital	FTA Section 5310 for Operating / Capital Assistance - transit agencies statewide RURAL.	\$938,000
020791.22 2022	Statewide	Non-Project Capital	Urban Transit Capital	FTA Section 5310 for Operating / Capital Assistance - transit agencies URBAN.	\$750,000
020809.22 2022	Statewide	Non-Project Capital	Public Safety Equipment	Capital equipment acquisition for the Mair State Police Commercial Vehicle Enforcement unit.	ne \$250,000

ID/Year	Municipality	Scope	Name	Description To	tal Project Cost
020809.23 2023	Statewide	Non-Project Capital	Public Safety Equipment	Capital equipment acquisition for the Maine State Police Commercial Vehicle Enforcement unit.	\$250,000
020809.24 2024	Statewide	Non-Project Capital	Public Safety Equipment	Capital equipment acquisition for the Maine State Police Commercial Vehicle Enforcement unit.	\$250,000
020821.22 2022	Statewide	Highway Safety and Spot Improvements	Landscaping	Landscaping support associated with high- profile projects.	\$50,000
020821.23 2023	Statewide	Highway Safety and Spot Improvements	Landscaping	Landscaping support associated with high- profile projects.	\$50,000
020821.24 2024	Statewide	Highway Safety and Spot Improvements	Landscaping	Landscaping support associated with high- profile projects.	\$50,000
020826.22 2022	Statewide	Freight Freight Monitoring Facility	Data Management	Annual cost-share for Innovative Technolog Design (ITD) hosting and system maintenance.	y \$135,000
020826.23 2023	Statewide	Freight Freight Monitoring Facility	Data Management	Annual cost-share for Innovative Technolog Design (ITD) hosting and system maintenance.	y \$140,000
020826.24 2024	Statewide	Freight Freight Monitoring Facility	Data Management	Annual cost-share for Innovative Technolog Design (ITD) hosting and system maintenance.	y \$140,000
020828.22 2022	Statewide	Rail Line/Track	Various Locations	Rail Line Improvements.	\$1,500,000
020828.23 2023	Statewide	Rail Line/Track	Various Locations	Rail Line Improvements.	\$1,500,000

ID/Year	Municipality	Scope	Name	Description	Total Project Cost
020828.24 2024	Statewide	Rail Line/Track	Various Locations	Rail Line Improvements.	\$1,500,000
021844.00 2022	Statewide	Non-Project Capital	Work Zone Sign Packages	Work Zone sign packages for Local Ro	ads. \$120,000
022048.00 2022	Statewide	Highway Safety and Spot Improvements	Various Locations	Pedestrian Safety efforts: Projects such overhead lighting, signage, signals, croimprovements, etc.	
022777.22 2022	Statewide	Ferry	Maine State Ferry Service	Maine State Ferry Service infrastructur improvements.	e \$630,000
022777.23 2023	Statewide	Ferry	Maine State Ferry Service	Maine State Ferry Service infrastructur improvements.	e \$630,000
022777.24 2024	Statewide	Ferry	Maine State Ferry Service	Maine State Ferry Service infrastructur improvements.	e \$630,000
022779.21 2022	Statewide	Non-Project Capital	Rural Transit Capital	FTA Section 5339 Capital Assistance Statewide - Statewide National Distribu	tion. \$3,830,000
022779.22 2022	Statewide	Non-Project Capital	Rural Transit Capital	FTA Section 5339 Capital Assistance Statewide - Statewide National Distribu	tion. \$4,380,000
022783.22 2022	Statewide	Non-Project Capital	Transit	State bond funds to match FTA funding Transit Buses - capital projects only.	g for \$850,000
022814.23 2023	Statewide	Rail Rail/Highway Crossings	Rail/Highway Crossing	Rail/Highway Crossing Improvement Program (23 USC 130). These funds p for the elimination of hazards and the installation of protective devices at pub rail/highway crossings.	\$294 000

ID/Year	Municipality	Scope	Name	Description T	otal Project Cost
022814.24 2024	Statewide	Rail Rail/Highway Crossings	Rail/Highway Crossing	Rail/Highway Crossing Improvement Program (23 USC 130). These funds provi for the elimination of hazards and the installation of protective devices at public rail/highway crossings.	de \$1,200,000
022988.00 2022	Statewide	Highway Safety and Spot Improvements	Curve Warning Signs	Upgrade curve warning signs.	\$1,000,000
023771.00 2022	Statewide	Highway Safety and Spot Improvements	Off-Road Mitigations	Went-off-road safety mitigation on 5-8 selected high-risk curves on HCP 1 or 2 roads.	\$200,000
023773.00 2022	Statewide	Highway Safety and Spot Improvements	Pedestrian Safety Improvements	Address pedestrian safety infrastructure needs within some of the focus communiti that were identified through Pedestrian Safety Forums/Site Safety Reviews.	es \$165,000
023777.00 2023	Statewide	Highway Safety and Spot Improvements	Various Interstate Ramps	Wrong Way remediation for Interstate on- ramps and off-ramps.	\$150,000
024181.00 2022	Statewide	Highway Safety and Spot Improvements	Various Locations	Small message boards.	\$25,000
024183.00 2022	Statewide	Highway Safety and Spot Improvements	Various Locations	Procurement of Dynamic Speed feedback signs.	\$200,000
024225.00 2023	Statewide	Highway Safety and Spot Improvements	Various Locations	In conjunction with Public Safety, the locat identification and implementation of Wrong Way mitigation strategies.	
024229.00 2022	Statewide	Highway Safety and Spot Improvements	Various Locations	Procurement of School Zone signage.	\$500,000
024231.00 2022	Statewide	Highway Safety and Spot Improvements	Various Locations	Procurement of Rectangular Rapid Flashir Beacons (RRFB).	ng \$250,000

ID/Year	Municipality	Scope	Name	Description	Γotal Project Cost
024547.00 2022	Statewide	Highway Safety and Spot Improvements	Various Locations	New and replacement rumble strip progra	im. \$1,240,000
024549.00 2022	Statewide	Highway Safety and Spot Improvements	Various Locations	Statewide cable guardrail installation/replacement.	\$1,200,000
024553.00 2022	Statewide	Highway Safety and Spot Improvements	Various Locations	Installation of flashing LED stop signs.	\$69,000
024555.00 2022	Statewide	Highway Safety and Spot Improvements	Various Locations	Systemic 3-Leg Rural Stop Control Sign Upgrades.	\$240,000
024605.00 2022	Statewide	Ferry	Maine State Ferry Service	Design for a new ferry that services the Maine State Ferry Service.	\$500,000
024641.00 2022	Statewide	Highway Preservation Paving	MPI Program	A MaineDOT partnership program for municipalities that supports economic opportunity through improvements to the state highway system.	\$2,290,000
024709.00 2023	Statewide	Non-Project Capital	Rural Transit Capital	FTA Section 5310 Statewide Capital Projects.	\$882,000
024731.00 2023	Statewide	Non-Project Capital	Urban Transit Capital	FTA Section 5310 Statewide-Urban Capi Projects.	al \$706,000
024733.00 2023	Statewide	Non-Project Capital	Rural Transit Capital	FTA Section 5339 Capital Assistance Statewide - Statewide National Distribution	n. \$4,120,000
024791.00 2022	Statewide	Ferry	Maine State Ferry Service	Replace existing E. Frank Thompson engwith new, cleaner and reduced emission engines. Funding provided by Maine's Volkswagen settlement allocation.	ines \$250,000

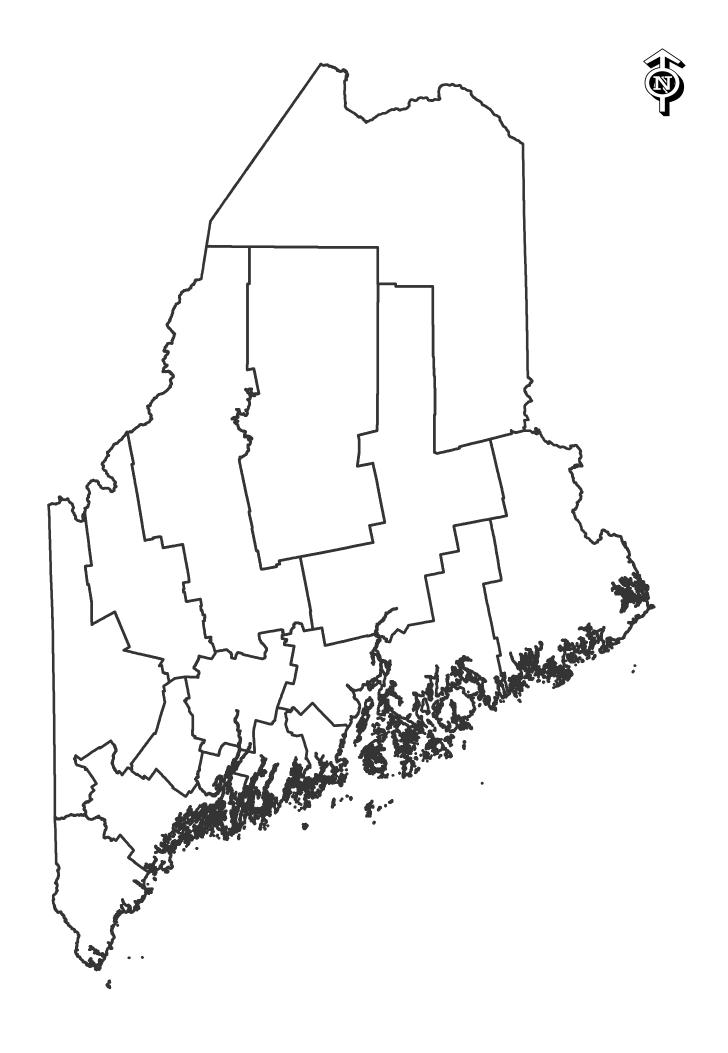
ID/Year	Municipality	Scope	Name	Description To	otal Project Cost
024843.11 2022	Statewide	Non-Project Capital	Rural Transit Capital	Transit Capital Assistance from Federal Transit Administration § 5310 - Enhanced Mobility of Seniors and Individuals with Disabilities. CRRSAA – Rural apportionment.	\$122,000
024843.12 2022	Statewide	Non-Project Capital	Urban Transit Capital	Transit Capital Assistance from Federal Transit Administration § 5310 - Enhanced Mobility of Seniors and Individuals with Disabilities. CRRSAA – Small Urban apportionment - locations TBD.	\$52,000
024897.00 2022	Statewide	Ferry	Maine State Ferry Service	Design for a new ferry that services the Maine State Ferry Service.	\$380,000
024897.10 2022	Statewide	Ferry	Maine State Ferry Service	New ferry that services the Maine State Fe Service.	rry \$10,000,000
024987.00 2023	Statewide	Highway Safety and Spot Improvements	Various Locations	New and replacement rumble strip progran	n. \$745,000
025033.00 2023	Statewide	Highway Preservation Paving	MPI Program	A MaineDOT partnership program for municipalities that supports economic opportunity through improvements to the state highway system.	\$16,000,000
025037.00 2022	Statewide	Highway Safety and Spot Improvements	BPI Program	A public-private matching program that supports economic opportunity by sharing cost of improvements to the state highway system that arise from businesses and/or municipalities.	she \$6,000,000
025039.00 2023	Statewide	Highway Safety and Spot Improvements	BPI Program	A public-private matching program that supports economic opportunity by sharing cost of improvements to the state highway system that arise from businesses and/or municipalities.	the \$6,000,000
025041.00 2023	Statewide	Highway Light Capital Paving	Light Capital Paving	Remaining allocation for projects to be selected based on pavement conditions in order to keep roads serviceable.	\$9,130,000
025091.00 2023	Statewide	Highway Safety and Spot Improvements	Various Locations	Vertical Speed Treatments.	\$50,000

ID/Year	Municipality	Scope	Name	Description	Total Project Cost
025169.00 2023	Statewide	Highway Safety and Spot Improvements	Various Locations	Statewide cable guardrail installation/replacement.	\$800,000
025171.00 2022	Statewide	Highway Safety and Spot Improvements	Safety Vertical Elements	Hardware procurement contract to buy equipment meant to enhance the safety i areas identified during road safety assessments and audits.	n \$88,000
025261.00 2023	Statewide	Highway Safety and Spot Improvements	Various Locations	Purchase of LED Signs for Safety Improvements.	\$100,000
025263.00 2023	Statewide	Highway Safety and Spot Improvements	Various Locations	Install Backplates with Yellow Reflective Strips and Supplemental Signal Heads.	\$100,000
025485.00 2023	Statewide	Highway Preservation Paving	Various Locations	Interstate crack sealing.	\$600,000
025493.00 2024	Statewide	Highway Safety and Spot Improvements	Various Locations	Wrong-way driving mitigation.	\$250,000
025495.00 2023	Statewide	Highway Safety and Spot Improvements	Various Locations	In-street pedestrian crossing signs.	\$51,000
025497.00 2023	Statewide	Highway Safety and Spot Improvements	Various Locations	Install School Zone signage.	\$251,000
025499.00 2023	Statewide	Highway Safety and Spot Improvements	Various Locations	Dynamic Speed signs.	\$251,000
025501.00 2023	Statewide	Highway Safety and Spot Improvements	Various Locations	Install Rectangular Rapid Flashing Beaccat select locations.	ons \$251,000

ID/Year	Municipality	Scope	Name	Description To	tal Project Cost
025571.00 2024	Statewide	Non-Project Capital	Urban Transit Capital	FTA Section 5310 for Operating / Capital Assistance - transit agencies statewide Urban.	\$706,000
025573.00 2024	Statewide	Non-Project Capital	Rural Transit Capital	FTA Section 5310 for Operating / Capital Assistance - transit agencies statewide Rur	al. \$882,000
025651.00 2024	Statewide	Non-Project Capital	Rural Transit Capital	FTA Section 5339 Capital Assistance Statewide - Statewide National Distribution.	\$4,120,000
025923.00 2022	Statewide	Highway Safety and Spot Improvements	Village Partnership Initiative (VPI)	Scoping, design, and construction of a state municipal partnerships to improve the economic vitality and livability of village areas. Projects may compete for discretionary grants (est. \$32M) associated with the Bipartis	\$10,000,000
025925.00 2023	Statewide	Highway Safety and Spot Improvements	Village Partnership Initiative (VPI)	Scoping, design, and construction of a state municipal partnerships to improve the economic vitality and livability of village areas. Projects may compete for discretionary grants (est. \$32M) associated with the Bipartisan Infrastructure Law (IIJA)	\$10,000,000
025927.00 2024	Statewide	Highway Safety and Spot Improvements	Village Partnership Initiative (VPI)	Scoping, design, and construction of a state municipal partnerships to improve the economic vitality and livability of village areas. Projects may compete for discretionary grants (est. \$32M) associated with the Bipartis	\$10,000,000
025929.22 2022	Statewide	Highway Safety and Spot Improvements	Weigh Stations	Maintaining weigh stations in support of Maine State Police.	\$250,000
025929.23 2023	Statewide	Highway Safety and Spot Improvements	Weigh Stations	Maintaining weigh stations in support of Maine State Police.	\$250,000
025929.24 2024	Statewide	Highway Safety and Spot Improvements	Weigh Stations	Maintaining weigh stations in support of Maine State Police.	\$250,000
025951.00 2022	Statewide	Highway Safety and Spot Improvements	Various Locations	Implementation of Safety Improvements identified throughout the year through safet audits and consultations with municipalities	

ID/Year	Municipality	Scope	Name	Description	Total Project Cost
026013.00 2024	Statewide	Highway Safety and Spot Improvements	Various Locations	Truck Weight Areas	\$220,000
026023.00 2024	Statewide	Highway Safety and Spot Improvements	Various Locations	Obsolete Cable Guardrail Replac	ement. \$493,000
026033.00 2024	Statewide	Highway Light Capital Paving	Light Capital Paving	Projects to be selected annually be pavement conditions in order to ke serviceable.	
026039.00 2022	Statewide	Ferry	Maine State Ferry Service	Improve cold weather resilience of Frank Thompson Ferry.	of the E. \$50,000
026051.00 2024	Statewide	Highway Safety and Spot Improvements	BPI Program	A public-private matching prograr supports economic opportunity by cost of improvements to the state system that arise from businesse municipalities.	sharing the highway \$6,000,000
026053.00 2024	Statewide	Highway Preservation Paving	MPI Program	A MaineDOT partnership program municipalities that supports econo opportunity through improvement state highway system.	omic
026246.00 2024	Statewide	Highway Safety and Spot Improvements	Various Locations	Install large animal high impact at on select corridors.	rea signage \$75,000
026248.00 2024	Statewide	Highway Safety and Spot Improvements	Various Locations	Purchase of LED Signs for Safety Improvements.	\$100,000
026250.00 2024	Statewide	Highway Safety and Spot Improvements	Local Road Sign Retro- Reflectivity Upgrades	Local Road Sign Retro-Reflectivit	y Upgrades. \$50,000
026252.00 2024	Statewide	Highway Safety and Spot Improvements	Various Locations	Purchase equipment meant to en safety in areas identified during roassessments and audits.	

ID/Year	Municipality	Scope	Name	Description	Total Project Cost
026254.00 2024	Statewide	Highway Safety and Spot Improvements	Various Locations	Purchase School Zone signage.	\$251,000
026256.00 2024	Statewide	Highway Safety and Spot Improvements	Various Locations	Dynamic Speed signs.	\$251,000
026258.00 2024	Statewide	Highway Safety and Spot Improvements	Various Locations	Purchase Rectangular Rapid Flashing Beacons at select locations.	\$251,000
026260.00 2024	Statewide	Highway Safety and Spot Improvements	Various Locations	New and replacement rumble strip progra	am. \$745,000
026410.00 2023	Statewide	Highway Safety and Spot Improvements	Warning, Regulatory Sign Upgrades	Warning, regulatory sign upgrades.	\$50,000
026458.00 2024	Statewide	Highway Preservation Paving	Various Locations	Interstate crack sealing.	\$625,000
026580.00 2022	Statewide	Ports-Harbors Marine Buildings/Facilities	MSFS Facilities	Electronic upgrades to Ferry Service Facilities.	\$100,000



Statewide Ope ID/Year	erations Municipality	Scope	Name	Description To	tal Project Cost
BR 23027 2022	Statewide	System Operations	Various Locations	24-Hour Transportation Management Cente (TMC).	er \$900,000
BR 23099 2023	Statewide	System Operations	Various Locations	24-Hour Transportation Management Cente (TMC).	er \$950,000
BR 23153 2024	Statewide	System Operations	Various Locations	24-Hour Transportation Management Cente (TMC).	er \$1,000,000
BR 23062 2022	Statewide	Crew Operations	Dept. Operations	Augusta Sign Shop operations.	\$875,000
BR 23134 2023	Statewide	Crew Operations	Dept. Operations	Augusta Sign Shop operations.	\$900,000
BR 23188 2024	Statewide	Crew Operations	Dept. Operations	Augusta Sign Shop operations.	\$925,000
018549.22 2022	Statewide	Inventory and Performance Measurement Maintenance and Operations	Ancillary Structures	Inspection of mast arms, sign trusses, signals, and highway lighting.	\$500,000
018549.23 2023	Statewide	Inventory and Performance Measurement Maintenance and Operations	Ancillary Structures	Inspection of mast arms, sign trusses, signals, and highway lighting.	\$500,000
018549.24 2024	Statewide	Inventory and Performance Measurement Maintenance and Operations	Ancillary Structures	Inspection of mast arms, sign trusses, signals, and highway lighting.	\$500,000
019928.22 2022	Statewide	Inventory and Performance Measurement Maintenance and Operations	Rail Bridges	Bridge Inspection and bridge load rating on all MaineDOT-owned rail bridges on active rail lines.	\$650,000

ID/Year	Municipality	Scope	Name	Description To	tal Project Cost
019928.23 2023	Statewide	Inventory and Performance Measurement Maintenance and Operations	Rail Bridges	Bridge Inspection and bridge load rating on all MaineDOT-owned rail bridges on active rail lines.	\$450,000
019928.24 2024	Statewide	Inventory and Performance Measurement Maintenance and Operations	Rail Bridges	Bridge Inspection and bridge load rating on all MaineDOT-owned rail bridges on active rail lines.	\$650,000
022035.22 2022	Statewide	Inventory and Performance Measurement Maintenance and Operations	Bridge Inspections	Bridge inspections statewide to include sco and testing of bridges.	ur \$4,500,000
022035.23 2023	Statewide	Inventory and Performance Measurement Maintenance and Operations	Bridge Inspections	Bridge inspections statewide to include sco and testing of bridges.	ur \$4,500,000
022035.24 2024	Statewide	Inventory and Performance Measurement Maintenance and Operations	Bridge Inspections	Bridge inspections statewide to include sco and testing of bridges.	ur \$4,500,000
022009.22 2022	Statewide	Administration Capital Project Support	Design and Construction Support	Bridge design and construction program management and project support.	\$1,230,000
022009.23 2023	Statewide	Administration Capital Project Support	Design and Construction Support	Bridge design and construction program management and project support.	\$1,280,000
022009.24 2024	Statewide	Administration Capital Project Support	Design and Construction Support	Bridge design and construction program management and project support.	\$1,280,000
022038.22 2022	Statewide	Work Program Management Compliance Activities	Civil Rights	Responsible for general civil rights issues and specific legal requirements related to c rights under state and federal law.	vil \$315,000
022038.23 2023	Statewide	Work Program Management Compliance Activities	Civil Rights	Responsible for general civil rights issues and specific legal requirements related to c rights under state and federal law.	vil \$315,000

ID/Year	Municipality	Scope	Name	Description T	otal Project Cost
022038.24 2024	Statewide	Work Program Management Compliance Activities	Civil Rights	Responsible for general civil rights issues and specific legal requirements related to rights under state and federal law.	civil \$315,000
022039.22 2022	Statewide	Administration Compliance Activities	DBE Support Services	Combination of federal grant and formula funds for the Disadvantaged Business Enterprise Program for federally funded highway projects and contracts.	\$120,000
022039.23 2023	Statewide	Administration Compliance Activities	DBE Support Services	Combination of federal grant and formula funds for the Disadvantaged Business Enterprise Program for federally funded highway projects and contracts.	\$120,000
022039.24 2024	Statewide	Administration Compliance Activities	DBE Support Services	Combination of federal grant and formula funds for the Disadvantaged Business Enterprise Program for federally funded highway projects and contracts.	\$120,000
022040.22 2022	Statewide	Administration Compliance Activities	OJT Support	Combination of federal grant and federal funds for Services to promote and increase diversity in employment in highway construction trades and on federally funde projects.	\$35,000
022040.23 2023	Statewide	Administration Compliance Activities	OJT Support	Combination of federal grant and federal funds for Services to promote and increase diversity in employment in highway construction trades and on federally funde projects.	\$35,000
022040.24 2024	Statewide	Administration Compliance Activities	OJT Support	Combination of federal grant and federal funds for Services to promote and increase diversity in employment in highway construction trades and on federally funde projects.	\$35,000
022042.22 2022	Statewide	Employee Education and Training Compliance Activities	Diversity Education	Funding to promote education and employment in the trades to support economic opportunity.	\$50,000
022042.23 2023	Statewide	Employee Education and Training Compliance Activities	Diversity Education	Funding to promote education and employment in the trades to support economic opportunity.	\$50,000
022042.24 2024	Statewide	Employee Education and Training Compliance Activities	Diversity Education	Funding to promote education and employment in the trades to support economic opportunity.	\$50,000

ID/Year	Municipality	Scope	Name	Description T	otal Project Cost
022043.22 2022	Statewide	Communication and Outreach Compliance Activities	NSTI	Annual FHWA National Summer Transportation Institute (NSTI) grant fundit to support youth education in transportation related professions.	
022043.23 2023	Statewide	Communication and Outreach Compliance Activities	NSTI	Annual FHWA National Summer Transportation Institute (NSTI) grant funding to support youth education in transportation related professions.	
022043.24 2024	Statewide	Communication and Outreach Compliance Activities	NSTI	Annual FHWA National Summer Transportation Institute (NSTI) grant funding to support youth education in transportation related professions.	
BR 23032 2022	Statewide	Contract Administration	Dept. Operations	Contract Administration - Bureau of Maintenance and Operations.	\$1,400,000
BR 23104 2023	Statewide	Contract Administration	Dept. Operations	Contract Administration - Bureau of Maintenance and Operations.	\$1,500,000
BR 23158 2024	Statewide	Contract Administration	Dept. Operations	Contract Administration - Bureau of Maintenance and Operations.	\$1,600,000
022002.22 2022	Statewide	Administration Capital Project Support	Construction Contracts	Construction contracts development, procurement, and payment.	\$525,000
022002.23 2023	Statewide	Administration Capital Project Support	Construction Contracts	Construction contracts development, procurement, and payment.	\$530,000
022002.24 2024	Statewide	Administration Capital Project Support	Construction Contracts	Construction contracts development, procurement, and payment.	\$530,000
022017.22 2022	Statewide	Administration Capital Project Support	Engineering Software	Direct labor and operating costs for administration, user support, and development of the department's CADD system.	\$485,000

ID/Year	Municipality	Scope	Name	Description T	otal Project Cost
022017.23 2023	Statewide	Administration Capital Project Support	Engineering Software	Direct labor and operating costs for administration, user support, and development of the department's CADD system.	\$605,000
022017.24 2024	Statewide	Administration Capital Project Support	Engineering Software	Direct labor and operating costs for administration, user support, and development of the department's CADD system.	\$605,000
BR 23036 2022	Statewide	Employee Education and Training	Dept. Operations	Employee Education and Training - Burea of Maintenance and Operations.	u \$7,100,000
BR 23108 2023	Statewide	Employee Education and Training	Dept. Operations	Employee Education and Training - Burea of Maintenance and Operations.	u \$7,200,000
BR 23162 2024	Statewide	Employee Education and Training	Dept. Operations	Employee Education and Training - Burea of Maintenance and Operations.	u \$7,350,000
BR 23049 2022	Statewide	Engineering and Professional Services	Various Locations	Engineering and Professional Services - Bureau of Maintenance and Operations.	\$800,000
BR 23121 2023	Statewide	Engineering and Professional Services	Various Locations	Engineering and Professional Services - Bureau of Maintenance and Operations.	\$870,000
BR 23175 2024	Statewide	Engineering and Professional Services	Various Locations	Engineering and Professional Services - Bureau of Maintenance and Operations.	\$950,000
012818.22 2022	Statewide	Work Program Management Compliance Activities	USFWS Reviews	Funding for USFWS liaison to review projesubject to the federal Clean Water Act and Endangered Species Act to ensure on time and in compliance project delivery.	d .
012818.23 2023	Statewide	Work Program Management Compliance Activities	USFWS Reviews	Funding for USFWS liaison to review projesubject to the federal Clean Water Act and Endangered Species Act to ensure on time and in compliance project delivery.	d .

ID/Year	Municipality	Scope	Name	Description To	tal Project Cost
012818.24 2024	Statewide	Work Program Management Compliance Activities	USFWS Reviews	Funding for USFWS liaison to review project subject to the federal Clean Water Act and Endangered Species Act to ensure on time and in compliance project delivery.	
017266.22 2022	Statewide	Work Program Management Compliance Activities	MEPDES General Permits	Implement requirements of the Clean Wate Act. Including retrofits of drainage systems on MaineDOT assets within Urban Impaired Stream watersheds. Maine Pollutant Discharge Elimination System (MEPDES).	
017266.23 2023	Statewide	Work Program Management Compliance Activities	MEPDES General Permits	Implement requirements of the Clean Wate Act. Including retrofits of drainage systems on MaineDOT assets within Urban Impaired Stream watersheds. Maine Pollutant Discharge Elimination System (MEPDES).	
017266.24 2024	Statewide	Work Program Management Compliance Activities	MEPDES General Permits	Implement requirements of the Clean Wate Act. Including retrofits of drainage systems on MaineDOT assets within Urban Impaired Stream watersheds. Maine Pollutant Discharge Elimination System (MEPDES).	
017275.22 2022	Statewide	Work Program Management Compliance Activities	Historic Resource Reviews	Ensure efficient delivery of work subject to federal historic resource review under Section 106.	\$85,000
017275.23 2023	Statewide	Work Program Management Compliance Activities	Historic Resource Reviews	Ensure efficient delivery of work subject to federal historic resource review under Section 106.	\$85,000
017275.24 2024	Statewide	Work Program Management Compliance Activities	Historic Resource Reviews	Ensure efficient delivery of work subject to federal historic resource review under Section 106.	\$85,000
018520.22 2022	Statewide	Work Program Management Compliance Activities	Animal Crash Reduction	Increase traveler safety, decrease wildlife mortality, and comply with relevant regulations by reducing incidents.	\$15,000
018520.23 2023	Statewide	Work Program Management Compliance Activities	Animal Crash Reduction	Increase traveler safety, decrease wildlife mortality, and comply with relevant regulations by reducing incidents.	\$15,000
018520.24 2024	Statewide	Work Program Management Compliance Activities	Animal Crash Reduction	Increase traveler safety, decrease wildlife mortality, and comply with relevant regulations by reducing incidents.	\$15,000

ID/Year	Municipality	Scope	Name	Description Total	al Project Cost
019357.22 2022	1 - Southern Region	Work Program Management Compliance Activities	Long Creek Watershed	Long Creek Watershed Management District assessment; to monitor storm water quantity and quality from MaineDOT porous pavement project(s).	
019357.23 2023	1 - Southern Region	Work Program Management Compliance Activities	Long Creek Watershed	Long Creek Watershed Management District assessment; to monitor stormwater quantity and quality from MaineDOT porous pavement project(s).	
019357.24 2024	1 - Southern Region	Work Program Management Compliance Activities	Long Creek Watershed	Long Creek Watershed Management District assessment; to monitor stormwater quantity and quality from MaineDOT porous pavement project(s).	
019364.22 2022	Statewide	Work Program Management Compliance Activities	Natural Areas Program	Data collection and project screening to ensure regulatory compliance.	\$15,000
019364.23 2023	Statewide	Work Program Management Compliance Activities	Natural Areas Program	Data collection and project screening to ensure regulatory compliance.	\$15,000
019364.24 2024	Statewide	Work Program Management Compliance Activities	Natural Areas Program	Data collection and project screening to ensure regulatory compliance.	\$15,000
019369.22 2022	Statewide	Work Program Management Compliance Activities	Streamflow Gauging	Operation of 10 gauges in USGS-managed statewide stream gauge network. Data is critical for maintaining up-to-date hydrologic design methods as well as tracking climate change impacts on river flows. Matched wit USGS funding.	\$95,000
019369.23 2023	Statewide	Work Program Management Compliance Activities	Streamflow Gauging	Operation of 10 gauges in USGS-managed statewide stream gauge network. Data is critical for maintaining up-to-date hydrologic design methods as well as tracking climate change impacts on river flows. Matched wit USGS funding.	\$95,000
019369.24 2024	Statewide	Work Program Management Compliance Activities	Streamflow Gauging	Operation of 10 gauges in USGS-managed statewide stream gauge network. Data is critical for maintaining up-to-date hydrologic design methods as well as tracking climate change impacts on river flows. Matched wit USGS funding.	\$95,000
019371.22 2022	Statewide	Work Program Management Compliance Activities	Environmental Reviews/ Measures	Ecological data collection, screening, assessment, and monitoring to ensure efficient compliance with design, construction, conservation measures, asset performance, and mitigation.	\$100,000

ID/Year	Municipality	Scope	Name	Description Total	al Project Cost
019371.23 2023	Statewide	Work Program Management Compliance Activities	Environmental Reviews/ Measures	Ecological data collection, screening, assessment, and monitoring to ensure efficient compliance with design, construction, conservation measures, asset performance. and mitigation.	\$100,000
019371.24 2024	Statewide	Work Program Management Compliance Activities	Environmental Reviews/ Measures	Ecological data collection, screening, assessment, and monitoring to ensure efficient compliance with design, construction, conservation measures, asset performance, and mitigation.	\$100,000
020580.22 2022	Statewide	Highway System Operations Highways	River Gauges	River Gauge operation fees.	\$95,000
020580.23 2023	Statewide	Highway System Operations Highways	River Gauges	River Gauge operation fees.	\$95,000
020580.24 2024	Statewide	Highway System Operations Highways	River Gauges	River Gauge operation fees.	\$95,000
022020.22 2022	Statewide	Work Program Management Compliance Activities	Environmental Coordination	Environmental coordination (inter- and intraagency).	\$1,100,000
022020.23 2023	Statewide	Work Program Management Compliance Activities	Environmental Coordination	Environmental coordination (inter- and intraagency).	\$1,100,000
022020.24 2024	Statewide	Work Program Management Compliance Activities	Environmental Coordination	Environmental coordination (inter- and intraagency).	\$1,100,000
024793.00 2022	Statewide	Policy, Planning and Research Compliance Activities	STIC Grant	STIC Grant to fund a field tour of and discussions with The Ray. This opportunity to experience these innovative transportation facilities will allow MaineDOT to begin to plar and incorporate greenhouse gas reduction technologies into our infrastructure.	
025671.00 2022	Statewide	Policy, Planning and Research Compliance Activities	Energy Management Services	Energy management services to reduce energy costs and invest in renewable energy sources.	\$20,000

ID/Year	Municipality	Scope	Name	Description	Total Project Cost
025671.22 2022	Statewide	Policy, Planning and Research Compliance Activities	Energy Management Services	Energy management services to reduce energy costs and invest in renewable energy costs.	ergy \$400,000
025671.23 2023	Statewide	Policy, Planning and Research Compliance Activities	Energy Management Services	Energy management services to reduce energy costs and invest in renewable energy costs.	ergy \$400,000
025671.24 2024	Statewide	Policy, Planning and Research Compliance Activities	Energy Management Services	Energy management services to reduce energy costs and invest in renewable energy sources.	ergy \$400,000
025801.22 2022	Statewide	Administration Compliance Activities	US Army Corps of Engineers	Funding for US Army Corps of Engineers (USACE) liaison position to review proje subject to USACE review and approval a to ensure on time and in compliance proj delivery.	cts nd \$150,000
025801.23 2023	Statewide	Administration Compliance Activities	US Army Corps of Engineers	Funding for US Army Corps of Engineers (USACE) liaison position to review proje subject to USACE review and approval a to ensure on time and in compliance proj delivery.	cts nd \$150,000
025801.24 2024	Statewide	Administration Compliance Activities	US Army Corps of Engineers	Funding for US Army Corps of Engineers (USACE) liaison position to review proje subject to USACE review and approval a to ensure on time and in compliance proj delivery.	cts nd \$150,000
025803.22 2022	Statewide	Administration Compliance Activities	National Environmental Policy Act	National Environmental Policy Act (NEPA Assignment (23 USC 327) Management	
025803.23 2023	Statewide	Administration Compliance Activities	National Environmental Policy Act	National Environmental Policy Act (NEPA Assignment (23 USC 327) Management	
025803.24 2024	Statewide	Administration Compliance Activities	National Environmental Policy Act	National Environmental Policy Act (NEPA Assignment (23 USC 327) Management	
026035.00 2022	Statewide	Policy, Planning and Research Compliance Activities	Maine Coastal Modeling Vulnerability Assessment	To develop a coastwide model of sea-lev rise and storm surge, and conducting a vulnerability assessment of the state's bu infrastructure, and develop climate-ready design guidance for improvement project EDA Grant recipient.	ilt \$1,000,000

ID/Year	Municipality	Scope	Name	Description	Total Project Cost
BR 23037 2022	Statewide	Environmental Stewardship	Various Locations	Environmental Stewardship - Bureau of Maintenance and Operations.	\$885,000
BR 23109 2023	Statewide	Environmental Stewardship	Various Locations	Environmental Stewardship - Bureau of Maintenance and Operations.	\$900,000
BR 23163 2024	Statewide	Environmental Stewardship	Various Locations	Environmental Stewardship - Bureau of Maintenance and Operations.	\$950,000
018526.22 2022	Statewide	Administration General Administration	Executive Office	Funding to support the operations of the Executive Office.	\$1,500,000
018526.23 2023	Statewide	Administration General Administration	Executive Office	Funding to support the operations of the Executive Office.	\$1,500,000
018526.24 2024	Statewide	Administration General Administration	Executive Office	Funding to support the operations of the Executive Office.	\$1,500,000
018586.22 2022	Statewide	Communication and Outreach General Administration	NAMI	To support Maine Suicide Prevention Program's research, media education, a training efforts, especially those involvin transportation infrastructure. This fundir provided to the National Alliance on Mer Illness - Maine Affiliate.	g ng \$15,000
018586.23 2023	Statewide	Communication and Outreach General Administration	NAMI	To support Maine Suicide Prevention Program's research, media education, a training efforts, especially those involvin transportation infrastructure. This fundir provided to the National Alliance on Mer Illness - Maine Affiliate.	g ng \$15,000
018586.24 2024	Statewide	Communication and Outreach General Administration	NAMI	To support Maine Suicide Prevention Program's research, media education, a training efforts, especially those involvin transportation infrastructure. This fundir provided to the National Alliance on Mer Illness - Maine Affiliate.	g ng \$15,000
020221.22 2022	Statewide	Administration General Administration	Creative Services	Work includes equipment, training and management to realize efficiencies and enhance communication with MaineDO customers.	T's \$780,000

ID/Year	Municipality	Scope	Name	Description To	otal Project Cost
020221.23 2023	Statewide	Administration General Administration	Creative Services	Work includes equipment, training and management to realize efficiencies and enhance communication with MaineDOT's customers.	\$780,000
020221.24 2024	Statewide	Administration General Administration	Creative Services	Work includes equipment, training and management to realize efficiencies and enhance communication with MaineDOT's customers.	\$780,000
020223.22 2022	Statewide	Administration General Administration	Pooled Fund Projects	National Cooperative Highway Research Program (NCHRP), Transportation Resear Board (TRB), New England Consortium, Clean Roads Initiative and American Association of State Highway Transportation Officials (AASHTO).	\$521,000
020223.23 2023	Statewide	Administration General Administration	Pooled Fund Projects	National Cooperative Highway Research Program (NCHRP), Transportation Resear Board (TRB), New England Consortium, Clean Roads Initiative and American Association of State Highway Transportation Officials (AASHTO).	\$521,000
020223.24 2024	Statewide	Administration General Administration	Pooled Fund Projects	National Cooperative Highway Research Program (NCHRP), Transportation Resear Board (TRB), New England Consortium, Clean Roads Initiative and American Association of State Highway Transportation Officials (AASHTO).	\$521,000
022015.22 2022	Statewide	Administration General Administration	Engineering Oversight	Engineering oversight, evaluation and enhancements to Maine's transportation system.	\$100,000
022015.23 2023	Statewide	Administration General Administration	Engineering Oversight	Engineering oversight, evaluation and enhancements to Maine's transportation system.	\$100,000
022015.24 2024	Statewide	Administration General Administration	Engineering Oversight	Engineering oversight, evaluation and enhancements to Maine's transportation system.	\$100,000
025673.00 2022	Statewide	Policy, Planning and Research General Administration	Clean Transportation Roadmap	Partnership between the MaineDOT and the Governor's Office of Policy Innovation and the Future (GOPIF) on policies, programs, and regulatory changes needed to meet the state's electric vehicle (EV) and transportation emission reduction goals.	
025933.22 2022	Statewide	Policy, Planning and Research General Administration	Electric Vehicles	Acquisition and installation of publicly accessible charging stations for Electric Vehicles (EVs) along highway corridors to expand use of EVs in Maine.	\$4,820,000

ID/Year	Municipality	Scope	Name	Description To	tal Project Cost
025933.23 2023	Statewide	Policy, Planning and Research General Administration	Electric Vehicles	Acquisition and installation of publicly accessible charging stations for Electric Vehicles (EVs) along highway corridors to expand use of EVs in Maine.	\$4,820,000
025933.24 2024	Statewide	Policy, Planning and Research General Administration	Electric Vehicles	Acquisition and installation of publicly accessible charging stations for Electric Vehicles (EVs) along highway corridors to expand use of EVs in Maine.	\$4,820,000
018452.22 2022	Statewide	Multimodal System Operations Ferry Route	Maine State Ferry Service	Maine State Ferry Service operations.	\$12,300,000
018452.23 2023	Statewide	Multimodal System Operations Ferry Route	Maine State Ferry Service	Maine State Ferry Service operations.	\$12,400,000
018452.24 2024	Statewide	Multimodal System Operations Ferry Route	Maine State Ferry Service	Maine State Ferry Service operations.	\$12,800,000
018533.22 2022	Statewide	Administration Financial Administration	Support Services	Assists employees with printing large print jobs and supply needs. Prepares bid documents and publications for sale to the public. Organizes all incoming and outgoing mail/packages.	\$1,100,000
018533.23 2023	Statewide	Administration Financial Administration	Support Services	Assists employees with printing large print jobs and supply needs. Prepares bid documents and publications for sale to the public. Organizes all incoming and outgoing mail/packages.	\$1,100,000
018533.24 2024	Statewide	Administration Financial Administration	Support Services	Assists employees with printing large print jobs and supply needs. Prepares bid documents and publications for sale to the public. Organizes all incoming and outgoing mail/packages.	\$1,100,000
020524.22 2022	Statewide	Administration Financial Administration	Finance and Administration	Support to enhance the accuracy of financial forecasting and promoting integrity in the administration of transportation programs a funds.	
020524.23 2023	Statewide	Administration Financial Administration	Finance and Administration	Support to enhance the accuracy of financial forecasting and promoting integrity in the administration of transportation programs a funds.	

ID/Year	Municipality	Scope	Name	Description To	otal Project Cost
020524.24 2024	Statewide	Administration Financial Administration	Finance and Administration	Support to enhance the accuracy of finance forecasting and promoting integrity in the administration of transportation programs a funds.	
020823.00 2022	Statewide	Administration Financial Administration	Bond Principal/Interest	The repayment of GARVEE bonds for Calendar Years 2022, 2023, and 2024.	\$81,700,000
022031.22 2022	Statewide	Administration Financial Administration	STACAP	State Cost Allocation Plan (STACAP) enables Maine's Controller's Office and central government to recover the cost of providing un-billed central services to state programs that operate with federal and/or special revenue funds.	\$750,000
022031.23 2023	Statewide	Administration Financial Administration	STACAP	State Cost Allocation Plan (STACAP) enables Maine's Controller's Office and central government to recover the cost of providing un-billed central services to state programs that operate with federal and/or special revenue funds.	\$750,000
022031.24 2024	Statewide	Administration Financial Administration	STACAP	State Cost Allocation Plan (STACAP) enables Maine's Controller's Office and central government to recover the cost of providing un-billed central services to state programs that operate with federal and/or special revenue funds.	\$750,000
025847.00 2022	Statewide	Policy, Planning and Research Financial Administration	Multi-State Partnership	Effort to enhance compliance with and collection of highway use taxes.	\$90,000
018769.22 2022	1 - Southern Region, 2 - Mid- Coast Region, 4 - Eastern Region, 5 - Northern Region	Highway System Operations Highways	Interstate Striping	Polyurea striping for the interstate.	\$1,500,000
018769.23 2023	Statewide	Highway System Operations Highways	Interstate Striping	Polyurea striping for the interstate.	\$1,500,000
018769.24 2024	Statewide	Highway System Operations Highways	Interstate Striping	Polyurea striping for the interstate.	\$1,500,000
020820.22 2022	Statewide	Administration Capital Project Support	Geotechnical Field Work	Perform geotechnical field work for slope monitoring and miscellaneous develpomen	nt. \$25,000

ID/Year	Municipality	Scope	Name	Description To	otal Project Cost
020820.23 2023	Statewide	Administration Capital Project Support	Geotechnical Field Work	Perform geotechnical fieldwork for slope monitoring and miscellaneous developmen	nt. \$25,000
020820.24 2024	Statewide	Administration Capital Project Support	Geotechnical Field Work	Perform geotechnical fieldwork for slope monitoring and miscellaneous developmen	nt. \$25,000
022010.22 2022	Statewide	Administration Capital Project Support	Design and Construction Support	Highway program management and project support.	st \$2,780,000
022010.23 2023	Statewide	Administration Capital Project Support	Design and Construction Support	Highway program management and project support.	st \$2,900,000
022010.24 2024	Statewide	Administration Capital Project Support	Design and Construction Support	Highway program management and project support.	st \$2,900,000
024175.00 2023	Statewide	Highway System Operations Highways	Interstate 95/295	Interstate 95 and 295 Ramp Metering.	\$200,000
018507.22 2022	Statewide	Employee Education and Training General Administration	Training	Occupational safety training, education and wellness programs to reduce costs and increase staff productivity.	\$64,000
018507.23 2023	Statewide	Employee Education and Training General Administration	Training	Occupational safety training, education and wellness programs to reduce costs and increase staff productivity.	\$64,000
018507.24 2024	Statewide	Employee Education and Training General Administration	Training	Occupational safety training, education and wellness programs to reduce costs and increase staff productivity.	\$64,000
018528.22 2022	Statewide	Administration General Administration	Human Resources	Work includes labor relations, workers compensation administration, recruitment and retention as well as supporting manag in policy compliance, state and federal regulations, and collective bargaining administration.	ers \$2,140,000

ID/Year	Municipality	Scope	Name	Description To	otal Project Cost
018528.23 2023	Statewide	Administration General Administration	Human Resources	Work includes labor relations, workers compensation administration, recruitment and retention as well as supporting manag in policy compliance, state and federal regulations, and collective bargaining administration.	ers \$2,140,000
018528.24 2024	Statewide	Administration General Administration	Human Resources	Work includes labor relations, workers compensation administration, recruitment and retention as well as supporting manag in policy compliance, state and federal regulations, and collective bargaining administration.	ers \$2,140,000
019786.22 2022	2 - Mid-Coast Region	Employee Education and Training General Administration	Fairfield Training Center	Funding for the operation and maintenance of the MaineDOT Fairfield Training Center.	
019786.23 2023	2 - Mid-Coast Region	Employee Education and Training General Administration	Fairfield Training Center	Funding for the operation and maintenance of the MaineDOT Fairfield Training Center.	
019786.24 2024	Statewide	Employee Education and Training General Administration	Fairfield Training Center	Funding for the operation and maintenance of the MaineDOT Fairfield Training Center.	
022154.22 2022	Statewide	Work Program Management General Administration	Health-Wellness Efforts	Healthy Workforce Initiative.	\$400,000
022154.23 2023	Statewide	Work Program Management General Administration	Health-Wellness Efforts	Healthy Workforce Initiative.	\$400,000
022154.24 2024	Statewide	Work Program Management General Administration	Health-Wellness Efforts	Healthy Workforce Initiative.	\$400,000
020523.22 2022	Statewide	Administration Compliance Activities	Legal Services	Provides legal advice and representation, contracts for specialized legal consultants, prepares title abstracts and provides other real estate support to MaineDOT and other state agencies.	\$1,210,000
020523.23 2023	Statewide	Administration Compliance Activities	Legal Services	Provides legal advice and representation, contracts for specialized legal consultants, prepares title abstracts and provides other real estate support to MaineDOT and other state agencies.	\$1,210,000

ID/Year	Municipality	Scope	Name	Description Total	l Project Cost
020523.24 2024	Statewide	Administration Compliance Activities	Legal Services	Provides legal advice and representation, contracts for specialized legal consultants, prepares title abstracts and provides other real estate support to MaineDOT and other state agencies.	\$1,210,000
002102.22 2022	Statewide	Inventory and Performance Measurement Maintenance and Operations	Highway Classification	State transportation network.	\$150,000
002102.23 2023	Statewide	Inventory and Performance Measurement Maintenance and Operations	Highway Classification	State transportation network.	\$150,000
002102.24 2024	Statewide	Inventory and Performance Measurement Maintenance and Operations	Highway Classification	State transportation network.	\$150,000
005412.22 2022	Statewide	Administration Maintenance and Operations	Management	Local Road Assistance Program (LRAP).	\$40,000
005412.23 2023	Statewide	Administration Maintenance and Operations	Management	Local Road Assistance Program (LRAP).	\$40,000
005412.24 2024	Statewide	Administration Maintenance and Operations	Management	Local Road Assistance Program (LRAP).	\$40,000
009676.22 2022	Statewide	Communication and Outreach Maintenance and Operations	Community Services Division	Operation of the Maine Local Roads Center, the Local Road Assistance Program (LRAP), highway classifications, Urban Compact boundaries, State/US Route Numbering, and the Adopt-A-Highway.	\$57,000
009676.23 2023	Statewide	Communication and Outreach Maintenance and Operations	Community Services Division	Operation of the Maine Local Roads Center, the Local Road Assistance Program (LRAP), highway classifications, Urban Compact boundaries, State/US Route Numbering, and the Adopt-A-Highway.	\$57,000
009676.24 2024	Statewide	Communication and Outreach Maintenance and Operations	Community Services Division	Operation of the Maine Local Roads Center, the Local Road Assistance Program (LRAP), highway classifications, Urban Compact boundaries, State/US Route Numbering, and the Adopt-A-Highway.	\$57,000

ID/Year	Municipality	Scope	Name	Description	Total Project Cost
018501.22 2022	Statewide	Maintenance Highways	Vegetation Management	Roadside vegetation management.	\$100,000
018501.23 2023	Statewide	Maintenance Highways	Vegetation Management	Roadside vegetation management.	\$100,000
018501.24 2024	Statewide	Maintenance Highways	Vegetation Management	Roadside vegetation management.	\$100,000
018837.00 2022	Statewide	Communication and Outreach Maintenance and Operations	Defensive Driving	Defensive driving training for municipal a public works employees.	and \$15,000
020224.22 2022	Statewide	Communication and Outreach Maintenance and Operations	Local Technical Assistance Program	The Maine Local Roads Center provides training and assistance to local road/bric managers in 502 municipalities. The Ce is one of 50+ Local Technical Assistance Programs (LTAP) established by the FH	dge nter \$350,000 e
020224.23 2023	Statewide	Communication and Outreach Maintenance and Operations	Local Technical Assistance Program	The Maine Local Roads Center provides training and assistance to local road/bric managers in 502 municipalities. The Ce is one of 50+ Local Technical Assistance Programs (LTAP) established by the FH	dge nter \$350,000 e
020224.24 2024	Statewide	Communication and Outreach Maintenance and Operations	Local Technical Assistance Program	The Maine Local Roads Center provides training and assistance to local road/bric managers in 502 municipalities. The Ce is one of 50+ Local Technical Assistance Programs (LTAP) established by the FH	dge nter \$350,000 e
020581.22 2022	Statewide	Highway System Operations Highways	Various Locations	Statewide striping to increase safety on Maine roads.	\$6,400,000
020581.23 2023	Statewide	Highway System Operations Highways	Various Locations	Statewide striping to increase safety on Maine roads.	\$7,000,000
020581.24 2024	Statewide	Highway System Operations Highways	Various Locations	Statewide striping to increase safety on Maine roads.	\$7,000,000

ID/Year	Municipality	Scope	Name	Description	Total Project Cost
020830.22 2022	Statewide	Administration Maintenance and Operations	Municipal Coordination	Municipal Coordination to find and promo efficiencies in transportation services.	ote \$50,000
020830.23 2023	Statewide	Administration Maintenance and Operations	Municipal Coordination	Municipal Coordination to find and promo efficiencies in transportation services.	ote \$50,000
020830.24 2024	Statewide	Administration Maintenance and Operations	Municipal Coordination	Municipal Coordination to find and promo efficiencies in transportation services.	ote \$50,000
021490.22 2022	2 - Mid-Coast Region	Department Building and Lot Maintenance Maintenance and Operations	Industrial Drive Facility	Funding for the operation and maintenan of the MaineDOT Industrial Drive Facility.	
021490.23 2023	2 - Mid-Coast Region	Department Building and Lot Maintenance Maintenance and Operations	Industrial Drive Facility	Funding for the operation and maintenan of the MaineDOT Industrial Drive Facility.	
021490.24 2024	Statewide	Department Building and Lot Maintenance Maintenance and Operations	Industrial Drive Facility	Funding for the operation and maintenan of the MaineDOT Industrial Drive Facility.	
021912.22 2022	Statewide	Inventory and Performance Measurement Maintenance and Operations	Weigh in Motion (WIM)	Weigh in Motion (WIM) data processing.	\$25,000
021912.23 2023	Statewide	Inventory and Performance Measurement Maintenance and Operations	Weigh in Motion (WIM)	Weigh in Motion (WIM) data processing.	\$25,000
021912.24 2024	Statewide	Inventory and Performance Measurement Maintenance and Operations	Weigh in Motion (WIM)	Weigh in Motion (WIM) data processing.	\$25,000
022523.00 2022	Statewide	Communication and Outreach Maintenance and Operations	Sign Package / Training	Regulatory and warning sign replacemen and training program.	t \$120,000

ID/Year	Municipality	Scope	Name	Description	Total Project Cost
022525.00 2022	Statewide	Communication and Outreach Maintenance and Operations	Safety Training	Municipal Safety Training ind Commercial Vehicle Driver T	
023072.22 2022	Statewide	Communication and Outreach Maintenance and Operations	Road Ranger	On-site technical assistance road maintenance, construct management of local roads.	
023072.23 2023	Statewide	Communication and Outreach Maintenance and Operations	Road Ranger	On-site technical assistance road maintenance, construct management of local roads.	
023072.24 2024	Statewide	Communication and Outreach Maintenance and Operations	Road Ranger	On-site technical assistance road maintenance, construct management of local roads.	-
023074.22 2022	Statewide	Communication and Outreach Maintenance and Operations	Bridge Ranger	On-site technical assistance spans and small structures.	on bridge minor \$50,000
023074.23 2023	Statewide	Communication and Outreach Maintenance and Operations	Bridge Ranger	On-site technical assistance spans and small structures.	on bridge minor \$50,000
023074.24 2024	Statewide	Communication and Outreach Maintenance and Operations	Bridge Ranger	On-site technical assistance spans and small structures.	on bridge minor \$50,000
023076.22 2022	Statewide	Communication and Outreach Maintenance and Operations	Traffic Ranger	Technical assistance to towr of traffic, signing, striping, AI traffic signals, school zones, etc.	DA compliance,
023076.23 2023	Statewide	Communication and Outreach Maintenance and Operations	Traffic Ranger	Technical assistance to towr of traffic, signing, striping, AI traffic signals, school zones, etc.	DA compliance,
023076.24 2024	Statewide	Communication and Outreach Maintenance and Operations	Traffic Ranger	Technical assistance to towr of traffic, signing, striping, AI traffic signals, school zones, etc.	DA compliance,

ID/Year	Municipality	Scope	Name	Description	Total Project Cost
023434.22 2022	1 - Southern Region	Maintenance Highways	Excavator Leasing	Leasing excavators to maintain and upg the drainage systems prior to paving.	rade \$100,000
023434.23 2023	1 - Southern Region	Maintenance Highways	Excavator Leasing	Leasing excavators to maintain and upg the drainage systems prior to paving.	rade \$100,000
023434.24 2024	1 - Southern Region	Maintenance Highways	Excavator Leasing	Leasing excavators to maintain and upg the drainage systems prior to paving.	rade \$100,000
023436.22 2022	2 - Mid-Coast Region	Maintenance Highways	Excavator Leasing	Leasing excavators to maintain and upg the drainage systems prior to paving.	rade \$100,000
023436.23 2023	2 - Mid-Coast Region	Maintenance Highways	Excavator Leasing	Leasing excavators to maintain and upg the drainage systems prior to paving.	rade \$100,000
023436.24 2024	2 - Mid-Coast Region	Maintenance Highways	Excavator Leasing	Leasing excavators to maintain and upg the drainage systems prior to paving.	rade \$100,000
023438.22 2022	3 - Western Region	Maintenance Highways	Excavator Leasing	Leasing excavators to maintain and upg the drainage systems prior to paving.	rade \$100,000
023438.23 2023	3 - Western Region	Maintenance Highways	Excavator Leasing	Leasing excavators to maintain and upg the drainage systems prior to paving.	rade \$100,000
023438.24 2024	3 - Western Region	Maintenance Highways	Excavator Leasing	Leasing excavators to maintain and upg the drainage systems prior to paving.	rade \$100,000
023440.22 2022	4 - Eastern Region	Maintenance Highways	Excavator Leasing	Leasing excavators to maintain and upg the drainage systems prior to paving.	rade \$100,000

ID/Year	Municipality	Scope	Name	Description	Total Project Cost
023440.23 2023	4 - Eastern Region	Maintenance Highways	Excavator Leasing	Leasing excavators to maint the drainage systems prior to	
023440.24 2024	4 - Eastern Region	Maintenance Highways	Excavator Leasing	Leasing excavators to maint the drainage systems prior to	
023442.22 2022	5 - Northern Region	Maintenance Highways	Excavator Leasing	Leasing excavators to maint the drainage systems prior to	
023442.23 2023	5 - Northern Region	Maintenance Highways	Excavator Leasing	Leasing excavators to maint the drainage systems prior to	
023442.24 2024	5 - Northern Region	Maintenance Highways	Excavator Leasing	Leasing excavators to maint the drainage systems prior to	
BR 23056 2022	Statewide	Department, Bureau and Office Administration	Dept. Operations	Bureau of Maintenance and Administration, Headquarter	
BR 23128 2023	Statewide	Department, Bureau and Office Administration	Dept. Operations	Bureau of Maintenance and Administration, Headquarter	
BR 23182 2024	Statewide	Department, Bureau and Office Administration	Dept. Operations	Bureau of Maintenance and Administration, Headquarter	
BR 23051 2022	Statewide	Department, Bureau and Office Administration	Dept. Operations	Bureau of Maintenance and Administration, Region 1.	Operations \$1,530,000
BR 23123 2023	Statewide	Department, Bureau and Office Administration	Dept. Operations	Bureau of Maintenance and Administration, Region 1.	Operations \$1,550,000

ID/Year	Municipality	Scope	Name	Description	Total Project Cost
BR 23177 2024	Statewide	Department, Bureau and Office Administration	Dept. Operations	Bureau of Maintenance and Operations Administration, Region 1.	\$1,580,000
BR 23052 2022	Statewide	Department, Bureau and Office Administration	Dept. Operations	Bureau of Maintenance and Operations Administration, Region 2.	\$2,000,000
BR 23124 2023	Statewide	Department, Bureau and Office Administration	Dept. Operations	Bureau of Maintenance and Operations Administration, Region 2.	\$2,050,000
BR 23178 2024	Statewide	Department, Bureau and Office Administration	Dept. Operations	Bureau of Maintenance and Operations Administration, Region 2.	\$2,080,000
BR 23053 2022	Statewide	Department, Bureau and Office Administration	Dept. Operations	Bureau of Maintenance and Operations Administration, Region 3.	\$1,330,000
BR 23125 2023	Statewide	Department, Bureau and Office Administration	Dept. Operations	Bureau of Maintenance and Operations Administration, Region 3.	\$1,350,000
BR 23179 2024	Statewide	Department, Bureau and Office Administration	Dept. Operations	Bureau of Maintenance and Operations Administration, Region 3.	\$1,380,000
BR 23054 2022	Statewide	Department, Bureau and Office Administration	Dept. Operations	Bureau of Maintenance and Operations Administration, Region 4.	\$1,550,000
BR 23126 2023	Statewide	Department, Bureau and Office Administration	Dept. Operations	Bureau of Maintenance and Operations Administration, Region 4.	\$1,580,000
BR 23180 2024	Statewide	Department, Bureau and Office Administration	Dept. Operations	Bureau of Maintenance and Operations Administration, Region 4.	\$1,600,000

ID/Year	Municipality	Scope	Name	Description	Total Project Cost
BR 23055 2022	Statewide	Department, Bureau and Office Administration	Dept. Operations	Bureau of Maintenance and Operations Administration, Region 5.	\$1,280,000
BR 23127 2023	Statewide	Department, Bureau and Office Administration	Dept. Operations	Bureau of Maintenance and Operations Administration, Region 5.	\$1,300,000
BR 23181 2024	Statewide	Department, Bureau and Office Administration	Dept. Operations	Bureau of Maintenance and Operations Administration, Region 5.	\$1,330,000
020831.22 2022	Statewide	Administration Capital Project Support	Data Collection Vehicle	Operating costs for the department's Da Collection Vehicle (ARAN).	ta \$300,000
020831.23 2023	Statewide	Administration Capital Project Support	Data Collection Vehicle	Operating costs for the department's Da Collection Vehicle (ARAN).	ta \$320,000
020831.24 2024	Statewide	Administration Capital Project Support	Data Collection Vehicle	Operating costs for the department's Da Collection Vehicle (ARAN).	ta \$320,000
022011.22 2022	Statewide	Work Program Management Capital Project Support	Materials Testing	Materials exploration and testing service and equipment.	es \$650,000
022011.23 2023	Statewide	Work Program Management Capital Project Support	Materials Testing	Materials exploration and testing service and equipment.	es \$675,000
022011.24 2024	Statewide	Work Program Management Capital Project Support	Materials Testing	Materials exploration and testing service and equipment.	es \$675,000
022012.22 2022	Statewide	Inventory and Performance Measurement Capital Project Support	Quality Assurance	Materials Quality Assurance Program ar project support.	nd \$1,800,000

ID/Year	Municipality	Scope	Name	Description	Total Project Cost
022012.23 2023	Statewide	Inventory and Performance Measurement Capital Project Support	Quality Assurance	Materials Quality Assurance Program and project support.	1 \$1,900,000
022012.24 2024	Statewide	Inventory and Performance Measurement Capital Project Support	Quality Assurance	Materials Quality Assurance Program and project support.	1 \$1,900,000
025025.22 2022	Statewide	Maintenance Highways	Various Locations	Improvements at MaineDOT Visitor Information Centers.	\$700,000
025025.23 2023	Statewide	Maintenance Highways	Various Locations	Improvements at MaineDOT Visitor Information Centers.	\$700,000
025025.24 2024	Statewide	Maintenance Highways	Various Locations	Improvements at MaineDOT Visitor Information Centers.	\$700,000
026582.00 2022	Statewide	Policy, Planning and Research Maintenance and Operations	MSFS Facilities/Boats	Ferry service operational review, including electric/hybrid propulsion opportunities.	\$150,000
022007.22 2022	Statewide	Administration Capital Project Support	Multimodal Engineering	Multimodal project engineering and development.	\$425,000
022007.23 2023	Statewide	Administration Capital Project Support	Multimodal Engineering	Multimodal project engineering and development.	\$425,000
022007.24 2024	Statewide	Administration Capital Project Support	Multimodal Engineering	Multimodal project engineering and development.	\$450,000
022008.22 2022	Statewide	Administration Capital Project Support	Multimodal Production	Multimodal design and construction progr management and support.	am \$800,000

ID/Year	Municipality	Scope	Name	Description To	otal Project Cost
022008.23 2023	Statewide	Administration Capital Project Support	Multimodal Production	Multimodal design and construction progra management and support.	m \$835,000
022008.24 2024	Statewide	Administration Capital Project Support	Multimodal Production	Multimodal design and construction progra management and support.	m \$835,000
024185.00 2023	Statewide	Highway System Operations Highways	Various Locations	Dedicated Short-Range Communications (DSRC), Road Weather Information Syster (RWIS), On-Board Units (OBUs), Automati Vehicle Location (AVL) and meteorological support for plow truck connections.	C \$575,000
024211.00 2022	Statewide	Highway System Operations Highways	Various Locations	New Road Weather Information System (RWIS) locations in all Interstate camps.	\$960,000
024239.00 2022	1 - Southern Region, 2 - Mid- Coast Region, 4 - Eastern Region	Highway System Operations Highways	Various Locations	Installation of three large permanent Changeable Message Signs (CMS) on Interstate 295 and Interstate 95 with Dedicated Short-Range Communications (DSRC), radar, and cameras.	\$1,060,000
024763.00 2023	Statewide	Highway System Operations Production Support and Administration	Various Locations	Permanent portable Changeable Message Signs (CMS) on key corridors: Route 201 Jackman-Bingham, Route 9 Calais-Brewer and Route 1A Ellsworth-Brewer.	
025325.00 2023	Statewide	Highway System Operations Highways	Interstate 95, Interstate 295	Camera Coverage in Bangor on Interstate and Falmouth to Freeport on Interstate 295	
002116.22 2022	Statewide	Policy, Planning and Research Planning and Research	Transportation System Planning	Develops long-range planning documents, administers planning and scoping studies, assigns cost shares through project agreements, and assists with state and federal policy work.	\$600,000
002116.23 2023	Statewide	Policy, Planning and Research Planning and Research	Transportation System Planning	Develops long-range planning documents, administers planning and scoping studies, assigns cost shares through project agreements, and assists with state and federal policy work.	\$625,000
002116.24 2024	Statewide	Policy, Planning and Research Planning and Research	Transportation System Planning	Develops long-range planning documents, administers planning and scoping studies, assigns cost shares through project agreements, and assists with state and federal policy work.	\$650,000

ID/Year	Municipality	Scope	Name	Description Total	l Project Cost
005692.22 2022	Statewide	Communication and Outreach Planning and Research	Statewide Planning and Outreach	Work includes Federally mandated statewide planning and customer outreach. Work also includes active transportation planning and RPO planning coordination.	\$725,000
005692.23 2023	Statewide	Communication and Outreach Planning and Research	Statewide Planning and Outreach	Work includes Federally mandated statewide planning and customer outreach. Work also includes active transportation planning and RPO planning coordination.	\$750,000
005692.24 2024	Statewide	Communication and Outreach Planning and Research	Statewide Planning and Outreach	Work includes Federally mandated statewide planning and customer outreach. Work also includes active transportation planning and RPO planning coordination.	\$775,000
009730.22 2022	Statewide	Administration Planning and Research	Planning Administration	Bureau of Planning management and support, including the development of required federal documents, the direction of planning activities statewide, support in the development of the Work Plan, and management and performance measurement of bureau staff.	\$490,000
009730.23 2023	Statewide	Administration Planning and Research	Planning Administration	Bureau of Planning management and support, including the development of required federal documents, the direction of planning activities statewide, support in the development of the Work Plan, and management and performance measurement of bureau staff.	\$510,000
009730.24 2024	Statewide	Administration Planning and Research	Planning Administration	Bureau of Planning management and support, including the development of required federal documents, the direction of planning activities statewide, support in the development of the Work Plan, and management and performance measurement of bureau staff.	\$530,000
009860.22 2022	Statewide	Work Program Management Planning and Research	Mobile Source Impact	Interagency transfer of funds to the Maine DEP's Air Bureau for federally required conformity and related analysis and reporting.	\$500,000
009860.23 2023	Statewide	Work Program Management Planning and Research	Mobile Source Impact	Interagency transfer of funds to the Maine DEP's Air Bureau for federally required conformity and related analysis and reporting.	\$500,000
009860.24 2024	Statewide	Work Program Management Planning and Research	Mobile Source Impact	Interagency transfer of funds to the Maine DEP's Air Bureau for federally required conformity and related analysis and reporting.	\$500,000
014847.22 2022	4 - Eastern Region	Policy, Planning and Research Planning and Research	HCPC RPO Support	Hancock County Planning Commission (HCPC) Regional Planning Organization support.	\$10,000

ID/Year	Municipality	Scope	Name	Description	Total Project Cost
014847.23 2023	4 - Eastern Region	Policy, Planning and Research Planning and Research	HCPC RPO Support	Hancock County Planning Commission (HCPC) Regional Planning Organization support.	\$10,000
014847.24 2024	4 - Eastern Region	Policy, Planning and Research Planning and Research	HCPC RPO Support	Hancock County Planning Commission (HCPC) Regional Planning Organization support.	\$10,000
014848.22 2022	2 - Mid-Coast Region	Policy, Planning and Research Planning and Research	KVCOG RPO Support	Kennebec Valley Council of Governmen (KVCOG) Regional Planning Organization support.	
014848.23 2023	2 - Mid-Coast Region	Policy, Planning and Research Planning and Research	KVCOG RPO Support	Kennebec Valley Council of Governmen (KVCOG) Regional Planning Organization support.	ts on \$12,500
014848.24 2024	2 - Mid-Coast Region	Policy, Planning and Research Planning and Research	KVCOG RPO Support	Kennebec Valley Council of Governmen (KVCOG) Regional Planning Organization support.	
014849.22 2022	2 - Mid-Coast Region	Policy, Planning and Research Planning and Research	LCPC RPO Support	Lincoln County Regional Planning Commission (LCRPC) Regional Plannin Organization support.	g \$7,500
014849.23 2023	2 - Mid-Coast Region	Policy, Planning and Research Planning and Research	LCPC RPO Support	Lincoln County Regional Planning Commission (LCRPC) Regional Plannin Organization support.	g \$7,500
014849.24 2024	2 - Mid-Coast Region	Policy, Planning and Research Planning and Research	LCPC RPO Support	Lincoln County Regional Planning Commission (LCRPC) Regional Plannin Organization support.	g \$7,500
014852.22 2022	5 - Northern Region	Policy, Planning and Research Planning and Research	NMDC RPO Support	Northern Maine Development Commissi (NMDC) Regional Planning Organization support.	
014852.23 2023	5 - Northern Region	Policy, Planning and Research Planning and Research	NMDC RPO Support	Northern Maine Development Commissi (NMDC) Regional Planning Organization support.	

ID/Year	Municipality	Scope	Name	Description To	tal Project Cost
014852.24 2024	Statewide	Policy, Planning and Research Planning and Research	NMDC RPO Support	Northern Maine Development Commission (NMDC) Regional Planning Organization support.	\$10,000
014855.22 2022	4 - Eastern Region	Policy, Planning and Research Planning and Research	WCCOG RPO Support	Washington County Council of Government (WCCOG) Regional Planning Organization support.	s \$7,500
014855.23 2023	4 - Eastern Region	Policy, Planning and Research Planning and Research	WCCOG RPO Support	Washington County Council of Government (WCCOG) Regional Planning Organization support.	s \$7,500
014855.24 2024	Statewide	Policy, Planning and Research Planning and Research	WCCOG RPO Support	Washington County Council of Government (WCCOG) Regional Planning Organization support.	s \$7,500
014856.22 2022	Statewide	Administration Planning and Research	Regional Planning	Regional multimodal transportation planning services consistent with current state and federal transportation laws with emphasis o municipal outreach.	
014856.23 2023	Statewide	Administration Planning and Research	Regional Planning	Regional multimodal transportation planning services consistent with current state and federal transportation laws with emphasis o municipal outreach.	
014856.24 2024	Statewide	Administration Planning and Research	Regional Planning	Regional multimodal transportation planning services consistent with current state and federal transportation laws with emphasis o municipal outreach.	
017582.22 2022	Statewide	Policy, Planning and Research Planning and Research	Planning Studies	Funding for the continued analysis of potential transportation solutions that promote economic development, leverage additional investment, and improve safety and mobility.	\$200,000
017582.23 2023	Statewide	Policy, Planning and Research Planning and Research	Planning Studies	Funding for the continued analysis of potential transportation solutions that promote economic development, leverage additional investment, and improve safety and mobility.	\$200,000
017582.24 2024	Statewide	Policy, Planning and Research Planning and Research	Planning Studies	Funding for the continued analysis of potential transportation solutions that promote economic development, leverage additional investment, and improve safety and mobility.	\$200,000

ID/Year	Municipality	Scope	Name	Description To	al Project Cost
018505.22 2022	Statewide	Policy, Planning and Research Planning and Research	Planning Partnership Initiative	Planning Partnership Initiative (PPI): This competitive program supports regional planning efforts through grants awarded on best-value basis.	a \$400,000
018505.23 2023	Statewide	Policy, Planning and Research Planning and Research	Planning Partnership Initiative	Planning Partnership Initiative (PPI): This competitive program supports regional planning efforts through grants awarded on best-value basis.	a \$400,000
018505.24 2024	Statewide	Policy, Planning and Research Planning and Research	Planning Partnership Initiative	Planning Partnership Initiative (PPI): This competitive program supports regional planning efforts through grants awarded on best-value basis.	a \$400,000
018522.22 2022	Statewide	Communication and Outreach Planning and Research	Bike/Ped Safety Program	Bicycle and Pedestrian Safety Education Program in schools and communities statewide, focuses on safety presentations and activities to improve safety behaviors to reduce injuries and crashes.	\$156,000
018522.23 2023	Statewide	Communication and Outreach Planning and Research	Bike/Ped Safety Program	Bicycle and Pedestrian Safety Education Program in schools and communities statewide, focuses on safety presentations and activities to improve safety behaviors to reduce injuries and crashes.	\$156,000
018522.24 2024	Statewide	Communication and Outreach Planning and Research	Bike/Ped Safety Program	Bicycle and Pedestrian Safety Education Program in schools and communities statewide, focuses on safety presentations and activities to improve safety behaviors to reduce injuries and crashes.	\$156,000
018535.22 2022	Statewide	Policy, Planning and Research Planning and Research	Aviation Program	Project management, resource allocation ar development of the department's Aviation Work Plan using asset management system and principles, production of the federally required Airport Capital Improvement Plan (ACIP) and other submittals.	
018535.23 2023	Statewide	Policy, Planning and Research Planning and Research	Aviation Program	Project management, resource allocation ar development of the department's Aviation Work Plan using asset management system and principles, production of the federally required Airport Capital Improvement Plan (ACIP) and other submittals.	
018535.24 2024	Statewide	Policy, Planning and Research Planning and Research	Aviation Program	Project management, resource allocation ar development of the department's Aviation Work Plan using asset management system and principles, production of the federally required Airport Capital Improvement Plan (ACIP) and other submittals.	
018717.03 2022	Statewide	Policy, Planning and Research Planning and Research	Aviation System Plan	Update to the Statewide Aviation System Plan that may result in safety and infrastructure improvements. AIP 3-23-000: 012-2021	3- \$797,000

ID/Year	Municipality	Scope	Name	Description To	tal Project Cost
018717.04 2023	Statewide	Policy, Planning and Research Planning and Research	Statewide Aviation System Plan	Update to the Statewide Pavement Condition Index Plan that may result in safety and infrastructure improvements.	91 \$412,000
018905.22 2022	Statewide	Administration Planning and Research	Freight Rail	State share of reimbursement of railroad rai crossing maintenance costs under 23 MRS/617§7231.	
018905.23 2023	Statewide	Administration Planning and Research	Freight Rail	State share of reimbursement of railroad railroad railrossing maintenance costs under 23 MRS/617§7231.	
018905.24 2024	Statewide	Administration Planning and Research	Freight Rail	State share of reimbursement of railroad railroad railrossing maintenance costs under 23 MRS/617§7231.	
020767.20 2022	Statewide	System Operations by Others Transit Service Area	Rural Transit Intercity	FTA Section 5311 - Intercity Capital / Operating - statewide transit agencies RURAL.	\$2,450,000
020767.21 2022	Statewide	System Operations by Others Transit Service Area	Rural Transit Intercity	FTA Section 5311 - Intercity Capital / Operating - statewide transit agencies RURAL.	\$2,450,000
020767.22 2024	Statewide	System Operations by Others Transit Service Area	Rural Transit Intercity	FTA Section 5311 - Intercity Capital / Operating - statewide transit agencies RURAL.	\$2,450,000
020793.22 2022	Statewide	System Operations by Others Transit Service Area	GO Maine	GO Maine Activities. A partnership with the Maine Turnpike Authority to provide statewide commuting options.	\$500,000
020793.23 2023	Statewide	System Operations by Others Transit Service Area	GO Maine	GO Maine Activities. A partnership with the Maine Turnpike Authority to provide statewide commuting options.	\$500,000
020793.24 2024	Statewide	System Operations by Others Transit Service Area	GO Maine	GO Maine Activities. A partnership with the Maine Turnpike Authority to provide statewide commuting options.	\$500,000

ID/Year	Municipality	Scope	Name	Description	Total Project Cost
020829.22 2022	Statewide	Administration Planning and Research	Mobility Engineering and Analysis Section	The Mobility Engineering and Analysis Section provides transportation travel information, analysis, and recommendat at different study levels.	tions \$800,000
020829.23 2023	Statewide	Administration Planning and Research	Mobility Engineering and Analysis Section	The Mobility Engineering and Analysis Section provides transportation travel information, analysis, and recommendar at different study levels.	tions \$800,000
020829.24 2024	Statewide	Administration Planning and Research	Mobility Engineering and Analysis Section	The Mobility Engineering and Analysis Section provides transportation travel information, analysis, and recommendat at different study levels.	tions \$800,000
022026.22 2022	Statewide	Administration Planning and Research	Office of Freight and Passenger Services	The Office of Freight and Passenger Services (OFPS) forms policy, programs projects that improve Maine's freight transportation network as a cohesive sy to provide more choices to shippers.	\$814,000
022026.23 2023	Statewide	Administration Planning and Research	Office of Freight and Passenger Services	The Office of Freight and Passenger Services (OFPS) forms policy, programs projects that improve Maine's freight transportation network as a cohesive sy to provide more choices to shippers.	\$814,000
022026.24 2024	Statewide	Administration Planning and Research	Office of Freight and Passenger Services	The Office of Freight and Passenger Services (OFPS) forms policy, programs projects that improve Maine's freight transportation network as a cohesive sy to provide more choices to shippers.	\$814,000
022046.22 2022	Statewide	System Operations by Others Transit Service Area	NNEPRA Operations	Northern New England Passenger Rail Authority operating assistance, SGR/CN FTA Transfer.	MAQ- \$13,000,000
022046.23 2023	Statewide	System Operations by Others Transit Service Area	NNEPRA Operations	Northern New England Passenger Rail Authority operating assistance, SGR/CN FTA Transfer.	MAQ- \$13,000,000
022046.24 2024	Statewide	System Operations by Others Transit Service Area	NNEPRA Operating	Northern New England Passenger Rail Authority operating assistance, SGR/CN FTA Transfer.	MAQ- \$13,000,000
022200.22 2022	Statewide	Communication and Outreach Planning and Research	Various Locations	Pedestrian safety outreach to targeted populations.	\$25,000

ID/Year	Municipality	Scope	Name	Description	Total Project Cost
022200.23 2023	Statewide	Communication and Outreach Planning and Research	Various Locations	Pedestrian safety outreach to targeted populations.	\$25,000
022200.24 2024	Statewide	Communication and Outreach Planning and Research	Various Locations	Pedestrian safety outreach to targeted populations.	\$25,000
022780.20 2022	Statewide	System Operations by Others Transit Service Area	Rural Transit RTAP	FTA Section 5311 for Rural Transit Assistance Program (RTAP) - statewide transit agencies RURAL.	\$162,000
022780.21 2022	Statewide	System Operations by Others Transit Service Area	Rural Transit RTAP	FTA Section 5311 for Rural Transit Assistance Program (RTAP) - statewide transit agencies RURAL.	\$162,000
022780.22 2024	Statewide	System Operations by Others Transit Service Area	Rural Transit RTAP	FTA Section 5311 for Rural Transit Assistance Program (RTAP) - statewide transit agencies RURAL.	\$160,000
023382.21 2022	Statewide	System Operations by Others Transit Service Area	Rural Transit Operations	Transit JARC Operating Assistance for Federal Transit Administration §5311 for statewide non-urbanized transit.	\$283,000
023382.22 2024	Statewide	System Operations by Others Transit Service Area	Rural Transit Operations	Transit JARC Operating Assistance for Federal Transit Administration §5311 for statewide non-urbanized transit, Fiscal Y 2022 (50/50).	ear \$283,000
023452.22 2022	Statewide	Policy, Planning and Research Planning and Research	Aviation Program	Insurance for Augusta State Airport and Deblois Airstrip.	\$4,000
023452.23 2023	Statewide	Policy, Planning and Research Planning and Research	Aviation Program	Insurance for Augusta State Airport and Deblois Airstrip.	\$4,000
023452.24 2024	Statewide	Policy, Planning and Research Planning and Research	Aviation Program	Insurance for Augusta State Airport and Deblois Airstrip.	\$4,000

ID/Year	Municipality	Scope	Name	Description T	otal Project Cost
023869.00 2022	Statewide	Policy, Planning and Research Planning and Research	Long-Range Plan	Coordination and development of MaineDOT's Long-Range Transportation Plan (LRTP).	\$344,000
024291.00 2022	Statewide	Work Program Management Planning and Research	Multimodal Investment	Resources to leverage investment and facilitate an opportune multimodal project.	\$1,300,000
024643.00 2022	Statewide	Policy, Planning and Research Planning and Research	I-95 Corridor Coalition Pilot	Planning activities and pilot deployments of a mileage-based user fee system with the 95 States.	
024651.00 2022	Statewide	System Operations by Others Transit Service Area	Rural Transit Operations	Transit Operating Assistance for Federal Transit Administration § 5311 for statewid non-urbanized transit. Monhegan Boat Lines, Grant ME-2020-027	e \$40,000
024671.00 2022	Statewide	System Operations by Others Transit Service Area	Rural Transit Administration	FTA Section 5311 Statewide Administration	on. \$450,000
024673.00 2024	Statewide	System Operations by Others Transit Service Area	Rural Transit Operations	Transit Operating Assistance for Federal Transit Administration §5311 for statewide non-urbanized transit.	\$8,260,000
024677.00 2024	Statewide	System Operations by Others Transit Service Area	Rural Transit Administration	Transit Administrative Assistance for Fede Transit Administration §5311 for statewide non-urbanized transit.	
024679.00 2024	Statewide	System Operations by Others Transit Service Area	Rural Transit Administration	FTA Section 5311 Statewide Administration	on. \$500,000
024681.00 2022	Statewide	System Operations by Others Transit Service Area	Statewide Transit Administration	FTA Section 5310 Statewide Administration	on. \$75,000
024683.00 2023	Statewide	System Operations by Others Transit Service Area	Urban Transit Planning	Federal Transit Administration §5304 for statewide urban transit planning, Fiscal Ye 2022 (80/20).	ear \$156,000

ID/Year	Municipality	Scope	Name	Description To	otal Project Cost
024705.00 2024	Statewide	System Operations by Others Transit Service Area	Urban Transit Planning	Federal Transit Administration § 5304 for statewide urban transit planning, (80/20).	\$163,000
024711.00 2023	Statewide	System Operations by Others Transit Service Area	Rural Transit Administration	FTA Section 5310 Statewide Administration	n. \$76,000
024749.00 2022	Statewide	System Operations by Others Transit Service Area	Urban Transit Planning	Federal Transit Administration §5304 for statewide urban transit planning, Fiscal Ye 2021 (80/20).	ar \$164,000
024843.08 2022	Statewide	System Operations by Others Transit Service Area	Rural Transit Operations	Transit Operating Assistance for Federal Transit Administration § 5311 Rural Progra FTA American Rescue Plan funds.	m, \$7,590,000
024843.09 2022	Statewide	System Operations by Others Transit Service Area	Rural Transit RTAP	Transit RTAP Assistance for Federal Trans Administration § 5311 Rural Program, FTA American Rescue Plan funds.	
024843.10 2022	Statewide	System Operations by Others Transit Service Area	Rural Transit Intercity Operations	Transit Intercity Operating Assistance for Federal Transit Administration § 5311 Rura Program, FTA American Rescue Plan fund	
024843.16 2022	Statewide	System Operations by Others Transit Service Area	Rural Transit Operations	Transit Operating Assistance from Federal Transit Administration § 5310 - Enhanced Mobility of Seniors and Individuals with Disabilities. ARP – Rural apportionment.	\$122,000
024843.17 2022	Statewide	System Operations by Others Transit Service Area	Urban Transit Operating	Transit Operating Assistance from Federal Transit Administration § 5310 - Enhanced Mobility of Seniors and Individuals with Disabilities. ARP – Small urban apportionment.	\$52,000
024859.22 2022	Statewide	Information Technology Support Planning and Research	Data Subscription	Streetlight data subscription.	\$251,000
024859.23 2023	Statewide	Information Technology Support Planning and Research	Data Subscription	Streetlight data subscription.	\$251,000

ID/Year	Municipality	Scope	Name	Description 1	Total Project Cost
024859.24 2024	Statewide	Information Technology Support Planning and Research	Data Subscription	Streetlight data subscription.	\$251,000
025231.00 2023	Statewide	System Operations by Others Transit Service Area	Rural Transit Admin/ Operations	Transit Administrative and Operating Assistance for Federal Transit Administra §5311 for non-urbanized transit. Regional Transportation Program (RTP).	
025241.00 2023	Statewide	System Operations by Others Transit Service Area	Rural Transit Admin/ Operations	Transit Administrative and Operating Assistance for Federal Transit Administra §5311 for non-urbanized transit. Casco Ballsland Transit District (CBITD).	
025575.00 2024	Statewide	System Operations by Others Transit Service Area	Statewide Transit Administration	FTA Section 5310 Statewide Administration	on. \$77,000
025583.00 2024	1 - Southern Region	System Operations by Others Transit Service Area	Urban Transit Operating	FTA Section 5307 for Operating Assistance Portland Transit Agencies.	ce - \$10,100,000
025591.00 2024	4 - Eastern Region	System Operations by Others Transit Service Area	Urban Transit Operating	FTA Section 5307 for Operating Assistance Community Connector.	ce - \$1,620,000
025609.00 2024	1 - Southern Region	Policy, Planning and Research Planning and Research	Urban Transit Planning	Androscoggin Transportation Resource Center (ATRC), Federal Transit Administration § 5303 for metropolitan planning Fiscal Year 2024. Funds are transferred to FHWA.	\$100,000
025701.00 2022	Statewide	Policy, Planning and Research Planning and Research	Highway-Rail Grade Crossing Action Plan	State Highway-Rail Grade Crossing Actio Plan.	n \$130,000
025703.00 2022	Statewide	Policy, Planning and Research Planning and Research	Statewide Strategic Transit Plan	Update to the Statewide Strategic Transit Plan.	\$200,000
025789.00 2022	Statewide	Policy, Planning and Research Planning and Research	Statewide Active Transportation Plan	Development of a Statewide Active Transportation Plan.	\$245,000

ID/Year	Municipality	Scope	Name	Description Tot	al Project Cost
025793.00 2022	Statewide	Work Program Management Planning and Research	Public Transportation Emission Reduction Strategy	An effort to evaluate public transportation facilities to determine the upgrades needed to support electric vehicles. Evaluations will include a cost benefit analysis to aid future decisions to modernize and to accommodate electric vehicles.	\$502,000 e
025957.00 2022	Statewide	Policy, Planning and Research Planning and Research	Economic Evaluation Study	Economic Evaluation Study for commuter and passenger train between Portland and Lewiston/Auburn.	\$200,000
026015.00 2022	Statewide	Policy, Planning and Research Planning and Research	Transit Propensity Study	Transit Propensity Study for communities between Portland and Bangor to assess demand and viability for new or enhanced transit service including passenger.	\$200,000
026041.00 2024	Statewide	Policy, Planning and Research Planning and Research	Future Planning Needs	Discretionary funding to address planning needs in urbanized areas.	\$2,300,000
022001.22 2022	Statewide	Administration Capital Project Support	Project Development	Capital project development and production.	\$535,000
022001.23 2023	Statewide	Administration Capital Project Support	Project Development	Capital project development and production.	\$550,000
022001.24 2024	Statewide	Administration Capital Project Support	Project Development	Capital project development and production.	\$550,000
018099.22 2022	Statewide	Inventory and Performance Measurement Capital Project Support	Data Collection	Existing condition data collection and processing.	\$100,000
018099.23 2023	Statewide	Inventory and Performance Measurement Capital Project Support	Data Collection	Existing condition data collection and processing.	\$100,000
018099.24 2024	Statewide	Inventory and Performance Measurement Capital Project Support	Data Collection	Existing condition data collection and processing.	\$100,000

ID/Year	Municipality	Scope	Name	Description	Total Project Cost
022005.22 2022	Statewide	Administration Capital Project Support	Property Acquisition	Property management and acquisition.	\$950,000
022005.23 2023	Statewide	Administration Capital Project Support	Property Acquisition	Property management and acquisition.	\$985,000
022005.24 2024	Statewide	Administration Capital Project Support	Property Acquisition	Property management and acquisition.	\$985,000
022006.22 2022	Statewide	Work Program Management Capital Project Support	Survey	Survey project support and equipment.	\$1,730,000
022006.23 2023	Statewide	Work Program Management Capital Project Support	Survey	Survey project support and equipment.	\$1,800,000
022006.24 2024	Statewide	Work Program Management Capital Project Support	Survey	Survey project support and equipment.	\$1,800,000
022198.22 2022	Statewide	Work Program Management Capital Project Support	Survey Equipment	Software upgrades and purchase of survequipment.	ey \$300,000
022198.23 2023	Statewide	Work Program Management Capital Project Support	Survey Equipment	Software upgrades and purchase of survequipment.	ey \$300,000
022198.24 2024	Statewide	Work Program Management Capital Project Support	Survey Equipment	Software upgrades and purchase of survequipment.	ey \$300,000
002118.22 2022	Statewide	Administration Info. Systems Management	Highway Management	Management of MaineDOT Highway Ass Management System, including inventory highway data collection, asset priorities, customer service levels, performance reporting, and prioritization/ scoping of pavement preservation candidates.	

ID/Year	Municipality	Scope	Name	Description To	tal Project Cost
002118.23 2023	Statewide	Administration Info. Systems Management	Highway Management	Management of MaineDOT Highway Asset Management System, including inventory, highway data collection, asset priorities, customer service levels, performance reporting, and prioritization/ scoping of pavement preservation candidates.	\$590,000
002118.24 2024	Statewide	Administration Info. Systems Management	Highway Management	Management of MaineDOT Highway Asset Management System, including inventory, highway data collection, asset priorities, customer service levels, performance reporting, and prioritization/ scoping of pavement preservation candidates.	\$590,000
004777.22 2022	Statewide	Policy, Planning and Research Info. Systems Management	Program Development Division	Work includes resource allocation and development of the department's Work Plar using asset management systems and principles, production of the federally required STIP and other submittals.) \$718,000
004777.23 2023	Statewide	Policy, Planning and Research Info. Systems Management	Program Development Division	Work includes resource allocation and development of the department's Work Plar using asset management systems and principles, production of the federally required STIP and other submittals.	n \$745,000
004777.24 2024	Statewide	Policy, Planning and Research Info. Systems Management	Program Development Division	Work includes resource allocation and development of the department's Work Plar using asset management systems and principles, production of the federally required STIP and other submittals.	n \$775,000
006309.22 2022	Statewide	Administration Info. Systems Management	GIS Management	Application development and user support of the department's Geographical Information Systems.	of \$983,000
006309.23 2023	Statewide	Administration Info. Systems Management	GIS Management	Application development and user support of the department's Geographical Information Systems.	of \$1,010,000
006309.24 2024	Statewide	Administration Info. Systems Management	GIS Management	Application development and user support of the department's Geographical Information Systems.	of \$1,030,000
022032.22 2022	Statewide	Administration Info. Systems Management	Information Technology Expenditures	Office of Information Technology charges incurred in the support, development and maintenance of MaineDOT's information technology systems.	\$13,300,000
022032.23 2023	Statewide	Administration Info. Systems Management	Information Technology Expenditures	Office of Information Technology charges incurred in the support, development and maintenance of MaineDOT's information technology systems.	\$13,500,000

ID/Year	Municipality	Scope	Name	Description To	otal Project Cost
022032.24 2024	Statewide	Administration Info. Systems Management	Information Technology Expenditures	Office of Information Technology charges incurred in the support, development and maintenance of MaineDOT's information technology systems.	\$13,500,000
022033.22 2022	Statewide	Inventory and Performance Measurement Info. Systems Management	Information Development	To provide ongoing process review and appropriate management tools to increase department efficiency, effectiveness and transparency to the public.	\$880,000
022033.23 2023	Statewide	Inventory and Performance Measurement Info. Systems Management	Information Development	To provide ongoing process review and appropriate management tools to increase department efficiency, effectiveness and transparency to the public.	\$880,000
022033.24 2024	Statewide	Inventory and Performance Measurement Info. Systems Management	Information Development	To provide ongoing process review and appropriate management tools to increase department efficiency, effectiveness and transparency to the public.	\$880,000
022160.22 2022	Statewide	Work Program Management Info. Systems Management	Mapping Data	To provide funding for the acquisition and management of remotely-sensed geospatic data. This data is for Departmental mappin services, to update/enhance inventory data and ultimately support Departmental plann and decision-making.	ng \$125,000
022160.23 2023	Statewide	Work Program Management Info. Systems Management	Mapping Data	To provide funding for the acquisition and management of remotely-sensed geospatia data. This data is for Departmental mappin services, to update/enhance inventory data and ultimately support Departmental plann and decision-making.	ng \$125,000
022160.24 2024	Statewide	Work Program Management Info. Systems Management	Mapping Data	To provide funding for the acquisition and management of remotely-sensed geospatic data. This data is for Departmental mapping services, to update/enhance inventory data and ultimately support Departmental plannand decision-making.	ng \$125,000
024000.22 2022	Statewide	Work Program Management Info. Systems Management	Bridge Management	Management of MaineDOT Bridge Asset Management System, including inventory, bridge data collection, asset priorities, customer service levels, performance reporting, and prioritization / scoping.	\$480,000
024000.23 2023	Statewide	Work Program Management Info. Systems Management	Bridge Management	Management of MaineDOT Bridge Asset Management System, including inventory, bridge data collection, asset priorities, customer service levels, performance reporting, and prioritization / scoping.	\$500,000
024000.24 2024	Statewide	Work Program Management Info. Systems Management	Bridge Management	Management of MaineDOT Bridge Asset Management System, including inventory, bridge data collection, asset priorities, customer service levels, performance reporting, and prioritization / scoping.	\$500,000

ID/Year	Municipality	Scope	Name	Description	Total Project Cost
025085.00 2022	Statewide	Inventory and Performance Measurement Info. Systems Management	Rockland Branch Rail Line	Various rail bridges along the Rockland Branch Rail Line.	\$150,000
026588.00 2022	Statewide	Work Program Management Info. Systems Management	Straight-Line Diagram Tool	Identify and address gaps in the information currently available to DOT personnel inwith scoping preservation projects by fundeveloping the straight-line diagram too	olved rther \$125,000
009001.22 2022	Statewide	Inventory and Performance Measurement	Crash Records	Collecting and categorizing crash record analysis in targeting safety improvemen	
009001.23 2023	Statewide	Inventory and Performance Measurement	Crash Records	Collecting and categorizing crash record analysis in targeting safety improvemen	
009001.24 2024	Statewide	Inventory and Performance Measurement	Crash Records	Collecting and categorizing crash record analysis in targeting safety improvemen	ds for ts. \$414,000
021800.00 2022	Statewide	Communication and Outreach	Defensive Driving Training	Municipal defensive driving training.	\$15,000
022025.22 2022	Statewide	Administration	Safety Office	Oversight, evaluation and enhancement transportation safety operations and improvements statewide.	of \$645,000
022025.23 2023	Statewide	Administration	Safety Office	Oversight, evaluation and enhancement transportation safety operations and improvements statewide.	of \$645,000
022025.24 2024	Statewide	Administration	Safety Office	Oversight, evaluation and enhancement transportation safety operations and improvements statewide.	of \$645,000
022152.22 2022	Statewide	Work Program Management	ADA Improvements	Funding to upgrade critical ADA deficier in priority areas.	ncies \$500,000

ID/Year	Municipality	Scope	Name	Description	Γotal Project Cost
022152.23 2023	Statewide	Work Program Management	ADA Improvements	Funding to upgrade critical ADA deficience in priority areas.	ies \$500,000
022152.24 2024	Statewide	Work Program Management	ADA Improvements	Funding to upgrade critical ADA deficience in priority areas.	ies \$500,000
022994.00 2022	Statewide	Communication and Outreach	Transportation Safety Coalition	Maine Transportation Safety Coalition.	\$4,000
BR 23067 2022	Statewide	Custodial Maintenance	Various Locations	Statewide Integrated Vegetation Control.	\$5,110,000
BR 23139 2023	Statewide	Custodial Maintenance	Various Locations	Statewide Integrated Vegetation Control.	\$5,220,000
BR 23193 2024	Statewide	Custodial Maintenance	Various Locations	Statewide Integrated Vegetation Control.	\$5,320,000
BR 23040 2022	Statewide	System Operations	Various Locations	Statewide Intelligent Transportation Syste (ITS) Device Maintenance.	em \$475,000
BR 23112 2023	Statewide	System Operations	Various Locations	Statewide Intelligent Transportation Syste (ITS) Device Maintenance.	em \$500,000
BR 23166 2024	Statewide	System Operations	Various Locations	Statewide Intelligent Transportation Syste (ITS) Device Maintenance.	em \$525,000
BR 23028 2022	Statewide	Custodial Maintenance	Various Locations	Statewide bridge cleaning, washing and sealing.	\$2,130,000

ID/Year	Municipality	Scope	Name	Description	Total Project Cost
BR 23100 2023	Statewide	Custodial Maintenance	Various Locations	Statewide bridge cleaning, washing and sealing.	\$2,170,000
BR 23154 2024	Statewide	Custodial Maintenance	Various Locations	Statewide bridge cleaning, washing and sealing.	\$2,250,000
BR 23029 2022	Statewide	Bridge and Structural Maintenance	Various Locations	Statewide bridge work and improvemen	ts. \$3,900,000
BR 23101 2023	Statewide	Bridge and Structural Maintenance	Various Locations	Statewide bridge work and improvemen	ts. \$10,700,000
BR 23155 2024	Statewide	Bridge and Structural Maintenance	Various Locations	Statewide bridge work and improvemen	ts. \$10,900,000
BR 23030 2022	Statewide	Department Building and Lot Maintenance	Dept. Operations	Statewide building and lot maintenance	\$9,900,000
BR 23102 2023	Statewide	Department Building and Lot Maintenance	Dept. Operations	Statewide building and lot maintenance	\$10,200,000
BR 23156 2024	Statewide	Department Building and Lot Maintenance	Dept. Operations	Statewide building and lot maintenance	\$10,600,000
BR 23031 2022	Statewide	Drainage Maintenance	Various Locations	Statewide catch basin and culvert clean	ing. \$1,420,000
BR 23103 2023	Statewide	Drainage Maintenance	Various Locations	Statewide catch basin and culvert clean	ing. \$1,450,000

ID/Year	Municipality	Scope	Name	Description	Total Project Cost
BR 23157 2024	Statewide	Drainage Maintenance	Various Locations	Statewide catch basin and culvert cleaning	g. \$1,480,000
BR 23033 2022	Statewide	Crew Operations	Dept. Operations	Statewide crew supervision and management.	\$7,100,000
BR 23105 2023	Statewide	Crew Operations	Dept. Operations	Statewide crew supervision and management.	\$7,250,000
BR 23159 2024	Statewide	Crew Operations	Dept. Operations	Statewide crew supervision and management.	\$7,400,000
BR 23035 2022	Statewide	Drainage Maintenance	Various Locations	Statewide drainage maintenance and improvements.	\$8,500,000
BR 23107 2023	Statewide	Drainage Maintenance	Various Locations	Statewide drainage maintenance and improvements.	\$20,900,000
BR 23161 2024	Statewide	Drainage Maintenance	Various Locations	Statewide drainage maintenance and improvements.	\$21,500,000
BR 23038 2022	Statewide	Crew Operations	Dept. Operations	Statewide equipment service, repair and associated fleet costs.	\$10,600,000
BR 23110 2023	Statewide	Crew Operations	Dept. Operations	Statewide equipment service, repair and associated fleet costs.	\$10,700,000
BR 23164 2024	Statewide	Crew Operations	Dept. Operations	Statewide equipment service, repair and associated fleet costs.	\$10,800,000

ID/Year	Municipality	Scope	Name	Description	Total Project Cost
BR 23039 2022	Statewide	Operational and Safety Maintenance	Various Locations	Statewide guardrail installation and maintenance.	\$2,600,000
BR 23111 2023	Statewide	Operational and Safety Maintenance	Various Locations	Statewide guardrail installation and maintenance.	\$2,650,000
BR 23165 2024	Statewide	Operational and Safety Maintenance	Various Locations	Statewide guardrail installation and maintenance.	\$2,700,000
BR 23046 2022	Statewide	Custodial Maintenance	Various Locations	Statewide highway patrolling and ir	specting. \$2,800,000
BR 23118 2023	Statewide	Custodial Maintenance	Various Locations	Statewide highway patrolling and ir	specting. \$2,900,000
BR 23172 2024	Statewide	Custodial Maintenance	Various Locations	Statewide highway patrolling and ir	specting. \$3,000,000
BR 23041 2022	Statewide	Infrastructure Inspection and Inventory	Dept. Operations	Statewide infrastructure inspections inventory.	s and \$1,500,000
BR 23113 2023	Statewide	Infrastructure Inspection and Inventory	Dept. Operations	Statewide infrastructure inspections inventory.	s and \$1,700,000
BR 23167 2024	Statewide	Infrastructure Inspection and Inventory	Dept. Operations	Statewide infrastructure inspections inventory.	s and \$1,950,000
BR 23042 2022	Statewide	Custodial Maintenance	Various Locations	Statewide litter and debris removal.	\$600,000

ID/Year	Municipality	Scope	Name	Description	Total Project Cost
BR 23114 2023	Statewide	Custodial Maintenance	Various Locations	Statewide litter and debris removal.	\$625,000
BR 23168 2024	Statewide	Custodial Maintenance	Various Locations	Statewide litter and debris removal.	\$650,000
BR 23043 2022	Statewide	Crew Operations	Dept. Operations	Statewide material processing and transp	ort. \$1,450,000
BR 23115 2023	Statewide	Crew Operations	Dept. Operations	Statewide material processing and transp	ort. \$1,500,000
BR 23169 2024	Statewide	Crew Operations	Dept. Operations	Statewide material processing and transp	ort. \$1,550,000
BR 23044 2022	Statewide	System Operations	Various Locations	Statewide movable bridge operations.	\$1,680,000
BR 23116 2023	Statewide	System Operations	Various Locations	Statewide movable bridge operations.	\$1,700,000
BR 23170 2024	Statewide	System Operations	Various Locations	Statewide movable bridge operations.	\$1,730,000
BR 23045 2022	Statewide	Custodial Maintenance	Various Locations	Statewide mowing.	\$1,350,000
BR 23117 2023	Statewide	Custodial Maintenance	Various Locations	Statewide mowing.	\$1,400,000

ID/Year	Municipality	Scope	Name	Description	Total Project Cost
BR 23171 2024	Statewide	Custodial Maintenance	Various Locations	Statewide mowing.	\$1,450,000
BR 23047 2022	Statewide	Surface and Base Maintenance	Various Locations	Statewide pavement maintenar	nce and repair. \$7,100,000
BR 23119 2023	Statewide	Surface and Base Maintenance	Various Locations	Statewide pavement maintenar	nce and repair. \$7,250,000
BR 23173 2024	Statewide	Surface and Base Maintenance	Various Locations	Statewide pavement maintenar	nce and repair. \$7,400,000
BR 23048 2022	Statewide	System Operations	Various Locations	Statewide permitting.	\$1,000,000
BR 23120 2023	Statewide	System Operations	Various Locations	Statewide permitting.	\$1,050,000
BR 23174 2024	Statewide	System Operations	Various Locations	Statewide permitting.	\$1,100,000
BR 23050 2022	Statewide	Custodial Maintenance	Various Locations	Statewide railroad maintenance	e. \$425,000
BR 23122 2023	Statewide	Custodial Maintenance	Various Locations	Statewide railroad maintenance	e. \$450,000
BR 23176 2024	Statewide	Custodial Maintenance	Various Locations	Statewide railroad maintenance	e. \$475,000

ID/Year	Municipality	Scope	Name	Description	Total Project Cost
BR 23058 2022	Statewide	Custodial Maintenance	Various Locations	Statewide rest area maintenance.	\$650,000
BR 23130 2023	Statewide	Custodial Maintenance	Various Locations	Statewide rest area maintenance.	\$700,000
BR 23184 2024	Statewide	Custodial Maintenance	Various Locations	Statewide rest area maintenance.	\$750,000
BR 23060 2022	Statewide	Surface and Base Maintenance	Various Locations	Statewide roadway shoulder and base maintenance.	\$1,880,000
BR 23132 2023	Statewide	Surface and Base Maintenance	Various Locations	Statewide roadway shoulder and base maintenance.	\$1,900,000
BR 23186 2024	Statewide	Surface and Base Maintenance	Various Locations	Statewide roadway shoulder and base maintenance.	\$1,930,000
BR 23059 2022	Statewide	Surface and Base Maintenance	Various Locations	Statewide shoulder grading.	\$665,000
BR 23131 2023	Statewide	Surface and Base Maintenance	Various Locations	Statewide shoulder grading.	\$700,000
BR 23185 2024	Statewide	Surface and Base Maintenance	Various Locations	Statewide shoulder grading.	\$725,000
BR 23061 2022	Statewide	Operational and Safety Maintenance	Various Locations	Statewide sign maintenance.	\$2,250,000

ID/Year	Municipality	Scope	Name	Description	Total Project Cost
BR 23133 2023	Statewide	Operational and Safety Maintenance	Various Locations	Statewide sign maintenance.	\$2,300,000
BR 23187 2024	Statewide	Operational and Safety Maintenance	Various Locations	Statewide sign maintenance.	\$2,350,000
BR 23063 2022	Statewide	Winter Maintenance	Various Locations	Statewide snow and ice control.	\$46,000,000
BR 23135 2023	Statewide	Winter Maintenance	Various Locations	Statewide snow and ice control.	\$46,300,000
BR 23189 2024	Statewide	Winter Maintenance	Various Locations	Statewide snow and ice control.	\$46,900,000
BR 23064 2022	Statewide	Custodial Maintenance	Various Locations	Statewide sweeping.	\$1,910,000
BR 23136 2023	Statewide	Custodial Maintenance	Various Locations	Statewide sweeping.	\$1,950,000
BR 23190 2024	Statewide	Custodial Maintenance	Various Locations	Statewide sweeping.	\$1,990,000
BR 23065 2022	Statewide	System Operations	Various Locations	Statewide traffic engineering and suppor	t. \$1,650,000
BR 23137 2023	Statewide	System Operations	Various Locations	Statewide traffic engineering and suppor	t. \$1,680,000

ID/Year	Municipality	Scope	Name	Description	Total Project Cost
BR 23191 2024	Statewide	System Operations	Various Locations	Statewide traffic engineering and support	· \$1,720,000
BR 23066 2022	Statewide	Operational and Safety Maintenance	Various Locations	Statewide traffic signal and highway lighti maintenance.	ng \$1,500,000
BR 23138 2023	Statewide	Operational and Safety Maintenance	Various Locations	Statewide traffic signal and highway lighti maintenance.	ng \$1,580,000
BR 23192 2024	Statewide	Operational and Safety Maintenance	Various Locations	Statewide traffic signal and highway lighti maintenance.	ng \$1,650,000
BR 23057 2022	Statewide	System Operations	Various Locations	Statewide transportation system emerger response.	ncy \$950,000
BR 23129 2023	Statewide	System Operations	Various Locations	Statewide transportation system emerger response.	ncy \$975,000
BR 23183 2024	Statewide	System Operations	Various Locations	Statewide transportation system emerger response.	ncy \$1,000,000
008993.22 2022	Statewide	Inventory and Performance Measurement Maintenance and Operations	Traffic Volume Counts	Statewide traffic volume counts for monitoring traffic growth, meeting FHWA reporting requirements, and providing detailed information for Legislative and Department analysis.	\$1,150,000
008993.23 2023	Statewide	Inventory and Performance Measurement Maintenance and Operations	Traffic Volume Counts	Statewide traffic volume counts for monitoring traffic growth, meeting FHWA reporting requirements, and providing detailed information for Legislative and Department analysis.	\$970,000
008993.24 2024	Statewide	Inventory and Performance Measurement Maintenance and Operations	Traffic Volume Counts	Statewide traffic volume counts for monitoring traffic growth, meeting FHWA reporting requirements, and providing detailed information for Legislative and Department analysis.	\$970,000

ID/Year	Municipality	Scope	Name	Description To	otal Project Cost
008995.22 2022	Statewide	Inventory and Performance Measurement Maintenance and Operations	Vehicle Classification	Manual collection of vehicle size and weight classification data for highway and bridge design.	nt \$125,000
008995.23 2023	Statewide	Inventory and Performance Measurement Maintenance and Operations	Vehicle Classification	Manual collection of vehicle size and weight classification data for highway and bridge design.	nt \$130,000
008995.24 2024	Statewide	Inventory and Performance Measurement Maintenance and Operations	Vehicle Classification	Manual collection of vehicle size and weight classification data for highway and bridge design.	nt \$130,000
008998.22 2022	Statewide	Inventory and Performance Measurement Maintenance and Operations	Vehicle Size and Weight Characteristics	Operation and analysis of vehicle weigh-in motion devices used in highway and bridge design.	
008998.23 2023	Statewide	Inventory and Performance Measurement Maintenance and Operations	Vehicle Size and Weight Characteristics	Operation and analysis of vehicle weigh-in motion devices used in highway and bridge design.	
008998.24 2024	Statewide	Inventory and Performance Measurement Maintenance and Operations	Vehicle Size and Weight Characteristics	Operation and analysis of vehicle weigh in motion devices used in highway and bridge design.	
008999.22 2022	Statewide	Inventory and Performance Measurement Maintenance and Operations	Traffic Studies	Collection of data from origin and destination and other traffic studies for use in improvin highway system efficiency.	
008999.23 2023	Statewide	Inventory and Performance Measurement Maintenance and Operations	Traffic Studies	Collection of data from origin and destination and other traffic studies for use in improvin highway system efficiency.	
008999.24 2024	Statewide	Inventory and Performance Measurement Maintenance and Operations	Traffic Studies	Collection of data from origin and destination and other traffic studies for use in improvin highway system efficiency.	
022034.22 2022	Statewide	Highway System Operations Highways	ITS Field Devices	Operation of Intelligent Transportation Systems (ITS) field devices. These system will help drivers avoid hazards and manage congestion.	

ID/Year	Municipality	Scope	Name	Description Tota	Project Cost
022034.23 2023	Statewide	Highway System Operations Highways	ITS Field Devices	Operation of Intelligent Transportation Systems (ITS) field devices. These systems will help drivers avoid hazards and manage congestion.	\$1,000,000
022034.24 2024	Statewide	Highway System Operations Highways	ITS Field Devices	Operation of Intelligent Transportation Systems (ITS) field devices. These systems will help drivers avoid hazards and manage congestion.	\$1,000,000
022037.22 2022	Statewide	Administration Maintenance and Operations	ATMS/TIS Operations	Operations for Advanced Traffic Management System (ATMS) and Traveler Information System (TIS).	\$650,000
022037.23 2023	Statewide	Administration Maintenance and Operations	ATMS/TIS Operations	Operations for Advanced Traffic Management System (ATMS) and Traveler Information System (TIS).	\$650,000
022037.24 2024	Statewide	Administration Maintenance and Operations	ATMS/TIS Operations	Operations for Advanced Traffic Management System (ATMS) and Traveler Information System (TIS).	\$700,000
023332.00 2022	Statewide	Highway System Operations Highways	Strategic Highway Research Program	STIC funding for Strategic Highway Research Program (SHRP2) Traffic Incident Management (TIM) Training.	\$21,000
023767.02 2022	Statewide	Highway System Operations Highways	Variable Speed Signs	Variable speed limit signs.	\$119,000
024185.01 2022	Statewide	Policy, Planning and Research Maintenance and Operations	Various Locations	Feasibility/scoping study on the use of Dedicated Short-Range Communications (DSRC), Road Weather Information System (RWIS), On-Board Units (OBUs), Automatic Vehicle Location (AVL) and meteorological support for plow truck connections.	\$100,000
024187.00 2022	Statewide	Highway System Operations Highways	Interstate 295	Intelligent Transportation System (ITS) fiber/cameras/queue detection.	\$2,500,000
024545.00 2022	Statewide	Highway System Operations Highways	STIC Grant	STIC Grant to fund one year of intelligent traffic signal split monitoring post-processing in the municipalities of South Portland, Ellsworth, Kennebunk and Wells, to aid in the development of split monitoring performance measures and guidelines.	\$25,000

ID/Year	Municipality	Scope	Name	Description	Γotal Project Cost
024761.00 2022	Statewide	Highway System Operations Highways	Automated Traffic Signal Performance Measures	Automated Traffic Signal Performance Measures (ATSPM) and the connection of existing signal locations.	f \$100,000
024765.00 2022	Statewide	Highway System Operations Production Support and Administration	ITS Studies/Data Analysis	Network-wide customizable road-network performance visualization tool for multiple MaineDOT user groups.	
025279.00 2022	Statewide	Highway System Operations Highways	Data Analysis	Purchase of Probe data for MaineDOT.	\$350,000
025323.00 2022	Statewide	Highway System Operations Highways	Grant Match	AID Demo Grant State Match - ATMS ES Integration/Crowdsource. This project is c partially funded for construction and is contingent upon a successful competitive grant application.	only \$200,000
025327.00 2022	Statewide	Highway System Operations Highways	Interstate 95	Replacement of Changeable Message Si	gn. \$300,000
025891.24 2024	Statewide	Highway System Operations Highways	Various Locations	Traffic Incident Management Operations.	\$400,000
025893.24 2024	Statewide	Highway System Operations Highways	Various Locations	Automated Traffic Signal Performance Measures.	\$250,000
026029.00 2024	Statewide	Highway System Operations Highways	Small Portable CMS	Small Portable CMS Procurement for TIM Deployment.	l"S \$130,000
026031.00 2024	Statewide	Highway System Operations Highways	Drone Procurement	Drone Procurement for Sheriff Departmen	nts. \$180,000
026132.00 2024	Statewide	Highway System Operations Highways	Various Locations	Dynamic Over Height detection for low bridges.	\$120,000

ID/Year	Municipality	Scope	Name	Description	Total Project Cost
026136.00 2024	Statewide	Highway System Operations Highways	Various Locations	Permanent Changeable Message Sign (CMS) off interstate.	\$1,000,000
026140.00 2024	Statewide	Highway System Operations Highways	Various Locations	Road Weather Information System (RWIS	S). \$1,200,000
026142.00 2024	Statewide	Highway System Operations Highways	Various Locations	Probe data for Intelligent Transportation System (ITS) devices.	\$350,000
002134.22 2022	Statewide	Policy, Planning and Research	Research Administration	Administration and management of the federally mandated research program.	\$175,000
002134.23 2023	Statewide	Policy, Planning and Research	Research Administration	Administration and management of the federally mandated research program.	\$175,000
002134.24 2024	Statewide	Policy, Planning and Research	Research Administration	Administration and management of the federally mandated research program.	\$175,000
007115.22 2022	Statewide	Highway System Operations Highways	Post - Construction Evaluation	Work includes evaluation of projects to identify efficiencies and increase the cost effectiveness of future projects.	\$65,000
007115.23 2023	Statewide	Highway System Operations Highways	Post - Construction Evaluation	Work includes evaluation of projects to identify efficiencies and increase the cost effectiveness of future projects.	\$65,000
007115.24 2024	Statewide	Highway System Operations Highways	Post - Construction Evaluation	Work includes evaluation of projects to identify efficiencies and increase the cost effectiveness of future projects.	\$65,000
007519.22 2022	Statewide	Policy, Planning and Research	New Product Evaluation	Evaluate new products to identify efficien and increase cost effectiveness.	cies \$120,000

ID/Year	Municipality	Scope	Name	Description T	otal Project Cost
007519.23 2023	Statewide	Policy, Planning and Research	New Product Evaluation	Evaluate new products to identify efficienc and increase cost effectiveness.	ies \$120,000
007519.24 2024	Statewide	Policy, Planning and Research	New Product Evaluation	Evaluate new products to identify efficienc and increase cost effectiveness.	ies \$120,000
008958.22 2022	Statewide	Policy, Planning and Research	Problem Solving	Projects established to address research needs, such as: conducting synthesis of the state of the practice, collecting and analyzifield data and longer-term performance evaluation.	
008958.23 2023	Statewide	Policy, Planning and Research	Problem Solving	Projects established to address research needs, such as: conducting synthesis of th state of the practice, collecting and analyzifield data and longer-term performance evaluation.	
008958.24 2024	Statewide	Policy, Planning and Research	Problem Solving	Projects established to address research needs, such as: conducting synthesis of th state of the practice, collecting and analyzifield data and longer-term performance evaluation.	
020822.22 2022	Statewide	Administration	AASHTO Technical Services	Annual contributions to the AASHTO Technical Services Program for initiatives such as pavement and bridge preservation technical transfer, new product evaluation, material standards development and sustainable transportation technical assistance.	
020822.23 2023	Statewide	Administration	AASHTO Technical Services	Annual contributions to the AASHTO Technical Services Program for initiatives such as pavement and bridge preservation technical transfer, new product evaluation, material standards development and sustainable transportation technical assistance.	
020822.24 2024	Statewide	Administration	AASHTO Technical Services	Annual contributions to the AASHTO Technical Services Program for initiatives such as pavement and bridge preservation technical transfer, new product evaluation, material standards development and sustainable transportation technical assistance.	
022028.22 2022	Statewide	Policy, Planning and Research	Research Initiative	Surface Transportation Research: Anticipated funding for future federally mandated research initiatives.	\$175,000
022028.23 2023	Statewide	Policy, Planning and Research	Research Initiative	Surface Transportation Research: Anticipated funding for future federally mandated research initiatives.	\$175,000

ID/Year	Municipality	Scope	Name	Description	Total Project Cost
022028.24 2024	Statewide	Policy, Planning and Research	Research Initiative	Surface Transportation Research: Anticipated funding for future federally mandated research initiatives.	\$175,000
024815.00 2022	Statewide	Policy, Planning and Research	DNA Testing Protocol	Identification of aquatic species of intere and development of a DNA testing proto	
025851.22 2022	Statewide	Policy, Planning and Research	Research and Pilot Projects	Innovation Program management	\$150,000
025851.23 2023	Statewide	Policy, Planning and Research	Research and Pilot Projects	Innovation Program management.	\$150,000
025851.24 2024	Statewide	Policy, Planning and Research	Research and Pilot Projects	Innovation Program management.	\$150,000

Municipal Index

Municipality	County Tab
Abbot	Piscataquis
Acton	York
Adamstown Twp	Oxford
Addison	Washington
Albany Twp	Oxford
Albion	Kennebec
Alder Stream Twp	Franklin
Alexander	Washington
Alfred	York
Allagash	Aroostook
Alna	Lincoln
Alton	Penobscot
Amherst	Hancock
Amity	Aroostook
Andover	Oxford
Andover North Surplus	Oxford
Andover West Surplus Twp	Oxford
Anson	Somerset
Appleton	Knox
Argyle Twp	Penobscot
Arrowsic	Sagadahoc
Arundel	York
Ashland	Aroostook
Athens	Somerset
Atkinson	Piscataquis
Auburn	Androscoggin
Augusta	Kennebec
Aurora	Hancock
Avon	Franklin
Baileyville	Washington
Baldwin	Cumberland
Bancroft	Aroostook
Bangor	Penobscot
Bar Harbor	Hancock
Baring Plt	Washington
Barnard Twp	Piscataquis
Batchelders Grant Twp	Oxford
Bath	Sagadahoc

Municipality	County Tab
Beals	Washington
Beaver Cove	Piscataquis
Beddington	Washington
Belfast	Waldo
Belgrade	Kennebec
Belmont	Waldo
Benedicta Twp	Aroostook
Benton	Kennebec
Berry Twp	Washington
Berwick	York
Bethel	Oxford
Biddeford	York
Big Lake Twp	Washington
Big Moose Twp	Piscataquis
Bingham	Somerset
Blaine	Aroostook
Blanchard Twp	Piscataquis
Blue Hill	Hancock
Boothbay	Lincoln
Boothbay Harbor	Lincoln
Bowdoin	Sagadahoc
Bowdoinham	Sagadahoc
Bowerbank	Piscataquis
Bradford	Penobscot
Bradley	Penobscot
Bremen	Lincoln
Brewer	Penobscot
Bridgewater	Aroostook
Bridgton	Cumberland
Brighton Plt	Somerset
Bristol	Lincoln
Brooklin	Hancock
Brooks	Waldo
Brooksville	Hancock
Brookton Twp	Washington
Brownfield	Oxford
Brownville	Piscataquis
Brunswick	Cumberland

Municipality	County Tab
Buckfield	Oxford
Bucksport	Hancock
Burlington	Penobscot
Burnham	Waldo
Buxton	York
Byron	Oxford
C Surplus	Oxford
Calais	Washington
Cambridge	Somerset
Camden	Knox
Canaan	Somerset
Canton	Oxford
Cape Elizabeth	Cumberland
Caratunk	Somerset
Caribou	Aroostook
Carmel	Penobscot
Carrabassett Valley	Franklin
Carroll Plt	Penobscot
Carrying Place Town Twp	Somerset
Carrying Place Twp	Somerset
Carthage	Franklin
Cary Plt	Aroostook
Casco	Cumberland
Castine	Hancock
Castle Hill	Aroostook
Caswell	Aroostook
Cathance Twp	Washington
Centerville Twp	Washington
Chain of Ponds Twp	Franklin
Chapman	Aroostook
Charleston	Penobscot
Charlotte	Washington
Chebeague Island	Cumberland
Chelsea	Kennebec
Cherryfield	Washington
Chester	Penobscot
Chesterville	Franklin
Chesuncook Twp	Piscataquis
China	Kennebec
Clifton	Penobscot
Clinton	Kennebec

Municipality	County Tab
Coburn Gore	Franklin
Codyville Plt	Washington
Columbia	Washington
Columbia Falls	Washington
Concord Twp	Somerset
Connor Twp	Aroostook
Cooper	Washington
Coplin Plt	Franklin
Corinna	Penobscot
Corinth	Penobscot
Cornish	York
Cornville	Somerset
Cove Point Twp	Piscataquis
Cranberry Isles	Hancock
Crawford	Washington
Cross Lake Twp	Aroostook
Crystal	Aroostook
Cumberland	Cumberland
Cushing	Knox
Cutler	Washington
Cyr Plt	Aroostook
Dallas Plt	Franklin
Damariscotta	Lincoln
Danforth	Washington
Day Block Twp	Washington
Dayton	York
Dead River Twp	Somerset
Deblois	Washington
Dedham	Hancock
Deer Isle	Hancock
Denmark	Oxford
Dennistown Plt	Somerset
Dennysville	Washington
Detroit	Somerset
Devereaux Twp	Washington
Dexter	Penobscot
Dixfield	Oxford
Dixmont	Penobscot
Dover-Foxcroft	Piscataquis
Dresden	Lincoln
Drew Plt	Penobscot

Municipality	County Tab
East Millinocket	Penobscot
East Moxie Twp	Somerset
Eastbrook	Hancock
Easton	Aroostook
Eastport	Washington
Durham	Androscoggin
Dyer Brook	Aroostook
E Twp	Aroostook
Eagle Lake	Aroostook
East Machias	Washington
Ebeemee Twp	Piscataquis
Eddington	Penobscot
Edgecomb	Lincoln
Edinburg	Penobscot
Edmunds Twp	Washington
Eliot	York
Elliottsville Twp	Piscataquis
Ellsworth	Hancock
Embden	Somerset
Enfield	Penobscot
Etna	Penobscot
Eustis	Franklin
Exeter	Penobscot
Fairfield	Somerset
Falmouth	Cumberland
Farmingdale	Kennebec
Farmington	Franklin
Fayette	Kennebec
Fletchers Landing Twp	Hancock
Forest City Twp	Washington
Forest Twp	Washington
Forkstown Twp	Aroostook
Fort Fairfield	Aroostook
Fort Kent	Aroostook
Frankfort	Waldo
Franklin	Hancock
Freedom	Waldo
Freeman Twp	Franklin
Freeport	Cumberland
Frenchboro	Hancock
Frenchtown Twp	Piscataquis
·	· · · · · · · · · · · · · · · · · · ·

Municipality	County Tab
Frenchville	Aroostook
Friendship	Knox
Frye Island	Cumberland
Fryeburg	Oxford
Gardiner	Kennebec
Garfield Plt	Aroostook
Garland	Penobscot
Georgetown	Sagadahoc
Gilead	Oxford
Glenburn	Penobscot
Glenwood Plt	Aroostook
Gorham	Cumberland
Gouldsboro	Hancock
Grafton Twp	Oxford
Grand Falls Twp	Penobscot
Grand Isle	Aroostook
Grand Lake Stream Plt	Washington
Gray	Cumberland
Great Pond	Hancock
Greenbush	Penobscot
Greene	Androscoggin
Greenfield Twp	Penobscot
Greenlaw Chopping Twp	Washington
Greenville	Piscataquis
Greenwood	Oxford
Grindstone Twp	Penobscot
Guilford	Piscataquis
Hallowell	Kennebec
Hamlin	Aroostook
Hammond	Aroostook
Hampden	Penobscot
Hancock	Hancock
Hanover	Oxford
Harfords Point Twp	Piscataquis
Harmony	Somerset
Harpswell	Cumberland
Harrington	Washington
Harrison	Cumberland
Hartford	Oxford
Hartland	Somerset
Haynesville	Aroostook

Municipality	County Tab
Hebron	Oxford
Hermon	Penobscot
Hersey	Aroostook
Herseytown Twp	Penobscot
Hibberts Gore	Lincoln
Highland Plt	Somerset
Hiram	Oxford
Hodgdon	Aroostook
Holden	Penobscot
Hollis	York
Норе	Knox
Houlton	Aroostook
Howland	Penobscot
Hudson	Penobscot
Indian Island	Penobscot
Indian Twp Res	Washington
Industry	Franklin
Island Falls	Aroostook
Isle au Haut	Knox
Islesboro	Waldo
Jackman	Somerset
Jackson	Waldo
Jay	Franklin
Jefferson	Lincoln
Jim Pond Twp	Franklin
Johnson Mountain Twp	Somerset
Jonesboro	Washington
Jonesport	Washington
Katahdin Iron Works Twp	Piscataquis
Kenduskeag	Penobscot
Kennebunk	York
Kennebunkport	York
Kingfield	Franklin
Kingman Twp	Penobscot
Kingsbury Plt	Piscataquis
Kittery	York
Knox	Waldo
Kossuth Twp	Washington
Lagrange	Penobscot
Lake View Plt	Piscataquis

Municipality	County Tab
Lakeville	Penobscot
Lambert Lake Twp	Washington
Lamoine	Hancock
Lang Twp	Franklin
Lebanon	York
Lee	Penobscot
Leeds	Androscoggin
Levant	Penobscot
Lewiston	Androscoggin
Lexington Twp	Somerset
Liberty	Waldo
Lily Bay Twp	Piscataquis
Limerick	York
Limestone	Aroostook
Limington	York
Lincoln	Penobscot
Lincoln Plt	Oxford
Lincolnville	Waldo
Linneus	Aroostook
Lisbon	Androscoggin
Litchfield	Kennebec
Littleton	Aroostook
Livermore	Androscoggin
Livermore Falls	Androscoggin
Long A Twp	Penobscot
Long Island	Cumberland
Long Pond Twp	Somerset
Lovell	Oxford
Lowell	Penobscot
Lower Cupsuptic Twp	Oxford
Lubec	Washington
Ludlow	Aroostook
Lyman	York
Machias	Washington
Machiasport	Washington
Macwahoc Plt	Aroostook
Madawaska	Aroostook
Madawaska Lake Twp	Aroostook
Madison	Somerset
Madrid Twp	Franklin

Municipality	County Tab
Magalloway Plt	Oxford
Manchester	Kennebec
Mapleton	Aroostook
Mariaville	Hancock
Marion Twp	Washington
Mars Hill	Aroostook
Marshfield	Washington
Masardis	Aroostook
Mason Twp	Oxford
Matinicus Isle Plt	Knox
Mattamiscontis Twp	Penobscot
Mattawamkeag	Penobscot
Maxfield	Penobscot
Mayfield Twp	Somerset
Mechanic Falls	Androscoggin
Meddybemps	Washington
Medford	Piscataquis
Medway	Penobscot
Mercer	Somerset
Merrill	Aroostook
Mexico	Oxford
Milbridge	Washington
Milford	Penobscot
Millinocket	Penobscot
Milo	Piscataquis
Milton Twp	Oxford
Minot	Androscoggin
Misery Gore Twp	Somerset
Molunkus Twp	Aroostook
Monhegan Island Plt	Lincoln
Monmouth	Kennebec
Monroe	Waldo
Monson	Piscataquis
Monticello	Aroostook
Montville	Waldo
Moose River	Somerset
Moosehead Junction Twp	Piscataquis
Moro Plt	Aroostook
Morrill	Waldo
Moscow	Somerset
Mount Chase	Penobscot

Municipality	County Tab
Mount Desert	Hancock
Mount Katahdin Twp	Piscataquis
Mount Vernon	Kennebec
Moxie Gore	Somerset
Naples	Cumberland
Nashville Plt	Aroostook
Nesourdnahunk Twp	Piscataquis
New Canada	Aroostook
New Gloucester	Cumberland
New Limerick	Aroostook
New Portland	Somerset
New Sharon	Franklin
New Sweden	Aroostook
New Vineyard	Franklin
Newburgh	Penobscot
Newcastle	Lincoln
Newfield	York
Newport	Penobscot
Newry	Oxford
Nobleboro	Lincoln
Norridgewock	Somerset
North Berwick	York
North Haven	Knox
North Yarmouth	Cumberland
N. Yarmouth Academy Grant Twp	Aroostook
Northfield	Washington
Northport	Waldo
Norway	Oxford
Oakfield	Aroostook
Oakland	Kennebec
Ogunquit	York
Old Orchard Beach	York
Old Town	Penobscot
Orient	Aroostook
Orland	Hancock
Orneville Twp	Piscataquis
Orono	Penobscot
Orrington	Penobscot
Osborn	Hancock
Otis	Hancock
Otisfield	Oxford

Municipality	County Tab
Owls Head	Knox
Oxbow Plt	Aroostook
Oxford	Oxford
Palermo	Waldo
Palmyra	Somerset
Paris	Oxford
Parkman	Piscataquis
Parlin Pond Twp	Somerset
Parsonsfield	York
Passadumkeag	Penobscot
Patten	Penobscot
Pembroke	Washington
Penobscot	Hancock
Perham	Aroostook
Perkins Twp	Franklin
Perry	Washington
Peru	Oxford
Phillips	Franklin
Phippsburg	Sagadahoc
Pittsfield	Somerset
Pittston	Kennebec
Pleasant Point	Washington
Pleasant Ridge Plt	Somerset
Plymouth	Penobscot
Poland	Androscoggin
Portage Lake	Aroostook
Porter	Oxford
Portland	Cumberland
Pownal	Cumberland
Prentiss Twp T7 R3 NBPP	Penobscot
Presque Isle	Aroostook
Princeton	Washington
Prospect	Waldo
Randolph	Kennebec
Rangeley	Franklin
Rangeley Plt	Franklin
Raymond	Cumberland
Readfield	Kennebec
Reed Plt	Aroostook
Richmond	Sagadahoc
Riley Twp	Oxford

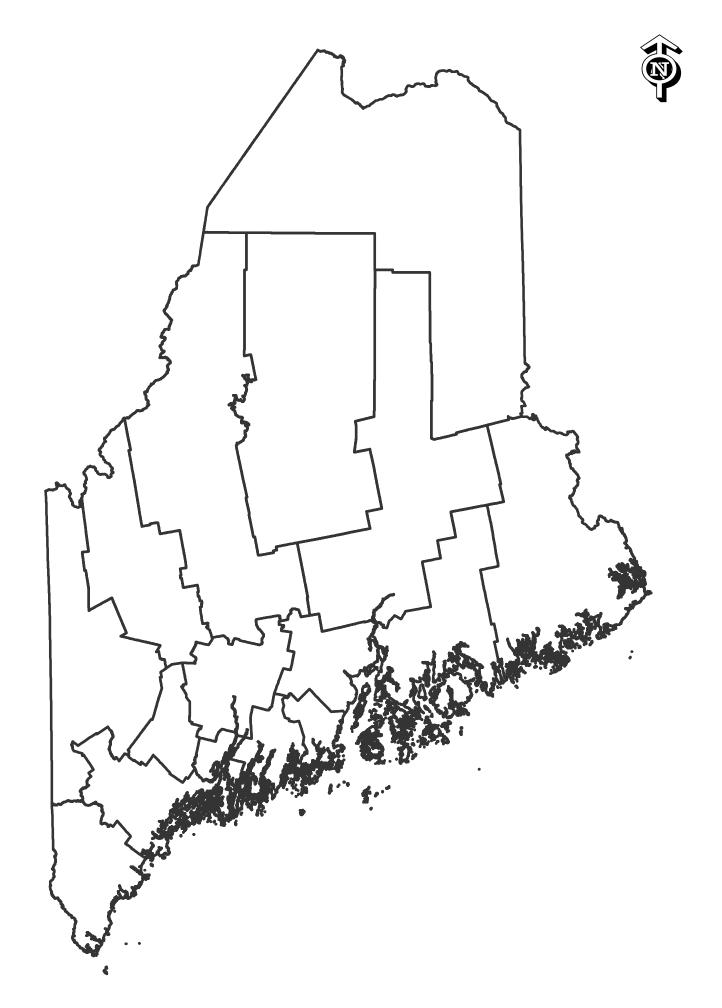
Municipality	County Tab
Ripley	Somerset
Robbinston	Washington
Rockland	Knox
Rockport	Knox
Rockwood Strip T1 R1 NBKP	Somerset
Rome	Kennebec
Roque Bluffs	Washington
Roxbury	Oxford
Rumford	Oxford
Sabattus	Androscoggin
Saco	York
Sagadahoc County Island	Sagadahoc
Saint Agatha	Aroostook
Saint Albans	Somerset
Saint Francis	Aroostook
Saint George	Knox
Saint John Plt	Aroostook
Salem Twp	Franklin
Sandwich Academy Grant Twp	Somerset
Sandy Bay Twp	Somerset
Sandy River Plt	Franklin
Sanford	York
Sangerville	Piscataquis
Sapling Twp	Somerset
Scarborough	Cumberland
Searsmont	Waldo
Searsport	Waldo
Sebago	Cumberland
Sebec	Piscataquis
Seboeis Plt	Penobscot
Sedgwick	Hancock
Shapleigh	York
Sherman	Aroostook
Shirley	Piscataquis
Sidney	Kennebec
Silver Ridge Twp	Aroostook
Skowhegan	Somerset
Smithfield	Somerset
Smyrna	Aroostook
Soldiertown Twp T2 R7 WELS	Penobscot
Solon	Somerset

Municipality	County Tab
Somerville	Lincoln
Sorrento	Hancock
South Berwick	York
South Bristol	Lincoln
South Portland	Cumberland
South Thomaston	Knox
Southport	Lincoln
Southwest Harbor	Hancock
Springfield	Penobscot
Stacyville	Penobscot
Standish	Cumberland
Starks	Somerset
Stetson	Penobscot
Steuben	Washington
Stockholm	Aroostook
Stockton Springs	Waldo
Stoneham	Oxford
Stonington	Hancock
Stow	Oxford
Strong	Franklin
Sullivan	Hancock
Summit Twp	Penobscot
Sumner	Oxford
Surry	Hancock
Swans Island	Hancock
Swanville	Waldo
Sweden	Oxford
T1 R13 WELS	Piscataquis
T1 R5 WELS	Aroostook
T1 R6 WELS	Penobscot
T1 R8 WELS	Penobscot
T1 R9 WELS	Piscataquis
T10 SD	Hancock
T11 R4 WELS	Aroostook
T14 R6 WELS	Aroostook
T15 R6 WELS	Aroostook
T17 R3 WELS	Aroostook
T17 R4 WELS	Aroostook
T18 MD BPP	Washington
T2 R10 WELS	Piscataquis

Municipality	County Tab
T2 R8 NWP	Penobscot
T2 R9 NWP	Penobscot
T2 R9 WELS	Piscataquis
T22 MD	Hancock
T24 MD BPP	Washington
T26 ED BPP	Washington
T28 MD	Hancock
T3 Indian Purchase Twp	Penobscot
T3 ND	Hancock
T3 R10 WELS	Piscataquis
T3 R4 BKP WKR	Somerset
T30 MD BPP	Washington
T32 MD	Hancock
T4 Indian Purchase Twp	Penobscot
T4 R10 WELS	Piscataquis
T4 R11 WELS	Piscataquis
T4 R13 WELS	Piscataquis
T4 R9 NWP	Piscataquis
T5 R11 WELS	Piscataquis
T5 R7 WELS	Penobscot
T5 R8 WELS	Penobscot
T5 R9 WELS	Piscataquis
T6 R6 WELS	Penobscot
T6 R7 WELS	Penobscot
T6 R8 WELS	Penobscot
T7 R5 WELS	Aroostook
T7 SD	Hancock
T8 R3 NBPP	Washington
T8 R4 NBPP	Washington
T8 R5 WELS	Aroostook
T9 R5 WELS	Aroostook
T9 SD	Hancock
TA R2 WELS	Aroostook
TA R7 WELS	Penobscot
Talmadge	Washington
Taunton & Raynham Academy	
Grant	Somerset
TD R2 WELS	Aroostook
Temple	Franklin
The Forks Plt	Somerset
Thomaston	Knox

Municipality	County Tab
Thorndike	Waldo
Tomhegan Twp	Somerset
Topsfield	Washington
Topsham	Sagadahoc
Township 6 North of Weld	Franklin
Township C	Oxford
Township D	Franklin
Township E	Franklin
Tremont	Hancock
Trenton	Hancock
Trescott Twp	Washington
Trout Brook Twp	Piscataquis
Troy	Waldo
Turner	Androscoggin
Union	Knox
Unity	Waldo
Unity Twp	Kennebec
Upper Molunkus Twp	Aroostook
Upton	Oxford
Van Buren	Aroostook
Vanceboro	Washington
Vassalboro	Kennebec
Veazie	Penobscot
Verona Island	Hancock
Vienna	Kennebec
Vinalhaven	Knox
Wade	Aroostook
Waite	Washington
Waldo	Waldo
Waldoboro	Lincoln
Wales	Androscoggin
Wallagrass	Aroostook
Waltham	Hancock
Warren	Knox
Washburn	Aroostook
Washington	Knox
Washington Twp	Franklin
Waterboro	York
Waterford	Oxford
Waterville	Kennebec
Wayne	Kennebec
Webster Plt	Penobscot

Municipality	County Tab
Weld	Franklin
Wellington	Piscataquis
Wells	York
Wesley	Washington
West Bath	Sagadahoc
West Forks Plt	Somerset
West Gardiner	Kennebec
West Paris	Oxford
Westbrook	Cumberland
Westfield	Aroostook
Westmanland	Aroostook
Weston	Aroostook
Westport Island	Lincoln
Whitefield	Lincoln
Whiting	Washington
Whitneyville	Washington
Williamsburg Twp	Piscataquis
Willimantic	Piscataquis
Wilton	Franklin
Windham	Cumberland
Windsor	Kennebec
Winn	Penobscot
Winslow	Kennebec
Winter Harbor	Hancock
Winterport	Waldo
Winterville Plt	Aroostook
Winthrop	Kennebec
Wiscasset	Lincoln
Woodland	Aroostook
Woodstock	Oxford
Woodville	Penobscot
Woolwich	Sagadahoc
Wyman Twp	Franklin
Yarmouth	Cumberland
York	York



WORK PLAN TERMS AND DEFINITIONS

ACIP: Airport Capital Improvement Plan.

ADA or Americans with Disabilities Act: The Americans with Disabilities Act prohibits discrimination and ensures equal opportunity for persons with disabilities in employment, government services, public accommodations, commercial facilities and transportation.

Administration: The ongoing functions that support MaineDOT programs and projects, including department-wide financial and administrative services, financial administration for federal programs, human resources, legal services, operation of the Executive Office, geographic information systems, performance measurement and accountability, the Freight and Business Services Office, the Business and Community Relations Office and engineering oversight.

AID Demo or Accelerated Innovation Deployment Demonstration: The AID Demonstration program provides funding as an incentive to accelerate the use of innovation in highway transportation projects.

Airport Master Plan: An Airport Master Plan is a comprehensive study of an airport that describes short-, medium- and long- term development plans to meet future aviation demand.

American Rescue Plan Act (ARPA) Statewide Planning, Research, and Networks grant: Economic adjustment assistance grants provided by the Economic Development Administration (EDA).

Apron: The area of an airport intended to accommodate the loading and unloading of passengers and cargo, and the refueling, servicing and parking of aircraft.

Asset Location Management: Managing transportation asset data, coordinating data between systems, analyzing data and work-reporting, and producing reports, maps and data files.

Asset Name: Names the publicly owned or publicly used facility or program on which work is to occur.

Aviation: Includes crack-sealing to preserve airport runway pavement.

Avigation Easement: Avigation easement is an easement or right in the airspace above or in the vicinity of a particular property. It includes the right to create such noise or other effects as may result from the lawful operation of aircraft in such airspace and the right to remove any

obstructions to such overflight. This in effect prevents the landowners near airports from building above a set height or requires the trimming of trees.

AVL or Automatic Vehicle Location: Automatic Vehicle Location is a means of determining the location of a vehicle and transmitting that information to a receiver, allowing transit agencies to determine location of buses, wait times and other information.

ATCMTD or Advanced Transportation and Congestion Management Technologies

Deployment Grant: The FAST Act established the Advanced Transportation and Congestion

Management Technologies Deployment Program to make competitive grants for the

development of model deployment sites for large scale installation and operation of advanced

transportation technologies to improve safety, efficiency, system performance, and infrastructure
return on investment.

ATSPM or Automated Traffic Signal Performance Measures: Automated Traffic Signal Performance Measures (ATSPMs), included in the <u>Every Day Counts 4</u> technology initiative, is defined as a suite of performance measures, data collection and data analysis tools to support objectives and performance based approaches to traffic signal operations, maintenance, management and design to improve the safety, mobility and efficiency of signalized intersections for all users.

Bicycle- Pedestrian: Improve transportation and safety, encourage healthful activities, and promote economic development, while improving the livability and vitality of local communities.

BIG or Boating Infrastructure Grants: Boating Infrastructure Grants is a program of the U.S. Fish and Wildlife Service to support boating infrastructure.

BPI or Business Partnership Initiative: Provides state funding to match private and municipal investment in highway improvements performed to facilitate economic development.

BR: Bureau Request for Maintenance and Operations.

Bridge: A span length of at least 20 feet, in accordance with federal law.

Bridge and Structural Maintenance: Investments to prevent or repair routine problems, and to extend the useful life of bridges until capital funding becomes available.

Bridge Deck: The portion of the bridge that provides direct support for vehicular and pedestrian traffic.

Bridge Preservation: Bridge-strengthening and other bridge improvements on state-owned bridges.

Bridge Scour Countermeasures: Techniques employed to mitigate the effects of sediment scour and other hydraulic stress on bridge structures.

Bridge Substructure: The parts of a bridge that are below the bottom of the girders. Pilings, shafts, spread footings and columns may be part of the substructure.

Bridge Superstructure: The parts of a bridge that are above the bottom of the girders. Girders, bridge deck and bridge railing are parts of the superstructure.

BUILD: Better Utilizing Investments to Leverage Development. FHWA Discretionary Grant program providing funding for investments in surface transportation infrastructure with a significant impact in their local or regional communities.

Building and Lot Maintenance: Supports maintenance of over 600 buildings and more than 100 building lots, as well as maintenance of ancillary lot structures.

CADD: Computer Aided Design and Drafting.

Catch Basin: A reservoir for collecting surface drainage or runoff.

CBITD: Casco Bay Island Transit District. The ferry system that serves Portland and nearby islands in Casco Bay.

CE or Construction Engineering: The supervision and inspection of construction activities.

CHBP: Competitive Highway Bridge Program. FHWA Discretionary Grant program providing funding for highway bridge replacement or rehabilitation projects on public roads that demonstrate cost savings by bundling at least two highway bridge projects into a single contract.

Chip Sealing: Consists of a layer of asphalt binder that is overlaid by a layer of embedded aggregate that furnishes, among other things, protection to the asphalt layer from tire damage and macrotexture that creates a skid-resistant surface.

CIPR or Cold in Place Recycling: The process of removing a portion of the pavement surface, processing it to a uniform particle size, and mixing with emulsion and Portland cement in a continuous portable operation to create a recycled pavement layer.

CMAQ or Congestion Mitigation for Air Quality: A source of Federal-aid funding for transportation improvements designed to improve air quality and mitigate congestion.

CMQ, CMQR: Central Maine and Quebec Railway.

CMS: Changeable Message Signs.

Cold Storage Building: A building facility used to store salt and sand materials for use in maintaining a roadway facility in winter.

Communications and Outreach: This program includes the Local Transportation Assistance Program, work zone-safety and bicycle-pedestrian safety education, and audio-visual and other creative services.

CON: Construction phase of project work.

Contract Administration: Costs related to developing and administering contracts.

CPR or Cyclical Pavement Resurfacing: The application of a 3/4" overlay used to preserve lower priority roads that are considered "built".

Crack Sealing: Roadway or runway surface crack sealing treatments, to prevent surface damage from freeze thaw cycles.

Crew Operations: Crew management and planning, and overall work preparation activities. Equipment transport and certain repairs also fall into this category.

CRISI: Consolidated Rail Infrastructure and Safety Improvements. FRA Discretionary Grant program providing funding for a wide range of projects that improve the safety, efficiency and reliability of intercity passenger and freight rail systems.

CSL or Customer Service Level: A measure of how a road compares to other roads of the same priority across the state, based on safety, condition and service.

Culvert: Any pipe or other structure under a roadway that has a diameter of less than 5 feet, or multiple pipes or other structures with a combined opening of less than 20 square feet in area.

Custodial Maintenance: Activities aimed at keeping the assets clean and functioning, such as patrolling and inspecting highways, sweeping, cleaning bridges, and vegetation management.

Debt Service: Debt service is the cash required over a given time period for the repayment of interest and principal on a debt instrument.

Description: Provides a detailed description as to the specific location of where work is to occur and/or details the type of work that is to occur over a specific area.

Dolphin: Man-made marine structure that extends above the water level and is not connected to shore.

Drainage Maintenance: Removing water from the highway structure, which increases roadway longevity—ditching, catch basin and culvert cleaning, and installation/replacement of drainage structure.

DSRC or Dedicated Short-Range Communications: One-way or two-way short-range to medium-range wireless communication channels specifically designed for automotive use and a corresponding set of protocols and standards.

DSRX: Downeast Scenic Railroad.

Easement: A certain right to use the real property of another without possessing it.

EMAS or Engineered Materials Arresting System: EMAS uses crushable material at the end of a runway to stop an aircraft that overruns the runway.

Employee Education and Training: All costs associated with creating, presenting and attending various trainings, as well as costs associated with attending meetings and conferences.

EMR: Eastern Maine Railway.

Engineering and Professional Services: Legal work, right-of-way, design, geotechnical engineering, surveying, civil rights, planning, project management and utility coordination.

Enhanced Project Scoping: A planning process intended to manage future risk by detailing the basic need, possible impacts, roadway design matters, potential cost and stakeholder issues of proposed projects.

Environmental Stewardship: The collection, documenting, permitting and administration of environmental issues associated with maintenance activities or projects.

ESRI: Environmental Systems Research Institute) is an international supplier of geographic information system (GIS) software, web GIS and geodatabase management applications.

FAA or Federal Aviation Administration: The national aviation authority of the United States with powers to regulate all aspects of civil aviation, including inspecting and rating civilian aircraft and pilots, enforcing the rules of air safety, and installing and maintaining air-navigation and traffic control facilities.

FASTLANE: Fostering Advancements in Shipping and Transportation for the Long-Term Achievement of National Efficiencies. USDOT Discretionary Grant program providing funding for nationally and regionally significant freight and highway projects.

Feasibility Study: An analysis and evaluation of a proposed action which is based on extensive investigation and research to determine order-of-magnitude costs and benefits for the proposed action.

Federal Functional Classification: The process by which both rural and urban streets and highways are grouped into classes.

Federal Fund: A fund in which all resources are provided by the Federal Government.

FFY or Federal Fiscal Year: Federal Fiscal Year, which begins October 1st.

FHWA or Federal Highway Administration: The Federal Highway Administration (FHWA) is a division of the United States Department of Transportation that specializes in highway transportation.

Finger Floats: Floating parallel docks for use as a boat slip.

Fog Seal: A method of adding asphalt to an existing pavement surface to improve sealing or waterproofing, prevent further stone loss by holding aggregate in place, or simply improve the surface appearance.

Freight: The movement of goods or cargo by ship, train or truck.

FTA or Federal Transit Administration: The FTA provides financial and technical assistance to local public transit systems, including buses, subways, light rail, commuter rail, trolleys and ferries. FTA also oversees safety measures and helps develop next-generation technology research.

FTA 5303: Funding provided by FTA for Metropolitan Transportation Planning.

FTA 5304: Funding provided by FTA for Statewide and Non-metropolitan Transportation Planning.

FTA 5307: Funding provided by FTA for transit investments, operating assistance and transportation planning in urbanized areas.

FTA 5310: Funding provided by FTA to improve transportation for seniors and individuals with disabilities.

FTA 5311: Funding provided by FTA to support public transportation in rural areas.

FTA 5337: Funding provided by FTA to finance capital projects to maintain public transportation systems in a state of good repair.

FTA 5339: Funding provided by FTA to replace, rehabilitate and purchase buses and related equipment and to construct bus-related facilities.

Full Depth Reclamation with Foamed Asphalt: The foamed asphalt stabilization process involves full depth reclamation of all the existing hot mix asphalt and some of the underlying sub-base gravel, shaping this material to the desired grade and cross-slope and compacting the material to specifications.

Funding: Comprises the total funding being applied to a project, specific to the scope.

GARVEE: A Grant Anticipation Revenue Vehicle (GARVEE) is any bond or other form of debt repayable, either exclusively or primarily, with future Federal-aid highway funds under Section 122 of Title 23 of the United States Code.

General Fund: A fund used to account for all transactions of a governmental unit that are not accounted for in another fund.

General Obligation Bonds: General obligation (G.O.) bonds are debt instruments issued to raise funds for public works. G.O. bonds are backed by the full faith and credit of the issuing entity.

Grader Work: Reshaping the shoulder of the highway to facilitate runoff to ditches.

Guardrail: Railing designed to keep vehicles from straying into dangerous or off-limits areas.

Guardrail Crash Cushion: Energy-absorbing cushioning device that offers protection from collisions with fixed guardrail installations.

Hangar: A large building for storing and maintaining aircraft.

HCD or Habitat Connectivity Design: Design incorporating key strategies to protect biodiversity, maintain viable ecosystems and wildlife populations and facilitate the movement and adaptation of wildlife populations.

HCP or Highway Corridor Priority: A classification system based on common-sense factors including the economic importance of the road. HCP model classifies all 23,500 miles of public highways as one of five levels:

• **HCP l:** 1,760 miles - 8% of statewide mileage; 42% of Maine vehicle-miles traveled (VMT); the Maine Turnpike, all Interstate miles, and key principal arterials.

- HCP 2: 1,355 miles 6% of statewide mileage; 17% of VMT; non-Interstate and high-value arterials.
- HCP 3: 2,211 miles 9% of statewide mileage; 16% of VMT; the remaining arterials and the most significant major-collectors.
- HCP 4: 3,731 miles 16% of statewide mileage; 12% of VMT; the remaining majorand urban-collector highways, as well as minor-collector highways and state-aid roads.
- HCP 6: 14,362 miles 61% of statewide mileage; 13% of VMT; local roads and streets that are the year-round responsibility of municipalities.

Heavy Pavement Treatment: Applied to roadways in fair to good condition that have deteriorated too far for light treatments to be effective, but are still able to be preserved with a more substantial treatment.

Highway and Bridge Capital: Capital investments for highway and bridge improvements.

Highway and Bridge Maintenance: Maintenance investments for the highway and bridge program.

Highway Fund: The State Highway Fund is an account that receives its resources mainly through fuel taxes and is used to fund projects that are related to the State's highway system.

Highway Light Capital Paving: (LCP) Program performs light paving treatments to improve safety and drivability, and to extend the life of lower-priority roadways.

Highway Preservation Paving: Preserves the investments in existing highways with treatments such as repaving, crack sealing, drainage repair, etc., in each region and the Interstate.

Highway Preservation Paving 1 1/4" overlay: Projects scoped for this treatment will receive a 1 ¹/₄ inch HMA surface covering the travel way and any adjacent paved shoulders.

Highway Preservation Paving 3/4" overlay: Projects scoped for this treatment will receive a travel way leveling course followed by a ³/₄ inch HMA surface course covering mainline travel way and shoulders.

Highway Reconstruction: The rebuilding of an existing highway to modern design standards to ensure adequate levels of service for travelers.

Highway Rehabilitation: Structural enhancements that extend the service life of an existing pavement and/or improve its load-carrying capacity.

Highway Safety and Spot Improvements: An activity grouping that includes striping, guardrail, rumble strips, crack-sealing, signage, measures to reduce vehicle/large animal collisions, improvements to visitor information centers, and installation of pedestrian crossing-signals.

Highway System Operations: Project-level expenses across multiple types of projects, and various operational activities including: fees for river gauges, landscaping, operating costs for the ARAN data collection vehicle, operation of intelligent transportation system field devices and advanced transportation management system operations.

HMA or Hot Mix Asphalt: Hot mix asphalt is a combination of approximately 95% stone, sand or gravel bound together by asphalt cement-a product of crude oil. Asphalt cement is heated aggregate, combined, and mixed with the aggregate at an HMA facility.

HTF or Highway Trust Fund: An account established by law to hold federal highway user taxes that are dedicated for highway and transit-related purposes. The HTF has two accounts: the Highway Account and the Mass Transit Account.

ID or **Identification Number:** The primary means of identifying and tracking projects within programs and information systems.

IMT: The International Marine Terminal, located on the Portland waterfront.

Information Technology Support: Funds development, operation and maintenance of the department's technology systems through the state Office of Information Technology.

INFRA: Infrastructure for Rebuilding America. USDOT Discretionary Grant program providing funding for projects that address critical issues facing our nation's highways and bridges by creating opportunities for all levels of government and the private sector to fund infrastructure, using innovative approaches to improve the processes for building significant projects, and increasing accountability for the projects that are built.

Infrastructure Inspection and Inventory: Collection, monitoring and review of the department's assets, which include highways, rail, ferry, structures and appurtenances.

Intermodal Facility: A transportation facility designed to facilitate the change in mode for passenger or freight movement.

Interpretive Signs: Signs used to inform and make visitors aware of notable features of an area.

Inventory and Performance Management: A grouping of work that includes vehicle size/weight classification, traffic counts, highway classification, traffic studies, bridge inspections, the Safety Office, and operation of the Results and Information Office (RIO).

ITS or Intelligent Transportation System: Electronics, communications, or information processing used singly or in combination to improve the efficiency or safety of a surface transportation system.

Large Culvert: (Formerly referred to as a "strut".) A large culvert is a pipe or other structure that has a clear span between 5 and 10 feet, or multiple pipes or structures with a combined opening between 19 and 80 square feet in area.

LCP or Light Capital Pavement: Light Capital Pavement is typically the application of a 5/8" nominal overlay, used as a holding action on unbuilt roads, to improve safety and durability and to extend the life of lower-priority roadways.

LED or Light-Emitting Diode: Semiconductor light sources that are highly efficient, used in highway lighting and signage installation.

Light Pavement Treatment: Intended to provide a new wearing surface for traffic and to protect the underlying pavement on the roadway.

Local Road Assistance or LRAP: The program working with municipal and tribal jurisdictions to provide training, technical assistance and information regarding the construction, maintenance and managing of local roads and bridges in Maine.

LRFD or Load and Resistance Factor Design: LRFD incorporates state-of-the-art analysis and design methodologies with load and resistance factors based on the known variability of applied loads and material properties. These load and resistance factors are calibrated from actual bridge statistics to ensure a uniform level of safety.

Marine: Programs include the Boating Infrastructure Grant program funded by the U.S. Fish and Wildlife Service, funding for infrastructure improvements for the Maine State Ferry Service, and marine port improvements, statewide.

MCRR: Maine Central Railroad.

MePA or Maine Port Authority: The Maine Port Authority plans, develops, maintains and promotes port and intermodal facilities across the State to stimulate commerce and enhance the global competitiveness for the future wealth and prosperity of Maine.

Microsurfacing: A mixture of asphalt emulsion, graded aggregates (1/4" to 3/8"), mineral filler, water and other additives. The mixture is made and placed on a continuous basis using a travel paver (Slurry Surfacing Machine).

Mill and Fill: A pavement management treatment that extends the life of existing roadways by removing a portion of the roadway surface then replacing it with a suitable depth of new hot mix asphalt.

Mitigation: Actions that avoid, minimize, or compensate for potential adverse impacts.

MNR: Maine Northern Railway.

MPA or Metropolitan Planning Area: The boundaries of a metropolitan planning area (MPA) shall be determined by agreement between the MPO and the Governor. At a minimum, the MPA boundaries shall encompass the entire existing urbanized area (as defined by the Bureau of the Census) plus the contiguous area expected to become urbanized within a 20-year forecast period for the metropolitan transportation plan. The MPA boundaries may be further expanded to encompass the entire metropolitan statistical area or combined statistical area, as defined by the Office of Management and Budget.

The cities and towns included in the MPA for each MPO are listed below:

ATRC includes Auburn, Lewiston, Lisbon and Sabattus

BACTS includes Bangor, Bradley, Brewer, Eddington, Hampden, Hermon, Indian Island, Milford, Old Town, Orono, Orrington and Veazie

KACTS includes Berwick, Eliot, Kittery, Lebanon, South Berwick and York

PACTS includes Arundel, Biddeford, Cape Elizabeth, Cumberland, Falmouth, Freeport, Gorham, North Yarmouth, Old Orchard Beach, Portland, Raymond, Saco, Scarborough, South Portland, Westbrook, Windham, Yarmouth

MPI or Municipal Partnership Initiative: A method to develop, fund and build projects of municipal interest on the state infrastructure system with MaineDOT as a partner.

MPO or Metropolitan Planning Organization: A federally chartered planning entity responsible for transportation planning and approval of federal transportation funding in federally defined metropolitan areas. Maine has four: Androscoggin Transportation Resource Center (ATRC), Bangor Area Comprehensive Transportation System (BACTS), Kittery Area Comprehensive Transportation System (KACTS) and the Portland Area Comprehensive Transportation System (PACTS).

MTA or Maine Turnpike Authority: The Maine Turnpike Authority is a public entity that was established for the purpose of constructing, maintaining, reconstructing and operating a toll highway from Kittery to Augusta.

Multimodal: A term that describes the transportation of goods or passengers performed by multiple modes of transport. This can include rail, bus, ferry, bicycling, walking and aviation.

Multimodal Capital: Capital outlays for non-highway transportation investments.

Multimodal Operations: Operating outlays for non-highway transportation investments.

Multimodal System Operations: An activity grouping that includes operating support for aviation facilities, bicycle/pedestrian facilities, Visitor Information Centers, transit, and operation of the Maine State Ferry Service.

Multi-use Path: A path or sidewalk designed for use by cyclists and pedestrians, and sometimes motorized vehicles.

NHPP or National Highway Performance Program: A federal program that funds construction and maintenance projects located on the National Highway System.

NHS or National Highway System: A highway system, consisting primarily of existing Interstate routes and a portion of the federally designated principal arterial highways.

NPDES II MS4: As authorized by the Clean Water Act, the National Pollutant Discharge Elimination System (NPDES) permit program controls water pollution by regulating point sources that discharge pollutants into waters of the United States.

OBU or On-board Unit: A vehicle mounted device used to transmit and receive a variety of message traffic to and from other connected devices (other OBUs and RSUs). Among the message types and applications supported by this device are vehicle safety messages, a primary subject of this standard, used to exchange information on each vehicle's dynamic movements for coordination and safety.

Operational and Safety Maintenance: A work grouping that includes traffic control and roadway delineation and protection, including signage, traffic signal maintenance, lighting, striping, and guardrail installation and maintenance.

PACTS Municipal Partnership Initiative: A program that funds state/ local financial partnerships with municipalities to make highway improvements of local interest in the Portland metropolitan area.

Park and Ride Lots: Designated parking areas for drivers who ride in another vehicle for a portion of their trip.

PE or Preliminary Engineering: Engineering work done prior to advertising a project.

Pedestrian Refuge: A small section of pavement or sidewalk completely surrounded by asphalt or other road materials, where pedestrians can stop before finishing crossing the road.

Pilings: Linear members usually hexagon, square, round or "H" shaped constructed of timber, steel, concrete or a composite of these materials, driven into the earth to carry structural load.

PMRAP or Plant Mix Recycled Asphalt Pavement: A cold pavement mix consisting of reclaimed asphalt materials used as a base to add structure and correct deficient cross-slopes.

Policy, Planning and Research: An activity group that includes management of MaineDOT planning activities and studies, public outreach; project scoping and analysis; Work Plan development; Metropolitan and non-metropolitan planning; and research programs and projects.

Polyurea Reflective Striping: Highly reflective road paint for road lines and asphalt striping.

PPI or Planning Partnership Initiative: This competitive program supports regional planning efforts through grants awarded on a best-value basis.

PPP or Public-Private Partnership: A Public-Private Partnership is a mutually beneficial collaboration between a public agency and a private-sector entity.

Precision Approach Path Indicator: A visual aid consisting of lights in a single row of either two or four light units set perpendicular to the airport runway centerline. The row of light units is normally installed on the left side of the runway.

Preservation Paving: Paving done to a highway facility that facilitates the preservation of the investment.

Public Transportation Capital: Capital funding for buses and bus facilities under Federal Transit Administration (FTA) intercity, urban, small urban, and rural programs that serve the general public, and elderly and disabled persons. Some FTA funding may be used for either capital or operating expense. This category also includes improvements to park and ride lots.

Public Transportation Operations: Supports statewide operations, planning and administration for buses and passenger rail, including operating support and administration of federal programs, state-funded transit assistance, and operating support for the Downeaster passenger rail service.

Rail: Operational improvements to state-owned rail lines, rail-crossing improvements and the Industrial Rail Access Program (IRAP), which partners with private-sector entities to fund rail improvements that support economic development.

RAISE: Rebuilding American Infrastructure with Sustainability and Equity (RAISE) discretionary grants program to support roads, bridges, transit, rail, ports or intermodal transportation.

Recreational Trails Program: A Federal Highway Administration funding set-aside that MaineDOT transfers to the Maine Department of Agriculture, Conservation and Forestry for improvements to multi-use trails.

Region: A MaineDOT maintenance region. MaineDOT's field operations and facilities are grouped into five large geographic areas of the state (Northern, Southern, Eastern, Western and Mid-Coast).

Roof Condensing Unit: Air conditioning condensing unit placed on a roof.

Roundabout: A type of circular intersection or junction in which road traffic is slowed and flows almost continuously in one direction around a central island to several exits onto the various intersecting roads.

Route: Established path along the public road network. A route's length is typically measured in miles. Locations along the route are typically referenced by their mile point.

ROW, RW or Right of Way: A right of way is a type of ownership or easement granted over the land for transportation purposes. This can be for a highway, public footpath, rail transport, canal, etc. Also, the property acquisition phase of a project.

RRFB or Rectangular Rapid Flashing Beacon: RRFBs are pedestrian-actuated conspicuity enhancements used in combination with a pedestrian, school, or trail crossing warning sign to improve safety at uncontrolled, marked crosswalks. The device includes two rectangular-shaped yellow indications, each with an LED-array-based light source, that flash with high frequency when activated.

RTAP or Rural Transit Assistance Program: A Federal Transit Administration program that provides a source of funding to assist in the design and implementation of training and technical assistance projects and other support services tailored to meet the needs of transit operators in non-urbanized areas.

RWIS or Road Weather Information System: RWIS is comprised of Environmental Sensor Stations (ESS) in the field, a communication system for data transfer, and central systems to collect field data from numerous ESS. These stations measure atmospheric, pavement and/or water level conditions.

Safety and Spot Improvements: Roadway treatments that address single issues or a series of issues along a roadway.

Scope: The type and extent of the planned treatment, activity, or operation that will take place.

SHIP or Small Harbors Improvement Program: A state program that promotes economic development, public access and improved commercial fishing opportunities, and works to preserve and create infrastructure at facilities in tidewater and coastal municipalities.

SLA, SLR: Saint Lawrence and Atlantic Railroad.

SRTS or Safe Routes to School: An approach that promotes walking and bicycling to school through infrastructure improvements, enforcement, tools, safety education, and incentives to encourage walking and bicycling to school.

STP or Surface Transportation Program: A Federal-aid Highway program that provides flexible funding that may be used by states and localities for projects on any Federal-aid highway including the National Highway System, bridge projects on any public road

Surface and Base Maintenance: Localized pavement repairs, shimming, and paving of certain corridors. This activity also includes the preparation of base gravels or shoulder work.

Taxiway: A defined path established for the taxiing of aircraft from one part of an airport to another.

TIGER: Transportation Investment Generating Economic Recovery. FHWA Discretionary Grant program providing funding for road, rail, transit and port projects that promise to achieve critical national objectives.

Traffic Calming: Changes in street alignment, installation of barriers and other physical measures to reduce traffic speed and/or cut-through volumes, in the interest of street safety, livability and other public purpose.

Transfer Bridge: A structure that facilitates car movement from a dock to a ferry.

UA or Urbanized Area: A continuous urban area as designated by the U.S. Bureau of the Census having a population of 50,000 or more.

Ultra-Thin Bonded Wearing Course: The placement of a thin (3/4") HMA surface course over a polymer modified tack coat membrane placed by a spray paver.

Vessel Electronic Devices: Electronic devices classed for use in the marine environment, designed for navigation and other marine functions.

VPI or Village Partnership Initiative: Funding for planning, scoping and design for a new state-municipal partnership initiative to improve the economic vitality of village and downtown areas across Maine. Cost shares to be based upon scope, nature of project, and other factors.

W-beam: The **wide flange** I **beam** (W shape) is a structural steel shape with I (or H) form. Top and bottom plates of a I **beam** are named as flanges and the vertical plate which connects the flanges is named as web. In **wide flange** I **beams**, flanges are nearly parallel to each other.

Wearing Surface: The surface portion of a roadway or bridge deck which is in the direct contact with the vehicles.

Wetland Mitigation: Actions that avoid, minimize, or compensate for potential adverse impacts to wetlands.

Wingwalls: The retaining wall extension of an abutment extended to the side-slope material of an approach, causeway or embankment.

Winter Maintenance: Activities associated with snow and ice control, and monitoring the highways for hazardous winter conditions.

Work Program Management: A grouping of work activities that support the development of projects, including overall project management, software, property acquisition and compliance oversight.

WR or Work Request: A Work Request for the Bureau of Maintenance and Operations.