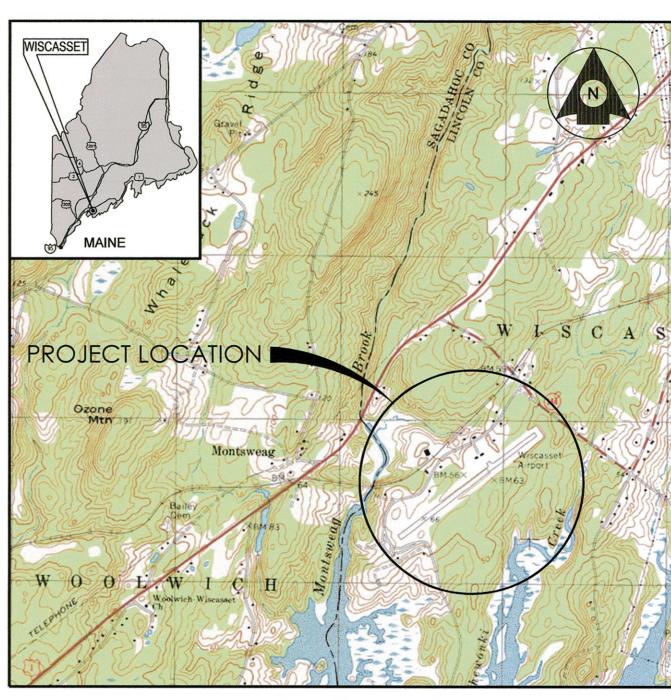


WISCASSET MUNICIPAL AIRPORT WISCASSET, MAINE

AIRPORT MASTER PLAN UPDATE

OCTOBER 2014 A.I.P PROJECT NO. 3-23-0049-15-2010



VICINITY MAP



INDEX OF SHEETS

SHEET NO.	TITLE
1.	TITLE SHEET
2.	EXISTING FACILITIES PLAN
3.	AIRPORT LAYOUT PLAN
4.	TERMINAL PLAN
5.	RUNWAY 7 PLAN AND PROFILE
6.	RUNWAY 25 PLAN AND PROFILE
7.	FAR PART 77 IMAGINARY SURFACES PLAN
8.	LAND USE PLAN
9.	EXHIBIT A, PROPERTY MAP

RUNWAY DATA	EXISTING
RUNWAY LENGTH	3,397'
RUNWAY WIDTH	75'
PAVEMENT STRENGTH	22,000 LBS. SINGLE WHEEL
APPROACH SURFACES	R/W 7: 20:1 NP (UTILITY R/W 25: 20:1 NP (UTILITY
RUNWAY MARKINGS	NON-PRECISION
RUNWAY LIGHTING	MIRLS
RUNWAY NAVAIDS	R/W 7: PAPI-4R R/W 25: PAPI-4L, REILS
EFFECTIVE GRADIENT	0.43%
RUNWAY END ELEVATIONS	R/W 7: 70.1' MSL R/W 25: 55.8' MSL
RUNWAY END COORDINATES	R/W 7: 43° 57′ 30.7″ N 69° 43′ 03.5″ W
	R/W 25: 43° 57' 51.5" N 69° 42' 27.0" W
RUNWAY SAFETY AREA	150' X 300'
RUNWAY OBJECT FREE AREA	500' X 300'
TAXIWAY LIGHTING	MITLS
TAXIWAY MARKING	CENTERLINE, HOLDLINE
TAXIWAY OBJECT FREE AREA	131'

ORIGINAL SHEET - ARCH D

AIRPORT DATA	EXISTING
AIRPORT ELEVATION	70.2' MSL
AIRPORT REFERENCE POINT	LAT. 43° 57' 41.1" N LONG. 69° 42' 45.2" W
MEAN MAX. TEMP. (HOTTEST MO.)	78 ° F
DESIGN AIRCRAFT	BEECH KING AIR 200
FUEL AVAILABILITY	JET A-12,000 GALLONS 100 LL-12,000 GALLONS
AIRPORT/TERMINAL NAVAIDS	AIRPORT BEACON, LIGHTED WINDCONE WITH SEGMENTED CIRCLE, GPS
AIRPORT REFERENCE CODE (ARC)	B-II (UTILITY)
RUNWAY 7-25 REFERENCE CODE	B-II-4000

NOTE:
BUILDING RESTRICTION LINE (BRL) WAS ESTABLISHED IN ACCORDANCE WITH FAA DESIGN AND FAR PART 77 CRITERIA.
ITS LOCATION UTILIZES A 20 FT. VERTICAL OBJECT HEIGHT.
THE BRL LOCATION MAY CHANGE DUE TO GROUND CONTOURS
OR DIFFERENT OBJECT HEIGHTS, BUT ALWAYS IN ACCORDANCE WITH FAR PART 77 AND FAA DESIGN CRITERIA.

	BUILDINGS	
UNIT NUMBER	TYPE/USE	OWNERSHIP
1	FBO/TERMINAL	TOWN
2	AIRCRAFT MAINTENANCE HANGAR	TOWN
3	SRE STORAGE BUILDING	TOWN
A1-12	12 UNIT TEE HANGAR	PRIVATE
B1-12	12 UNIT TEE HANGAR	PRIVATE
C1	CONVENTIONAL	PRIVATE
C2	CONVENTIONAL	PRIVATE
C3	CONVENTIONAL	PRIVATE
C4	CONVENTIONAL	PRIVATE
C5	CONVENTIONAL	PRIVATE
C6	CONVENTIONAL	PRIVATE
C7	CONVENTIONAL	PRIVATE
C8	CONVENTIONAL	PRIVATE
D1	CONVENTIONAL	PRIVATE

RUNWAY PROTECTION ZONE (RPZ) DIMENSIONS				
	INNER WIDTH END OF RU	NWAY		OUTER WIDTH
RUNWAY	INNER WIDTH	OUTER WIDTH	LENGTH	ACRES
7	500'	700'	1,000'	13.77
25	500'	700'	1,000'	13.77

LEGEND	EXISTING
AIRPORT PROPERTY LINE	
ABUTTERS' PROPERTY LINE	
EXISTING 10' CONTOUR	
FENCE	x x
PAVEMENT	
REIL	«
PAPI	8999
BUILDINGS	
OBJECT-FREE ZONE (OFZ)	
OBJECT-FREE AREA (OFA)	
RUNWAY SAFETY AREA (RSA)	— · · · — RSA — · · · —
BUILDING RESTRICTION LINE (BRL)	— — · — BRL — — · —
WETLANDS (DELINEATED)	F * * * * * * * * * * * * * * * * * * *
WATER LINE EASEMENT	
AVIGATION EASEMENT	
FUTURE DEVELOPMENT	N/A
MAP/LOT	U21 7
OBSTRUCTION LIGHT	*



Stantec Consulting Services Inc. 482 Payne Road

Scarborough ME 04074 U.S.A. Tel. 207.883.3355 Fax. 207.883.3376

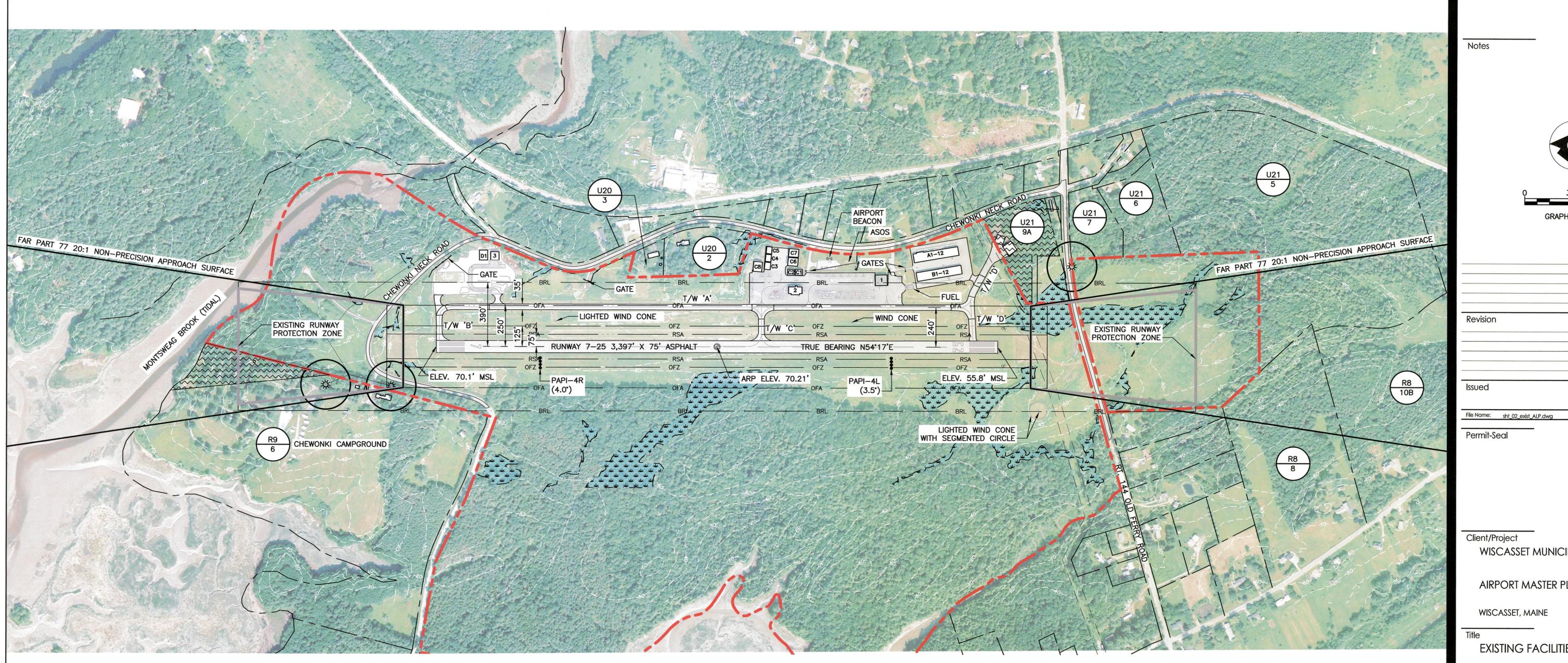
Copyright Reserved


www.stantec.com

The Contractor shall verify and be responsible for all dimensions. DO NOT scale the drawing - any errors or omissions shall be reported to Stantec without delay.

The Copyrights to all designs and drawings are the property of Stantec. Reproduction or use for any purpose other than that authorized by Stantec is forbidden.

Consultants





GRAPHIC SCALE

WISCASSET MUNICIPAL AIRPORT

AIRPORT MASTER PLAN UPDATE

EXISTING FACILITIES PLAN

Project No. Scale 195210458 AS NOTED Drawing No. Revision

2 of 9

RUNWAY DATA		EXISTING		PROPOSED
RUNWAY LENGTH		3,397'		3.397'
RUNWAY WIDTH		75'	75'	
PAVEMENT STRENGTH	22,000 LB	S. SINGLE WHEEL	22,000 LB	S. SINGLE WHEEL
APPROACH SURFACES	R/W 7: R/W 25:	20:1 NP (UTILITY) 20:1 NP (UTILITY)	R/W 7: R/W 25:	20:1 NP 20:1 NP
RUNWAY MARKINGS	NON	N-PRECISION	NON	N-PRECISION
RUNWAY LIGHTING		MIRLS		MIRLS
RUNWAY NAVAIDS		PAPI-4R PAPI-4L, REILS		PAPI-4R, REILS PAPI-4L, REILS
EFFECTIVE GRADIENT		0.43%		0.43%
RUNWAY END ELEVATIONS		70.1' MSL 55.8' MSL	R/W 7: R/W 25:	70.1 MSL 55.8' MSL
RUNWAY END COORDINATES	R/W 7:	43° 57' 30.7" N 69° 43' 03.5" W	R/W 7:	43° 57' 30.7" N 69° 43' 03.5" W
	R/W 25:	43° 57' 51.5" N 69° 42' 27.0" W	R/W 25:	43° 57' 51.5" N 69° 42' 27.0" W
RUNWAY SAFETY AREA	150' X 300'		1	50' X 300'
RUNWAY OBJECT FREE AREA	500' X 300'		500' X 300'	
TAXIWAY LIGHTING	MITLS			MITLS
TAXIWAY MARKING	CENTERLINE, HOLDLINE		CENTERLINE, HOLDLINE	
FAXIWAY OBJECT FREE AREA 131'			131'	

ORIGINAL SHEET - ARCH D

AIRPORT DATA	EXISTING	PROPOSED
AIRPORT ELEVATION	70' MSL	70' MSL
AIRPORT REFERENCE POINT	LAT. 43° 57' 41" N LONG. 69° 42' 45" W	LAT. 43° 57' 41" N LONG. 69° 42' 45" W
MEAN MAX. TEMP. (HOTTEST MO.)	78 ' F	78 ° F
DESIGN AIRCRAFT	BEECH KING AIR 200	BEECH KING AIR 200
FUEL AVAILABILITY	JET A-12,000 GALLONS 100 LL-12,000 GALLONS	JET A-12,000 GALLONS 100 LL-12,000 GALLONS
AIRPORT/TERMINAL NAVAIDS	AIRPORT BEACON, LIGHTED WINDCONE WITH SEGMENTED CIRCLE, GPS	AIRPORT BEACON, LIGHTED WINDCONE WITH SEGMENTED CIRCLE, GPS
AIRPORT REFERENCE CODE (ARC)	B-II (UTILITY)	B-II (UTILITY)

FEDERAL AVIATION ADMINISTRATION APPROVED Kalph Musselli	
DATE 10/27/20/CRALPH NICOSIA-RUSIN, CAPACITY F	PROGRAM MANAGER, NEW ENGLAND REGION
DATE 1/2019	
MAINE DEPARTMENT OF TRANSPORTATION	
APPROVED CONTENT AND	
DATE 8/18/2015	SCOTT D.N. ROLLINS, AVIATION DIRECTOR
TOWN OF WISCASSET, MAINE	
APPROVED Main 2 Andre	
DATE 8 18 2015	MARIAN L. ANDERSON, TOWN MANAGER

	BUILDINGS		
UNIT NUMBER	TYPE/USE	OWNERSHIP	STATUS
1	FBO/TERMINAL	TOWN	E
2	AIRCRAFT MAINTENANCE HANGAR	TOWN	R
3	SRE STORAGE BUILDING	TOWN	E
A1-12	12 UNIT T-HANGAR	PRIVATE	E
B1-12	12 UNIT T-HANGAR	PRIVATE	E
C1	CONVENTIONAL	PRIVATE	E
C2	CONVENTIONAL	PRIVATE	E
C3	CONVENTIONAL	PRIVATE	E
C4	CONVENTIONAL	PRIVATE	E
C5	CONVENTIONAL	PRIVATE	E
C6	CONVENTIONAL	PRIVATE	E
C7	CONVENTIONAL	PRIVATE	E
C8	CONVENTIONAL	PRIVATE	E
D1	CONVENTIONAL	PRIVATE	E
D2	CONVENTIONAL	PRIVATE	Р
D3-8	6 UNIT T-HANGAR	PRIVATE	Р
D9-13	COMB. & CONVENTIONAL T-HANGAR	PRIVATE	Р
STATUS: E -EXI	STING; P-PROPOSED; R-TO BE REMOVED/	RELOCATED	

		_
NIO	TE.	
INU	L.	

BUILDING RESTRICTION LINE (BRL) WAS ESTABLISHED IN ACCORDANCE WITH FAA DESIGN AND FAR PART 77 CRITERIA. ITS LOCATION UTILIZES A 20 FT. VERTICAL OBJECT HEIGHT. THE BRL LOCATION MAY CHANGE DUE TO GROUND CONTOURS OR DIFFERENT OBJECT HEIGHTS, BUT ALWAYS IN ACCORDANCE WITH FAR PART 77
AND FAA DESIGN CRITERIA.

LEGEND	EXISTING	PROPOSED
AIRPORT PROPERTY LINE		
ABUTTERS' PROPERTY LINE		N/A
EXISTING 10' CONTOUR		N/A
FENCE	x x	N/A
PAVEMENT		
REIL	œ.	≯
PAPI	⊕⊕⊕⊕	N/A
BUILDINGS		
OBJECT-FREE ZONE (OFZ)	———OFZ——	N/A
OBJECT-FREE AREA (OFA)	OFA	N/A
RUNWAY SAFETY AREA (RSA)	— · · · — RSA— · · · —	N/A
BUILDING RESTRICTION LINE (BRL)	——·—BRL——·—	N/A
WETLANDS (DELINEATED)	F * * * * * * * * * * * * * * * * * * *	N/A
WATER LINE EASEMENT		N/A
AVIGATION EASEMENT		N/A
FUTURE DEVELOPMENT	N/A	
MAP/LOT	U21 7	N/A
OBSTRUCTION LIGHT	*	

25

500'

700'

1,000'

13.77



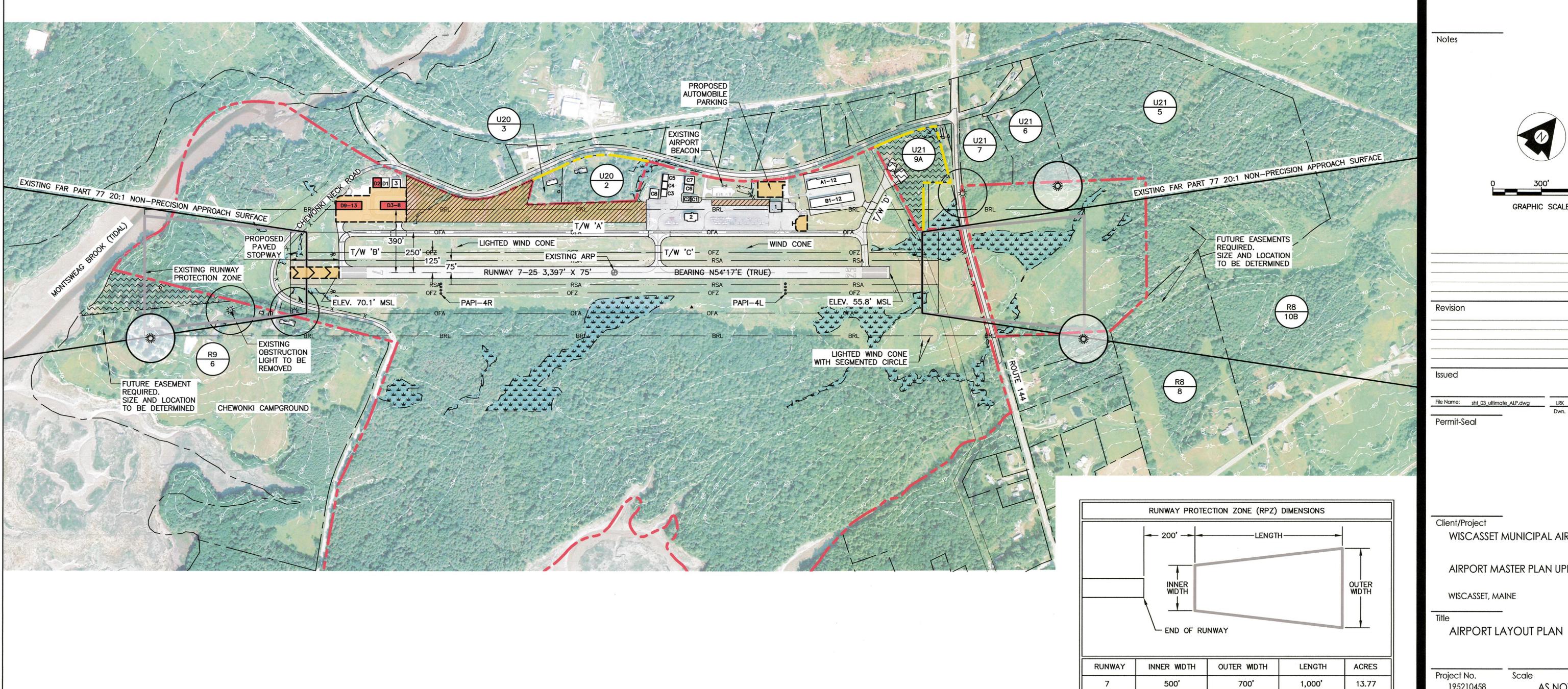
Stantec Consulting Services Inc. 482 Payne Road Scarborough ME 04074 U.S.A. Tel. 207.883.3355 Fax. 207.883.3376 www.stantec.com

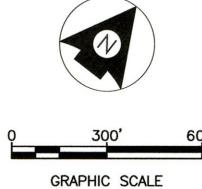
Copyright Reserved

The Contractor shall verify and be responsible for all dimensions. DO NOT scale the drawing - any errors or omissions shall be reported to Stantec without delay. The Copyrights to all designs and drawings are the property of Stantec. Reproduction or use for any purpose other than that authorized by Stantec is forbidden.

Consultants

Legend



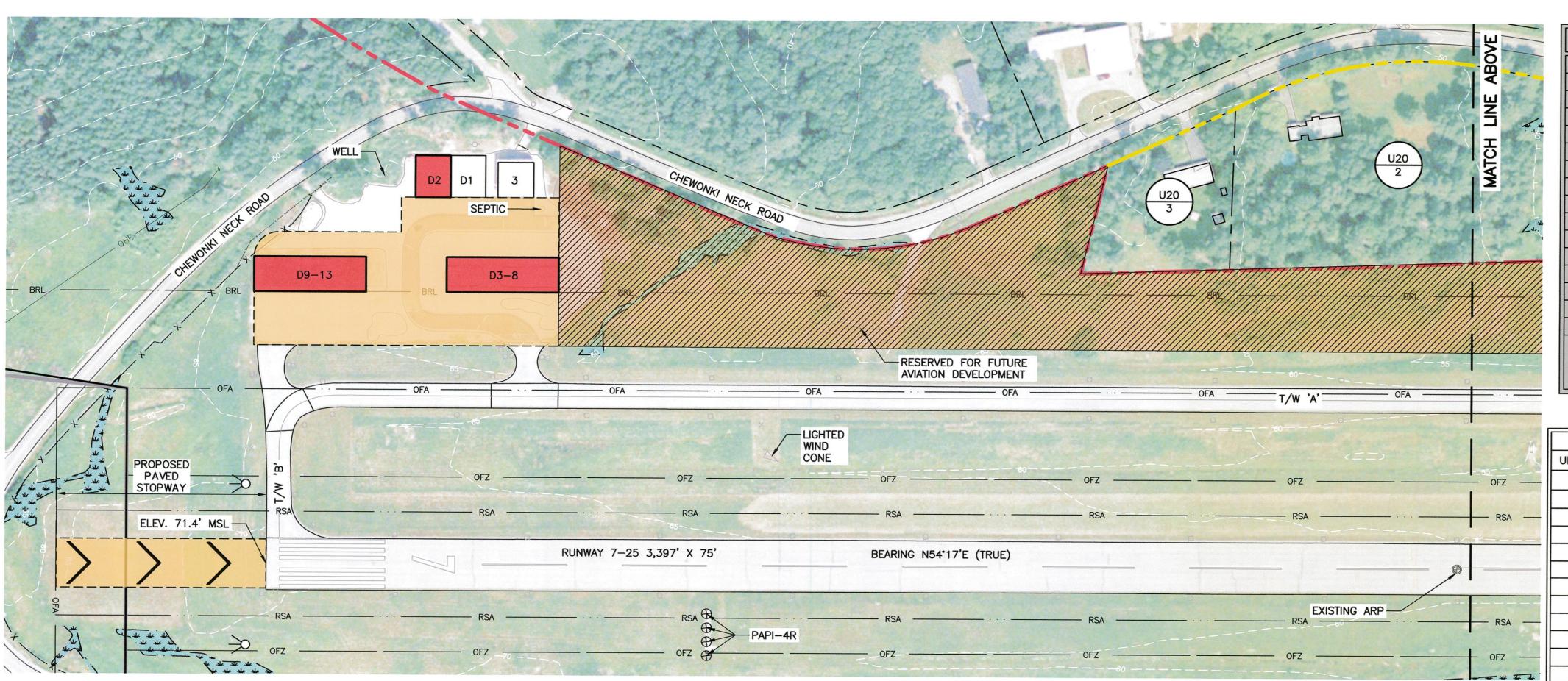


LRK ECD JEB 14.10.24
Dwn. Chkd. Dsgn. YY.MM.DD

WISCASSET MUNICIPAL AIRPORT

AIRPORT MASTER PLAN UPDATE

AS NOTED 195210458 Drawing No. Revision



LEGEND	EXISTING	PROPOSED
AIRPORT PROPERTY LINE		
ABUTTERS' PROPERTY LINE		N/A
EXISTING 10' CONTOUR	————60———	N/A
FENCE	xx	N/A
PAVEMENT		
REIL	œ-	≫
PAPI	0000	N/A
BUILDINGS		
OBJECT-FREE ZONE (OFZ)		N/A
OBJECT-FREE AREA (OFA)		N/A
RUNWAY SAFETY AREA (RSA)	— · · · — RSA— · · · —	N/A
BUILDING RESTRICTION LINE (BRL)	——·—BRL——·—	N/A
WETLANDS (DELINEATED)	F * * * * * * * *	N/A
WATER LINE EASEMENT		N/A
AVIGATION EASEMENT		N/A
FUTURE DEVELOPMENT	N/A	
MAP/LOT	U21 7	N/A

	BUILDINGS		
UNIT NUMBER	TYPE/USE	OWNERSHIP	STATUS
1	FBO/TERMINAL	TOWN	E
2	AIRCRAFT MAINTENANCE HANGAR	TOWN	R
3	SRE STORAGE BUILDING	TOWN	E
A1-12	12 UNIT T-HANGAR	PRIVATE	E
B1-12	12 UNIT T-HANGAR	PRIVATE	Ε
C1	CONVENTIONAL	PRIVATE	E
C2	CONVENTIONAL	PRIVATE	E
C3	CONVENTIONAL	PRIVATE	E
C4	CONVENTIONAL	PRIVATE	Ε
C5	CONVENTIONAL	PRIVATE	E
C6	CONVENTIONAL	PRIVATE	Е
C7	CONVENTIONAL	PRIVATE	Е
C8	CONVENTIONAL	PRIVATE	E
D1	CONVENTIONAL	PRIVATE	E
D2	CONVENTIONAL	PRIVATE	Р
D3-8	6 UNIT T-HANGAR	PRIVATE	Р
D9-13	COMB. CONVENTIONAL & T-HANGAR	PRIVATE	Р
STATUS: E -EXI	STING; P-PROPOSED; R-TO BE REMOVED/	RELOCATED	



Stantec Consulting Services Inc. 482 Payne Road

Scarborough ME 04074 U.S.A. Tel. 207.883.3355 Fax. 207.883.3376

www.stantec.com
Copyright Reserved

The Contractor shall verify and be responsible for all dimensions. DO NOT scale the drawing - any errors or omissions shall be reported to Stantec without delay.

The Copyrights to all designs and drawings are the property of Stantec. Reproduction or use for any purpose other than that authorized by Stantec is forbidden.

Consultants

Legend

Notes



O 100' 200 GRAPHIC SCALE

Revision		Ву	Appd.	YY.MM.DD
,				
Issued		Ву	Appd.	YY.MM.DD
File Name: sht_04_terminal_pln.dwg Permit-Seal	LRK Dwn.	ECD Chkd.	JEB Dsgn.	14.10.24 YY.MM.DD

Client/Project
WISCASSET MUNICIPAL AIRPORT

AIRPORT MASTER PLAN UPDATE

WISCASSET, MAINE

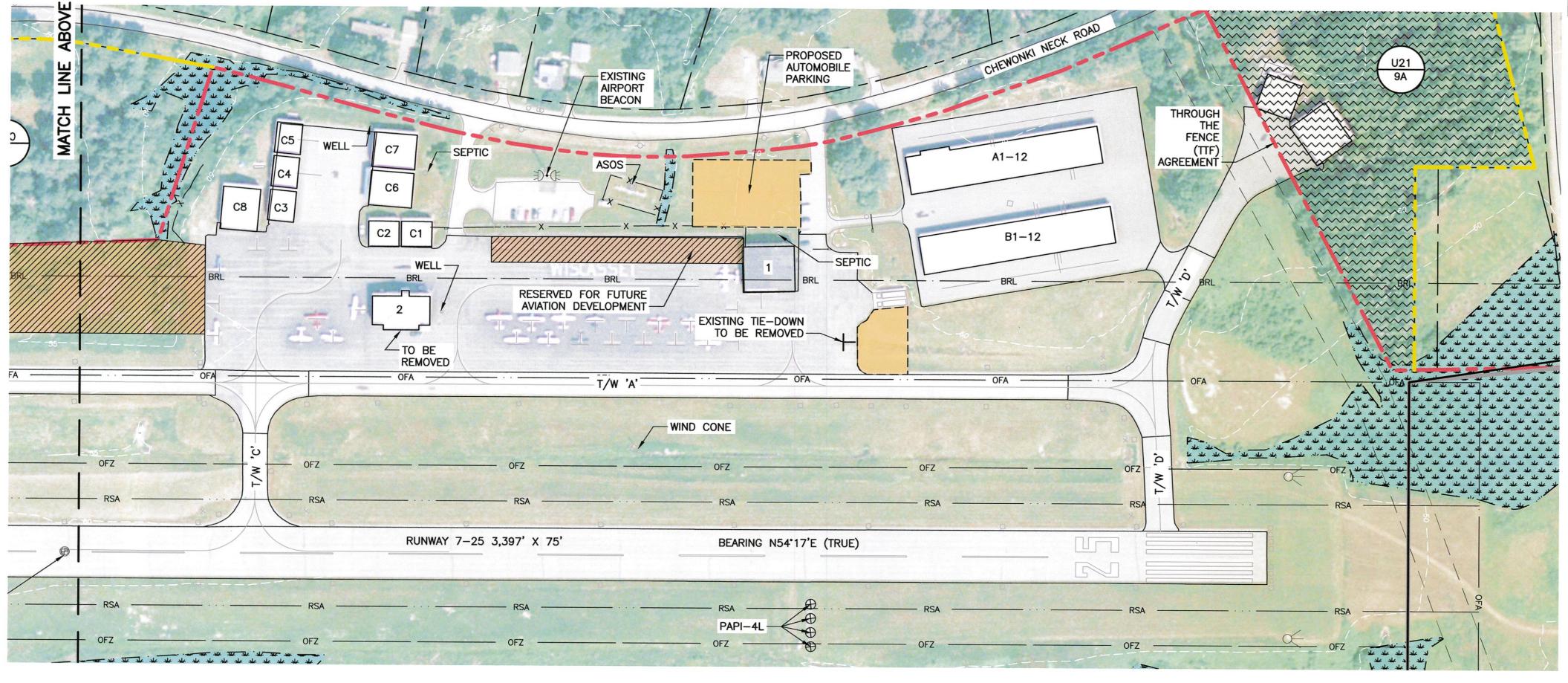
Title

TERMINAL PLAN

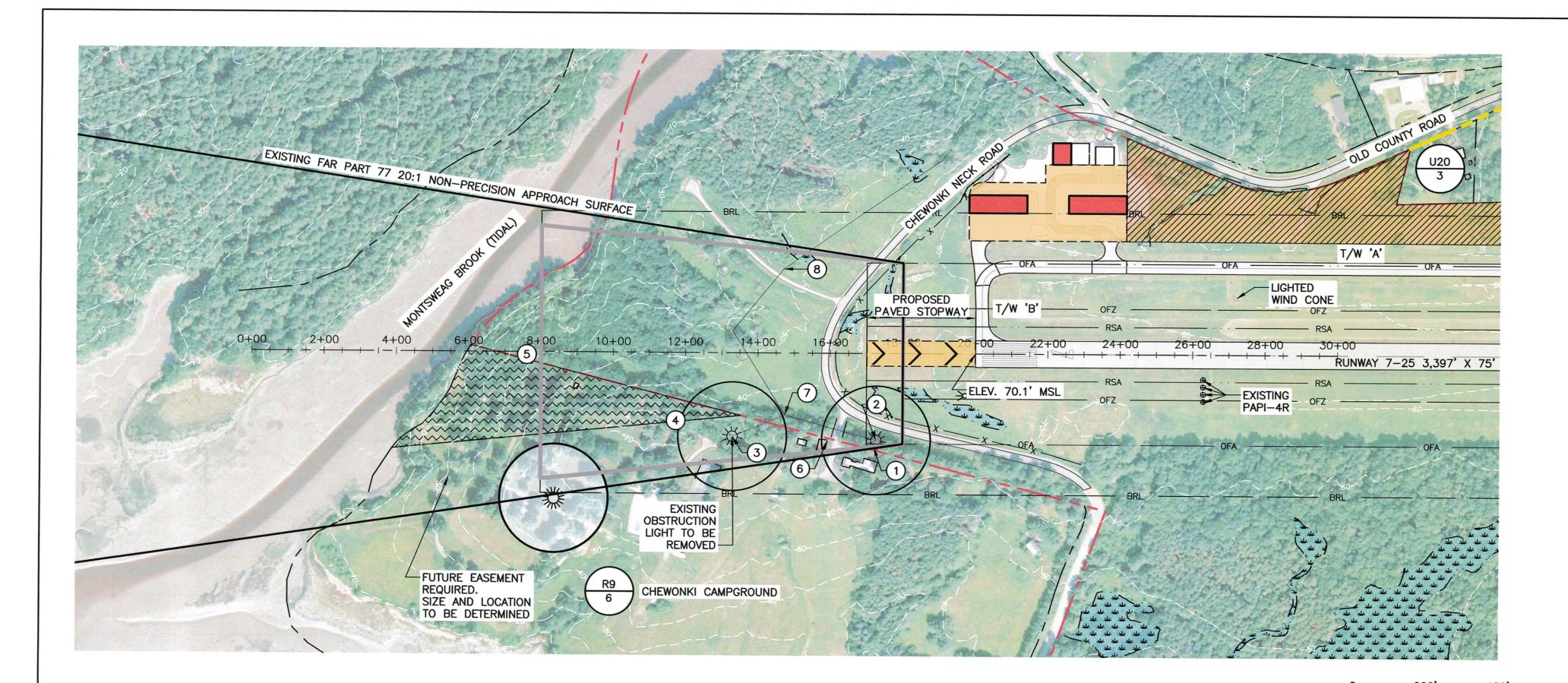
Project No.	Scale	***************************************
195210458	AS NOTED	
Drawing No.	Sheet	Revision

4 of 9

0



ORIGINAL SHEET - ARCH D



LEGEND	EXISTING	PROPOSED
AIRPORT PROPERTY LINE		
ABUTTERS' PROPERTY LINE		N/A
EXISTING 10' CONTOUR	————60————	N/A
FENCE	xx	N/A
PAVEMENT		
REIL	œ-	⇒o
PAPI	⊕⊕⊕	N/A
BUILDINGS		
OBJECT-FREE ZONE (OFZ)	— — OFZ— —	N/A
OBJECT-FREE AREA (OFA)		N/A
RUNWAY SAFETY AREA (RSA)	— · · · — RSA— · · · —	N/A
BUILDING RESTRICTION LINE (BRL)	——·—BRL——·—	N/A
WETLANDS (DELINEATED)	F * * * * * * * * * * * * * * * * * * *	N/A
WATER LINE EASEMENT		N/A
AVIGATION EASEMENT		N/A
FUTURE DEVELOPMENT	N/A	
MAP/LOT	U21 7	N/A
OBSTRUCTION LIGHT	*	*

00	2.	2+00		4-	-00			6+00	0	8	+00		10+	00	12+	.00	14-	-00	16+	-00	18+	00	20+	-00	22+	-00	24+	-00	26+	-00	28+	00	30+
Ш	2.4E	7Z	2.4E	2.4E		2.4E	0	Ö.DE	27.3E	38 7F		38.7E	46.0E	48.1E	45.9E	45.6E	48.0E	50.7E	55.0E	63.5E	67.6E	69.7E	70.2E	69.4E	68.5E	68.1E	67.0E	66.5E	65.8E	65.2E	64.5E	63.3E	62.7E
	_		+		_			_																									
			MOI	NTSV OK (/EAG	_)			/																			100					
								2	/	,									— 등	Z													
								7				~/			EXISTI GRADE	NG			CHEWONKI	Х ОА ———													
								4						7						بر م	PAVE	OPOSE STOP	D PWAY_										
								2											6) /] }	. —		EL.	70.1'	MSL			R	UNWAY	7-25		
								5	ζ.						_	KISTING UTILITY POLES		(8)	1	-BUILI	1 4			RUN	STING IWAY 7	7 END							28
									کر	Č.						CH SU	RFACE	7	STING STRUCT HTS														
										4		>	-PRE	CISION	APPRO			بمكر			1												
									FAR	PAR	20:	, NO.	\sim	٠,	4	ا			ررر	~~	7 (1)——											
						\	EXIS	STING									W (3)		2	AK _												
	Т	T			\		C .			T					T	T		LIG	HTS		\		1	1									

OBJECT NO.	DESCRIPTION	ELEVATION	PENETRATION
1	TREE	130'	+56.3
2	OBSTRUCTION LIGHT	133'	+59.3
3	OBSTRUCTION LIGHT	134'	+40.3
4	TREE	124'	+22.2
5	TREE	112'	-9.5
6	BUILDING CHIMNEY	73'	-7.1
7	UTILITY POLE	92'	+5.1
8	UTILITY POLE	72'	-14.3



Stantec Consulting Services Inc. 482 Payne Road Scarborough ME 04074 U.S.A. Tel. 207.883.3355 Fax. 207.883.3376

www.stantec.com Copyright Reserved

The Contractor shall verify and be responsible for all dimensions. DO NOT scale the drawing - any errors or omissions shall be reported to Stantec without delay.

The Copyrights to all designs and drawings are the property of Stantec. Reproduction or use for any purpose other than that authorized by Stantec is forbidden.

Consultants

Legend

Notes



Revision By Appd. YY.MM.DD By Appd. YY.MM.DD Issued

Permit-Seal

Client/Project WISCASSET MUNICIPAL AIRPORT

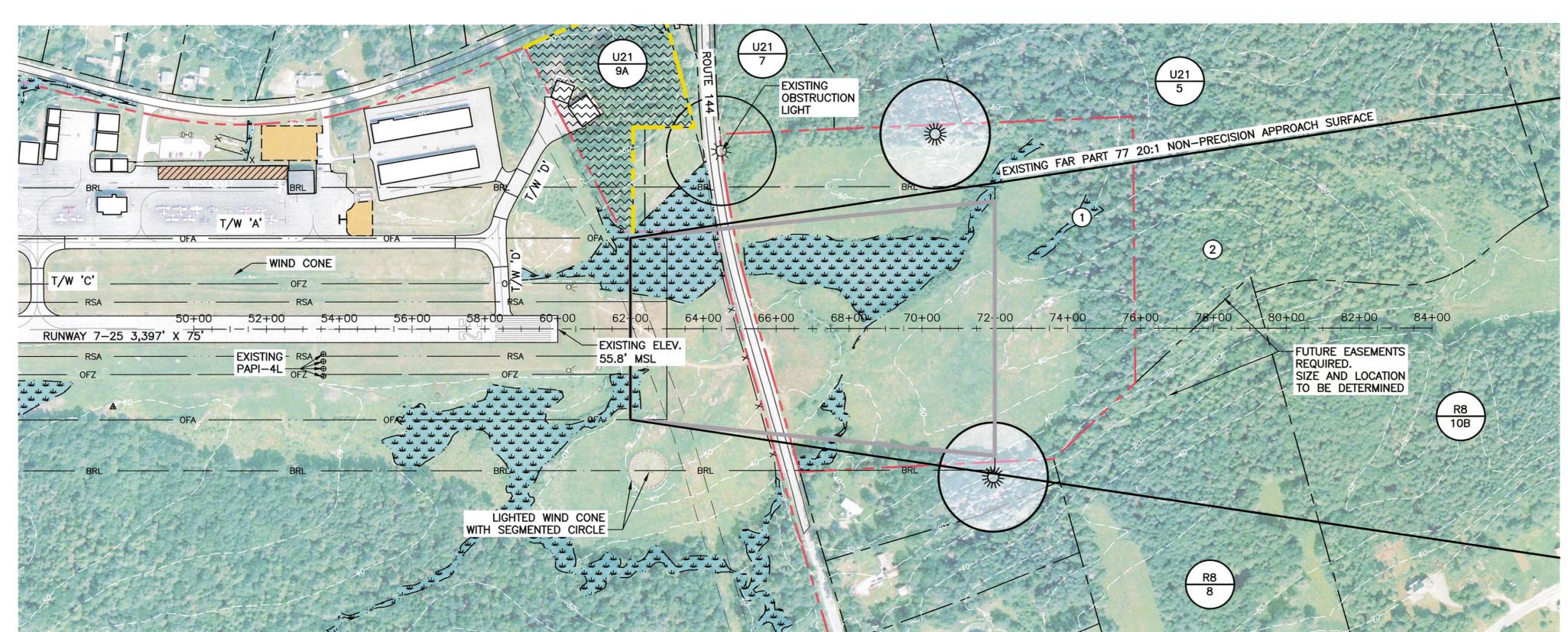
AIRPORT MASTER PLAN UPDATE

WISCASSET, MAINE

RUNWAY 7 PLAN AND PROFILE

Project No.	Scale	
195210458	AS NOTED	
Drawing No.	Sheet	Revision

5 of 9



LEGEND	EXISTING	PROPOSED
AIRPORT PROPERTY LINE		
ABUTTERS' PROPERTY LINE		N/A
EXISTING 10' CONTOUR		N/A
FENCE	x x	N/A
PAVEMENT		
REIL	≪	≯
PAPI	9899	N/A
BUILDINGS	日	
OBJECT-FREE ZONE (OFZ)		N/A
OBJECT-FREE AREA (OFA)	—OFA—	N/A
RUNWAY SAFETY AREA (RSA)	— · · · — RSA — · · · —	N/A
BUILDING RESTRICTION LINE (BRL)		N/A
WETLANDS (DELINEATED)	F * * * * * * * * * * * * * * * * * * *	N/A
WATER LINE EASEMENT		N/A
AVIGATION EASEMENT		N/A
FUTURE DEVELOPMENT	N/A	
MAP/LOT	U21 7	N/A
OBSTRUCTION LIGHT	*	*

DESCRIPTION

TREE

ELEVATION PENETRATION

134'

+12.8

-2.0



Stantec Consulting Services Inc. 482 Payne Road

Scarborough ME 04074 U.S.A. Tel. 207.883.3355 Fax. 207.883.3376 www.stantec.com

Copyright Reserved

The Contractor shall verify and be responsible for all dimensions. DO NOT scale the drawing - any errors or omissions shall be reported to Stantec without delay.

The Copyrights to all designs and drawings are the property of Stantec. Reproduction or use for any purpose other than that authorized by Stantec is forbidden.

Consultants

Legend

NIO



Revision	Ву	Appd.	YY.MM.DD
Issued		Appd.	YY.MM.DD
File Name: sht_05_and_06_plan_and_profile.dwg Dwn. Permit-Seal	ECD Chkd.	JEB Dsgn.	14.10.24 YY.MM.DD
remiii-seai			

Client/Project

WISCASSET MUNICIPAL AIRPORT

AIRPORT MASTER PLAN UPDATE

WISCASSET, MAINE

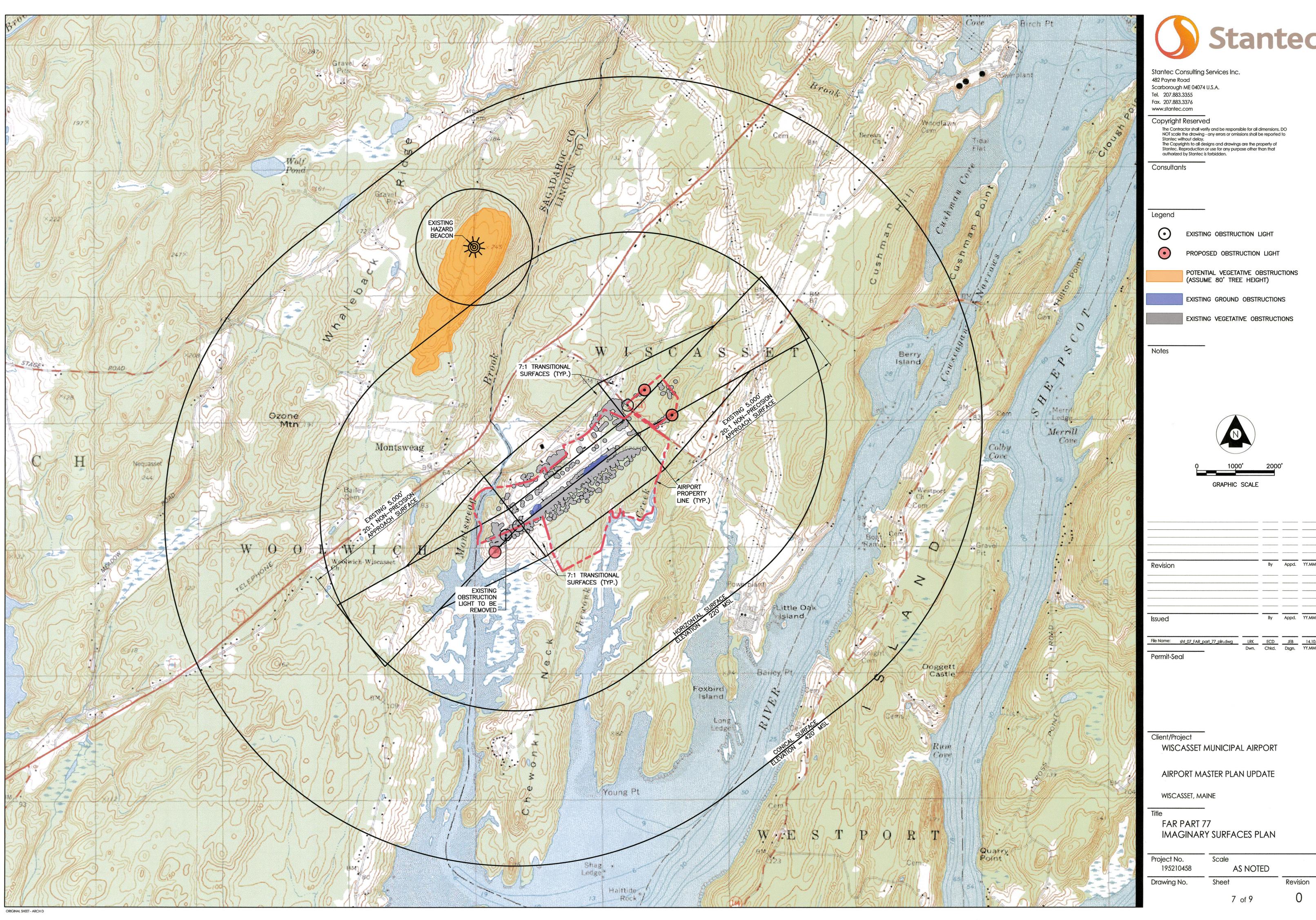
Title

RUNWAY 25 PLAN AND PROFILE

Project No.	Scale	
195210458	AS NOTED	
Drawing No.	Sheet	Revision
		_

+00	52	+00	54	l+00		56+	00	58+	-00	60+	00	62+	00	64+	00	66+	-00	68+	-00	70+	00	72+	00	74+0	00	76+	.00	78+	00	80+	00	82+	00	84+	-00
58.4E	58.2E	7. 00 1.	70.75		57.5E	56.7E	56.7E	56.4E	56.4E	56.0E	54.8E	50.9E	45.4E	45.9E	51.9E	54.5E	53.2E	43.6E	45.0E	50.2E	55.3E	57.6E	63.2E	63.4E	57.5E	Ш	ш	ш	Ш	Ш	ш	Ш	Ш	Ш	
																																	,		0
																																			20
																ROUTE																			40
		RUNV	/AY 7-	25				EL. 5	55.8' M	ASL—					ر ـــا	144					recent		E	XISTING		\									60
							F	/AWNUS	EXIST	END —				E	XISTING	FAR P	ART 11	20:1	~	~~~	~~~	س	£ (80
																			NON-P	RECISION	APPRO	OAO													100
																						CH S	URFACE	£ C.					کی۔	711	~~	بكرر	رگرن	مم	120
														•											m	~~~	m		7						

0 200' 400



LAND USE LEGEND									
SHORELINE RESIDENTIAL									
RESERVED FOR FUTURE AERONAUTICAL USE									
SHORELINE PROTECTION ZONE									

	LEGEND	EXISTING	PROPOSED
	AIRPORT PROPERTY LINE		
	ABUTTERS' PROPERTY LINE		N/A
	EXISTING 10' CONTOUR		N/A
	FENCE	x x	N/A
	PAVEMENT		
	REIL	≪	≫
-	PAPI	8889	N/A
	BUILDINGS	一一一	Park and the second
	OBJECT-FREE ZONE (OFZ)	— — OFZ— —	N/A
	OBJECT-FREE AREA (OFA)		N/A
1	RUNWAY SAFETY AREA (RSA)	— · · · — RSA — · · · —	N/A
	BUILDING RESTRICTION LINE (BRL)	——·—BRL——·—	N/A
	WETLANDS (DELINEATED)	<u>* * * * * * * * * * * * * * * * * * * </u>	N/A
	WATER LINE EASEMENT		N/A
	AVIGATION EASEMENT		N/A
	FUTURE DEVELOPMENT	N/A	
	MAP/LOT	U21 7	N/A
	OBSTRUCTION LIGHT	*	



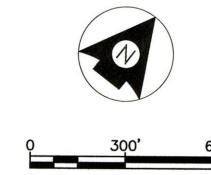
Stantec Consulting Services Inc. 482 Payne Road Scarborough ME 04074 U.S.A. Tel. 207.883.3355 Fax. 207.883.3376

www.stantec.com Copyright Reserved

The Contractor shall verify and be responsible for all dimensions. DO NOT scale the drawing - any errors or omissions shall be reported to Stantec without delay.

The Copyrights to all designs and drawings are the property of Stantec. Reproduction or use for any purpose other than that authorized by Stantec is forbidden.

Consultants



Revision		Ву	Appd.	YY.MM.DD
Issued		Ву	Appd.	YY.MM.DD
File Name: sht_08_land_use_pln.dwg	LRK Dwn.	ECD Chkd.	JEB Dsgn.	14.10.24 YY.MM.DD
Permit-Seal				

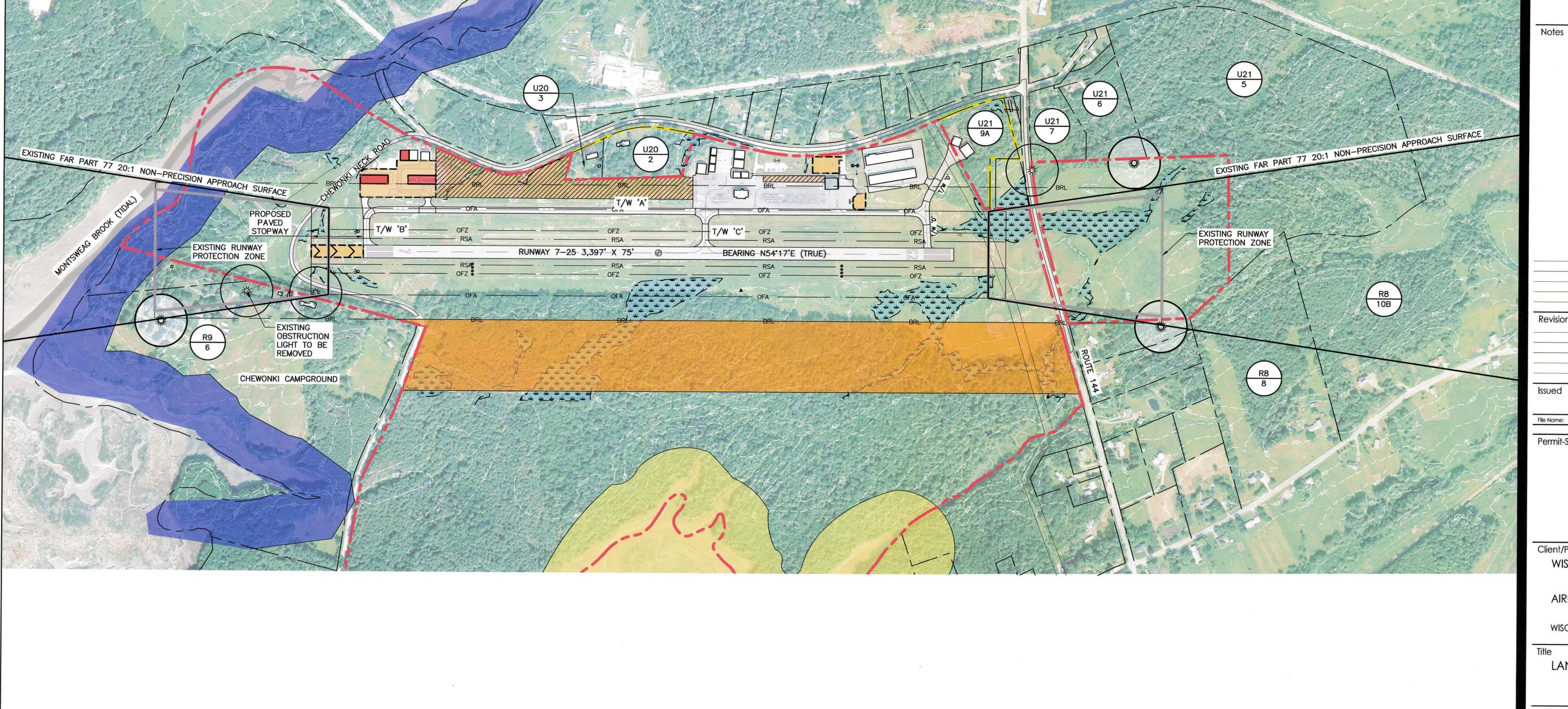
Client/Project WISCASSET MUNICIPAL AIRPORT

AIRPORT MASTER PLAN UPDATE

WISCASSET, MAINE

LAND USE PLAN

Project No. 195210458	Scale AS NOTED	
Drawing No.	Sheet	Revision
		_



ORIGINAL SHEET - ARCH D

