

# Maine Floating Offshore Research Array

#### Public Work Session



July 13, 2021

#### Zoom Meeting Reminders

- MUTE yourself, except when speaking. Press \*6 to mute/unmute on phone.
- RAISE HANDS
  - Use the blue "Raise Hand" function in the participants tab for older Zoom version
  - Scroll on "Reactions" icon bottom of Zoom control bar to find hand raise in newer Zoom
  - Press \*9 to raise hand on phone.
- CHAT function as needed.

TECHNICAL ASSISTANCE Cameron Hager - chager@cbi.org

#### Navigating Our Discussion

#### • Focus on today's objectives.

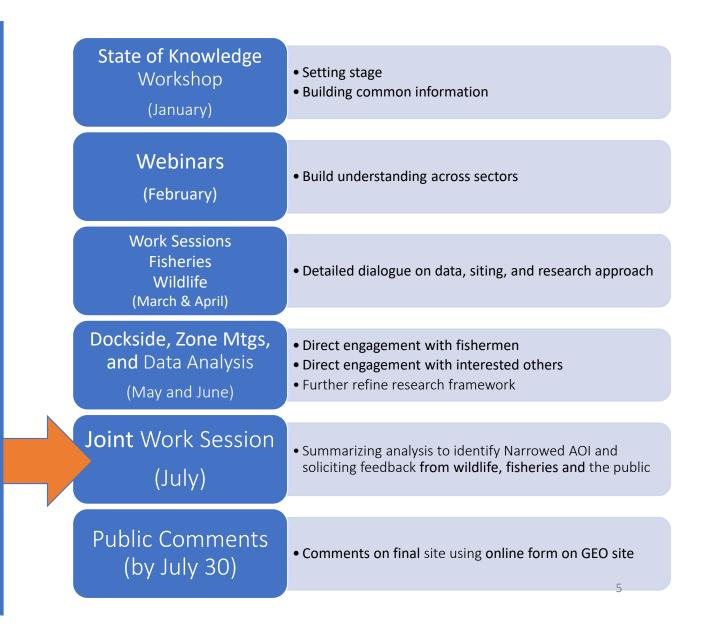
- All questions and comments welcome.
- Listen to learn and speak to share expertise.
- Share the floor: Be mindful of your time to allow others to speak
- Be direct and respectful: Express your views and let others do the same
- Participating in giving advice <u>does not</u> constitute approval nor endorsement of OSW development in the Gulf of Maine generally or the Research Array in particular

# Objectives of Work Sessions

# Provide <u>advice and counsel</u> to the State to help guide its decisions:

- 1. Siting of the research project area and its configuration
- 2. Research themes of interest for the research project
- 3. Other relevant project design elements and concerns to consider

#### Research Array Preapplication Process Dec. 2020 - July 2021



## Agenda

#### 4:00 Welcome and Overview

- 4:10 Update of Legislative Activities
- 4:25 Review of Data & Information
- **5:15 Preferred Area for Siting**
- **5:30 Research Review**
- 5:50 Next Steps
- 6:00 Adjourn

## Why a Floating Research Array?

- Advance Maine's interests in offshore wind prior to commercial-scale leasing in Gulf of Maine
- **Maximize** 10+ years of research and innovation in floating offshore wind
- **Support** UMaine's public-private partnership
- **Work** with fishing, environmental and other marine interests to answer important questions
- **Research** the effects of multiple floating turbines on marine life, fishing and more
- **Use** the experience to inform the work of the offshore wind roadmap and future projects

#### Legislative Update: LD 1619 An Act To Prohibit Offshore Wind Power Development in Territorial Waters and Submerged Lands of the State

- **1. Prohibits installation** of offshore wind turbines or towers in state territorial waters, except for:
  - New England Aqua Ventus/UMaine project
  - A pilot-scale limited-duration project
  - Portside infrastructure to support the offshore wind
  - Transmission infrastructure, subject to conditions
- 2. Requires **strategic plan** by 2023, which will be met through the Roadmap effort.
- 3. Establishes the **Offshore Wind Research Consortium** as an initiative of the Governor's Energy Office (GEO) to coordinate and support offshore wind research projects in the Gulf of Maine.

# Maine's Offshore Wind Research Consortium LD 1619

Requires GEO to "consult with scientific experts to establish an advisory board, which will oversee a research strategy for floating offshore wind projects in the Gulf of Maine".

#### **Required members**:

- Two from organizations representing the lobstering industry
- One from organization representing another fishing industry
- Commissioner of DMR (or designee)
- Two at-large fishermen (individuals from the lobstering and other fishing industries)
- One individual from the recreational charter fishing industry

# Maine's Offshore Wind Research Consortium LD 1619

#### **Research strategy** includes identifying:

- Opportunities and challenges caused by the development of floating offshore wind in the Gulf of Maine
- 2. Methods to avoid and minimize the impact on ecosystems and existing uses
- 3. Ways to realize cost efficiencies in floating offshore wind technology

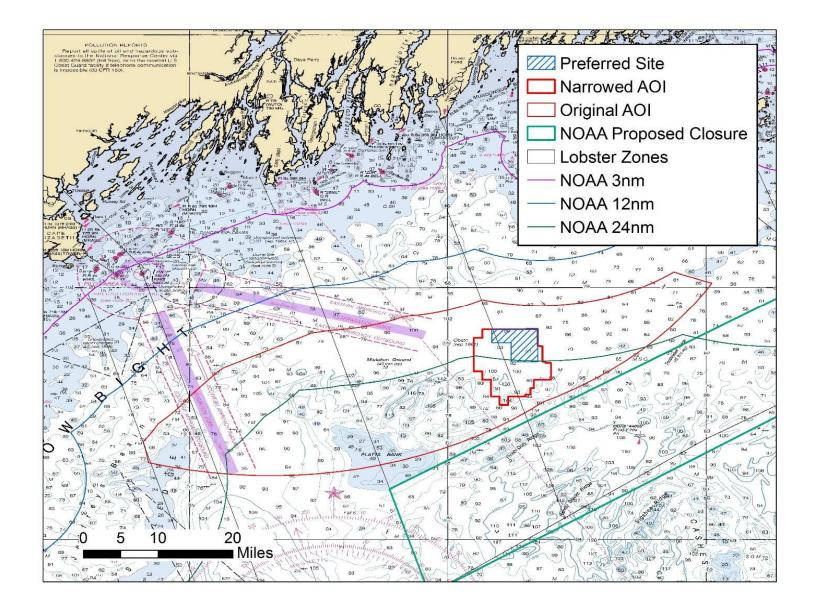
#### State supplemental budget allocated \$3 million to support offshore wind research.

### Legislative Update: LD 336 An Act To

Encourage Research To Support the Maine Offshore Wind Industry

- Directs the Public Utilities
   Commission to negotiate a power purchase agreement (PPA) for a floating offshore wind research array of up to 144 MW at the lowest reasonable cost to ratepayers that enables the project to be built.
- 2. Requires a **study of transmission infrastructure options** for offshore wind, including ways to minimize impacts to the environment and marine users and encourage efficient investment.

# Site Selection: Work to Date



### Initial Siting Criteria

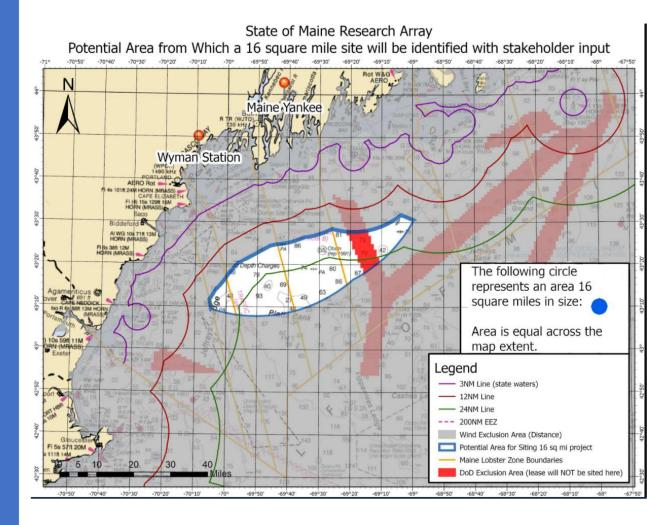
#### **Size and Potential Location**

- 12 turbines or fewer
- 16 square miles or less
- 20-40 miles from mainland
- 150 feet of water minimum
- Near grid interconnection points in Wiscasset or Yarmouth
- Gravel or mud bottom to anchor platforms

#### **Siting Priorities**

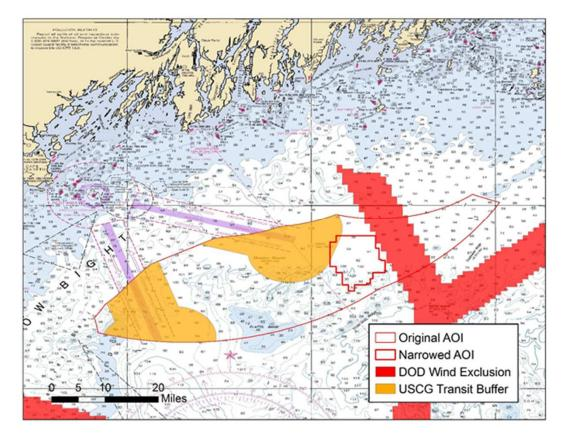
- Minimize conflicts with fishing grounds
- Avoid highly trafficked areas
- Limit visibility from shore

### Research Array Initial Area of Interest (AOI)



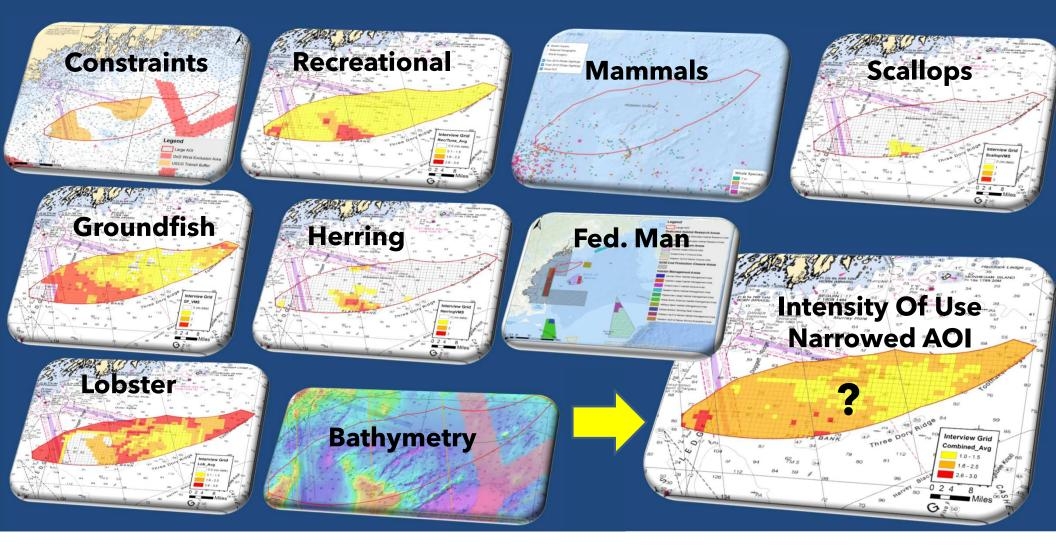
#### Other Siting Considerations

- Vessel traffic and navigation
- Department of Defense



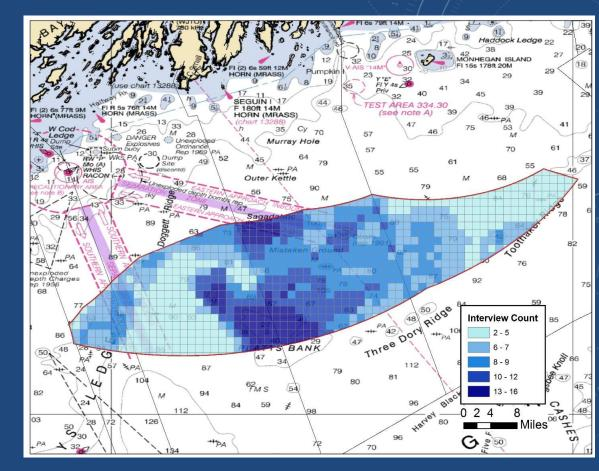


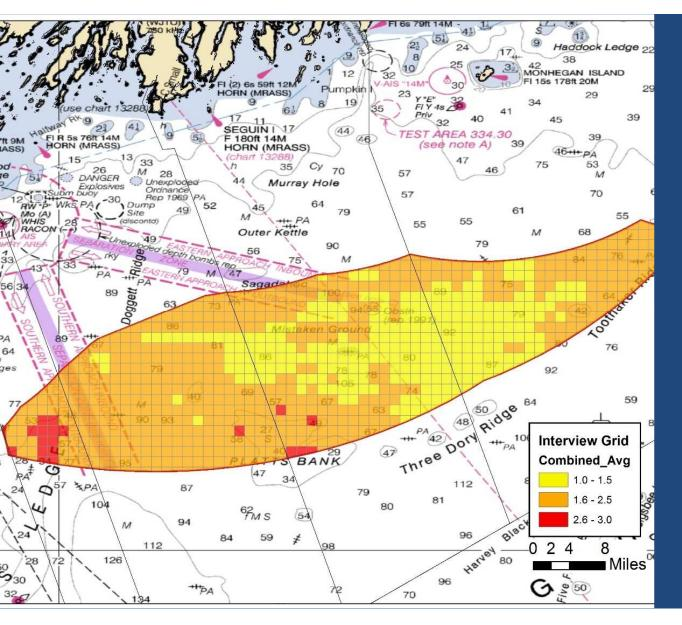
#### **DMR's Assessment Process**



# **INTERVIEW PROCESS**

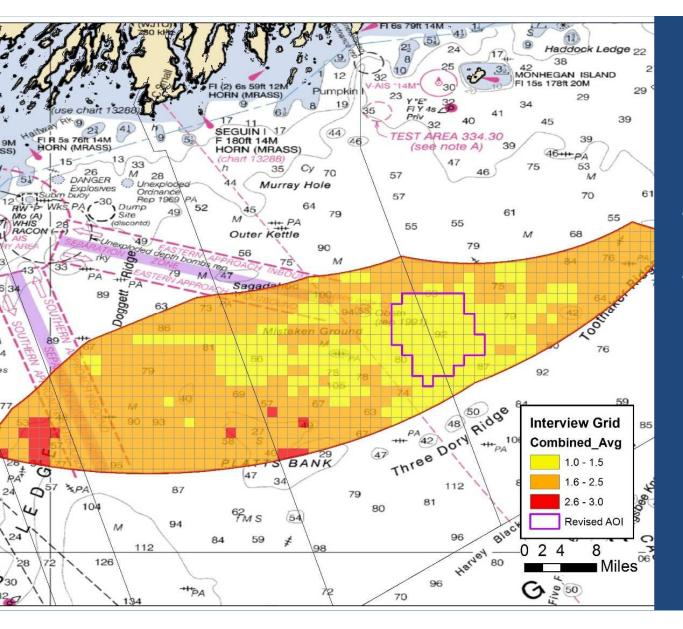
- Deeper understanding of fishing activity
- Provided context to available data
  - Landings, VTR, VMS, Logbooks
- Broad initial survey largely unsuccessful.
- Attempted to cover all areas within AOI
- 26 Interviews





# Combined Fishing Intensity

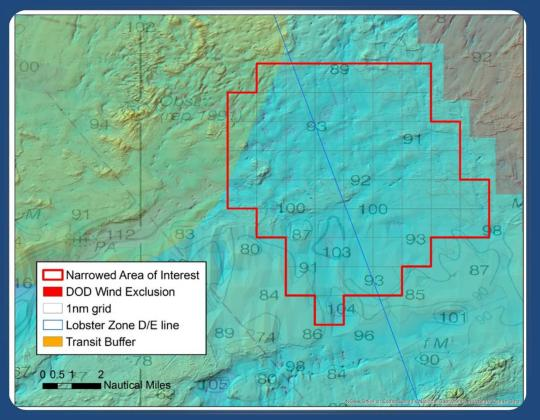
- Each grid was averaged across all fisheries
- The color ramp deemphasizes Platts Bank, but the importance for the areas can not be understated.



# Narrowed Area Of Interest

- Minimizes but does not eliminate impact
- Highest likely impact on GF vessels targeting species in greater than 90 fathoms on mud (Dabs, Monkfish, Witch Flounder)

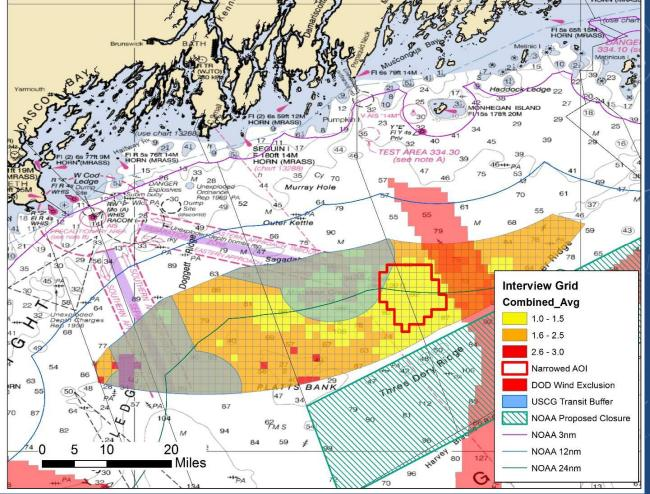
## **Characteristics of the Narrowed AOI**



- 54 square miles (41 square nautical miles, or 34,596 acres)
- 90-100 Fathoms
- Likely soft sediments with a few bedrock outcroppings
- Polychaetes (worms) dominant infauna
- Flatfish (dabs, grey sole, monkfish)
- Inshore groundfish fleet target flatfish
- Smaller than the resolution of the available trawl survey and economic data

# Narrowed AOI Conclusions

- All areas have fishing activity
- Attempted to minimize the conflict within development criteria
- Preferred anchoring habitat impacts species/gear
- Trawl gear activity, perhaps localized impacts
- Synergy wildlife/fisheries
  - Ecosystem and Fisheries Impacts











#### Wildlife Information in the Gulf of Maine

- GOM hosts an impressive list of over 300 species
- More nearshore population information than offshore (e.g. nesting seabird colonies)
- Offshore population information inherently more difficult to acquire
- No comprehensive GOM-wide distribution surveys for all species



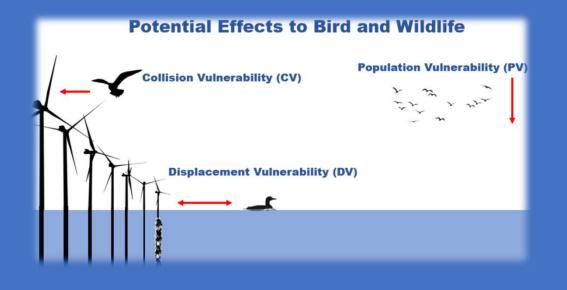
#### Wildlife – Stakeholder Input

- GEO, DMR, and MDIFW met with state and federal agencies/stakeholders over several meetings
  - Stakeholders identified over 20 potentially applicable datasets relevant to offshore wind energy
- Many datasets not directly applicable:
  - o Lacked data applicable to offshore wind
  - Lacked spatial information
  - Did not overlap with Area of Interest

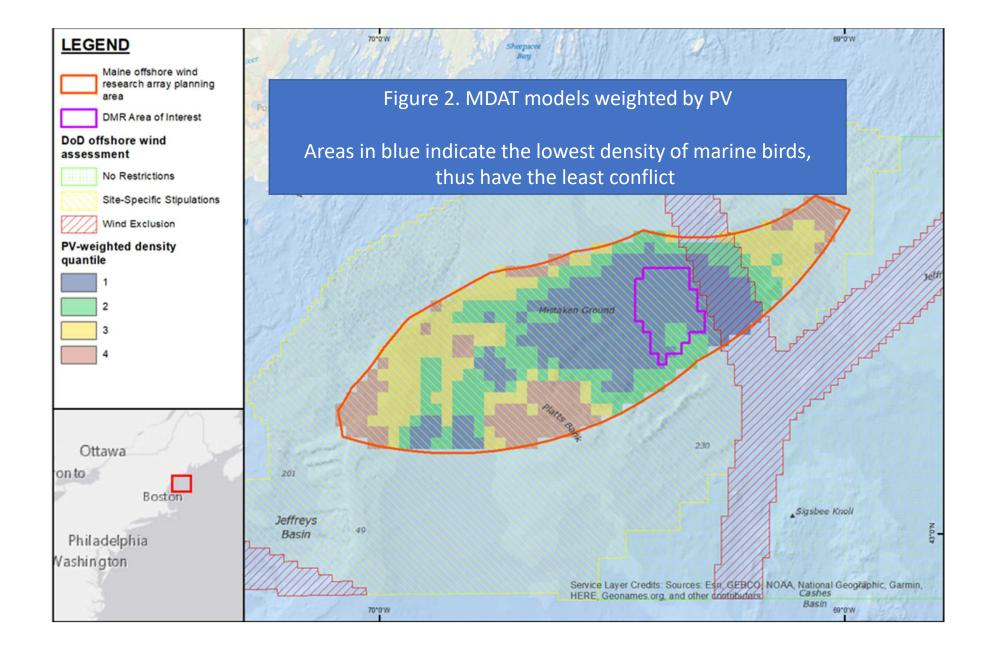


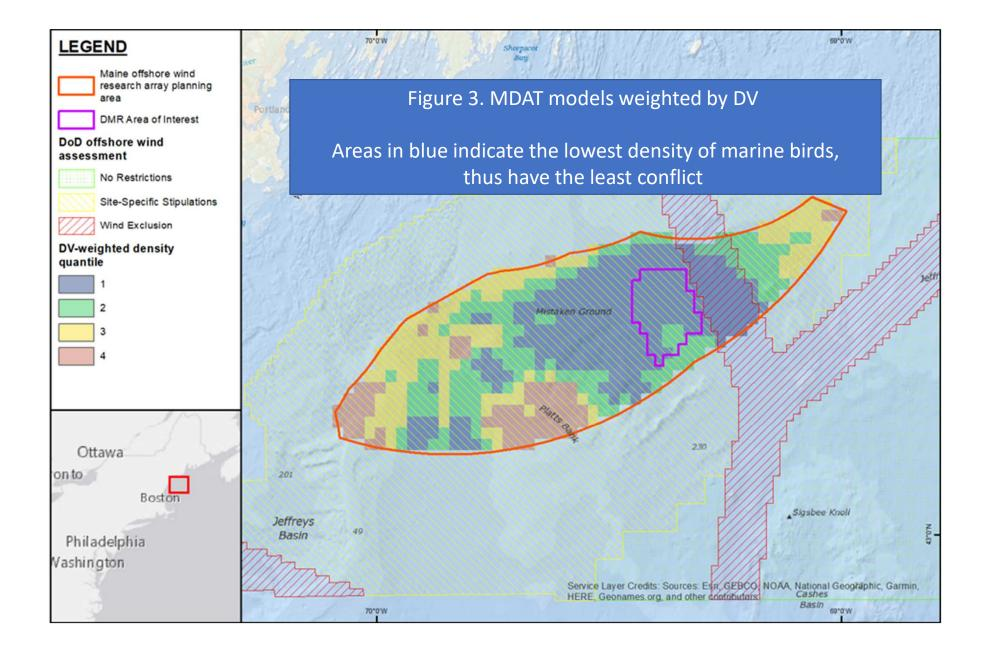
#### <u>MDAT</u>

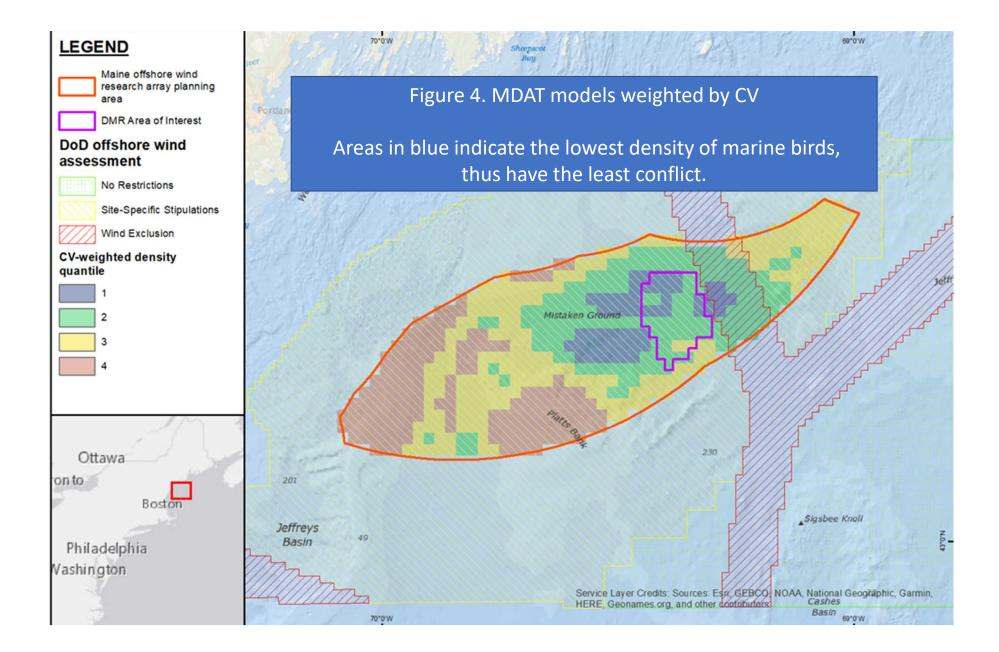
- Due to limited site-specific data, NOAA Marine-life Data Analysis Team (MDAT) models identified as most comprehensive for the AOI
- MDAT useful for:
  - Regional spatiotemporal use patterns
  - Relative abundance
  - Regional distribution
  - Regional seasonal changes
- Downside:
  - o MDAT covers Maine to Florida
  - GOM information in AOI is coarse



- BRI created a series of three maps depicting spatial avian risk for 36 species likely to be present in Research Array area based on:
  - <u>Population Vulnerability (PV)</u>: determined using regional and state vulnerability rankings
  - <u>Collision Vulnerability (CV)</u>: nocturnal flight activity, diurnal flight activity, avoidance, proportion of time within the rotor swept zone, maneuverability in flight, and percentage of time flying
  - <u>Displacement Vulnerability (DV)</u>: accounts for disturbance vulnerability to ship/helicopter traffic, wind facility structures, and species' abilities to use multiple habitats





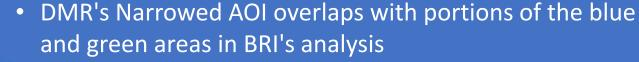


# 

#### Wildlife – Results

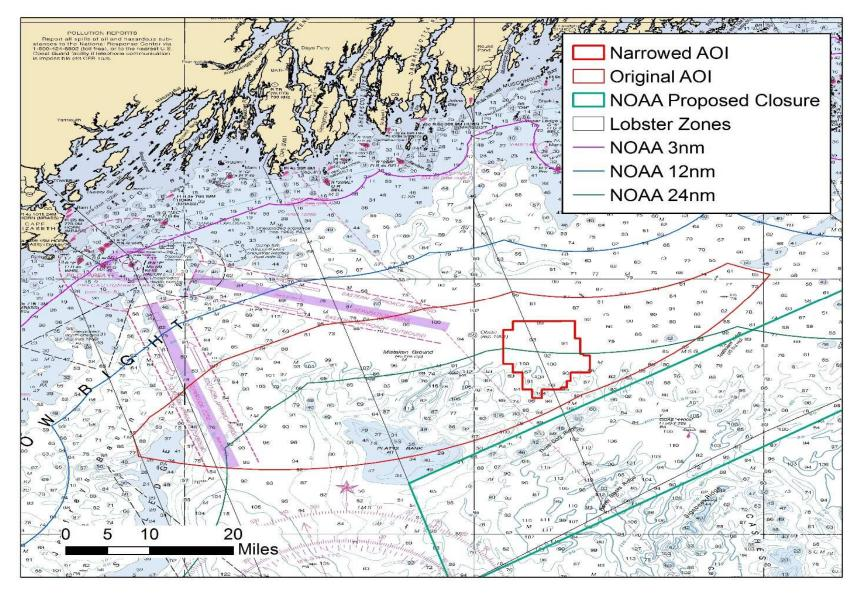
- Lack of data within the Gulf of Maine at a fine scale makes it difficult to draw specific conclusions, especially for rare species
  - Areas to the south of the Gulf of Maine have benefited from substantial large surveys (e.g. MA, NJ, NY, Mid-Atlantic, South Atlantic bight)
- BRI's results suggest lowest potential risk to marine birds around the deeper waters of "Mistaken Ground" and extending east through Platts Basin for about 25– 30 miles (40–50 km) likely due to the area's:
  - $\circ~$  distance from shore
  - $\circ$  water depth
  - lack of significant underwater features

#### Wildlife – Results



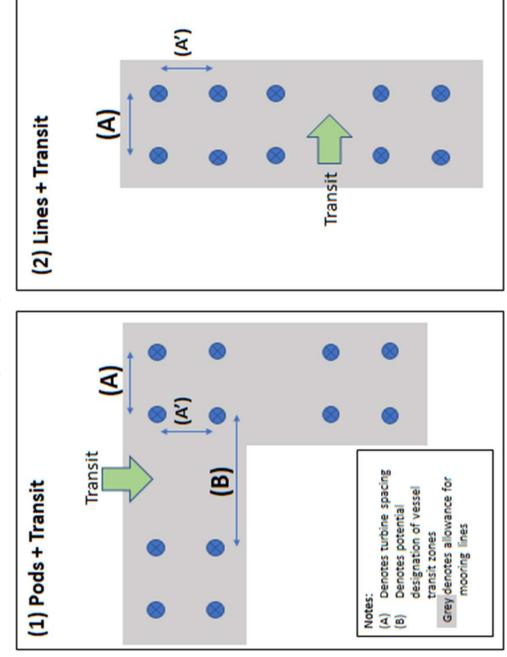
- indicates lower potential risk for both terrestrial and marine wildlife species compared to some other areas of the AOI
- Because other mammalian species are likely to be associated with similar environmental characteristics (e.g., underwater features or distance from shore), the Maine-specific MDAT models currently provide the best available comprehensive information to inform siting in areas that minimize impacts generally to wildlife.

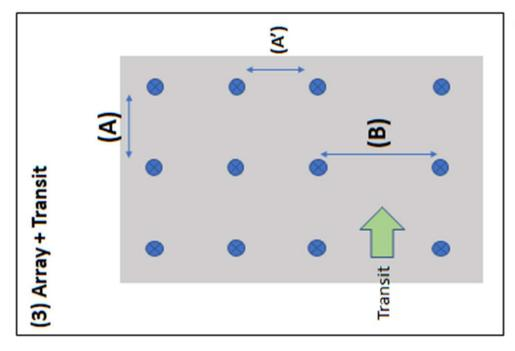




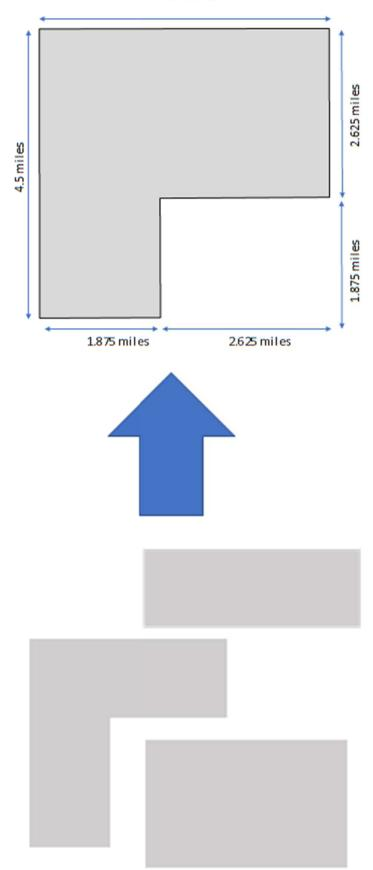
# **Configuration and Preferred Site**

# Potential Array Layouts





Flexible Lease Shape that allows multiple potential layouts




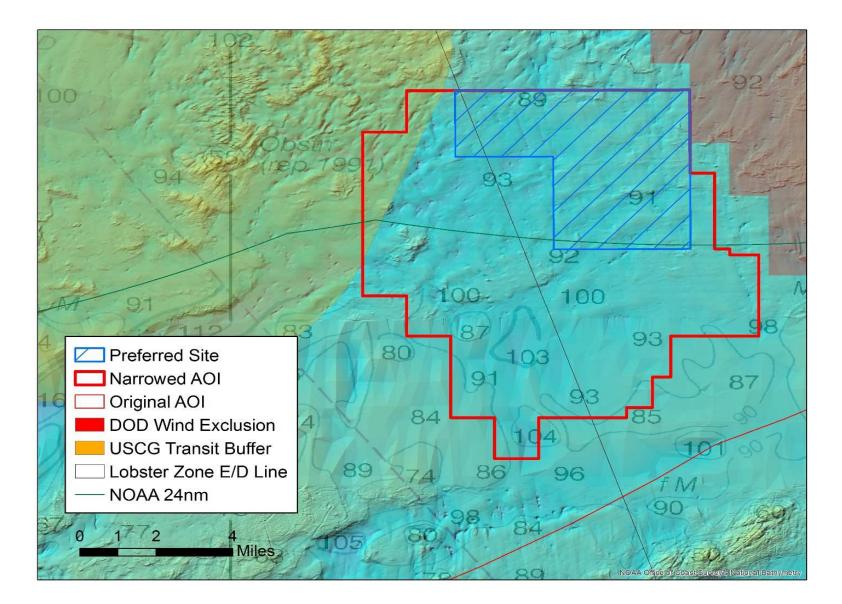
4.5 miles

N


### Other Siting Considerations

- Fishing
- Wildlife
- Bathymetry
- Navigation
- Defense
- Cost





# **Research Framework**



### Research Approach

- Research is the key driver for the array.
- Research objectives will inform:
  - Siting process and decision
  - Project design, layout and operations

#### Initial Key Research Themes Identified:

- Environment and ecological interactions
- Interactions with fishing activity
- Navigation
- Technology research and demonstration, including mooring systems
- Workforce education and training
- Socio-economic and community impacts




### Research Framework

- Process: Input gathered from past sessions, stakeholder conversations, and expert input.
- Research framework is broad umbrella that captures scope of questions that may be explored.

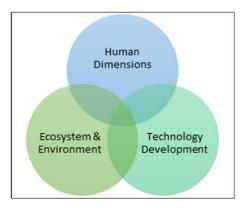
#### Key objectives:

- Reduce conflicts with existing ocean uses
- Maintain coastal community culture and heritage while creating socioeconomic opportunities.
- Monitor ecosystem change
- Support education/workforce/supply chain development.
- Inform future projects by providing recommendations for socially and environmentally responsible development.
- Advance floating wind technology and reduce the levelized cost of offshore wind energy.




#### Research Framework

 Research framework is a broad summary of key areas of potential research, broken into themes:



- Examples of potential research questions, framework does not make decisions
- Research does not include monitoring and survey work required for permitting
- Additional funding will be required to undertake research



Research Framework: Human Dimension

# Understanding where both human conflicts and opportunities exist:

- Fisheries
- Socioeconomic impacts
- Vessel traffic and navigation
- Supply chain and workforce development

# Example questions for **navigation/supply chain workforce**:

- Does the research array have any effects on navigation?
- How do maintenance vessels interact with other vessels within the area?
- Which existing industries can transition to the offshore wind supply chain, particularly for floating?
- What jobs skills and training programs are needed?

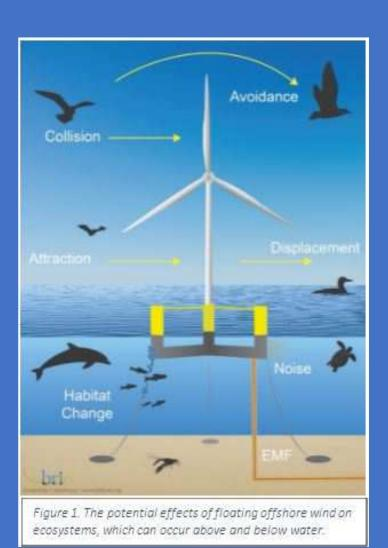


Research Framework: Human Dimension

# Example questions for **fisheries and socioeconomic impacts:**

- What portion of mooring lines will become buried over time and will this enable greater use of mobile or fixed gear operations within the array?
- To what extent will effort be displaced? Will landings be impacted within and nearby the windfarm?
- If fishing gear becomes entangled with the mooring system, how can it be detected and removed efficiently?
- How does the research array directly and indirectly impact employment, and what type of jobs are impacted?
- What impact does the research array have on fishing opportunities, shoreside infrastructure and coastal communities? 46





#### Example questions for ecosystem and environment:

#### **Occurrence**:

- Do cetaceans avoid or swim through research array? •
- Are bats present at the array and how does use relate to • weather and time of year?
- How do fish and wildlife distribution and abundance • change?

#### **Optimizing co-existence with ecosystem:**

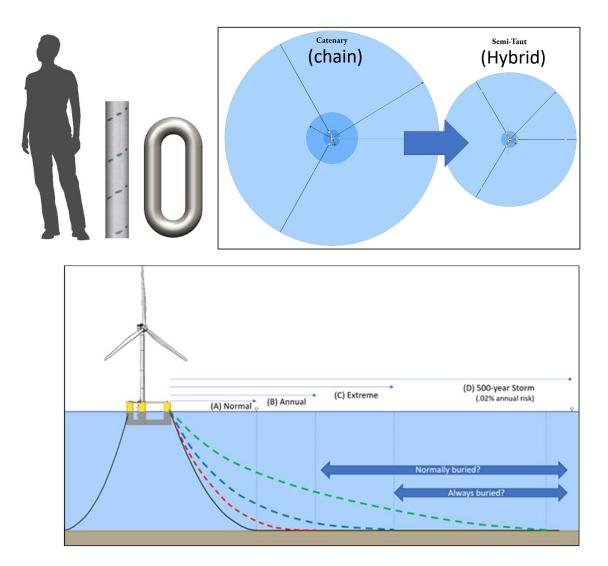
- Are there surface current changes that impact larval/plankton community due to these structures?
- Are marine birds attracted to the turbines because of increased foraging opportunities?

#### **Turbine and research array:** •

- How does the research array change baseline noise levels and, if so, what are the potential effects to marine species?
- Are whales at risk of secondary entanglement with derelict fishing gear caught on array cables?
- Does EMF of dynamic or buried cables alter the • behavior of benthic resources?

#### **Examples of Technical Research**

- Anchor line optimization for Gulf of Maine where bedrock may be encountered
- Behavior of mooring/anchor systems over time and how changes can be communicated to fishermen
- Best apparatus to launch a completed foundation – one that can accommodate multiples uses
- How to create a local serial production facility so that the foundations can be built predominantly in Maine, creating local jobs

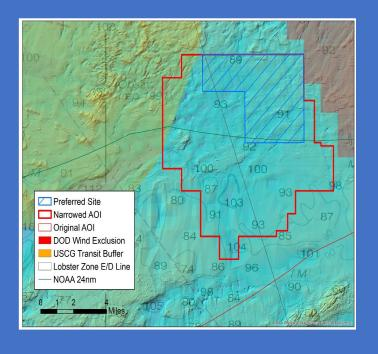


### Research Framework Next Steps

- Finalize research framework for BOEM application.
- Determine timing of monitoring beyond what is required for permitting.
- Work on standing up legislatively-directed research consortium.
- Develop research plan and seek additional funding.

# **Steps to Finalize Proposal**

# Next Steps: Final Site



- GEO will consider public feedback received by July 30th via online form: <u>https://www.maine.gov/energy/initiatives/offs</u> horewind/researcharray/siting
- GEO seeks input on the preferred site and any additional information to inform its final decision on a 16-square-mile site within the Narrowed Area of Interest.
- GEO will identify a final site and research framework based on:
  - Additional data/information by the 30<sup>th</sup> and
  - Known data and information gathered to date.

# Next Steps: Application

# **Steps to finalize State Application for Federal Research Lease:**

- Finalize site and research framework
- Submit application to BOEM in summer

#### **Substance of Application:**

- Specific lease area requested:
  - Approx. 16 sq mile site
  - Will include map/outline of lease
  - Will not include turbine locations
- General description of project and objectives
- Available site characteristics
- Research framework

## Next Steps: Post Submittal

#### **BOEM Review:**

- 1. Public notice
- 2. NEPA review, including public comment
- 3. Decision on final research lease issuance

#### Work Ahead on Research Array:

- 1. Gather site specific information to inform construction and operations plan (cop);
- 2. State/developer submits detailed project plan (cop) to BOEM;
- 3. NEPA review on plan, including public comment, and consultations with other agencies, including incidental take authorization (MMPA) and ESA consultation.

Surveys and permitting expected to take a few years and will include interaction with researcher/ public through official public comment and 54 additional stakeholder outreach.



### Links to the Roadmap

### Roadmap to the Research Array

#### The Roadmap Working Groups will:

- Provide input pre-survey priorities, research priorities, and inform creation of future state consortium
- Anticipate and help fulfill needs for Maine's supply chain, workforce, ports, and interconnection to support the research array
- Identify priority considerations for Maine's input to BOEM's future leasing process

### Multiple Ways to Engage

- *Thank you* for your participation and engagement.
- Respond to feedback form by July 30<sup>th</sup> <u>https://www.maine.gov/energy/initiatives/</u> <u>offshorewind/researcharray/siting</u>
- Review materials and sign up for interested parties list on GEO webpage: <u>www.maine.gov/energy/initiatives/offshor</u> <u>ewind</u>
- Follow the Roadmap effort July 14th Advisory Committee meeting

