

STATE OF MAINE DEPARTMENT OF PUBLIC SAFETY

Paul R. LePage, Governor

John E. Morris, Commissioner Department of Public Safety

Robert A. Williams, Chief Maine State Police

Christopher B. Grotton, Major Support Services Division

ACKNOWLEDGMENTS

The Maine State Police would like to express its appreciation to the following personnel who assisted in this publication:

UCR DIVISION

Lt. Jackie Theriault, Sergeant Jonathan Wilson, Supervisors Jessica L. Cummings, Publication Coordinator

PUBLIC INFORMATION OFFICER

Stephen H. McCausland

MANAGEMENT INFORMATION SERVICES

Steven A. Francoeur, Systems Analyst Michael Swanholm, Senior Information Support Specialist

The UCR Program is grateful for the continued support and cooperation from all submitting agencies, Maine Chiefs of Police Association and the Maine Sheriffs Association.

This publication is issued by the Maine Department of Public Safety, Maine State Police, as authorized by MRSA Title 25, §1544, to inform the Governor, Legislature and law enforcement agencies of the nature and extent of crime in the State of Maine.

Prepared by: Uniform Crime Reporting Division 45 Commerce Drive, Suite 1, Augusta, Maine 04333-0042 (207) 624-7276



STATE OF MAINE Department of Public Safety Maine State Police 104 State House Station Augusta, Maine 04333-0042

PAUL R. LEPAGE GOVERNOR

JOHN E. MORRIS COMMISSIONER COL. ROBERT A.W ILLIAMS CHIEF

LT. COL. JOHN COTE DEPUTY CHIEF

October 10, 2018

Honorable Paul R. LePage Governor, State of Maine 1 State House Station Augusta, ME 04333-0001

Dear Governor LePage:

It is my privilege to submit to you and the members of the 128th Legislature the "2017 Crimes in Maine Annual Report" pursuant to section 1544 of Title 25 of the Maine Revised Statutes Annotated. This report is the product of the cooperative collection and submission efforts of more than 134 municipal, county and state law enforcement agencies in Maine to the Uniform Crime Reporting Unit of the Maine State Police.

Uniform Crime Reporting data provides law enforcement administrators, lawmakers, special interest groups and the public with valuable information that supports the formulation of public safety policy in the areas of law enforcement and crime prevention.

It is encouraging to note that crime in Maine has decreased for five consecutive years. The statistics continue to show that Maine is one of the safest places in the nation to live. This fact is related directly to the hard work and cooperation that exists within Maine's law enforcement community and its many partners in the public and private sectors.

We are sincerely grateful for the continued participation by Maine's police chiefs and sheriffs in the valuable program.

Sincerely,

in con

Colonel John Cote Maine State Police

INTEGRITY * FAIRNESS * COMPASSION * EXCELLENCE Offices located at: Central Maine Commerce Center, 45 Commerce Dr., Suite. 1, Augusta, ME 04333-0042 (207) 624-7200 (Voice) (207) 287-3659 (TDD) (207) 287-3042 (Fax)

4

DEDICATION -

DEDICATION

This publication is dedicated to Maine's fallen heroes, the 85 police officers who have died in the line of duty. Their names are engraved in granite on the Maine Law Enforcement Officer's Memorial in Augusta, next to the State House. The memorial was dedicated on May 25, 1991, following a fund-raising effort by the Maine Chiefs of Police Association. Uniform Crime Reporting assisted that effort by providing historical research on each officer.

The Maine Uniform Crime Reporting Program joins the criminal justice community in the state of Maine in extending sincere sympathy to the families of these law enforcement officers killed in the line of duty in Maine's history.

EBENEZER PARKER

Jan. 1808 Cumberland SO

JOHN T. DOWNES Jan. 28, 1811 Washington SO

JAMES P. ROBBINS June 14, 1879 Rockland PD

WILLIAM LAWRENCE Sept. 3, 1883 Bath PD

THOMAS F. MALLOY Oct. 9, 1884 Kennebec SO

RUFUS R. LISHNESS Nov. 4, 1884 Augusta PD

CHARLES W. NILES Nov. 8, 1886 Maine Warden Service

LYMAN O. HILL Nov. 8, 1886 Maine Warden Service

GRANVILLE A. HAYDEN Apr. 30, 1893 Aroostook SO

HARRISON A. WHITMAN Nov. 18, 1893 Oxford SO

PATRICK H. JORDON Mar. 7, 1903 Bangor PD

JOHN WEBSTER Nov. 22, 1911 Hancock SO

EDWARD FINN Nov. 22, 1911 Hancock SO MAURICE D. BEANE June 18, 1913 Passadumkeag PD

HAROLD C. HILLMAN Dec. 21, 1914 Aroostook SO

CHARLES E. McINTOSH Dec. 16, 1915 Portland PD

JOSEPH GOULET June 15, 1920 Biddeford PD

ARTHUR G. DEAG July 19, 1921 Maine Warden Service

LESLIE ROBINSON Oct. 8, 1921 Maine Warden Service

MERTLEY E. JOHNSTON Nov. 14, 1922 Maine Warden Service

DAVID F. BROWN Nov. 14, 1922 Maine Warden Service

EMERY O. GOOCH Aug. 9, 1924 Maine State Police

FRED A. FOSTER Aug. 30, 1925 Maine State Police

LEE H. PARKER Sept. 1, 1927 Maine Warden Service

FRANK C. WING Aug. 19, 1928 Maine State Police

SELDON L. JONES May 17, 1930 Augusta PD MICHAEL T. CONNOLLY Aug. 15, 1930 Portland PD

HANS P. SMITH Sept. 16, 1930 Portland PD

JOSEPH HONORE DUTREMBLE Apr. 8, 1932 Biddeford PD

EDWARD F. O'DONNELL July 29, 1932 Biddeford PD

FRANK H. CURTIS Nov. 18, 1932 Aroostook SO

REUBEN BLACKMAN May 5, 1933 Lincoln SO

JEAN BABTISTE JALBERT May 13, 1933 Maine Warden Service

ROBERT L. MOORE Oct. 22, 1935 Maine Warden Service

THOMAS E. GIGGEY Nov. 24, 1936 Ft. Fairfield PD

JOHN D. CHAPMAN Feb. 16, 1938 Rockland PD

THAXTER M. REARDON June 5, 1938 Millinocket PD

KARL A. JACOBSON Nov. 13, 1958 National Park Service

E. DEAN PRAY Aug. 20, 1940 Cumberland SO

RANDALL E. SHELLEY

June 3, 1946 Maine Warden Service

CLAUDE W. KIMBALL Sept. 17, 1948 Penobscot SO

NORMAN C. PHILBRICK July 7, 1949 Auburn PD

FRANCIS A. MURRAY June 28, 1950 Bangor PD

HOWARD W. EYE Aug. 18, 1951 Calais PD

GEORGE E. TOWNSEND Aug. 27, 1956 Maine Warden Service

PAUL J. SIMARD July 7, 1958 Lewiston PD

PIERRE A. HARNOIS May 14, 1959 Westbrook PD

FRANK E. ROSS JR. Sept. 4, 1959 Knox SO

FRANK J. BUZYNSKI Sept. 4, 1959 Knox SO

JOHN E. SUTTON Sept. 20, 1963 U. of M. Orono PD

CHARLES C. BLACK July 9, 1964 Maine State Police

HERBERT E. TOWNE Nov. 18, 1964 Newport PD

RALPH W. HEATH Oct. 29, 1965 Baxter State Park

DALE A. MacDONALD Nov. 26, 1965 Somerset SO

RALPH A. CHASE Jan. 1, 1966 Gardiner PD JEAN C. MONDVILLE Oct. 29, 1966 Biddeford PD

R. LYLE FROST JR. July 1, 1968 Maine Warden Service

RICHARD E. VARNEY Sept. 27, 1972 Maine Warden Service

ELLIOTT S. JOHNSON Sept. 1, 1973 Thomaston PD

LOUIS E. DAIGLE Nov. 6, 1974 Madawaska PD

FRANK H. ELLIOTT Dec. 15, 1976 Thomaston PD

CHARLES J. WILSON Mar. 2, 1977 Penobscot SO

TIMOTHY L. WILLARD Dec. 29, 1978 Paris PD

THOMAS J. MERRY July 12, 1980 Maine State Police

RODNEY C. BONNEY Apr. 6, 1981 Auburn PD

CARROLL W. MILLETT Mar. 17, 1982 Paris PD

ROBERT J. GALLANT Sept. 11, 1982 Berwick PD

DONALD E. DAVEY July 30, 1984 Lincoln SO

MICHAEL R. VEILLEUX June 17, 1986 Maine State Police

JEFFREY L. BULL May 9, 1987 Lebanon PD

DAVID R. PAYNE July 23, 1988 Lewiston PD JOSIAH B. MAHAR Sept. 23, 1988 US Border Patrol

GILES R. LANDRY Mar. 31, 1989 Maine State Police

WILLIAM A. WILLIAMS Oct. 13, 1989 Oxford SO

JIM SWINT Oct. 1, 1990 Brunswick PD

WILLIAM F. HANRAHAN Nov. 21, 1992 Maine Warden Service

JEFFREY S. PAROLA Nov. 13, 1994 Maine State Police

JAMES A. GRIFFITH April 15, 1996 Maine State Police

GLENN STRANGE Oct. 17, 1997 Maine State Police

NORMAN J. DUBE Nov. 7, 1997 Aroostook SO

CHARLES R. BAKER SR. Dec. 18, 1999 Somerset SO

DAVID RANCOURT Nov. 4, 2006 Androscoggin SO

DARYL R. GORDON March 24, 2011 Maine Warden Service

NATHAN M. DESJARDINS June 6, 2017 Fryeburg PD

MERLE D. NILES May 29, 1961 Bath PD

TABLE OF CONTENTS

Crime in Maine — Highlights and Crime Clock	
Crime Summary (Ten-Year Trend)	
Introduction	
National UCR Reporting System	
Maine UCR Program Development	
Crime Factors	
UCR Potential Uses	
Objectives of Uniform Crime Reporting	
Crime Index	
Reporting Procedure	
Verification Procedure	
Statement of Policy for Release of UCR Statistical Information	
Profile of the State of Maine	
Crime Rates, Crime by County	
Comparative and Clearance Data — State, New England, National	
Index Crimes	
Violent Crimes	
Property Crimes	
Murder and Non-negligent Manslaughter	
Rape	
Robbery	
Aggravated Assault	
Domestic Violence	
Burglary	
Larceny-Theft	
Motor Vehicle Theft	
Arson	
Hate Crime	
Stolen and Recovered Property Values	
Clearance Rate	
Arrest Data	
Arrests by Agency	
Number of Persons Arrested by Age Category	
Total State Arrests by Age, Sex, Offense Classification	
Ten-Year Arrest Data	
Arrests — Drug and Liquor Violations	
Police Employment Data	
Assaults on Law Enforcement Officers	
County Crime Analysis	
Community Profile	
Classification of Offenses	
Calculation of Rates	
Authority	

CRIME IN MAINE 2017 — HIGHLIGHTS



During 2017 the crime clock average in Maine reflected the following:

VIOLENT CRIMES: 1 every 5 hours, 30 minutes	1 Murder every 17 days, 9 hours, 9 minutes
-	1 Rape every 19 hours, 33 minutes
	1 Robbery every 35 hours, 28 minutes
	1 Aggravated Assault every 10 hours, 1 minute
PROPERTY CRIMES: 1 every 26 minutes	1 Burglary every 2 hours, 38 minutes, 30 seconds
	1 Larceny every 32 minutes, 55 seconds
	1 Motor Vehicle Theft every 11 hours, 4 minutes
	1 Arson every 2 days, 16 hours, 25 minutes
CRIME RATE	
	Offense per 1,000 residents of the state. Local and
	county rates are based on their individual populations.
	The State Crime Rate for 2017 was 16.32 per 1,000. The
	comparable rate for 2016 was 17.84. The 2017 state
	population is estimated at 1,335,907 persons.
INDEX OFFENSES	
	during 2017 — a decrease of 1,945 offenses (8.2%)
	from the 23,748 similar offenses reported in 2016.
VIOLENT CRIMES	Murder, Rape, Robbery and Aggravated Assault make
VIOLENT CRIMES	up the Violent Crimes category. Violent crimes as a
VIOLENT CRIMES	up the Violent Crimes category. Violent crimes as a group decreased by 78 offenses from 2016 for a 4.7%
VIOLENT CRIMES	up the Violent Crimes category. Violent crimes as a group decreased by 78 offenses from 2016 for a 4.7% decrease. During 2017 violent crimes totaled 1,591,
VIOLENT CRIMES	up the Violent Crimes category. Violent crimes as a group decreased by 78 offenses from 2016 for a 4.7% decrease. During 2017 violent crimes totaled 1,591, compared to a 2016 total of 1,669. Violent crimes
VIOLENT CRIMES	up the Violent Crimes category. Violent crimes as a group decreased by 78 offenses from 2016 for a 4.7% decrease. During 2017 violent crimes totaled 1,591, compared to a 2016 total of 1,669. Violent crimes accounted for 7.3% of all reported index crimes (7.0%
VIOLENT CRIMES	up the Violent Crimes category. Violent crimes as a group decreased by 78 offenses from 2016 for a 4.7% decrease. During 2017 violent crimes totaled 1,591, compared to a 2016 total of 1,669. Violent crimes accounted for 7.3% of all reported index crimes (7.0% in 2016) and represent a crime rate of 1.19 per 1,000
VIOLENT CRIMES	up the Violent Crimes category. Violent crimes as a group decreased by 78 offenses from 2016 for a 4.7% decrease. During 2017 violent crimes totaled 1,591, compared to a 2016 total of 1,669. Violent crimes accounted for 7.3% of all reported index crimes (7.0%
VIOLENT CRIMES	up the Violent Crimes category. Violent crimes as a group decreased by 78 offenses from 2016 for a 4.7% decrease. During 2017 violent crimes totaled 1,591, compared to a 2016 total of 1,669. Violent crimes accounted for 7.3% of all reported index crimes (7.0% in 2016) and represent a crime rate of 1.19 per 1,000 population.
	up the Violent Crimes category. Violent crimes as a group decreased by 78 offenses from 2016 for a 4.7% decrease. During 2017 violent crimes totaled 1,591, compared to a 2016 total of 1,669. Violent crimes accounted for 7.3% of all reported index crimes (7.0% in 2016) and represent a crime rate of 1.19 per 1,000 population. Property Crimes, consisting of Burglary, Larceny, Motor Vehicle Theft and Arson, fell in 2017 by 1,867 offenses
	up the Violent Crimes category. Violent crimes as a group decreased by 78 offenses from 2016 for a 4.7% decrease. During 2017 violent crimes totaled 1,591, compared to a 2016 total of 1,669. Violent crimes accounted for 7.3% of all reported index crimes (7.0% in 2016) and represent a crime rate of 1.19 per 1,000 population.
	up the Violent Crimes category. Violent crimes as a group decreased by 78 offenses from 2016 for a 4.7% decrease. During 2017 violent crimes totaled 1,591, compared to a 2016 total of 1,669. Violent crimes accounted for 7.3% of all reported index crimes (7.0% in 2016) and represent a crime rate of 1.19 per 1,000 population. Property Crimes, consisting of Burglary, Larceny, Motor Vehicle Theft and Arson, fell in 2017 by 1,867 offenses (8.5%) from 2016. There were 20,212 offenses reported in 2017 with 22,079 being shown for 2016. Property
	up the Violent Crimes category. Violent crimes as a group decreased by 78 offenses from 2016 for a 4.7% decrease. During 2017 violent crimes totaled 1,591, compared to a 2016 total of 1,669. Violent crimes accounted for 7.3% of all reported index crimes (7.0% in 2016) and represent a crime rate of 1.19 per 1,000 population.
	up the Violent Crimes category. Violent crimes as a group decreased by 78 offenses from 2016 for a 4.7% decrease. During 2017 violent crimes totaled 1,591, compared to a 2016 total of 1,669. Violent crimes accounted for 7.3% of all reported index crimes (7.0% in 2016) and represent a crime rate of 1.19 per 1,000 population. Property Crimes, consisting of Burglary, Larceny, Motor Vehicle Theft and Arson, fell in 2017 by 1,867 offenses (8.5%) from 2016. There were 20,212 offenses reported in 2017 with 22,079 being shown for 2016. Property
	up the Violent Crimes category. Violent crimes as a group decreased by 78 offenses from 2016 for a 4.7% decrease. During 2017 violent crimes totaled 1,591, compared to a 2016 total of 1,669. Violent crimes accounted for 7.3% of all reported index crimes (7.0% in 2016) and represent a crime rate of 1.19 per 1,000 population. Property Crimes, consisting of Burglary, Larceny, Motor Vehicle Theft and Arson, fell in 2017 by 1,867 offenses (8.5%) from 2016. There were 20,212 offenses reported in 2017 with 22,079 being shown for 2016. Property crimes account for 92.7% of all index crimes with a crime rate of 15.13 per 1,000 population.
PROPERTY CRIMES	up the Violent Crimes category. Violent crimes as a group decreased by 78 offenses from 2016 for a 4.7% decrease. During 2017 violent crimes totaled 1,591, compared to a 2016 total of 1,669. Violent crimes accounted for 7.3% of all reported index crimes (7.0% in 2016) and represent a crime rate of 1.19 per 1,000 population. Property Crimes, consisting of Burglary, Larceny, Motor Vehicle Theft and Arson, fell in 2017 by 1,867 offenses (8.5%) from 2016. There were 20,212 offenses reported in 2017 with 22,079 being shown for 2016. Property crimes account for 92.7% of all index crimes with a crime rate of 15.13 per 1,000 population.
PROPERTY CRIMES	up the Violent Crimes category. Violent crimes as a group decreased by 78 offenses from 2016 for a 4.7% decrease. During 2017 violent crimes totaled 1,591, compared to a 2016 total of 1,669. Violent crimes accounted for 7.3% of all reported index crimes (7.0% in 2016) and represent a crime rate of 1.19 per 1,000 population. Property Crimes, consisting of Burglary, Larceny, Motor Vehicle Theft and Arson, fell in 2017 by 1,867 offenses (8.5%) from 2016. There were 20,212 offenses reported in 2017 with 22,079 being shown for 2016. Property crimes account for 92.7% of all index crimes with a crime rate of 15.13 per 1,000 population.

CRIME IN MAINE 2017 — HIGHLIGHTS —	
RAPE	Rapes increased by 65 reported offenses during 2017. There were 383 offenses reported to police in 2016, compared to 448 in 2017. Of the total, 439 were actual rapes, while 9 were classified as attempts to commit rape.
ROBBERY	Robberies decreased by 7.1% (19 offenses) during 2017, from 266 in 2016 to 247 in 2017.
AGGRAVATED ASSAULT	Law enforcement reported 875 Aggravated Assaults during 2017, a decrease of 12.7% from the 2016 figure of 1,002. Simple assaults (a non-index crime) increased by 2.2% during 2017 with 9,527 offenses reported.
DOMESTIC VIOLENCE	All offenses of assault between family or household members are reported as Domestic Assault and account for 40.2% of all assaults. During 2017 police reported 4,178 offenses, a decrease of 497 (10.6%) from the 4,675 offenses reported in 2016.
BURGLARY	
LARCENY-THEFT	The crime of Larceny decreased during 2017 by 6.6% from the 17,104 larceny offenses reported in 2016. Police reported 15,968 larceny crimes during 2017. Shoplifting decreased 8.4% and thefts from motor vehicles decreased 10.1% for 35.0% of all larceny crimes reported.
MOTOR VEHICLE THEFT	
ARSON	The crime of Arson was added to the list of reportable index crimes in 1980. During 2017 there were 136 arsons reported, down 73 (34.9%) from the 209 arsons reported for 2016. Estimated property loss caused by arson totaled over \$5.1 million during 2017 — up 47.0%.
HATE CRIME	Beginning in 1992, Hate Crime was added as a new reporting requirement. During 2017, police reported 33 incidents involving 43 victims and resulting in a total of 33 offenses. This figure represented a 21.4% decrease from the 2016 total of 42 offenses (40 incidents involving 40 victims).

STOLEN/RECOVERED PROPERTY	During 2017 law enforcement agencies recorded \$17,384,220 worth of property stolen during the commission of index crimes — a decrease of 2.9% from the \$17,906,593 stolen during 2016. Police were able to recover 27.7% (\$4,819,306) of stolen property during 2017.
CLEARANCE RATE	Law enforcement agencies cleared 36.1% of all index crimes in 2017 — higher than the 34.7% rate in 2016.
ARRESTS	The total number of persons arrested, summoned or cited by police, including juveniles and adults, was 40,392— a decrease of 7.0% from the 43,449 persons recorded in 2016. Drug arrests decreased 37.4% with 3,036 adults and 351 juveniles charged with drug offenses.
OFFICER ASSAULTS	There were 170 assaults on law enforcement officers in 2017, an increase from the 2016 figure of 149.
POLICE EMPLOYMENT DATA	Statewide there were 2,321 full-time sworn law enforce- ment officers representing a ratio of 1.74 officers per 1,000 population. Nationally (in 2016) the average rate per 1,000 was 2.4.
TRENDS	The chart on the following pages shows the 10-year trend data for the index crimes recorded by Uniform Crime Reporting. Shown are the number of offenses, the crime rate per 1,000 residents of Maine, the percent cleared in Maine, the national crime rate per 1,000, and the percent change in the number of reported offenses in Maine.

			Crin	ne Sum	mary				
	10-year average	2017	Percent change	2016	Percent change	2015	Percent change	2014	Percent change
Murder									
Offenses	24	21	16.7%	18	-21.7%	23	4.5%	22	-8.3%
Percent cleared	92	71		89		96		96	
Rate/1000	0.02	0.02		0.01		0.02		0.02	
National rate/1000	0.05	N/A		0.05		0.05		0.05	
Rape									
Offenses	381	448	17.0%	383	2.7%	373	4.8%	356	-0.8%
Percent cleared	41	37		35		42		41	
Rate/1000	0.29	0.34		0.29		0.28		0.27	
National rate/1000	0.27	N/A		0.30		0.24		0.26	
Robbery									
Offenses	340	247	-7.1%	266	-14.5%	311	2.3%	304	-9.3%
Percent cleared	48	52	7.170	53	14.570	47	2.370	55	7.570
Rate/1000	0.26	0.18		0.20		0.23		0.23	
National rate/1000	1.17	N/A		1.03		1.03		1.02	
		14/11		1.05		1.05		1.02	
Aggravated Assault		075	10 70/	1 000	0.40/	016	1.00/	000	4 (0/
Offenses Percent cleared	860	875	-12.7%	1,002	9.4%	916	1.8%	900	-4.6%
	76	81		78		78		79	
Rate/1000	0.65	0.65		0.75		0.69		0.68	
National rate/1000	2.48	N/A		2.49		2.40		2.33	
Burglary									
Offenses	5,927	3,316	-16.9%	3,991	-14.6%	4,675	-6.7%	5,009	-22.4%
Percent cleared	22	25		21		24		22	
Rate/1000	4.47	2.48		3.00		3.52		3.77	
National rate/1000	6.27	N/A		4.69		4.89		5.43	
Larceny									
Offenses	21,799	15,968	-6.6%	17,104	-9.0%	18,801	-8.3%	20,501	-10.9%
Percent cleared	33	35		35		35		35	
Rate/1000	16.43	11.95		12.85		14.14		15.41	
National rate/1000	19.42	N/A		17.45		17.78		18.37	
Motor Vehicle Thef	t								
Offenses	932	792	2.2%	775	-4.3%	810	1.8%	796	-11.8%
Percent cleared	37	43		36		44		39	
Rate/1000	0.70	0.59		0.58		0.61		0.60	
National rate/1000	2.43	N/A		2.37		2.23		2.16	
Arson									
Offenses	184	136	-34.9%	209	129.7%	91	-8.1%	99	-29.3%
Percent cleared	36	44	51.770	39	127.1/0	34	0.1/0	43	<u> </u>
Rate/1000	0.14	0.10		0.16		0.07		0.07	
National rate/1000	0.14	N/A		0.10		0.14		0.14	
	0.10	1 V/ / 1		0.17		0.17		0.17	
Total	20 446	21 002	0 20/	77 740	0 70/	26 000	7 10/	77 007	12 00/
Offenses	30,446	21,803	-8.2%	23,748	-8.7%	26,000	-7.1%	27,987	-13.0%
Percent cleared	32	36		35		35		35	
Rate/1000	22.94	16.32		17.84		19.56		21.04	
National rate/1000	31.95	N/A		28.62		28.77		29.76	

				Crim	e Sumn	ary				
2013	Percent change	2012	Percent change	2011	Percent change	2010	Percent change	2009	Percent change	2008
24		24	-4.0%	25	4.2%	24	-7.7%	26	-16.1%	31
100		116		92	/0	92	/.//0	92	1011/0	81
0.02		0.02		0.02		0.02		0.02		0.02
0.05		0.05		0.05		0.05		0.05		0.06
359	-2.4%	368	-5.9%	391	0.5%	389	4.0%	374	0.3%	373
45	2.170	39	0.970	46	0.070	43	1.070	39	0.570	38
0.27		0.28		0.29		0.29		0.28		0.28
0.25		0.27		0.27		0.28		0.29		0.29
335	-20.4%	421	13.8%	370	-11.1%	416	4.5%	398	19.9%	332
50		51		50		44		37		40
0.25		0.32		0.28		0.31		0.30		0.25
1.09		1.13		1.17		1.19		1.33		1.54
943	17.4%	803	-4.7%	843	10.9%	760	2.4%	742	-8.7%	813
79		74		76		74		69		70
0.71		0.60		0.63		0.57		0.56		0.62
2.29		2.42		2.44		2.52		2.63		2.82
6,453	-13.1%	7,429	-5.1%	7,826	6.6%	7,343	9.4%	6,711	3.0%	6,516
21		20		21		22		22		22
4.86		5.59		5.89		5.53		5.09		4.95
6.10		6.70		7.03		7.00		7.16		7.43
23,006	-7.3%	24,812	-0.1%	24,826	1.4%	24,490	2.5%	23,900	-2.8%	24,582
33		32		31		29		32		30
17.32		18.67		18.69		18.44		18.13		18.67
18.99		19.65		19.89		20.04		20.61		22.00
902	-8.9%	990	-7.8%	1,074	9.0%	985	-3.2%	1,018	-13.2%	1,173
37		37		37		32		35		33
0.68		0.74		0.81		0.74		0.77		0.89
2.21		2.30		2.34		2.39		2.59		3.31
140	-38.1%	226	-13.1%	260	6.1%	245	0.8%	243	29.3%	188
30		33		34		28		33		40
0.11		0.17		0.20		0.18		0.18		0.14
0.16		0.19		0.18		0.20		0.21		0.24
32,162	-8.3%	35,073	-1.5%	35,615	2.8%	34,652	3.7%	33,412	-1.8%	34,008
32		31		30		29		31		30
24.21		26.39		26.81		26.09		25.34		25.83
31.13		32.63		31.30		33.64		34.85		36.88

INTRODUCTION

The Uniform Crime Reporting (UCR) Program is a nationwide cooperative effort of over 16,000 city, county and state law enforcement agencies voluntarily reporting data on crime brought to their attention. The monthly contributions of Maine's 132 law enforcement agencies represent the initial step in establishing an efficient statewide criminal justice information system (CJIS). Ideally, the UCR data will eventually merge with that of the other major components of the criminal justice system (i.e., prosecutors, courts, corrections) to form an integrated system for the exchange of vital management information. The availability of such data will allow for the provision of complete and timely criminal histories of offenders and their progress through the criminal justice system.

Since July 1973, the State Police have administered the program as a statewide, uniform method of collecting statistics on crime as it is reported to law enforcement and producing a reliable set of criminal statistics for use in law enforcement administration, operation and management. Additionally, Maine's statistics are forwarded monthly to the Federal Bureau of Investigation for inclusion in the annual Crime in the U.S. Report.

Over the years the UCR data has become one of Maine's and America's leading social indicators. Maine's citizens look to UCR as the primary information source on the nature and extent of crime, while criminologists, sociologists, legislators, state and local planners, the media and academicians use the statistics for wide and varied research and planning purposes.

NATIONAL UCR REPORTING SYSTEM

During the 1920s the members of the International Association of Chiefs of Police formed the Committee on Uniform Crime Reporting with the intent to develop a standardized system of police statistics.

After much studying of state criminal codes nationwide and the methods of bookkeeping, the committee completed a reporting plan which identified seven basic offense definitions and data requirements.

In January of 1930, 400 cities representing 20 million inhabitants in 43 states began participating in the UCR program. In that same year Congress authorized the Attorney General to gather crime information. He in turn designated the FBI to serve as the national clearinghouse for the collection of crime statistics.

Since that time the FBI has continued to serve as the coordinator for the UCR program, which has since grown to a system representing over 16,000 municipal, county and state law enforcement agencies voluntarily reporting data on crimes brought to their attention.

The National Sheriffs Association in June of 1966 established a Committee on UCR, serving in joint capacity with the IACP UCR committee in an advisory capacity, to encourage sheriffs throughout the country to participate in UCR. In 1979 a congressional mandate made Arson the eighth Part I Index offense in the UCR program.

For over 62 years the UCR program virtually remained unchanged in terms of the amount and type of data collected and disseminated. By the 1980s it had become obvious the nature of modern-day law enforcement had outstripped the utilization of UCR system and was in need of a thorough evaluation.

Commencing in 1982 the FBI and the Bureau of Justice Statistics (BJS) began a joint venture to formulate a phased-in redesign effort intent upon meeting the needs of law enforcement into the 21st century. Utilizing the services of Abt Associates of Cambridge, Massachusetts, the joint steering committee produced a draft report entitled *Blueprint for the Future of the Uniform Crime Reporting Program.*

Based on the recommendations of their 1985 report, the FBI and BJS have proceeded to implement significant revisions to the UCR system to include:

- the addition of significant new offenses
- increased information on victims, offenders, arrestees
- improved quality control
- expanded user services

The major point of revision is the change from a summary-based reporting program to incident-based reporting where information on each offense, offender, victim, and arrestee is linked by a common incident number.

Based on the success of a pilot project in South Carolina, the FBI released the final data elements and offense specifications in July, 1988. At that time Maine and other state programs commenced a careful implementation of the enhanced program, now known as the National Incident Based Reporting System (NIBRS).

Due to the increased reporting requirements of the new program, the FBI is encouraging a phased-in transition where law enforcement agencies will be able to adopt the new program as they acquire the data-processing capabilities. It is anticipated that many states will be operating a dual collection program with some departments reporting under summary-based guidelines while others with automated records systems will make a quick transition.

MAINE UCR PROGRAM DEVELOPMENT

The Maine UCR Program started July 15, 1973, as a module of the Comprehensive Data System Program. It was originally funded by LEAA Discretionary Grant No. 74-DF-01-0001 to the Maine Criminal Justice Planning and Assistance Agency with the State Bureau of Identification, Bureau of State Police, as the implementing subgrantee.

One year was spent researching and developing the reporting system. The staff was selected, the project researched; a manual was designed and printed; 250 people were trained in regional seminars; standard arrest sheets and complaint sheets were developed; all reporting forms were designed and printed; staff visits to all operational departments were made; and all objectives of the original grant were completed.

On July 1, 1974, the Maine UCR system was certified as operational by Director Clarence Kelly of the FBI, and Maine became the 22nd state to have a Uniform Crime Reporting System. Forty-one states have state-level Uniform Crime Reporting systems acting as effective intermediaries between the FBI and local contributors.

The success of this program is directly related to the interest and cooperation of the Maine contributors. Indicative of the cooperation is a 100 percent reporting record for all communities with organized departments, the county sheriffs' departments, who are reporting 100 percent, the state fire marshal's office, the MDEA, and the state police. The result is a complete statewide coverage of crime statistics under supervised rules and controls to insure the integrity of the program.

Crime in Maine July–December, 1974 was our first publication. This year we are publishing our forty-third publication. All publications have been well received, and the accumulated information becomes more valuable and widely used each year. *Crime in Maine 2017* itself is a product of new technology utilizing modern desktop publishing software and laser printing to enhance the quality of the print and graphics. Subsequent issues of this report can be quickly produced by maintaining the format and updating it with the new year's data.

Due to problems of abuse and domestic violence between family or household members, the 109th Maine Legislature enacted a law entitled "An Act Concerning Abuse between Household and Family Members." The law, Chapter 578 of the Public Laws of 1979, mandates the reporting of domestic violence data by law enforcement agencies and the collection of such data (Title 19, § 770 [1]) by the Uniform Crime Reporting Unit, State Bureau of Identification, Department of Public Safety. The analysis of 2017 domestic violence is displayed starting on page 38 of this report.

Commencing January 1, 1992, Maine law enforcement agencies began collecting and reporting Hate/Bias crimes as part of the Uniform Crime Reporting System. Reporting is via the submission of specialized supplemental report forms which capture detailed information concerning the offense(s), victim and offender, and circumstances surrounding the incident. The analysis of 2017 hate/bias crime is displayed starting on page 47 of this report.

During 2017, the Maine Department of Public Safety continued its automation efforts towards the creation of the state-wide integrated management information system referred to as MCJUSTIS (Maine Criminal Justice Information System). Following the completion of the UCR program's high level design specifications for the FBI's new National Incident-Based Reporting System (NIBRS), Maine identified a software vendor capable of delivering a NIBRS-compliant repository package. During 2017 the UCR staff evaluated the software's ability to allow local law enforcement contributors to submit the expanded crime data to the state program via electronic media. Concurrent with the software testing and evaluation, UCR staff also designed and piloted prototype police field report forms capable of capturing all data necessary for participation in NIBRS reporting.

Once fully operational, the new software will give the UCR staff greater access to the data, provide faster processing of inquiries for information, and generate the more sophisticated analytical reports that today's modern law enforcement executives require.

CRIME FACTORS

Statistics gathered under the Uniform Crime Reporting Program are submitted by the law enforcement agencies of Maine and represent a spectrum of Maine crime on statewide, regional, and county levels. Awareness of the presence of certain crime statistics presented is necessary if fair and equitable conclusions are to be drawn. These crime-influencing factors are present, to some degree, in every community and their presence affects, in varying degrees, the crime developments of the community. Comparison of crime figures between communities should not be made without first considering the individual factors present in each community.

Crime, as an outgrowth of society, remains a social problem of grave concern and the police are limited in their role as to its suppression and detection, as stated by the President's Commission on Law Enforcement and Administration of Criminal Justice in their report "The Challenge of Crime in a Free Society" (1967 — page 92):

"But the fact that the police deal daily with crime does not mean that they have unlimited power to prevent it, or reduce it, or deter it. The police did not create and cannot resolve the social conditions that stimulate crime. They did not start and cannot stop the convulsive social changes that are taking place in America. They do not enact the laws that they are required to enforce, nor do they dispose of the criminals they arrest. The police are only one part of the criminal justice system; the government is only one part of society. Insofar as crime is a social phenomenon, crime prevention is the responsibility of every part of society. The criminal process is limited to case by case operations, one criminal or one crime at a time."

Set forth below are some of the conditions which will, by type and volume, affect the crime that occurs from place to place:

- Density and size of the community population and the degree of urbanization in the surrounding area.
- Composition of the population with reference particularly to youth concentration.
- Economic status of the population, median income and job availability.
- Relative stability of the population, including commuters, seasonal, and other transient types.

- Modes of transportation and highway systems in the area.
- Climate, including seasonal weather conditions.
- Cultural conditions such as educational, recreational, and religious characteristics.
- Standards governing appointments to the police force.
- Policies of the prosecuting officials, the courts, correctional and probation/parole officials.
- Effective strength of law enforcement agencies.
- Attitude of the public toward reporting crime and participation in the prosecution of the offenders.
- The administrative and investigative efficiency of the local law enforcement agency, including the degree of adherence to crime-reporting standards.
- Organization and cooperation of adjoining and overlapping police jurisdictions.

The main goal of this program is to identify crime and related problems. The statistics in this publication should not be used to measure or evaluate the workloads and results of the individual contributing departments. While most police agencies are collectively thought of as crimefighting units, considerable independent research shows only a small portion of the workload of many departments is spent fighting crime. Because of other assigned duties, the peculiar cycle of crime and clearances, and the different community factors that normally affect crime statistics, no conclusions on individual departments should be reached without consulting their in-house duties and records.

Crime rates in this publication are based on the stable population of the community. Seasonal population figures are too inaccurate and fluctuating to be used as a measurement for determining crime rates. Communities with extrahigh seasonal populations may show a higher crime rate per thousand than might be normal for a community their size.

This should not impair the ability of the police administrator from using this standard measure for planning and administrative purposes as data is available to him on a monthly basis and months of population influx can be taken into consideration.

UCR POTENTIAL USES

The Maine program was unique from the beginning, as it was dedicated to doing more than just gathering statistics. The program received national recognition when individual monthly crime profiles were developed by computer for all contributors. These crime profiles set the stage for extensive use of the data by police administrators and other criminal justice agencies.

This brings us to the question — what good are Uniform Crime reports and how may they be used? The initial thought response is limited, but as the information unfolds many various uses are revealed. Foremost is keeping the public informed as to the volume and nature of crime so they may judge and act accordingly. Actually, UCR is a many-faceted vehicle with many varied uses. Here are a few, but by no means all, of the possible uses as they relate to various groups and agencies.

I. Contributors

Administrative information relating to:

- 1. Budget need and justification.
- 2. Staffing number needed as to state average employees vs. population and crime rate.
- 3. Department makeup Laboratory, Detective Division, Juvenile Officers, as related to particular crime problems in the community.
- 4. Problem crimes identified.
- 5. Disbursement of personnel and shifts according to the crime picture of the individual communities. In cases of State Police and sheriffs with concurrent jurisdiction, placement according to need and avoiding duplication of services.
- 6. Training needs training according to crime problems in the areas of priority.
- 7. Equipment purchase according to justified need.
- 8. Selective enforcement by crime volume as identified by particular times and seasons through UCR information.
- 9. Community crime profiles identifying particular problems.
- 10. Long-range planning as anticipated by crime trends.

II. Governor and Legislature

- 1. Broad true picture of crime in Maine by location, volume, type and crime rate as derived from records of all enforcement agencies.
- 2. Guide to valid funding needs of special-interest groups and their requests for same.
- 3. Need for additional or less specialized type programs.
- 4. Identification of crime trends and their relation to training, courts, corrections and other criminal justice agencies.
- 5. Identification of various social problems relating to drugs, alcohol, juveniles and rehabilitation.
- 6. Effectiveness of various social programs relating to the above.

III. Courts — prosecution

- 1. Valuable general research information in crimes within the areas being served.
- 2. Crime trend information.
- 3. Identifies problem crimes to be considered in the prosecution or judicial process.

IV. Press

A factual source for use in reporting crime problems and socially related problems.

V. Social Agencies

1. Identifies problem areas on which to concentrate.

2. Some basis for general evaluating of the effectiveness of their programs.

VI. Educational Institutions (for various studies)

These are but a few possible uses, and surely many more exist. The broader the base data accumulated, the clearer the value of UCR will become. If effective problemsolving begins with the identification of the problem, then UCR will continue to be meaningful for years to come.

Interestingly enough, the by-products of a Maine UCR system have proven nearly as valuable as the information obtained from it.

It has served as a catalyst for many departments to set up realistic record systems for the first time and to institute upgrading of records in many others.

Administrators on the Chief and City Manager level have been taking a new look at their police departments, and as a result internal operational changes have taken place.

An awareness among subordinate personnel that their reports and arrests are being used, and not just filed, has resulted in better and more comprehensive reporting.

Finally, the periodic release of this crime information to the general public keeps the crime problem in its proper perspective.

OBJECTIVES OF UNIFORM CRIME REPORTING

The fundamental objective of the Uniform Crime Reporting Program is to produce a reliable set of criminal statistics on a state and national basis for use in law enforcement administration, operation and management. This compiled data is also intended for the use of other professionals and scholars who have an interest in the crime problem. At the same time, this information is important as a reference source for the general public as an indicator of the crime factor in our society.

The objectives of the Maine Uniform Crime Reporting Program are:

- 1. Inform the governor, legislature, other governmental officials and the public as to the nature of the crime problem in Maine — its magnitude and its trends.
- 2. Provide law enforcement administrators with criminal statistics for administrative and operational use.
- 3. Determine who commits crimes by age and sex, in order to find the proper focus for crime prevention and enforcement.
- 4. Provide proper base data and statistics to measure the workload and effectiveness of Maine's Criminal Justice System.
- 5. Provide base data and statistics for research to improve the efficiency, effectiveness and performance of criminal justice agencies.

- 6. Provide base data and statistics to measure the effects of prevention and deterrence programs.
- 7. Provide base data to assist in the assessment of social and other causes of crime for the development of theories of criminal behavior.

The methods used to obtain these objectives include the measurement of:

- 1. The extent, fluctuation, distribution, and nature of serious crime in the State of Maine through presentation of data on the eight Crime Index Offenses.
- 2. The total volume of serious crime known to the police.
- 3. The activity and coverage of law enforcement agencies through arrest counts, clearance of reported offenses, and police employee strength data.

CRIME INDEX

The offenses of murder, rape, robbery, aggravated assault, burglary, larceny-theft, motor vehicle theft and arson are used to establish an index in the Uniform Crime Reporting Program. They measure the trend and distribution of crime in the United States and, more significantly, within the geographic regions of contributing states such as Maine. These crimes are counted by law enforcement agencies as they become known and reported on a monthly basis. The crime index offenses were selected as a measuring device because, as a group, they represent the most common crime problems. They are all serious crimes, either by their very nature or due to the volume and frequency in which they occur.

The offenses of murder, rape, aggravated assault and robbery make up the violent crime category. The offenses of burglary, larceny-theft, motor vehicle theft and arson make up the property crime category.

Although "offenses known" statistics are gathered in the classification of manslaughter by negligence (1b) and simple assault (4e), they are not computed into the crime index for purposes of establishing crime trends.

Classification in all Part I offenses is based solely on police investigation as opposed to the determination of a court, medical examiner, coroner, jury or other judicial body.

The total number of criminal acts that occur is unknown, but those that are reported to the police provide the first means of a count. Not all crimes come readily to the attention of the police; not all crimes are of sufficient importance to be significant in an index; and not all important crimes occur with enough regularity to be meaningful in an index. With these considerations in mind, and with all state and national reporting jurisdictions using uniform reporting procedures, the above crimes were selected as a group to furnish an abbreviated and convenient measure of the crime problem.

CRIME INDEX -

The crime counts used in the Crime Index and set forth in this publication are based on actual offenses established and determined by police investigation. When a law enforcement agency receives a complaint of a criminal matter and the follow-up investigation discloses no crime occurred, it is "unfounded." These "unfounded" complaints are eliminated from the actual crime counts.

REPORTING PROCEDURE

In Maine's Uniform Crime Reporting Program, contributing law enforcement agencies are wholly responsible for compiling their own crime reports and submitting them to the Uniform Crime Reporting Division in Augusta.

The UCR Division, in an effort to maintain quality and uniformity in data received, furnishes to the contributing agencies continuous training and instruction in Uniform Crime Reporting procedures. All contributors are also furnished with a State of Maine UCR guide manual which outlines in detail procedures for scoring and classifying offenses. The guide manual illustrates and discusses the monthly and annual reporting forms, as well as providing a question-and-answer training syllabus in the eight crime index categories.

A centralized record system is necessary to the sound operation of any law enforcement agency. The record system is an essential basis for crime reporting by the agency. Trained Uniform Crime Reporting personnel are utilized to assist contributors in the established reporting procedures of Uniform Crime Reporting.

On a monthly basis, law enforcement agencies (state, county and local) report the number of offenses that become known to them during the month in the following crime categories.

1. Criminal Homicide

- a. Murder and Non-Negligent Manslaughter
- b. Manslaughter by Negligence (not an index crime)

2. Rape

- a. Rape
- b. Attempts to Commit Rape

3. Robbery

- a. Firearm
- b. Knife or Cutting Instrument
- c. Other Dangerous Weapon
- d. Strong-Arm (Hands, Fists, Feet, etc.)

4. Assault

- a. Firearm
- b. Knife or Cutting Instrument
- c. Other Dangerous Weapon
- d. Hands, Fists, Feet, etc., Aggravated
- e. Hands, Fists, Feet, Not Aggravated (not an index crime)

5. Burglary

- a. Forcible Entry
- b. Unlawful Entry No Force
- c. Attempted Forcible Entry

6. Larceny-Theft (except motor vehicle theft)

7. Motor Vehicle Theft

- a. Autos
- b. Trucks and Buses
- c. Other Vehicles

8. Arson

- a. Structures
- b. Mobile Property (vehicles, trailers, etc.)
- c. Other Property (crops, timber, etc.)

Arson, designated as a national index offense by the U.S. Congress in 1979, is now being reported to the UCR system by contributing agencies.

Since 1979 domestic violence incidents involving household and family members have been part of the Uniform Crime Reporting Program. The reporting of those incidents was mandated by the Maine Legislature, which has strengthened the state's domestic violence laws many times over the past 30 years. In 2008, five new domestic violence (DV) laws became effective: DV assault, DV threatening, DV terrorizing, DV stalking, and DV reckless conduct.

A count is taken from a record of all complaints of crime received by the law enforcement agency from victims, other sources, and/or discovered by officers.

Whenever complaints of crime are determined through investigation to be unfounded or false, they are eliminated from the actual count. The number of "actual offenses known" in these crime categories is reported to the UCR Division whether or not anyone is arrested for the crime; the stolen property is recovered; prosecution is undertaken; or any other restrictive consideration is in effect. Law enforcement agencies on a monthly basis report the total number of these reported crimes which they clear, either by arrest or exceptional means. A separate count of crimes cleared which involve only persons under the age of 18 is shown. The number of law enforcement officers killed or assaulted and the value and type of property stolen and recovered during the month are also reported.

Arrests are reported monthly for all criminal acts, except traffic violations, by crime category and include the age and sex of each person arrested.

VERIFICATION PROCEDURE

Uniformity and accuracy of crime data collected under this program is of primary concern. With the receipt of reports covering approximately 132 reporting jurisdictions within the state of Maine, the problems of attaining uniformity are readily apparent. Issuance of instructions and training of personnel within contributing agencies does not complete the role of the UCR Division. It is standard operating procedure to examine each incoming report for mathematical accuracy and completeness and, perhaps of even greater importance, for reasonableness as a possible indication of error. Clearance factors, recovery rates and other possible benefits are scrutinized, and changes are suggested to the contributors where noted. In the instance of minor mathematical corrections, the contributing agency is either contacted by phone or in-person visitations are made by qualified UCR program personnel.

The possibility of duplication in crime reporting is given constant attention when reports are received and verified by internal consistency checks. If duplication is suspected, the contributing agencies are immediately contacted and the matter is resolved in accordance with existing guidelines. A continual analysis of reports is maintained to assist contributors when needed and to maintain the quality necessary for a factual and successful program. Personal visitations are made to contributors to cooperatively assist in needed revisions of records and reporting methods.

Regardless of the extent of the statistical verification process used by the Uniform Crime Reporting Division, the accuracy of the data assembled under this program depends on the sincere effort exerted by each contributor to meet the necessary standards of reporting.

STATEMENT OF POLICY FOR RELEASE OF UCR STATISTICAL INFORMATION

The following regulations will be observed by this agency concerning the release of UCR statistical information. Employees of this agency will observe these procedures and will not deviate from this policy without the express consent of the Supervisor, UCR Division. All information to be released will originate from, and will be approved prior to being released by, the UCR Division.

REGULATIONS

1. This agency will publish an annual report reflecting crime in Maine. This report will be distributed to the Governor, to members of the Legislature, to the Attorney General, to law enforcement agencies or to any agency or committee dedicated to law enforcement or criminal justice work.

2. Published reports will be released to the abovenamed agencies prior to their being released to individuals or agencies extraneous to the criminal justice community.

3. UCR Information requests:

No person or agency will be furnished statistical information which has not previously been published, concerning any individual agency's report, without the written consent of the Chief Administrator of that agency. The Uniform Crime Reporting division will maintain for one year a copy of the information released along with the request and the authority of release.

- A. Information contained in the published annual report may be released via phone, letter, etc., to any interested party.
- B. All requests for unpublished information from agencies or individuals should be directed by letter to the Supervisor, UCR Division. These special requests will be honored only with the written consent of the agency whose statistics are requested.
- C. Law enforcement agencies may receive interim, unpublished specialized reports identifying their agency only, providing the request is not unreasonable. Law enforcement agencies may also receive their respective county totals along with state or district totals.

PROFILE OF THE STATE OF MAINE

This profile is presented to provide some general knowledge and facts about the state of Maine. It is hoped that this information might assist in understanding the environment in which reported crime incidence and arrest data detailed in this report occurred.

Facts about Maine ...

- Ranked the 22nd healthiest state in 2017.
- Summer temperatures averaging 70°F and winter temperatures averaging 20°F.
- Maine is 320 miles long and 210 miles wide with a total area of 33,215 square miles, or about as big as all of the other five New England states combined. Maine consists of: 16 counties with 23 cities, 432 towns, 34 plantations and 429 unorganized townships. Has one county (Aroostook) so big (6,453 square miles) that it actually covers an area greater than the combined size of Connecticut and Rhode Island.
- Maine has 65 lighthouses including Portland Head Light commissioned by George Washington. It also boasts of 6,000 lakes and ponds, 37,000 miles of rivers and streams, 17.5 million acres of forestland and 5,500 beautiful miles of coastline, including that of its 2,000 islands.
- Population for Maine in 2017: 1,335,907.
- Became the 23rd state on March 15, 1820.

State Animal: Moose	State Berry: Wild Blueberry	State Bird: Chickadee
State Cat: Maine Coon	State Fish: Landlocked Salmon	State Flower: White Pine Cone
State Fossil: Pertica Quadrifaria	State Fruit: Wild Blueberries	State Gemstone: Tourmaline
State Herb: Wintergreen	State Insect: Honeybee	State Motto: Dirigo (I Lead)
State Soft Drink: Moxie	State Treat: Whoopie Pie	State Tree: White Pine

State Song: "State of Maine Song" by Roger Vinton Snow

Maine Products:

Blueberries — Blueberry plants are plentiful in Maine because their hardy nature allows them to withstand the harsh weather and rough soil that are common in the rural parts of this state. With over 98% of the nation's low bush blueberries harvested in Maine this fruit has become one of Maine's larger exports. Blueberries are commonly used in jams, jellies, pies and fruit salads.

Maine Lobsters — This tough-looking shellfish thrives in the cold waters off the coast of Maine. Fresh Maine lobsters are enjoyed by people all over the world, making this crustacean a vital part of Maine's economy. Over 90% of the nation's lobsters are caught all along the Maine coast. Over 110 million pounds of lobsters were harvested in 2017. The total of all shellfish and fin harvested was approximately 254 million pounds with a total value of approximately \$569 million in 2017.

Potatoes — Maine ranks as one of the top three potato-producing states in the country. These hardy vegetables are predominantly grown in the Northern Maine area known as Aroostook County.

Maple Syrup — Maine maple syrup is usually harvested during the cold winter months from the thousands of maple trees which dot the Maine countryside. Over 11% of the nation's maple syrup comes from the state of Maine.

Pulp, Paper and Wood Products — Almost 89% of Maine is forested, making it a prime location for the production of wood and paper products. Maine is currently the home of many of the largest paper-producing mills in the country. Many forms of Maine paper products are used in schools and offices throughout the country.

Apples — Every fall, orchards all over the state are bustling with activity as apples become ripe for picking. Many different varieties of apples are grown in the state of Maine, including Macintosh and Yellow Delicious. In 2016, approximately 36,500,000 bushels of apples were harvested in Maine.

Tourmaline — This gemstone has the distinction of being the official mineral of Maine. Tourmaline stones can be found in a variety of colors ranging from black to light pink and are often fashioned into beautiful jewelry. In the late 1800s, Maine became established as one of the best places in North America for tourmaline mining.

CRIME RATES

The computation of crime rates as they appear in this report is based on 2017 population estimates received from the Uniform Crime Reporting division of the FBI, using provisional estimates of the Bureau of Census. Rural populations are arrived at by deleting the population figures for each direct reporting municipal department from their respective county totals.

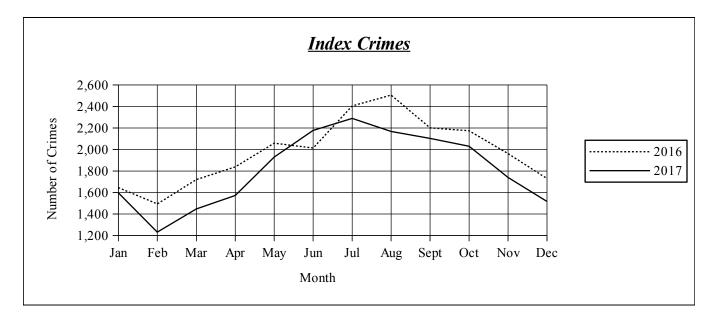
Monthly and annual Uniform Crime Reports currently received from approximately 132 municipal, county and state law enforcement agencies in Maine represent 100 percent of the estimated Maine population.

The crime rate involves the number of Index Crimes per unit of population, usually per 100,000 persons. Be-

cause Maine has such a low population total, a rate per 1,000 persons has been used to reflect a more realistic volume. No attempt has been made to incorporate either transient population or other factors which contribute to the ratio and type of crime in a given area. Any effort to make comparisons of crime rates between one area and another should recognize these population changes and varying environmental factors.

The crime index rate for Maine for the year 2017 was 16.32 offenses per 1,000 persons. Violent crimes occurred at a rate of 1.19 offenses per 1,000 persons, property crimes at a rate of 15.13.

	2017 (Crime Rates	
Offense	Number of Offenses	Percent of Total	Rate/1000 Population
Murder	21	.10%	.02
Rape	448	2.05%	.34
Robbery	247	1.13%	.18
Aggravated Assault	875	4.01%	.65
Burglary	3,316	15.21%	2.48
Larceny-Theft	15,968	73.24%	11.95
M/V Theft	792	3.63%	.59
Arson	136	.62%	.10
Totals	21,803	100.00%	16.32
Total Violent Crime	1,591	7.30%	1.19
Total Property Crime	20,212	92.70%	15.13



		Annual Crime Rate	Total Index				Aggravated			Motor Vehicle		Darcant
County	- 1	per 1,000	Crimes	Murder	Rape	Robbery	Assault	Burglary	Larceny	Theft	Arson	Clearance
Androscoggin	1 2016	18.56	1,991	1	58	30	- 62	308	1,437	. 08	12	35.7%
	2017	19.12	2,056	1	52	44	74	304	1,504	73	5	36.4%
Aroostook	2016	13.76	937	CN	20	Q	20	150	644	42	8	44.6%
	2017	10.23	691	-	20	ى م	63	103	473	24	N	51.4%
Cumberland	2016	19.33	5,645	G	67	94	228	806	4,233	186	25	35.6%
	2017	17.36	5,116	Q	100	86	195	629	3,898	190	16	32,9%
Franklin	2016	12.28	367	2	11	0	21	81	223	21	9	33.5%
	2017	12.58	377		17	.	23	35	278	55	2 	31.8%
Hancock	2016	14.66	803		- 2	9	17	. 170	572	22	თ	42.3%
	2017	10.64	581		*		14	82	469	13		60.1%
Kennebec	2016	20.18	2,416	2	45	29	121	391	1,717	85	26	40.5%
· .	2017	16.35	1,973	1.	40	22	8	264	1,510	56	.	38.6%
Knox	2016	12.67	506		-	-	27	71	383	17	9	36.6%
	2017	12.14	484		N	0	23	50	391	16	ļ	36.4%
Lincoln	2016	13.79	468	ļ	17	N	29	88	307	52	e	33.3%
	2017	10.97	376	-	16	с С	15	64	264	13]	31.9%
Oxford	2016	2131	1,218	•	26	7	22	242	875	31	41	36.8%
	2017	18.07	1,035		28	4	25	166	766	46	[34.3%
Penobscot	2016	20.53	3,134	1	43	41	62	584	2,296	84	24	31.7%
-	2017	16.56	2,516	2	29	21	48	386	1,950	17	с С	39.7%
Piscataquis	2016	11.94	201	ļ,	ო		16	23	145	ω	မ	30.3%
	2017	10.55	177	- - -	2	· · ·	ß	27	135	9	ŀ	24.3%
Sagadahoc	2016	12.37	435		ო	1	13	69	332	7	11	30.6%
-	2017	13.37	473	1	9		13	89	342	5		35.9%
Somerset	2016	21.19	1,080	ო	21	10	46	179	177	37	7	32.8%
	2017	17.70	006	•	18 [.]	9	28	174	630	44		32.7%
Waldo	2016	11.38	447	1	£	-	19	101	291	19	11	21.9%
	2017	8.04	318	-	4	-	11	29	205	18	:	36.8%
Washington	2016	13.87	436		7	4	27	91	289	13	ى ۱	39.9%
	2017	8.85	277	1	ഹ	4	10	71	177	10		30.7%
York	2016	18.12	3,664	N.	72	33	200	637	2,583	101	36	28.9%
	2017	14.63	2,982		72	36	158	406	2,213	89	7	29.8%
Fire Marshal	2016					I		l]			1
	2017		106].	-	1	2	CV		102	48.1%
MDEA	2016	1					I		I	1	I	
	2017		2	· · ·		1			N			50.0%
State Police	2016			1]		-		ľ	
	2017		1,363	11	36	10	91	385	759	20	•	41.5%
TOTALS	2016	17.84	23,748 01 002	18	383 449	266 247	1,002 075	3,991	17,104	775	209	34.7%
	7107	10.02	2000									101 00

CRIME BY COUNTY -

			Total Index	idex Cri	mes by (ounty,	Januar	y-Decer	Crimes by County, January–December 2017	2			
County	Jan	Feb	Mar	Apr	May	Jun	Jul	Aug	Sept	Oct	Nov	Dec	Total
Androscoggin	140	100	120	145	173	199	226	220	190	213	190	140	2,056
Aroostook	50	37	52	60	56	35	48	60	86	71	67	69	691
Cumberland	384	300	389	338	436	494	535	539	492	497	369	343	5,116
Franklin	32	31	32	30	21	23	58	33	38	36	20	23	377
Hancock	60	46	35	26	32	48	49	74	61	51	49	50	581
Kennebec	121	107	136	152	205	206	217	164	189	152	197	127	1,973
Knox	35	27	28	33	42	46	55	44	43	40	99	25	484
Lincoln	22	14	26	30	40	47	47	42	33	27	26	22	376
Oxford	60	50	59	74	100	107	96	124	116	101	71	77	1,035
Penobscot	187	148	168	223	233	307	263	222	246	210	162	147	2,516
Piscataquis	12	υ	11	2	25	23	17	18	15	21	12	13	177
Sagadahoc	33	26	26	34	37	62	49	43	38	53	44	28	473
Somerset	72	45	54	64	110	96	86	86	68	84	73	47	900
Waldo	24	34	14	17	24	28	34	17	47	39	23	17	318
Washington	16	12	16	29	29	15	29	22	26	25	23	35	277
York	275	178	201	208	246	264	322	304	258	280	206	240	2,982
Fire Marshal	4	4	10	. 7	8	11	14	12	15	8	10	5	108
MDEA												2	5
State Police	- 70	. 69	70	80	113	167	144	144	143	122	132	107	1,361
2017 Total	1,597	1,231	1,447	1,572	1,930	2,178	2,289	2,168	2,104	2,030	1,740	1,517	21,803
2016 Total	1,646	1,494	1,720	1,838	2,059	2,014	2,405	2,506	2,201	2,174	1,962	1,729	23,748
% Change	-3.0%	-17.6%	-15.9%	-14.5%	-6.3%	8.1%	-4.8%	-13.5%	-4.4%	-6.6%	-11.3%	-12.3%	-8.2%

_____ 21

Offense	Murder	Rape	Robbery	Aggravate Assault	d Burglary	Larceny- Theft	Motor Vehicle Theft	Arson	Totals
2016, Maine	18	383	266	1,002	3,991	17,104	775	209	23,748
Crime Rate per 1,000 Population	n 0.01	0.29	0.20	0.75	3.00	12.85	0.58	0.16	19.56
2017, Maine	21	448	247	875	3,316	15,968	792	136	21,803
Crime Rate per 1,000 Population	n 0.02	0.34	0.18	0.65	2.48	11.95	0.59	0.10	16.32
Numerical Change	3	65	-19	-127	-675	-1,136	17	-73	-1,945
Percent Change	16.7%	17.0%	-7.1%	-12.7%	-16.9%	-6.6%	2.2%	-34.9%	-8.2%
U.S. 2016–2017, Jan Percent Change	.–June 1.5%	-2.4%	-2.2%	-0.1%	-6.1%	-3.0%	4.1%	-3.5%	N/A
Northeast 2016–2017, Jan. Percent Change		-1.6%	-7.5%	-2.8%	-11.1%	-3.8%	-1.5%	-12.5%	N/A

Comparative Data: State, New England, National

Clearance Data, 2017: State, New England, National

			1	Aggravate	d	Larceny-	Motor Vehicle		
Offense	Murder	Rape	Robbery	Assault	Burglary	Theft	Theft	Arson	Totals
Maine # of Offenses	21	448	247	875	3,316	15,968	792	136	21,803
Maine # Cleared	15	165	128	711	833	5,628	339	60	7,879
Maine % Cleared	71.4%	36.8%	51.8%	81.3%	25.1%	35.2%	42.8%	44.1%	36.1%
U.S. % Cleared*	59.4%	40.9%	29.6%	53.3%	13.1%	20.4%	13.3%	20.8%	23.0%
New England % Cleared*	52.5%	26.8%	27.3%	59.8%	14.2%	20.0%	13.8%	29.3%	22.7%
*2016 figures. 2017	data not ava	ailable at p	oress time.						



INDEX CRIMES

Murder



Rape



Robbery



Aggravated Assault



Burglary



Larceny-Theft



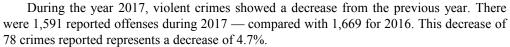
Motor Vehicle Theft



Arson

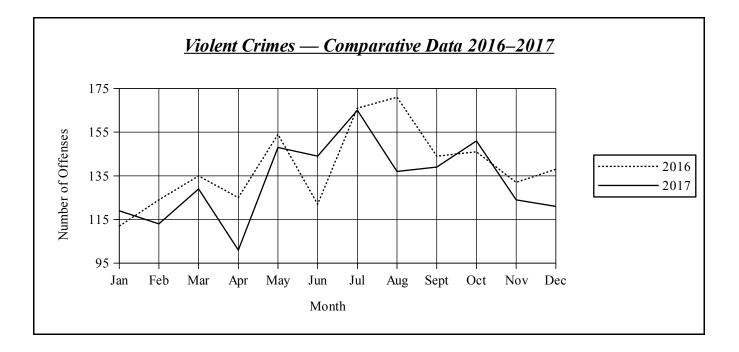
VIOLENT CRIMES

Crimes of violence involve the element of personal confrontation between the perpetrator and victim and entail the use or threat of violence. By their very nature, violent crimes murder, rape, robbery and aggravated assault — are considered more serious than property crimes. The total number indicates only the number of incidents reported to police and does not reflect the number of criminals who committed them or the number of injuries inflicted.



The 2017 crime rate for violent crime is 1.19 offenses per 1,000 population. Violent crimes represent 7.3% of all reported index crimes. Police cleared 1,015 violent crimes for a 63.8% clearance rate.

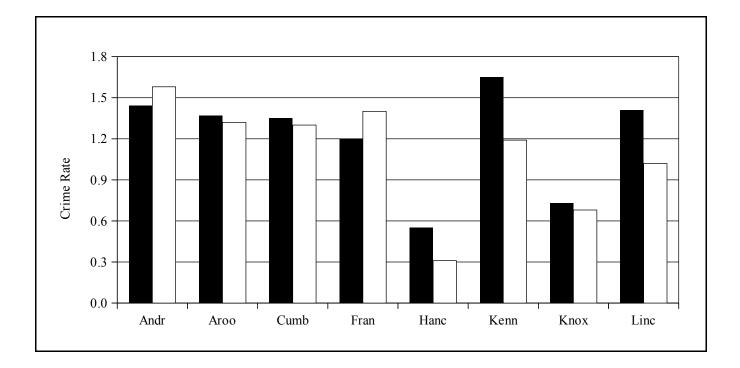
Number of Offenses — Comparative Data 2016–2017							
	Murder	Rape	Robbery	Aggravated Assault	Totals		
2016	18	383	266	1,002	1,669		
2017	21	448	247	875	1,591		
Number Change	3	65	-19	-127	-78		
Percent Change	16.7%	17.0%	-7.1%	-12.7%	-4.7%		

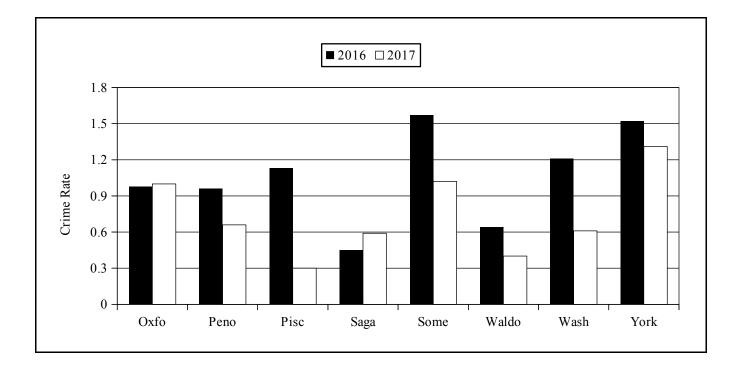




Violent Crime by County

(State Violent Crime Rate 1.19)






PROPERTY CRIMES

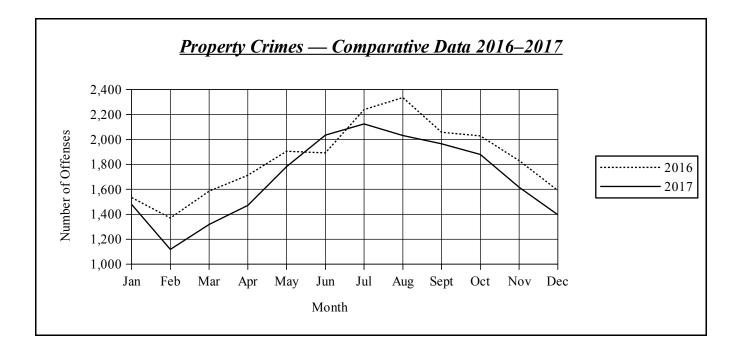
Property crimes include burglary, larceny, motor vehicle theft, and arson. These crimes do not involve the threat of violence, but entail property taken from one by another, or the destruction of property by arson.

Property crimes showed a decrease during 2017, falling by 1,867 reported offenses. The 2017 total of 20,212 represents an 8.5% decrease from the 2016 figure of 22,079.

Law enforcement agencies cleared 6,860 property crimes during 2017 for a 33.9% clearance rate. Property crimes represent 92.7% of all reported index crimes and account for a crime rate of 15.13 offenses per 1,000.

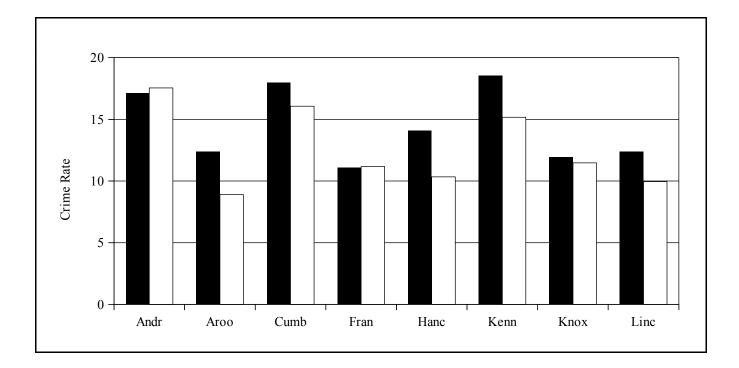


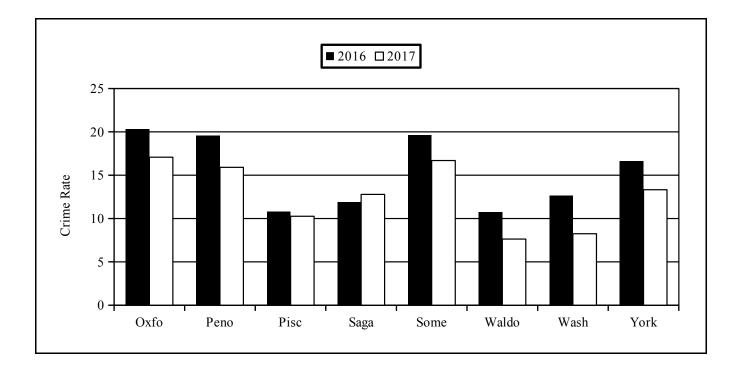
Number of Offenses — Comparative Data 2016–2017							
	Burglary	Larceny	Motor Vehicle Theft	Arson	Totals		
2016	3,991	17,104	775	209	22,079		
2017	3,316	15,968	792	136	20,212		
Number Change	-675	-1,136	17	-73	-1,867		
Percent Change	-16.9%	-6.6%	2.2%	-34.9%	-8.5%		



Property Crime by County

(State Property Crime Rate: 15.13)





MURDER/NON-NEGLIGENT MANSLAUGHTER SUMMARY, 2017

Date and Location	Victi	n	Assa	ilant	Weenen Lleed	Relationship	Circumstances
of Incident	Age	Sex	Age	Sex	Weapon Used	of Victim to Offender	Circumstances
1/12/2017 Troy	7 weeks	М	32	F	Hands, fists, feet	Son	Infant beaten to death in family home. Mother charged with murder.
2/8/2017 Waldo	43	Μ	24	ш	Knife	Acquaintance	Victim stabbed to death at the home of a friend. Suspect indicted for manslaugher.
2/22/2017 Richmond	76	М	54	Μ	Hands, fists, feet	Father	Victims beaten in home, later died at hospital. Son arrested and charged with manslaughter.
2/22/2017 Acton	42	М	46	F	Knife	Ex-spouse	Victim stabbed after an argument with his ex-wife. Ex-wife charged with murder.
2/27/2017 Portland	35	М	Unk.	Unk.	Firearm	Unknown	Victim found dead in car along Portland street. Investigation is ongoing.
Date of homicide 5/9/1979; Date of arrest 4/7/2017; Brunswick	4 mo. at time of murder	Μ	24 at time of murder	Μ	Hands, fists, feet	Son	Suspect arrested and charged with death of son nearly 38 years ago. Victim found unresponsive in family home, died at hospital May 9, 1979. Investigation later re- vealed evidence to arrest suspect and charge him with murder.
4/16/2017 Bangor	36	М	40	М	Firearm	Acquaintance	Victim shot to death along street in Bangor. Suspect charged with murder.
6/17/2017 West Gardiner	41	М	26	М	Firearm	Acquaintance	Victim shot outside suspect's home. Homeowner/suspect indicted for manslaughter in August.
7/5/2017 Madison	52 25 57	F M M	51	М	Firearm	Wife Son Acquaintance	Suspect shot and killed victims in their homes. He was later shot and killed by sheriff's deputy.
7/11/2017 Jay	51	F	56	М	Blunt object	Girlfriend	Victim found beaten to death in her home. Suspect, longtime boyfriend, charged with her murder.
7/19/2017 Cherryfield	55	F	37 19	M F	Handgun	Girlfriend Acquaintance	Victim found dead in roadway. Suspects later arrested in New York and charged with murder.
9/10/2017 Portland	54	М	Unk.	Unk.	Knife	Unknown	Victim found dead off Temple Street in Portland. Investigation is ongoing.
9/30/2017 Saco	53	М	42	М	Gun	Stranger	Victim shot during altercation at a residence in Saco. No charges filed.
10/18/2017 Bucksport	2	F	Unk.	Unk.	Unknown	Unknown	2-year-old died at home. State Police announced death as homicide in December. Investigation is ongoing.
10/28/2017 Whitneyville	48	М	Unk.	Unk.	Unknown	Unknown	Victim found deceased in his burned-out mobile home. Investigation ongoing.
11/17/2017 Caribou	44	М	22	М	Hands, fists, feet	Acquaintance	Victim died following fight with another man in Caribou. Suspect indicted for manslaughter.

MURDER/NON-NEGLIGENT MANSLAUGHTER SUMMARY


Date and Location	Victi	n	Assa	ilant	Weenen Heed	Relationship	Circumstances
of Incident	Age	Sex	Age	Sex	Weapon Used	of Victim to Offender	Circumstances
12/8/2017 Wiscasset	4	F	43	F	Blunt object	Child in care	4-year-old victim died from a number of injuries. Her caregiver charged with murder.
12/9/2017 Manchester	62	F	82	М	Gun	Wife	Victim shot and killed by husband, who shot and killed himself inside their home.
12/19/2017 Millinocket	59	Μ	38 43 21	M M F	Gun	Unknown Unknown Unknown	Victim shot to death following a home invasion. Wife was wound- ed. Two men and one woman arrested and charged with murder.
The following incider the 21 murders and r	nt, classifie ion-neglige	d as ma nt mans	nslaugi laughte	hter b ers, it	y negligence, is makes a total of	not discussed of 22 homicides f	elsewhere in this report. Added to or 2017.
10/28/2017 Hebron	34	μ	38	М	Rifle	Stranger	Victim shot to death by deer hunter on first day of hunting season, on land that she owned. Suspect charged with manslaughter.

MURDER AND NON-NEGLIGENT MANSLAUGHTER

Murder and non-negligent manslaughter are described by UCR as the willful (non-negligent) killing of one human being by another — or a death that results from the commission of another criminal act.

Murder — "1. A person is guilty of murder if: A. He intentionally or knowingly causes the death of another human being; B. He engages in conduct which manifests a depraved indifference to the value of human life ...; or C. ... causes another human being to commit suicide by the use of force, duress or deception." M.R.S.A. Title 17-A, § 201

Felony Murder — "1. A person is guilty of felony murder if acting alone or with one or more other persons in the commission or attempt to commit immediate flight after committing or attempting to commit ... [another felony offense], he or another participant in fact causes the death of another human being ..." M.R.S.A. Title 17-A, § 202



Manslaughter — "1. A person is guilty of manslaughter if he: B. ... causes the death of another human being ... while under the influence of extreme anger or extreme fear ..." M.R.S.A. Title 17-A, § 203

Not included in the count for this offense classification are deaths caused by negligence, suicide, or accident. Although manslaughter by negligence is recorded on the "offenses known to police" form along with murder, it is not considered an index offense and is not discussed in this report. Attempts to murder or assaults to murder are scored as aggravated assaults and not murder.

		Tren	ıd				
Year	2013	2014	2015	2016	2017		2013-2017
Number reported	24	22	23	18	21		
% change from previous year		-8.3%	4.5%	-21.7%	16.7%		
						% change	-12.5%
Rate per 1,000	0.02	0.02	0.02	0.01	0.02		
% change from previous year			-13.5%	-21.9%	16.3%		
						% change	-21.4%

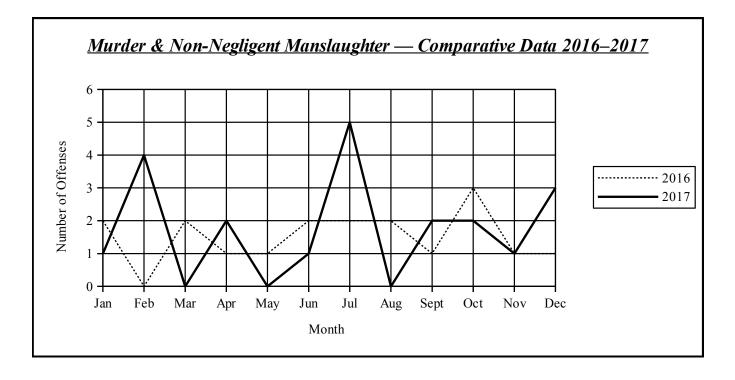
MURDER AND NON-NEGLIGENT MANSLAUGHTER

Characteristics — 2017

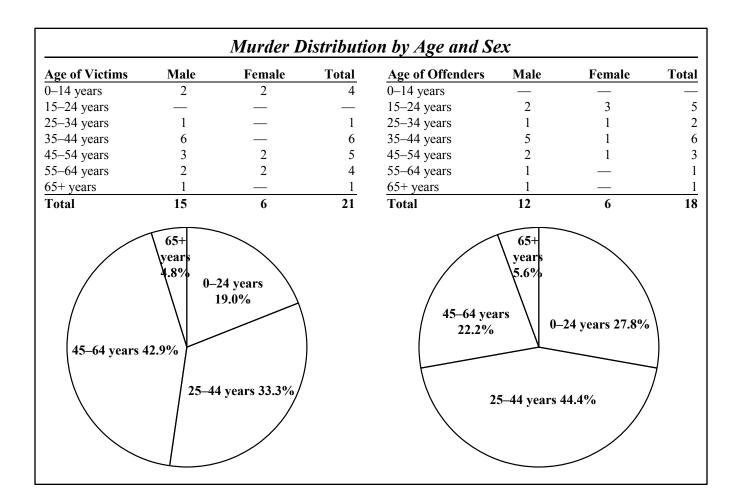
Victim-Offender Relationship								
Non-Stranger to Non-Stranger								
Stranger to Stranger								
Unknown								
Type of Weapon Used								
Firearm								
Knife/Cutting Instrument14.3%								
Other Dangerous Weapon								
Hands, Fists, Feet								
Other/Undetermined								
Months of Highest Occurrence								
July								
February								
December								
Value of Property Stolen during Offense								
Total\$0.00								
Per Incident Average\$0.00								
Clearance Rate								
15 Offenses Cleared71.4%								
Arrests/Crime Ratio								


Profile of Persons Arrested 13 Arrests

1150	
17 and under	00%
18–24	15.4%
25–29	15.4%
30–34	7.7%
35–39	15.4%
40 and over	46.2%
1 offender committed suicide	
Sex	
Male	69.2%
Female	30.8%



Relationship*	Number	% of Total
Ex-Husband	1	4.2%
Wife	2	8.3%
Son	3	12.5%
Father	1	4.2%
Total Family	6	29.2%
Girlfriend/Boyfriend	2	8.3%
Child in Care	1	4.2%
Acquaintance	6	25.0%
Stranger	1	4.2%
Unknown	7	29.2%
Total Other	18	70.8%
TOTAL	24	100.0%





*Felony murder is defined as a killing which occurs in conjunction with the commission of another crime such as a robbery, arson, sexual assault or other felonious activities.

**Due to the unlimited set of possible circumstances surrounding homicides, it is difficult to provide a clear-cut or precise statistical category. In the intent of uniformity, the number of circumstance categories has been kept to a minimum. Caution is suggested in drawing generalizations from the data without more deliberate analysis. This table makes no attempt to analyze the motives of offenders, but rather to display general circumstances surrounding the events.

Veapon	Number	% of Total	Other/
Firearm	10	47.6%	Unknown
Knife, Cutting Instrument	3	14.3%	9.5%
Hands, Fists, Feet	4	19.0%	Blunt Instrument 9.5%
Blunt Instrument	2	9.5%	Diant instrainent 5.500
Other/Unknown	2	9.5%	
Total	21	100.0%	Hands, etc. Firearms 47.6% 19.0% Knife 14.3%

- 33

RAPE

New definition: Penetration, no matter how slight, of the vagina or anus with any body part or object, or oral penetration by a sex organ of another person, without the consent of the victim.

"A person is guilty of gross sexual assault if that person engages in a sexual act (direct genital contact) with another person and the person submits as a result of compulsion." M.R.S.A. Title 17-A, § 253

This definition includes either gender of victim or offender. Sexual penetration means the penetration, no matter how slight, of the vagina or anus with any body part or object, or oral penetration by a sex organ of another or by a sex-related object. This definition also includes instances in which the victim is incapable of giving consent because of temporary or permanent mental or physical incapacity (including due to the influence of drugs or cleabel) or because of any Physical resistance is not required on the part of the victim to dom

alcohol) or because of age. Physical resistance is not required on the part of the victim to demonstrate lack of consent.

Maine has experienced increased availability in services such as rape crisis centers providing 24-hour hot lines and counselors, witness/victim assistants in district attorneys' offices, improved medical practices and increased sensitivity by law enforcement personnel. The increased number of offenses identified in this report may be, in part, influenced by the increasing confidence of victims in the criminal justice system.

	2013	2014	2015	2016	2017		2013-2017
Number reported	359	356	373	383	448		
% change from previous year	-2.4%	-0.8%	4.8%	2.7%	17.0%		
						% change	24.8%
Rate per 1,000	0.28	0.27	0.28	0.29	0.34		
% change from previous year	-3.5%	-4.4%	3.9%	2.5%	16.6%		
						% change	19.8%

Characteristics — 2	2017
Type of Offense	
Rape	
Attempts to Rape	2.0%
Months of Highest Occur	
May	
October	
June	
Value of Property Stolen duri	ng Offense
Total	\$1.00
Per Incident Average	\$0.00
Clearance Rate	
165 Offenses Cleared	
Arrests/Crime Ratio	0.17

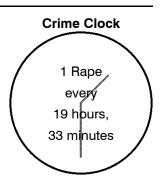
Historical rape definition: The carnal knowledge of a female forcibly and against her will.

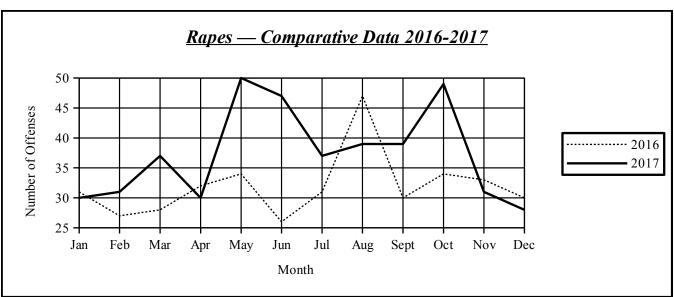
The FBI UCR program changed the definition of rape and removed the term "forcible" in 2011. However, to understand the trend in sex offenses during the transition period, rape offenses should be reported according to the new and the historical definition.

Profile of Persons Arrested 74 Arrests

Age	
17 and under	
18–24	
25–29	4.1%
30–34	
35–39	5.4%
40 and over	
Sex	
Male	
Female	

Rape by Type of Offense, 2016–2017							
	2016	2017	% change				
Rape	370	439	18.6%				
Attempted Rape	13	9	-30.8%				
Totals	383	448	17.0%				





ROBBERY

Robbery is defined by UCR as "the felonious and forcible taking of the property of another against his will by violence or by putting him in fear." All attempts to rob are included in the UCR report.

"1. A person is guilty of robbery if he commits or attempts to commit theft and at the time of his actions: A. He recklessly inflicts bodily injury on another; B. He threatens to use force against any person present with the intent (1) to prevent or overcome resistance to the taking of the property, ...; or (2) to compel the person in control of the property to give it up ...; C. He uses physical force on another with the intent enumerated in paragraph B, subparagraphs (1) and (2); D. He intentionally inflicts or attempts to inflict bodily injury on another; or E. He or an accomplice to his knowledge is armed with a dangerous weapon ..." M.R.S.A. Title 17-A, § 65, 1



Trend							
Year	2013	2014	2015	2016	2017		2013-2017
Number reported	335	304	311	266	247		
% change from previous year	-20.4%	-9.3%	2.3%	-14.5%	-7.1%		
						% change	-26.3%
Rate per 1,000	0.25	0.23	0.23	0.20	0.18		
% change from previous year	-21.2%	-8.6%	1.7%	-14.6%	-7.5%		
						% change	-26.0%

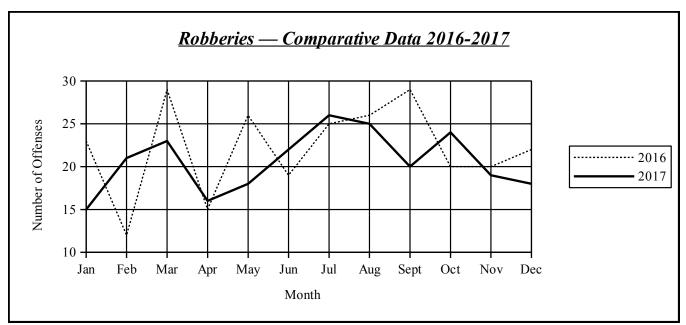
Characteristics — 2017

Type of Weapon Used

i ype or weapon Useu	
Firearm	
Knife/Cutting Instrument	
Other Dangerous Weapon	
Hands, Fists, Feet	53.0%
Place of Occurrence	
Street, Alley	
Business Establishment	
Residence	19.8%
Bank	4.9%
Miscellaneous	

Months of Highest Oc	currence
July	
August	
October	
Value of Property Stolen d	uring Offense
Total	\$297,744.00
Per Incident Average	\$1,205.44
Clearance Rat	te
128 Offenses Cleared	
Arrest/Crime Ratio	0.50

Rape ·



Profile of Persons Arrested 124 Arrests				
Age				
17 and under	9.7%			
18–24				
25–29				
30–34				
35–39				
40 and over				
Sex				
Male				
Female				

Robbery by Weapon Type, 2016–2017							
2016 2017 % change							
Firearm	59	56	-5.1%				
Knife	40	30	-25.0%				
Other Weapon	34	30	-11.8%				
Strong Arm	133	131	-1.5%				
Totals	266	247	-7.1%				

Robbery by Classification, 2016–2017									
	Value Stolen	Stolen							
	2016	2017	% change	2016	2017	% change			
Highway	67	59	-11.9%	\$9,422	\$25,196	167.4%			
Commercial House	46	39	-15.2%	\$58,320	\$106,882	83.3%			
Gas/Service Station	7	9	28.6%	\$2,840	\$2,435	-14.3%			
Convenience Store	23	29	26.1%	\$5,134	\$3,731	-27.3%			
Residence	82	49	-40.2%	\$71,161	\$101,149	42.1%			
Bank/Lending Inst.	5	12	140.0%	\$6,936	\$22,021	217.5%			
Miscellaneous	36	50	38.9%	\$16,900	\$36,330	115.0%			
Totals	266	247	-7.1%	\$170,713	\$297,744	74.4%			

Robbery -

Robbery Type by County									
County or Age	ency	Highway	Commercial House	Gas Station	Convenience Store	Residence	Bank	Misc.	Total
Androscoggir	ו 2017	4	6	1	13	13	1	6	44
	2017	6	7	_		11	_	6	30
Aroostook									
	2017 2016	2	—	—	1	1 2	—	4 1	5
Cumberland	2010	2			I	2		I	6
	2017	37	12	2	4	10	6	15	86
	2016	33	18	2	6	19	1	15	94
Franklin	2017							1	1
	2017	_		_	_	2	_		2
Hancock									
	2017	<u> </u>	<u> </u>	1		_	—	<u> </u>	1
Kennebec	2016	1	1	1		2		1	6
Rennebec	2017	5	1	1	6	4		5	22
	2016	4	6	1	6	10	1	1	29
Knox									
	2017 2016	—	_			1	1	1	2 1
Lincoln	2010					I			<u> </u>
Lincolli	2017	_		_		2	1	_	3
	2016			_		2	_	_	2
Oxford	0017				_				
	2017 2016	3	_	1 1	1	1	1 1	1	4 7
Penobscot	2010	0		I	I	I	1		/
	2017	6	5	1	1	4	1	3	21
Discosts and a	2016	11	8	1	3	12	1	5	41
Piscataquis	2017	_		_			_	_	0
	2016	_	_	_	_	_	_		0
Sagadahoc									
	2017	—	—	—	—	—	—	1	1
Somerset	2016								0
Somerset	2017	1	2	2	_	1	_		6
	2016	2	_	1	3	3	_	1	10
Waldo	0017		_						
	2017 2016	_	1	_		1	_	_	1
Washington	2010					I	_		<u> </u>
J	2017	_	—	_	1	2	_	1	4
N. I	2016	—	—		1	2	1		4
York	2017	6	6	_	3	9	1	11	36
	2017	5	6	_	2	9 14		6	33
Fire Marshal		-						-	
	2017	—	—	—	—	—	—	—	0
MDEA	2016	—					—		0
INIDEA	2017	_	_				_		0
	2017	_		_	_		_	_	0
State Police									
	2017	—	6	—	—	3	—	1	10
	2016	—							0

AGGRAVATED ASSAULT

An aggravated assault is an attempt or offer, with unlawful force or violence, to do physical injury to another. This type of assault is usually accompanied by the use of a weapon or other means likely to produce death or serious bodily injury. Attempts are included since it is not necessary that an injury result when a gun, knife, or other weapon is used which could and probably would result in serious personal injury if the crime is successfully completed. Assaults with personal weapons (hands, fists, feet) are scored as aggravated if there is personal injury requiring more than simple first aid to treat.

Aggravated Assault: "1. A person is guilty of aggravated assault if he ... causes: A. Serious bodily injury to another; or, B. Bodily injury to another with use of a dangerous weapon; or, C. Bodily injury to another under circumstances manifesting extreme indifference to the value of human life." M.R.S.A. Title 17-A, § 208



Assault while Hunting: "1. A person is guilty of assault while hunting if ... he, with criminal negligence, causes bodily injury to another with the use of a dangerous weapon." M.R.S.A. Title 17-A, § 208-A

Assault on an Officer: "1. A person is guilty of assault on an officer if: A. ... causes bodily injury to a law enforcement officer while the officer is in the performance of his official duties; or, B. While in custody in a penal institution or other facility pursuant to an arrest or ... court order, he commits an assault on a member of the staff of the institution ..." M.R.S.A. Title 17-A, § 752-A

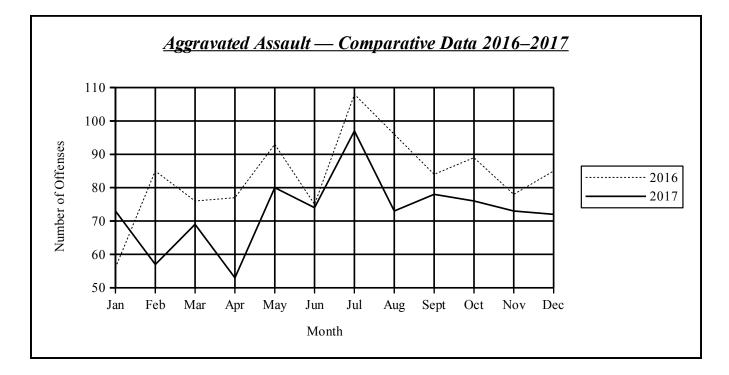
Not included in this class are simple (non-aggravated) assaults. Simple assaults are non-index offenses, although a record is kept of these assaults on an "offenses known to police" form. During 2017 there were 9,527 simple assaults reported (+2.2% from 2016), with a clearance rate of 71.0%. These simple assaults are included in the report of domestic assaults, and assaults on law enforcement officers.

Trend							
Year	2013	2014	2015	2016	2017		2013-2017
Number reported	943	900	916	1,002	875		
% change from previous year	17.4%	-4.6%	1.8%	9.4%	-12.7%		
						% change	-7.2%
Rate per 1,000	0.71	0.68	0.69	0.75	0.65		
% change from previous year	18.3%	-4.7%	1.3%	9.2%	-13.0%		
						% change	-7.7%

Characteristics — 2017	,				
Type of Weapon Used					
Firearm	9.0%				
Knife/Cutting Instrument	16.1%				
Other Dangerous Weapon					
Hands, Fists, Feet					
Months of Highest Occurrence					
July	11.1%				
May					
September					
Clearance Rate					
711 Offenses Cleared	81.3%				
Arrests/Crime Ratio	0.64				

Profile of Persons Ar 560 Arrests	rested
Age	
17 and under	5.5%
18–24	
25–29	
30–34	
35–39	
40 and over	
Sex	
Male	
Female	

Aggravated Assault by Weapon Type, 2016–2017						
	Firearm	Knife	Other Weapon	Strong Arm	Totals	
2016	74	160	229	539	1,002	
2017	79	141	250	405	875	
% change	6.8%	-11.9%	9.2%	-24.9%	-12.7%	

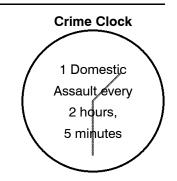


DOMESTIC VIOLENCE

Due to problems of abuse and domestic violence between family or household members, the 109th Maine Legislature enacted a law entitled "An Act Concerning Abuse between Household and Family Members." The law, Chapter 578 of the Public Laws of 1979, mandates the reporting of domestic violence data by law enforcement agencies and the collection of such data (Title 19, § 770 [1]) by the Uniform Crime Reporting Unit, State Bureau of Identification, Department of Public Safety.

During 2017:

- Of a grand total of 10,402 reported assaults, 4,178 or 40.2% were identified as occurring between household or family members.
- Domestic assaults decreased 10.6% (497 offenses) from the 2016 figure of 4,675.
- Law enforcement agencies cleared 3,783 domestic assaults for a clearance rate of 90.5%.
- Of the 4,178 domestic assaults, 96.7% involved personal weapons (hands, fists, feet).



Domestic Violence Assaults Comparison Data 2016–2017							
Situation/Relationships	2016 Number of Offenses	2016 % of Total	2017 Number of Offenses	2017 % of Total			
Male Assault on Female							
Firearm	15	0.3	6	0.1			
Knife, Cutting Instrument	14	0.3	16	0.4			
Other Dangerous Weapon	63	1.3	37	0.9			
Hands, Aggravated Injury	223	4.8	227	5.4			
Hands, Not Aggravated	2,203	47.1	1,978	47.3			
Total Male Assault on Female	2,518	53.9	2,264	54.2			
Female Assault on Male							
Firearm	1	< 0.1	2	< 0.1			
Knife, Cutting Instrument	14	0.3	9	0.2			
Other Dangerous Weapon	26	0.6	18	0.4			
Hands, Aggravated Injury	17	0.4	10	0.2			
Hands, Not Aggravated	718	15.4	669	16.0			
Total Female Assault on Male	776	16.6	708	16.9			
Parent Assault on Child	-						
Firearm	_						
Knife, Cutting Instrument	2	< 0.1	3	< 0.1			
Other Dangerous Weapon	10	0.2	4	< 0.1			
Hands, Aggravated Injury	58	1.2	29	0.7			
Hands, Not Aggravated	371	7.9	332	7.9			
Total Parent Assault on Child	441	9.4	368	8.8			
Child Assault on Parent							
Firearm	_		_				
Knife, Cutting Instrument	5	0.1	8	0.2			
Other Dangerous Weapon	5	0.1	10	0.2			
Hands, Aggravated Injury	21	0.4	16	0.4			
Hands, Not Aggravated	394	8.4	345	8.3			
Total Child Assault on Parent	425	9.1	379	9.1			
All Other Domestic Assaults	120		017	7.1			
Firearm	1	< 0.1	3	< 0.1			
Knife, Cutting Instrument	11	0.2	10	0.2			
Other Dangerous Weapon	14	0.2	13	0.2			
Hands, Aggravated Injury	41	0.9	25	0.6			
Hands, Not Aggravated	448	9.6	408	9.8			
Total Male Assault on Female	515	11.0	4 59	11.0			
Grand Total All Domestic Assaults	4,675	100.0	4,178	100.0			
Grand Total All Domestic Assaults	4,075	100.0	7,170	100.0			
Domestic Assaults/Type of Weapon							
Firearm	17	0.4	11	0.3			
Knife, Cutting Instrument	46	1.0	46	1.1			
Other Dangerous Weapon	118	2.5	82	2.0			
Hands, Aggravated Injury	360	7.7	307	7.3			
Hands, Not Aggravated	4,134	88.4	3,732	89.3			
Total Domestic Assaults	4,675	100.0	4,178	100.0			
Total All Domestic Assaults	4,675	45.3	4,178	40.2			
Total All Reported Assaults	10,322	100.0	10,402	100.0			

County	2016 Number of Offenses	2016 Percent of Total	2017 Number of Offenses	2017 Percent of Total	Percent Change Offenses
Androscoggin	539	11.5%	453	10.8%	-16.0%
Aroostook	188	4.0%	195	4.7%	3.7%
Cumberland	807	17.3%	641	15.3%	-20.6%
Franklin	106	2.3%	85	2.0%	-19.8%
Hancock	117	2.5%	73	1.7%	-37.6%
Kennebec	595	12.7%	378	9.0%	-36.5%
Knox	91	1.9%	79	1.9%	-13.2%
Lincoln	107	2.3%	97	2.3%	-9.3%
Oxford	186	4.0%	174	4.2%	-6.5%
Penobscot	415	8.9%	369	8.8%	-11.1%
Piscataquis	34	0.7%	18	0.4%	-47.1%
Sagadahoc	64	1.4%	57	1.4%	-10.9%
Somerset	340	7.3%	270	6.5%	-20.6%
Waldo	86	1.8%	77	1.8%	-10.5%
Washington	102	2.2%	58	1.4%	-43.1%
York	898	19.2%	712	17.0%	-20.7%
Fire Marshal	_	_	_	_	
MDEA	_	_	_	_	_
State Police	_	_	442	10.6%	_
Totals	4,675	100.0%	4,178	100.0%	-10.6%

BURGLARY

Burglary, also known as breaking and entering, is "the unlawful entry or attempted forcible entry of any structure to commit a felony or larceny."

"A person is guilty of burglary if he enters or surreptitiously remains in a structure, knowing that he is not licensed or privileged to do so, with the intent to commit a crime therein." M.R.S.A. Title 17-A, § 401



Trend							
Year	2013	2014	2015	2016	2017		2013–2017
Number reported	6,453	5,009	4,675	3,991	3,316		
% change from previous year	-13.1%	-22.4%	-6.7%	-14.6%	-16.9%		
						% change	-48.6%
Rate per 1,000	4.86	3.77	3.52	3.00	2.48		
% change from previous year	-13.1%	-22.5%	-6.7%	-14.8%	-17.2%		
						% change	-48.9%

Characteristics — 2017

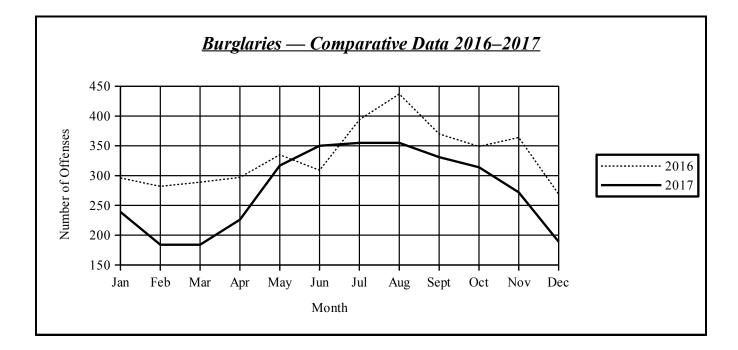
Place of Occurrence	
Residence	74.8%
Non-Residence	
Type of Entry	
Forcible Entry	
Unlawful Entry — No Force	
Attempted Forcible Entry	5.9%
Time of Day	
Night — 6 p.m.–6 a.m	
Day — 6 a.m.–6 p.m	51.9%
Unknown	

Months of Highest (Occurrence
July, August	
June	
September	
Value of Property Stolen	during Offense
Total	\$3,194,490.00
Per Incident Average	\$963.36
Clearance R	late
833 Offenses Cleared	
Arrests/Crime Ratio	0.18

BURGLARY

Profile of Persons Arrested 606 Arrests				
Age				
17 and under	6			
18–24	6			
25–29	6			
30–34	6			
35–39	6			
40 and over	6			
Sex				
Male	6			
Female12.89	6			

<i>Type of Entry</i> , 2016–2017						
	2016	2017	% chg			
Forcible Entry	1,712	1,481	-13.5%			
Unlawful Entry,						
No Force	1,996	1,639	-17.9%			
Attempted						
Forcible Entry	283	196	-30.7%			
Totals	3,991	3,316	-16.9%			



	Nu	mbor of Of	fansas	Estimated	Value of Prope	rty Loss
	2016	Number of Offenses 2016 2017 % change			Value of Prope 2017	% change
Residence			, · · · · · · · · · · · · · · · · · · ·	2016		,
6 p.m.–6 a.m.	746	829	11.1%	\$630,612	\$740,780	17.5%
6 a.m.–6 p.m.	1,624	1,248	-23.2%	\$1,861,383	\$1,023,870	-45.0%
Unknown	622	403	-35.2%	\$673,472	\$434,049	-35.6%
Subtotals	2,992	2,480	-17.1%	\$3,165,467	\$2,198,699	-30.5%
Non-Residence						
6 p.m.–6 a.m.	329	231	-29.8%	\$547,005	\$197,031	-64.0%
6 a.m.–6 p.m.	448	472	5.4%	\$319,071	\$715,870	124.4%
Unknown	222	133	-40.1%	\$277,775	\$82,890	-70.2%
Subtotals	999	836	-16.3%	\$1,143,851	\$995,791	-12.9%
Grand Totals	3,991	3,316	-16.9%	\$4,309,318	\$3,194,490	-25.9%

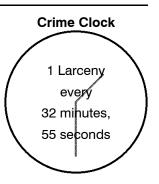
LARCENY-THEFT ·

LARCENY-THEFT

Larceny is the unlawful taking of the property of another with the intent to deprive him of ownership.

Maine has consolidated conduct denoted as Theft under Title 17-A, Chapter 15, § 351, Consolidation, embracing numerous separate crimes previously known as larceny, embezzlement, false pretenses, extortion, blackmail, shoplifting, and receiving stolen property. In properly classifying/scoring these offenses under UCR guidelines, certain offenses fall under Larceny-Theft, while others more appropriately fit under Part II offense definitions such as Fraud, Embezzlement, Stolen Property or All Other Offenses.

Theft by unauthorized taking or transfer — "1. A person is guilty of theft if he obtains or exercises unauthorized control over the property of another with intent to deprive him thereof." M.R.S.A. Title 17-A, § 353



Burglary of a motor vehicle — "A person is guilty of theft if the actor enters a motor vehicle knowing the actor is not licensed or privileged to do so, with the intent to commit a crime therein (and that crime is theft)." M.R.S.A. Title 17-A, § 405

Trend							
Year	2013	2014	2015	2016	2017		2013-2017
Number reported	23,006	20,501	18,801	17,104	15,968		
% change from previous year	-7.3%	-10.9%	-8.3%	-9.0%	-6.6%		
						% change	-30.6%
Rate per 1,000	17.32	15.41	14.14	12.85	11.95		
% change from previous year	-7.2%	-11.0%	-8.2%	-9.2%	-7.0%		
						% change	-31.0%

	Characteristics — 2017	
1 4 4 4	\$ <u>50</u> (\$200	

Type of Criminal Activity				
Pocket-Picking	0.1%			
Purse-Snatching	0.4%			
Shoplifting	19.7%			
From Motor Vehicles				
Motor Vehicle Parts & Accessories	2.1%			
Bicycles	3.4%			
From Buildings	11.0%			
From Coin-Op Machines				
All Other				
Value per Incident				
Over \$200				

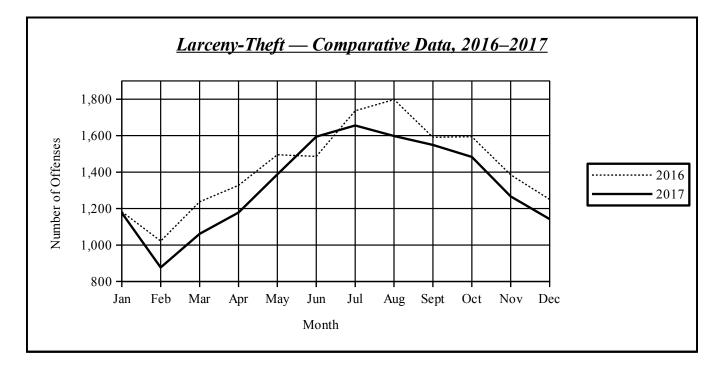
2017	
\$50 to \$200	
Under \$50	
Months of Highest Occuri	rence
July	10.4%
August	10.0%
June	10.0%
Value of Property Stolen durin	g Offense
Total	\$8,538,521.00
Per Incident Average	\$534.73
Clearance Rate	
5,628 Offenses Cleared	
Arrests/Crime Ratio	0.29

Profile of Persons Arrested	
4,690 Arrests	

Age				
17 and under				
18–24				
25–29				
30–34				
35–39				
40 and over				
Sex				
Male				
Female				

LARCENY-THEFT

Larceny by Classification, 2016–2017						
	Nu	umber of Of	ffenses		Value Stolen	
	2016	2017	% change	2016	2017	% change
Pocket-Picking	13	13		\$2,501	\$1,289	-48.5%
Purse-Snatching	38	58	52.6%	\$7,925	\$8,628	8.9%
Shoplifting	3,425	3,138	-8.4%	\$466,363	\$412,415	-11.6%
From Motor Vehicles	2,720	2,444	-10.1%	\$1,258,335	\$898,382	-28.6%
M/V Parts & Accessories	434	333	-23.3%	\$197,723	\$185,424	-6.2%
Bicycles	567	538	-5.1%	\$178,608	\$150,562	-15.7%
From Buildings	2,171	1,753	-19.3%	\$1,473,121	\$1,161,024	-21.2%
From Coin-Op Machines	23	27	17.4%	\$6,969	\$4,171	-40.1%
All Other	7,713	7,664	-0.6%	\$4,954,038	\$5,716,626	15.4%
Totals	17,104	15,968	-6.6%	\$8,545,583	\$8,538,521	-0.1%



MOTOR VEHICLE THEFT

Uniform Crime Reportingefines Motor Vehicle Theft as the larceny or attempted larceny of a motor vehicle, including "joy riding." Excluded from this class is a reported offense where there is lawful access to the vehicle, such as a family situation, or unauthorized use by others with lawful access, such as with employees.

Motor vehicles are defined by UCR as self-propelled vehicles that run on the surface of the land and not on rails, such as automobiles, trucks, buses, motorcycles, motor scooters, snowmobiles, ATVs, etc. Not included are farm equipment, construction equipment, airplanes, motorboats.

Unauthorized use of property — "1. A person is guilty of theft if: A. Knowing that he does not have the consent of the owner, he takes, operates or exercises control over a vehicle, or knowing that the vehicle has been wrongfully obtained, he rides in such vehicle." M.R.S.A. Title 17-A § 360



MOTOR VEHICLE THEFT —

Trend							
Year	2013	2014	2015	2016	2017		2013-2017
Number reported	902	796	810	775	792		
% change from previous year	-8.9%	-11.8%	1.8%	-4.3%	2.2%		
						% change	-12.2%
Rate per 1,000	0.68	0.60	0.61	0.58	0.59		
% change from previous year	-8.2%	-12.0%	1.6%	-4.5%	1.9%		
						% change	-12.8%

Type of Vehicle 2016–2017				
	Auto- mobiles	Trucks/ Buses	Other Vehicles	Totals
2016	607	68	100	775
2017	645	64	83	792
% change	6.3%	-5.9%	-17.0%	2.2%

Locally Stolen M/Vs Recovered 2017

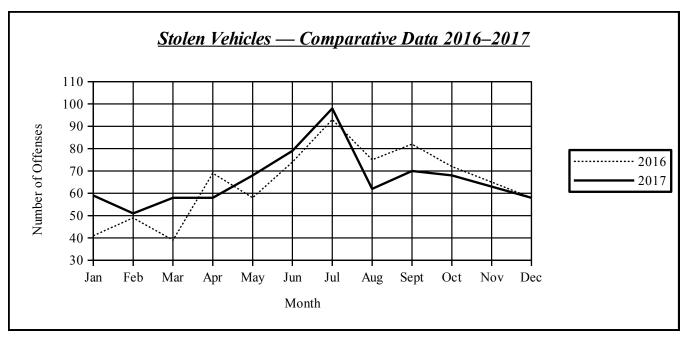
	No. Recovered	% Recovered
Recovered Locally	221	27.9%
Recovered — Other .	Jurisdictions	
	103	13.0%
Total Recovered	324	40.9%
Not Recovered	468	59.1%

Characteristics — 2017

Type of Vehicle				
Automobiles	81.4%			
Truck/Buses	8.1%			
Other Vehicles	10.5%			
Months of Highest Occurrence				
July	12.4%			
June	10.0%			
September	8.8%			
-				

Value of Property Stolen during Offense				
Total	\$5,353,464.00			
Per Incident Average	\$6,759.42			
Number of Locally Stolen M/Vs Recovered				
Valus of Property Recov	vered			
Total	\$3,305,683.00			
Clearance Rate				
339 Offenses Cleared				
Arrests/Crime Ratio	0.28			

Profile of Persons 223 Arrest	
Age	
17 and under	
18–24	
25–29	
30–34	
35–39	
40 and over	
Sex	
Male	
Female	



ARSON

Arson is defined by the Uniform Crime Reporting program as any willful or malicious burning or attempt to burn, with or without intent to defraud, a dwelling house, public building, motor vehicle or aircraft, personal property of another, etc. Only fires determined through investigation to have been willfully or maliciously set are classified as arson. Fires of suspicious or unknown origins are excluded.

"1. A person is guilty of arson if he starts, causes, or maintains a fire or explosion; A. On the property of another with the intent to damage or destroy property thereon; or B. On his own property or the property of another (1) with the intent to enable any person to collect insurance proceeds for the loss caused by the fire or explosion; or (2) which recklessly endangers any person or the property of another." M.R.S.A. Title 17-A, § 802



Trend							
Year	2013	2014	2015	2016	2017		2013-2017
Number reported	140	99	91	209	136		
% change from previous year	-38.1%	-29.3%	-8.1%	129.7%	-34.9%		
						% change	-2.9%
Rate per 1,000	0.11	0.07	0.07	0.16	0.10		
% change from previous year	-38.0%	-32.3%	-2.2%	129.3%	-35.1%		
						% change	-7.5%

Characteristics — 2017

Type of Propert	у
Structural	
Mobile	
Other	
Months of Highest Occ	urrence
August	11.8%
Mar, Jul, Sept	11.0%
Oct, Nov	

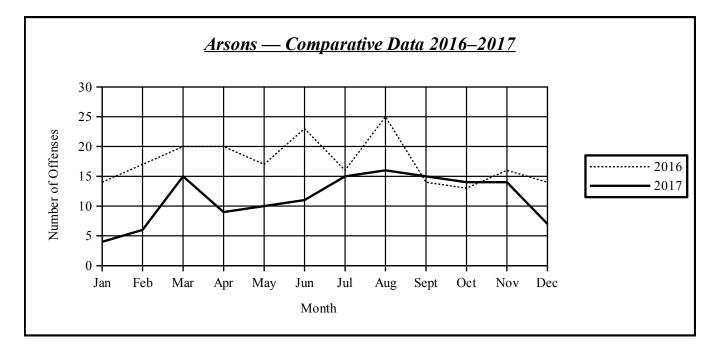
Value of Property Damaged				
Total	\$5,145,046.00			
Per Incident Average	\$37,831.22			
Clearance Ratio				
60 Offenses Cleared				
Arrests/Crime Ratio	0.47			

ARSON -

Profile of Persons Arrested
64 Arrests

Age	
17 and under	
18–24	
25–29	4.7%
30–34	
35–39	7.8%
40 and over	
Sex	
Male	
Female	

Arson by Property Type, 2016–2017							
	Nu	mber of (Offenses	Estimate	d Value of Pro	perty Loss	
	2016	2017	% change	2016	2017	% change	
Structural — Residential	86	52	-39.5%	\$2,905,650	\$1,940,515	-33.2%	
Structural — Non-residential	39	26	-33.3%	\$81,510	\$2,892,060	3448.1%	
Mobile (cars, trailers, boats, etc.)	34	28	-17.6%	\$475,940	\$303,441	-36.2%	
All other (crops, fields, signs, etc.)	50	30	-40.0%	\$35,804	\$9,030	-74.8%	
Totals	209 136 -34.9% \$3,498,904 \$5,145,046 47.0%						



		Arson	Breakdown by	County		
No. Offenses			ses	Estimated Value of Property Loss		
County	2016	2017	% change	2016	2017	% change
Androscoggin	12	5	-58.3%	\$18,390	\$10,700	-41.8%
Aroostook	8	2	-75.0%	\$192,100	\$85,033	-55.7%
Cumberland	25	16	-36.0%	\$442,350	\$6,025	-98.6%
Franklin	6	_	-100.0%	\$185,000	—	-100.0%
Hancock	9	_	-100.0%	\$35,300	_	-100.0%
Kennebec	26	_	-100.0%	\$516,302	—	-100.0%
Knox	6	_	-100.0%	\$86,000	—	-100.0%
Lincoln	3	_	-100.0%	\$131,000	_	-100.0%
Oxford	14	_	-100.0%	\$23,800	_	-100.0%
Penobscot	24	3	-87.5%	\$339,150	\$4,900	-98.6%
Piscataquis	6	_	-100.0%	\$15,200	_	-100.0%
Sagadahoc	11	_	-100.0%	\$153,060	_	-100.0%
Somerset	7	_	-100.0%	\$131,190	_	-100.0%
Waldo	11	_	-100.0%	\$651,195	_	-100.0%
Washington	5	_	-100.0%	\$162,000	_	-100.0%
York	36	7	-80.6%	\$416,867	\$1,354	-99.7%
Fire Marshal		102	100.0%	_	\$5,037,034	100.0%
MDEA					_	
State Police		1	100.0%			
Totals	209	136	-34.9%	\$3,498,904	\$5,145,046	47.0%

HATE CRIME

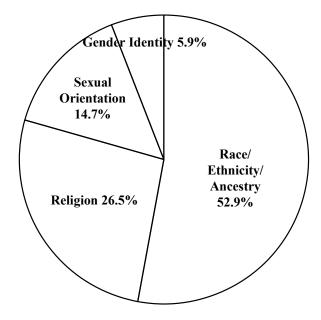
Commencing in 1992, law enforcement officers are to report hate crimes as a supplementary report to the UCR program. Under Title 25 sec. 1544, hate crimes are defined as those that "manifest evidence of prejudice based on race, religion, sexual orientation or ethnicity ...". On June 26, 1997, disability bias was added to the definition of hate crime, creating two new categories: Anti-Mental Disability and Anti-Physical Disability. Two new categories are added to Hate Crime Motivation: Gender and Gender Identity. There have also been numerous other additions to Bias Types. Maine's hate crimes are further reported to the FBI as part of the federal Hate Crimes Statistics Act.

The reported number of hate crime incidents in Maine in 2017 was 33. These incidents involved 43 victims with at least 35 offenders, and resulted in a total of 33 offenses.

Hate Crime 2017

Number of incidents	
Number of victims	43
Number of offenders	35
Number of offenses	33

In 2017, the most commonly reported bias motivation was race/ethnicity/ancestry, followed by religion, sexual orientation, and gender identity hate crimes.



HATE CRIME

Hate Crime Bias Motivation

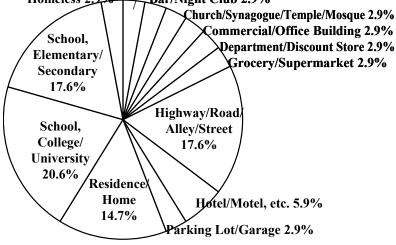
		the Bus Monout	011	
Bias	Group	Dias Turns	Na	% of
Nature	<u>%</u>	Bias Type	No.	Total
Race/	52.9%			
Ethnicity/		Alaska Native		
Ancestry		Anti-Arab	1	2.9%
		Anti-Asian		_
		Anti-Black or African		/
		American	12	35.3%
		Anti-Hispanic or Latino	1	2.9%
		Anti-Multiple Races		
		Group		—
		Anti-Native Hawaiian or		/
		other Pacific Islander	1	2.90%
		Anti-Other	_	
		Race/Ethnicity/Ancestry	3	8.8%
		Anti-White		
Religion	26.5%	Anti-Buddhist		—
		Anti-Catholic	1	2.9%
		Anti-Eastern Orthodox		
		(Russian, Greek, Other)		—
		Anti-Hindu		
		Anti-Islamic (Muslim)	6	17.6%
		Anti-Jehovah's Witness		_
		Anti-Jewish	2	5.9%
		Anti-Mormon		—
		Anti-Multiple Religions		
		Group		—
		Anti-Other Christian		—
		Anti-Other Religion		—
		Anti-Protestant		—
		Anti-Sikh		—
		Anti-Atheism/		
		Agnosticism		
Sexual	14.7%	Anti-Bisexual		
Orientation		Anti-Gay (Male)	2	5.9%
		Anti-Heterosexual		—
		Anti-Lesbian	1	2.9%
		Anti-Lesbian, Gay, Bi-		
		sexual, or Transgender		
		(Mixed Group)	2	5.9%
Disability	_	Anti-Mental Disability		_
-		Anti-Physical Disability		_
Gender	_	Anti-Female		_
		Anti-Male		
Gender	5.9%	Anti-Gender		
Identity		Nonconforming		
,		Anti-Transgender	2	5.9%
Total	100.0%	<u> </u>	34	100.0%

The most frequently reported location of bias crimes in 2017 was colleges and universities. The second most common location was tied between highways, roads, alleys and streets, and elementary and secondary schools. The third was residences and homes.

Hate Crime Locations

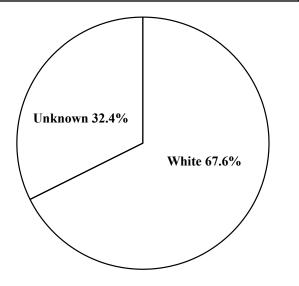
LocationNo.%Abandoned/Condemned StructureAir/Bus/Train TerminalAmusement ParkArena/Stadium/Fairgrounds/ColiseumATM Separate from BankAuto Dealership, New/Used12.9%Bank/Savings and LoanBar/Night Club1Camp/CampgroundChurch/Synagogue/Temple/Mosque1Church/Synagogue/Temple/Mosque1Construction SiteConstruction SiteDaycare FacilityDepartment/Discount Store1Drug Store/Doctor's Office/HospitalFarm FacilityFarm FacilityGovernment/Public BuildingGovernment/Public BuildingGovernment/Public BuildingGrocery/Supermarket12.9%Industrial SiteJail/PrisonLake/WaterwayLiquor StoreMiltary InstallationPark/PlaygroundPark/PlaygroundParking Lot/Garage1Rest AreaRestaurantSchool, College/University7School, College/University7School, College/UniversitySchool, College/UniversityShopping MallSpecialty StoreTribal LandsOther/UnknownTotal <t< th=""><th></th><th>15</th><th></th></t<>		15	
Air/Bus/Train TerminalAmusement ParkArena/Stadium/Fairgrounds/ColiseumATM Separate from BankAuto Dealership, New/Used12.9%Bank/Savings and LoanBar/Night Club12.9%Camp/CampgroundChurch/Synagogue/Temple/Mosque12.9%Commercial/Office Building12.9%Commercial/Office BuildingConstruction SiteConvenience StoreDaycare FacilityDepartment/Discount Store12.9%Dock/Whaf/Freight/Modal TerminalPrig Store/Doctor's Office/HospitalFarm FacilityField/WoodsGovernment/Public BuildingGovernment/Public BuildingIndustrial SiteJail/PrisonLake/WaterwayLiquor StoreParking Lot/Garage12.9%Rest AreaRest AreaRest AreaRest AreaRest Area	Location	No.	%
Air/Bus/Train TerminalAmusement ParkArena/Stadium/Fairgrounds/ColiseumATM Separate from BankAuto Dealership, New/Used12.9%Bank/Savings and LoanBar/Night Club12.9%Camp/CampgroundChurch/Synagogue/Temple/Mosque12.9%Commercial/Office Building12.9%Commercial/Office BuildingConstruction SiteConvenience StoreDaycare FacilityDepartment/Discount Store12.9%Dock/Whaf/Freight/Modal TerminalPrig Store/Doctor's Office/HospitalFarm FacilityField/WoodsGovernment/Public BuildingGovernment/Public BuildingIndustrial SiteJail/PrisonLake/WaterwayLiquor StoreParking Lot/Garage12.9%Rest AreaRest AreaRest AreaRest AreaRest Area	Abandoned/Condemned Structure		
Amusement ParkArena/Stadium/Fairgrounds/ColiseumATM Separate from BankAuto Dealership, New/Used12.9%Bank/Savings and LoanBar/Night Club12.9%Camp/CampgroundChurch/Synagogue/Temple/Mosque12.9%Commercial/Office Building12.9%Commercial/Office Building12.9%Commercial/Office BuildingConstruction SiteConvenience StoreDaycare FacilityDrug Store/Doctor's Office/HospitalFarm Facility/Casino/Race TrackGovernment/Public BuildingGrocery/Supermarket12.9%Industrial SiteJail/PrisonLake/WaterwayLiquor StoreMilitary InstallationParking Lot/Garage12.9%Rental Storage FacilityResidence/Home514.7%Rest AreaRestaurantSchool, College/University720.6%School, Clege/University720.6%School, Elementary/Secondary617.6%Shopping MallSpecialty StoreTribal LandsCommercial StoreCommercial Storage12.9%			_
ATM Separate from BankAuto Dealership, New/Used12.9%Bank/Savings and LoanBar/Night Club12.9%Camp/CampgroundChurch/Synagogue/Temple/Mosque12.9%Commercial/Office Building12.9%Commercial/Office Building12.9%Community CenterConstruction SiteConvenience StoreDaycare FacilityDepartment/Discount Store12.9%Dock/Wharf/Freight/Modal TerminalDrug Store/Doctor's Office/HospitalField/WoodsGovernment/Public BuildingGrocery/Supermarket12.9%Highway/Road/Alley/Street617.6%Hotel/Motel, etc.25.9%Industrial SiteJail/PrisonLake/WaterwayLiquor StoreMilitary InstallationParking Lot/Garage12.9%Rental Storage FacilityRestaurantSchool, College/University720.6%School, College/University720.6%Shopping MallSpecialty StoreTribal LandsOther/Unknown	Amusement Park		_
ATM Separate from BankAuto Dealership, New/Used12.9%Bank/Savings and LoanBar/Night Club12.9%Camp/CampgroundChurch/Synagogue/Temple/Mosque12.9%Commercial/Office Building12.9%Commercial/Office Building12.9%Community CenterConstruction SiteConvenience StoreDaycare FacilityDepartment/Discount Store12.9%Dock/Wharf/Freight/Modal TerminalDrug Store/Doctor's Office/HospitalField/WoodsGovernment/Public BuildingGrocery/Supermarket12.9%Highway/Road/Alley/Street617.6%Hotel/Motel, etc.25.9%Industrial SiteJail/PrisonLake/WaterwayLiquor StoreMilitary InstallationParking Lot/Garage12.9%Rental Storage FacilityRestaurantSchool, College/University720.6%School, College/University720.6%Shopping MallSpecialty StoreTribal LandsOther/Unknown	Arena/Stadium/Fairgrounds/Coliseum		_
Auto Dealership, New/Used12.9%Bank/Savings and LoanBar/Night Club12.9%Camp/CampgroundChurch/Synagogue/Temple/Mosque12.9%Commercial/Office Building12.9%Community CenterConstruction SiteConvenience StoreDaycare FacilityDepartment/Discount Store12.9%Dock/Wharf/Freight/Modal TerminalDrug Store/Doctor's Office/HospitalFarm FacilityField/WoodsGambling Facility/Casino/Race TrackGovernment/Public BuildingGrocery/Supermarket12.9%Industrial SiteJail/PrisonLake/WaterwayLiquor StoreMilitary InstallationParking Lot/Garage12.9%Rental Storage FacilityRest AreaRest AreaSchool, College/University720.6%School, Clege/University720.6%School, Elementary/Secondary617.6%Shopping MallSpecialty StoreTribal LandsOther/Unknown			_
Bank/Savings and Loan—Bar/Night Club12.9%Camp/Campground—Church/Synagogue/Temple/Mosque12.9%Commercial/Office Building12.9%Community Center—Construction Site—Convenience Store—Daycare Facility—Department/Discount Store12.9%Dock/Whart/Freight/Modal Terminal—Drug Store/Doctor's Office/Hospital—Farm Facility—Field/Woods—Gambling Facility/Casino/Race Track—Government/Public Building—Grocery/Supermarket12.9%Highway/Road/Alley/Street617.6%Hotel/Motel, etc.25.9%Industrial Site—Jail/Prison—Lake/Waterway—Liquor Store—Parking Lot/Garage12.9%Rental Storage Facility—Rest Area—Restaurant—School, College/University720.6%School, Clege/University720.6%School, Elementary/Secondary617.6%Shopping Mall——Specialty Store——Tribal Lands——Other/Unknown——		1	2.9%
Bar/Night Club12.9%Camp/CampgroundChurch/Synagogue/Temple/Mosque12.9%Commercial/Office Building12.9%Community CenterConstruction SiteConvenience StoreDaycare FacilityDepartment/Discount Store12.9%Dock/Wharf/Freight/Modal TerminalPrug Store/Doctor's Office/HospitalFarm FacilityFarm Facility/Casino/Race TrackGovernment/Public BuildingGrocery/Supermarket12.9%Industrial SiteJail/PrisonLake/WaterwayLiquor StoreParking Lot/Garage12.9%Rental Storage FacilityParking Lot/Garage12.9%Rest AreaRestaurantSchool, College/University720.6%School, College/University720.6%School, Elementary/Secondary617.6%Service/Gas StationShopping MallSpecialty StoreTribal LandsOther/Unknown			
Camp/CampgroundChurch/Synagogue/Temple/Mosque12.9%Commercial/Office Building12.9%Community CenterConstruction SiteConvenience StoreDaycare FacilityDepartment/Discount Store12.9%Dock/Wharf/Freight/Modal TerminalPrug Store/Doctor's Office/HospitalFarm FacilityField/WoodsGovernment/Public BuildingGrocery/Supermarket12.9%Highway/Road/Alley/Street617.6%Hotel/Motel, etc.25.9%Industrial SiteJail/PrisonLiquor StoreMiltary InstallationParking Lot/Garage12.9%RestaurantSchool, College/University720.6%School, Elementary/Secondary617.6%Service/Gas StationShopping MallSpecialty StoreTribal LandsOther/Unknown		1	2.9%
Church/Synagogue/Temple/Mosque12.9%Commercial/Office Building12.9%Community CenterConstruction SiteConvenience StoreDaycare FacilityDepartment/Discount Store1Pug Store/Doctor's Office/HospitalFram FacilityField/WoodsGovernment/Public SuildingGovernment/Public BuildingGrocery/Supermarket1Highway/Road/Alley/Street6Hodustrial SiteJail/PrisonLake/WaterwayLiquor StoreMilitary InstallationParking Lot/Garage1Parking Lot/Garage FacilityRestaurantSchool, College/University7School, Cellege/University7School, Elementary/Secondary6Shopping MallSpecialty StoreTribal LandsOther/Unknown			
Commercial/Öffice Building12.9%Community CenterConstruction SiteConvenience StoreDaycare FacilityDepartment/Discount Store1Pug Store/Doctor's Office/HospitalFarm FacilityField/WoodsGovernment/Public BuildingGrocery/Supermarket1Pail/PrisonLake/WaterwayLiquor StoreMilitary InstallationPark/PlaygroundParking Lot/Garage1PastaurantSchool, College/University7School, Clege/University1School, StoreShopping MallShopping Mall-		1	2.9%
Community Center—Construction Site—Convenience Store—Daycare Facility—Department/Discount Store1Drug Store/Doctor's Office/Hospital—Farm Facility—Field/Woods—Gambling Facility/Casino/Race Track—Government/Public Building—Grocery/Supermarket1Liquor Store1Jail/Prison—Lake/Waterway—Liquor Store—Military Installation—Parking Lot/Garage12.9%14.7%Restaurant—School, College/University720.6%School, Elementary/Secondary617.6%Mole, John—Tribal Lands—Other/Unknown—		1	2.9%
Construction Site—Convenience Store—Daycare Facility—Department/Discount Store1Prug Store/Doctor's Office/Hospital—Farm Facility—Field/Woods—Gambling Facility/Casino/Race Track—Government/Public Building—Grocery/Supermarket1Lighway/Road/Alley/Street61117.6%Hodel/Motel, etc.2Jail/Prison—Liquor Store—Parking Lot/Garage1Parking Lot/Garage1Restaurant—School, College/University7School, Elementary/Secondary6School, Elementary/Secondary1Shopping Mall—Specialty Store—Tribal Lands—Other/Unknown—			_
Daycare Facility—Department/Discount Store12.9%Dock/Wharf/Freight/Modal Terminal—Drug Store/Doctor's Office/Hospital—Farm Facility—Field/Woods—Gambling Facility/Casino/Race Track—Government/Public Building—Grocery/Supermarket12.9%Highway/Road/Alley/Street6117.6%Hotel/Motel, etc.2Jail/Prison—Lake/Waterway—Liquor Store—Parking Lot/Garage1Parking Lot/Garage Facility—Restaurant—School, College/University7School, Clege/University7School, Elementary/Secondary6School, Elementary/Secondary1Shopping Mall—Specialty Store—Tribal Lands—Other/Unknown—			_
Department/Discount Store12.9%Dock/Wharf/Freight/Modal TerminalDrug Store/Doctor's Office/HospitalFarm FacilityField/WoodsGambling Facility/Casino/Race TrackGovernment/Public BuildingGrocery/Supermarket12.9%Highway/Road/Alley/Street617.6%Hotel/Motel, etc.2Jail/PrisonLake/WaterwayLiquor StoreParking Lot/Garage1Parking Lot/Garage1RestaurantSchool, College/University7School, Elementary/Secondary6School, Elementary/Secondary1Shopping MallSpecialty StoreTribal LandsOther/Unknown			
Department/Discount Store12.9%Dock/Wharf/Freight/Modal TerminalDrug Store/Doctor's Office/HospitalFarm FacilityField/WoodsGambling Facility/Casino/Race TrackGovernment/Public BuildingGrocery/Supermarket12.9%Highway/Road/Alley/Street617.6%Hotel/Motel, etc.2Jail/PrisonLake/WaterwayLiquor StoreParking Lot/Garage1Parking Lot/Garage1RestaurantSchool, College/University7School, Elementary/Secondary6School, Elementary/Secondary1Shopping MallSpecialty StoreTribal LandsOther/Unknown	Daycare Facility		
Dock/Wharf/Freight/Modal Terminal		1	2.9%
Drug Store/Doctor's Office/HospitalFarm FacilityField/WoodsGambling Facility/Casino/Race TrackGovernment/Public BuildingGrocery/Supermarket1Parkore6Highway/Road/Alley/Street612.9%Hotel/Motel, etc.2Jail/PrisonLake/WaterwayLiquor StoreMilitary InstallationParking Lot/Garage12.9%14.7%RestaurantSchool, College/University7School, Clementary/Secondary6School, Elementary/Secondary1Shopping MallSpecialty StoreTribal LandsOther/Unknown			
Farm Facility—Field/Woods—Gambling Facility/Casino/Race Track—Government/Public Building—Grocery/Supermarket112.9%Highway/Road/Alley/Street617.6%Hotel/Motel, etc.2Jail/Prison—Lake/Waterway—Liquor Store—Military Installation—Parking Lot/Garage12.9%Rental Storage Facility—Residence/Home514.7%Rest Area—School, College/University7School, Cellege/University7School, Elementary/Secondary6School, Elementary/Secondary1Shopping Mall—Specialty Store—Tribal Lands—Other/Unknown—			_
Gambling Facility/Casino/Race Track—Government/Public Building—Grocery/Supermarket12.9%Highway/Road/Alley/Street617.6%Hotel/Motel, etc.25.9%Industrial Site—Jail/Prison—Lake/Waterway—Liquor Store—Military Installation—Parking Lot/Garage12.9%Rental Storage Facility—Residence/Home514.7%Rest Area—School, College/University720.6%School, Elementary/Secondary617.6%Service/Gas Station——Shopping Mall—Specialty Store——Tribal Lands——Other/Unknown——	o		_
Government/Public Building—Grocery/Supermarket12.9%Highway/Road/Alley/Street617.6%Hotel/Motel, etc.25.9%Industrial Site—Jail/Prison—Lake/Waterway—Liquor Store—Military Installation—Park/Playground—Parking Lot/Garage12.9%1Residence/Home514.7%Restaurant—School, College/University7School, Elementary/Secondary6School, Elementary/Secondary1Shopping Mall—Specialty Store—Tribal Lands—Other/Unknown—	Field/Woods		_
Government/Public Building—Grocery/Supermarket12.9%Highway/Road/Alley/Street617.6%Hotel/Motel, etc.25.9%Industrial Site—Jail/Prison—Lake/Waterway—Liquor Store—Military Installation—Park/Playground—Parking Lot/Garage12.9%1Residence/Home514.7%Restaurant—School, College/University7School, Elementary/Secondary6School, Elementary/Secondary1Shopping Mall—Specialty Store—Tribal Lands—Other/Unknown—	Gambling Facility/Casino/Race Track		_
Highway/Road/Alley/Street617.6%Hotel/Motel, etc.25.9%Industrial Site—Jail/Prison—Lake/Waterway—Liquor Store—Military Installation—Park/Playground—Parking Lot/Garage12.9%Rental Storage Facility—Residence/Home514.7%Rest Area—School, College/University720.6%School, Elementary/Secondary6Shepping Mall—Specialty Store—Tribal Lands—Other/Unknown—	• • •		_
Highway/Road/Alley/Street617.6%Hotel/Motel, etc.25.9%Industrial Site—Jail/Prison—Lake/Waterway—Liquor Store—Military Installation—Park/Playground—Parking Lot/Garage12.9%Rental Storage Facility—Residence/Home514.7%Rest Area—School, College/University720.6%School, Elementary/Secondary6Shepping Mall—Specialty Store—Tribal Lands—Other/Unknown—	Grocery/Supermarket	1	2.9%
Hotel/Motel, etc.25.9%Industrial Site—Jail/Prison—Lake/Waterway—Liquor Store—Military Installation—Park/Playground—Parking Lot/Garage12.9%Rental Storage Facility—Residence/Home514.7%Rest Area—School, College/University720.6%School, Elementary/Secondary6Shelter/Mission, Homeless12.9%Shopping Mall—Specialty Store—Tribal Lands—Other/Unknown—		6	17.6%
Jail/Prison—Lake/Waterway—Liquor Store—Military Installation—Park/Playground—Parking Lot/Garage1Parking Lot/Garage1Residence/Home514.7%Rest Area—Restaurant—School, College/University720.6%School, Elementary/Secondary612.9%Shepping Mall—Specialty Store—Tribal Lands—Other/Unknown—		2	5.9%
Lake/Waterway—Liquor Store—Military Installation—Park/Playground—Parking Lot/Garage1Parking Lot/Garage1Residence/Home514.7%Rest Area—Restaurant—School, College/University720.6%School, Elementary/Secondary612.9%Shelter/Mission, Homeless12.9%Shopping Mall—Specialty Store—Tribal Lands—Other/Unknown—	Industrial Site		_
Liquor Store—Military Installation—Park/Playground—Parking Lot/Garage1Parking Lot/Garage1Rental Storage Facility—Residence/Home514.7%Rest Area—Restaurant—School, College/University720.6%School, Elementary/Secondary6Service/Gas Station—Shelter/Mission, Homeless12.9%Shopping Mall—Specialty Store—Tribal Lands—Other/Unknown—	Jail/Prison		_
Liquor Store—Military Installation—Park/Playground—Parking Lot/Garage1Parking Lot/Garage1Rental Storage Facility—Residence/Home514.7%Rest Area—Restaurant—School, College/University720.6%School, Elementary/Secondary6Service/Gas Station—Shelter/Mission, Homeless12.9%Shopping Mall—Specialty Store—Tribal Lands—Other/Unknown—	Lake/Waterway		_
Park/Playground—Parking Lot/Garage12.9%Rental Storage Facility—Residence/Home514.7%Rest Area—Restaurant—School, College/University720.6%School, Elementary/Secondary617.6%Service/Gas Station—Shelter/Mission, Homeless12.9%Shopping Mall—Specialty Store—Tribal Lands—Other/Unknown—			_
Parking Lot/Garage12.9%Rental Storage Facility—Residence/Home514.7%Rest Area—Restaurant—School, College/University720.6%School, Elementary/Secondary617.6%Service/Gas Station—Shelter/Mission, Homeless12.9%Shopping Mall—Specialty Store—Tribal Lands—Other/Unknown—	Military Installation		_
Parking Lot/Garage12.9%Rental Storage Facility—Residence/Home514.7%Rest Area—Restaurant—School, College/University720.6%School, Elementary/Secondary617.6%Service/Gas Station—Shelter/Mission, Homeless12.9%Shopping Mall—Specialty Store—Tribal Lands—Other/Unknown—	Park/Playground		_
Residence/Home514.7%Rest Area—Restaurant—School, College/University720.6%School, Elementary/Secondary617.6%Service/Gas Station—Shelter/Mission, Homeless12.9%Shopping Mall—Specialty Store—Tribal Lands—Other/Unknown—		1	2.9%
Residence/Home514.7%Rest Area—Restaurant—School, College/University720.6%School, Elementary/Secondary617.6%Service/Gas Station—Shelter/Mission, Homeless12.9%Shopping Mall—Specialty Store—Tribal Lands—Other/Unknown—	Rental Storage Facility		—
Restaurant—School, College/University720.6%School, Elementary/Secondary617.6%Service/Gas Station—Shelter/Mission, Homeless12.9%Shopping Mall—Specialty Store—Tribal Lands—Other/Unknown—		5	14.7%
School, College/University720.6%School, Elementary/Secondary617.6%Service/Gas Station—Shelter/Mission, Homeless12.9%Shopping Mall—Specialty Store—Tribal Lands—Other/Unknown—	Rest Area		—
School, Elementary/Secondary617.6%Service/Gas Station—Shelter/Mission, Homeless12.9%Shopping Mall—Specialty Store—Tribal Lands—Other/Unknown—			—
School, Elementary/Secondary617.6%Service/Gas Station—Shelter/Mission, Homeless12.9%Shopping Mall—Specialty Store—Tribal Lands—Other/Unknown—		7	20.6%
Shelter/Mission, Homeless12.9%Shopping Mall—Specialty Store—Tribal Lands—Other/Unknown—		6	17.6%
Shopping MallSpecialty StoreTribal LandsOther/Unknown	Service/Gas Station		_
Specialty Store — Tribal Lands — Other/Unknown —	Shelter/Mission, Homeless	1	2.9%
Specialty Store — Tribal Lands — Other/Unknown —			_
Tribal Lands — Other/Unknown —			—
	Tribal Lands		—
Total 34 100.0%			
	Total	34	100.0%

Shelter/Mission, Auto Dealership, New/Used 2.9% Homeless 2.9% / Bar/Night Club 2.9%



The most common race of suspected offenders of hate crimes was white.

Hate Crime Offenders by Race					
Suspected Offenders' Race	No.	% of Total			
White	23	67.6%			
Black or African American		—			
American Indian or Alaska Native		—			
Asian		_			
Group of Multiple Races		_			
Unknown	11	32.4%			
Native Hawaiian or Other Pacific					
Islander		_			
Total	34	100.0%			



Information on the victims of hate crimes is limited to victim type. While bias motivation information identifies the offender's bias, it is important to note that the victim may not actually belong to the group the offender sought to harm. For this reason, information on the victims' actual group membership is not recorded.

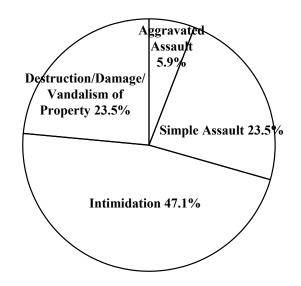
Victim type, in the hate crime data collection program, is listed as: individual, business, financial institution, government, religious organization, other and unknown. Of these victim types, individuals were reported to be the main hate crime target.

Hate Crime Offense	s by Victi	m Type
Victim Type	No.	% of Total
Individual	31	91.2%
Business		
Financial Institution		_
Government		
Religious Organization	2	5.9%
Other	1	2.9%
Unknown		_
Total	34	100.0%

Offense information in the hate crime data collection program are defined in accordance with federal Uniform Crime Reporting definitions and do not necessarily conform to Maine state definitions. Complete offense definitions are available in the appendix to this publication.

Hate crime offense information falls into the eight index crimes — murder, rape, robbery, aggravated assault, burglary, larceny-theft, motor vehicle theft, and arson plus the non-index crimes of simple assault, intimidation and vandalism. New hate crime offenses of human trafficking, commercial sex acts; and human trafficking, involuntary servitude, have been added.

Hate Crime by	Offense	
Offense	Volume	% of Total
Murder		—
Rape		—
Robbery		
Aggravated Assault	2	5.9%
Burglary		
Larceny-Theft		—
Motor Vehicle Theft		—
Arson		
Simple Assault	8	23.5%
Intimidation	16	47.1%
Destruction/Damage/Vandalism of		
Property	8	23.5%
Human Trafficking, Commercial		
Sex Acts		—
Human Trafficking, Involuntary		
Servitude		—
Total	34	100.0%



Hate Crime Offenses Reported by Agency

1	Augusta Po	olice Department	
Biddeford Police Department Aggravated Assault Anti-Arab Anti-Arab Anti-Gay (Male) Lewiston Police Department Anti-Black or African American Old Orchard Beach Police Department Anti-Black or African American Intimidation Anti-Black or African American Anti-Islack or African American Anti-Islack or African American Anti-Black or African American Anti-Black or African American Anti-Other Race/Ethnicity/Ancestry Anti-Islamic (Muslim) Simple Assault Anti-Other Race/Ethnicity/Ancestry Anti-Islamic (Muslim) Simple Assault Anti-Other Race/Ethnicity/Ancestry Intimidation Anti-Islamic (Muslim) Simple Assault Anti-Other Race/Ethnicity/Ancestry Rumford Police Department Destruction/Damage/Vandalism Anti-Black or African American Saco Police Department Intimidation Anti-Islamic or African American Sanford Police Department Intimidation Anti-Islamic or African American Intimidation Anti-Black or African American Anti-Black or African American Sanford Police Department Intimidation Anti-Islamic or African American Intimidation Anti-Islamic (Muslim) Intimidation Anti-Is	•	1Simple Assault	Anti-Islamic (Muslim)
1	Biddeford		
1		1Aggravated Assault	Anti-Arab
Lewiston Police Department 1			
1 Destruction/Damage/Vandalism Anti-Black or African American Old Orchard Beach Police Department 1 Simple Assault Anti-Black or African American 1 Intimidation Anti-Black or African American 1 1 Intimidation Anti-Black or African American 1 Intimidation Anti-Gay (Male) Portland Police Department 1 Aggravated Assault Anti-Dther Race/Ethnicity/Ancestry 1 Intimidation Anti-Uther Race/Ethnicity/Ancestry 1 1 Intimidation Anti-Native Hawaiian or Other Pacific Islander 2 Intimidation Anti-Islamic (Muslim) 3 Simple Assault Anti-Other Race/Ethnicity/Ancestry Rumford Police Department 1 Intimidation 1 Intimidation Anti-Black or African American 1 Simple Assault Anti-Other Race/Ethnicity/Ancestry Rumford Police Department 1 Intimidation 1 Intimidation Anti-Black or African American 1 Destruction/Damage/Vandalism Anti-Hispanic or Latino Sanford Police Department 1 Intimidation <tr< th=""><th>Lewiston P</th><th></th><th></th></tr<>	Lewiston P		
Old Orchard Beach Police Department 1 Simple Assault Anti-Black or African American 1 Intimidation Anti-Black or African American 1 Intimidation Anti-Black or African American 1 Intimidation Anti-Black or African American 2 Intimidation Anti-Other Race/Ethnicity/Ancestry 1 Intimidation Anti-Vesbian 1 Simple Assault Anti-Vesbian 1 Simple Assault Anti-Vesbian 1 Intimidation Anti-Vescore 1 Destruction/Damage/Vandalism Anti-Vescore 1 Destruction/Damage/Vandalism Anti-Vescore 1 Intimidation Anti-Vescore 1 Intimidation Anti-Vescore 2 Intimidation Anti-Vescore			Anti-Black or African American
1 Simple Assault Anti-Black or African American 1 Intimidation Anti-Black or African American 1 Intimidation Anti-Gay (Male) Portland Police Department 1 Aggravated Assault Anti-Black or African American 2 Intimidation Anti-Other Race/Ethnicity/Ancestry 1 Intimidation Anti-Islamic (Muslim) 3 Simple Assault Anti-Islamic (Muslim) 3 Simple Assault Anti-Other Race/Ethnicity/Ancestry 1 Intimidation Anti-Black or African American 1 Intimidation Anti-Black or African American 3 Simple Assault Anti-Islamic (Muslim) 3 Simple Assault Anti-Other Race/Ethnicity/Ancestry Rumford Police Department Intimidation Anti-Black or African American 1 Destruction/Damage/Vandalism Anti-Black or African American Sanford Police Department Intimidation Anti-Hispanic or Latino Sanford Police Department Intimidation Anti-Hispanic or Latino Simple Assault Anti-Transgender Intimidation 1	Old Orcha		
1 Intimidation Anti-Black or African American 1 Intimidation Anti-Gay (Male) Portland Police Department 1 Aggravated Assault Anti-Black or African American 2 Intimidation Anti-Other Race/Ethnicity/Ancestry 1 Intimidation Anti-Islamic (Muslim) 3 Simple Assault Anti-Islamic (Muslim) 3 Simple Assault Anti-Other Race/Ethnicity/Ancestry 1 Intimidation Anti-Islamic (Muslim) 3 Simple Assault Anti-Other Race/Ethnicity/Ancestry Rumford Police Department 1 Intimidation Anti-Other Race/Ethnicity/Ancestry 1 Intimidation Anti-Other Race/Ethnicity/Ancestry Rumford Police Department 1 Destruction/Damage/Vandalism Anti-Black or African American 1 Destruction/Damage/Vandalism Anti-Hispanic or Latino Sanford Police Department 1 Intimidation Anti-Black or African American 1 Intimidation Anti-Black or African American 1 Intimidation Anti-Black or Af			Anti-Black or African American
Portland Police Department 1			
Portland Police Department 1		1Intimidation	Anti-Gay (Male)
1 Aggravated Assault Anti-Black or African American 2 Intrimidation Anti-Other Race/Ethnicity/Ancestry 1 Intrimidation Anti-Native Hawaiian or Other Pacific Islander 2 Intimidation Anti-Native Hawaiian or Other Pacific Islander 2 Intimidation Anti-Native Hawaiian or Other Pacific Islander 3 Simple Assault Anti-Staric (Muslim) 3 Simple Assault Anti-Other Race/Ethnicity/Ancestry Rumford Police Department 1 Intimidation Anti-Black or African American 1 Destruction/Damage/Vandalism Anti-Black or African American Saco Police Department Anti-Black or African American 1 Destruction/Damage/Vandalism Anti-Black or African American 1 Destruction/Damage/Vandalism Anti-Black or African American 1 Intrimidation Anti-Hispanic or Latino Sanford Police Department Intimidation Anti-Hispanic or Latino Sanford Police Department Intimidation Anti-Black or African American 1 Intimidation Anti-Black or African American 1 Intimidation Anti	Portland P		
2			Anti-Black or African American
1 Intimidation Anti-Lesbian 1 Intimidation Anti-Native Hawaiian or Other Pacific Islander 2 Intimidation Anti-Islamic (Muslim) 3 Simple Assault Anti-Black or African American 1 Intimidation Anti-Black or African American 1 Intimidation Anti-Black or African American 1 Intimidation Anti-Black or African American Saco Police Department 1 Destruction/Damage/Vandalism 1 Destruction/Damage/Vandalism Anti-Catholic 1 Intimidation Anti-Hispanic or Latino Sanford Police Department 1 Intimidation 1 Intimidation Anti-Black or African American 1 Intimidation Anti-Hispanic or Latino Sanford Police Department 1 Intimidation 1 Intimidation Anti-Black or African American 1 Intimidation Anti-Black or African American 1 Intimidation Anti-Black or African American 1 Intimidation Anti-Islamic (Muslim) 2 Intimidation Anti-Islamic (Muslim) <th></th> <th></th> <th></th>			
1 Intimidation Anti-Native Hawaiian or Other Pacific Islander 2 Intimidation Anti-Islamic (Muslim) 3 Simple Assault Anti-Black or African American 1 Simple Assault Anti-Other Race/Ethnicity/Ancestry Rumford Police Department 1 Intimidation Anti-Black or African American Saco Police Department 1 Destruction/Damage/Vandalism Anti-Jewish 1 Destruction/Damage/Vandalism Anti-Jewish 1 1 Destruction/Damage/Vandalism Anti-Stepart Police Anti-Ispanic or Latino Sanford Police Department 1 Intimidation Anti-Transgender 2 Intimidation Anti-Black or African American 1 Intimidation Anti-Black or African American 1 Simple Assault Anti-Black or African American 1 Destruction/Damage/Vandalism Anti-Black or African American 1 Destruction/Damage/Vandalism Anti-Black or African American 1 Destruction/Damage/Vandalism Anti-Black or African American 2 Destruction/Damage/Vandalism Anti-Islamic (Mus			
2			
3Simple AssaultAnti-Black or African American 1Simple AssaultAnti-Other Race/Ethnicity/Ancestry Rumford Police Department 1IntimidationAnti-Black or African American Saco Police Department 1Destruction/Damage/VandalismAnti-Black or African American Saco Police Department 1Destruction/Damage/VandalismAnti-Jewish 1Destruction/Damage/VandalismAnti-Gatholic 1IntimidationAnti-Hispanic or Latino Sanford Police Department 1Destruction/Damage/VandalismAnti-Hispanic or Latino Sanford Police Department 1IntimidationAnti-Hispanic or Latino Sanford Police Department 1IntimidationAnti-Black or African American 1			
1 Simple Assault Anti-Other Race/Ethnicity/Ancestry Rumford Police Department 1 Intimidation Anti-Black or African American Saco Police Department 1 Destruction/Damage/Vandalism Anti-Jewish 1 Destruction/Damage/Vandalism Anti-Jewish 1 Destruction/Damage/Vandalism Anti-Jewish 1 Intimidation Anti-Transgender 2 Intimidation Anti-Black or African American 1 Intimidation Anti-Black or African American 1 Simple Assault Anti-Black or African American 1 Simple Assault Anti-Black or African American 1 Destruction/Damage/Vandalism Anti-Black or African American 1 Intimidation Anti-Islamic (Muslim) 1 Intimidation Anti-Islamic (Muslim) 2 Destruction/Damage/Vandalism Anti-Islamic (Muslim) 2 Destruction/Damage/Vandalism Anti-Lesbian, Gay, Bisexual or Transgender 2 Destruction/Damage/Vandalism Anti-Lesbian, Gay, Bisexual or Transgender 2 Destruction/Damage/Vandalism Anti-			
Rumford Police Department 1			
1	Rumford P	•	
Saco Police Department 1 Destruction/Damage/Vandalism 1 Destruction/Damage/Vandalism 1 Destruction/Damage/Vandalism 1 Intimidation 2 Intimidation 1 Intimidation 3 Anti-Hispanic or Latino Sanford Police Department Anti-Transgender 2 Intimidation 3 Anti-Black or African American 1 Simple Assault Anti-Black or African American 1 Destruction/Damage/Vandalism Anti-Black or African American 1 Intimidation 1 Destruction/Damage/Vandalism Anti-Islamic (Muslim) Intimidation 2 Destruction/Damage/Vandalism Anti-Islamic (Muslim) Destruction/Damage/Vandalism			Anti-Black or African American
1 Destruction/Damage/Vandalism Anti-Jewish 1 Destruction/Damage/Vandalism Anti-Catholic 1 Intimidation Anti-Hispanic or Latino Sanford Police Department 1 Anti-Iransgender 2 Intimidation Anti-Black or African American 1 Simple Assault Anti-Black or African American 1 Destruction/Damage/Vandalism Anti-Islamic (Muslim) 1 Intimidation Anti-Islamic (Muslim) 2 Destruction/Damage/Vandalism Anti-Lesbian, Gay, Bisexual or Transgender 1 University of Maine, Gorpham Anti-Lesbian, Gay, Bisexual or Transgender 2 Destruction/Damage/Vandalism Anti-Lesbian, Gay, Bisexual or Transgender 1 Intimidation Anti-Iransgender 10 34	Saco Polic		
1		•	Anti-Jewish
1IntimidationAnti-Hispanic or Latino Sanford Police Department 1IntimidationAnti-Transgender 2IntimidationAnti-Black or African American 1Simple AssaultAnti-Black or African American 1Simple AssaultAnti-Black or African American 1Destruction/Damage/VandalismAnti-Black or African American 1Destruction/Damage/VandalismAnti-Islamic (Muslim) 1Destruction/Damage/VandalismAnti-Islamic (Muslim) 2Destruction/Damage/VandalismAnti-Islamic (Muslim) 2Destruction/Damage/VandalismAnti-Islamic (Muslim) 2Destruction/Damage/VandalismAnti-Lesbian, Gay, Bisexual or Transgender (Mixed Group) Waldo Courty Sheriff's Office 1IntimidationAnti-Transgender 10 34			
Sanford Police Department 1IntimidationAnti-Transgender 1Simple AssaultAnti-Black or African American 1Simple AssaultAnti-Black or African American University of Maine, Gorham 1Destruction/Damage/VandalismAnti-Black or African American 1Destruction/Damage/VandalismAnti-Black or African American 1Destruction/Damage/VandalismAnti-Islamic (Muslim) 1Destruction/Damage/VandalismAnti-Islamic (Muslim) 2Destruction/Damage/VandalismAnti-Islamic (Muslim) 2Destruction/Damage/VandalismAnti-Lesbian, Gay, Bisexual or Transgender (Mixed Group) Waldo County Sheriff's Office 1IntimidationAnti-Transgender 10 34			
1IntimidationAnti-Transgender 2IntimidationAnti-Black or African American 1Simple AssaultAnti-Black or African American University of Maine, Gorham 1Destruction/Damage/VandalismAnti-Black or African American 1Destruction/Damage/VandalismAnti-Islamic (Muslim) 1Destruction/Damage/VandalismAnti-Islamic (Muslim) 1Destruction/Damage/VandalismAnti-Jewish 2Destruction/Damage/VandalismAnti-Lesbian, Gay, Bisexual or Transgender (Mixed Group) Waldo County Sheriff's Office 1IntimidationAnti-Transgender 10	Sanford Po		•
2IntimidationSimple AssaultAnti-Black or African American 1Simple AssaultAnti-Black or African American University of Maine, Gorham 1Destruction/Damage/VandalismAnti-Black or African American 1IntimidationAnti-Islamic (Muslim) 1Destruction/Damage/VandalismAnti-Islamic (Muslim) 2Destruction/Damage/VandalismAnti-Jewish 2Destruction/Damage/VandalismAnti-Islamic (Muslim) 2Destruction/Damage/VandalismAnti-Lesbian, Gay, Bisexual or Transgender (Mixed Group) Waldo County Sheriff's Office 1IntimidationAnti-Transgender 10 34			Anti-Transgender
1Simple AssaultAnti-Black or African American University of Maine, Gorham 1Destruction/Damage/VandalismAnti-Black or African American 1IntimidationAnti-Islamic (Muslim) 1Destruction/Damage/VandalismAnti-Islamic (Muslim) 2Destruction/Damage/VandalismAnti-Islamic (Muslim) 2Destruction/Damage/VandalismAnti-Lesbian, Gay, Bisexual or Transgender (Mixed Group) Waldo County Sheriff's Office 1IntimidationAnti-Transgender 10			
University of Maine, Gorham 1Destruction/Damage/VandalismAnti-Black or African American 1IntimidationAnti-Islamic (Muslim) 1Destruction/Damage/VandalismAnti-Islamic (Muslim) 2Destruction/Damage/VandalismAnti-Islamic (Muslim) 2Destruction/Damage/VandalismAnti-Lesbian, Gay, Bisexual or Transgender (Mixed Group) Waldo County Sheriff's Office 1IntimidationAnti-Transgender 10		1Simple Assault	Anti-Black or African American
1Destruction/Damage/VandalismAnti-Black or African American 1IntimidationAnti-Islamic (Muslim) 1IntimidationAnti-Jewish 2Destruction/Damage/VandalismAnti-Islamic (Muslim) 2Destruction/Damage/VandalismAnti-Lesbian, Gay, Bisexual or Transgender (Mixed Group) Waldo County Sheriff's Office 1IntimidationAnti-Islamic 10 34	University	•	
1IntimidationAnti-Islamic (Muslim) 1IntimidationAnti-Jewish 2Destruction/Damage/VandalismAnti-Islamic (Muslim) 2Destruction/Damage/VandalismAnti-Islamic (Muslim) 2Destruction/Damage/VandalismAnti-Lesbian, Gay, Bisexual or Transgender (Mixed Group) Waldo County Sheriff's Office 1IntimidationAnti-Transgender 10 34	,		Anti-Black or African American
1IntimidationAnti-Jewish 2Destruction/Damage/VandalismAnti-Islamic (Muslim) 2Destruction/Damage/VandalismAnti-Islamic (Muslim) 2Destruction/Damage/VandalismAnti-Lesbian, Gay, Bisexual or Transgender (Mixed Group) Waldo County Sheriff's Office 1IntimidationAnti-Transgender 10 34			
2Destruction/Damage/VandalismAnti-Lesbian, Gay, Bisexual or Transgender (Mixed Group) Waldo County Sheriff's Office 1IntimidationAnti-Transgender 10 34			
2Destruction/Damage/VandalismAnti-Lesbian, Gay, Bisexual or Transgender (Mixed Group) Waldo County Sheriff's Office 1IntimidationAnti-Transgender 10 34		2Destruction/Damage/Vandalism	Anti-Islamic (Muslim)
(Mixed Group) Waldo County Sheriff's Office 1IntimidationAnti-Transgender 10 34			
Waldo County Sheriff's Office 1 1 10 34			· · ·
1 1 10 34	Waldo Cou	Inty Sheriff's Office	· · · · · · · · · · · · · · · · · · ·
10 34		-	Anti-Transgender
	10		
	Agencies	Offenses	

STOLEN AND RECOVERED PROPERTY VALUES

Supplementary reports relating to property stolen and recovered provide information on the estimated value of such property. The investigating officer has the obligation to assess the value of property stolen and recovered in each crime index offense. The officer is guided by the following instructions:

- 1. Use fair market value for items subject to depreciation.
- 2. Use wholesale cost of goods stolen from retail establishments.
- 3. Use victim's evaluation of non-depreciable items.
- 4. Use cost of replacement to victims for new or almost new items.

There was over 17 million dollars' worth of property reported stolen in Maine during 2017. This value does not include the value of property damaged due to vandalism, malicious mischief or arson.

During 2017:

- Property stolen totaled \$17,384,220, down 2.9% from the 2016 figure of \$17,906,593.
- There was \$4,819,306 worth of property recovered, down 5.6% from \$5,106,200 in 2016.
- The rate of recovery was 27.7%, compared to 28.5% for 2016.
- The property type with the highest recovery rate was Locally Stolen Motor Vehicles, 63.1%.
- The dollar value of property stolen and recovered less motor vehicles was \$12,145,903 stolen, \$1,513,623 (12.5%) recovered.

	Breakdown by Type and Value of Property										
Type of Property	Value Stolen	Value Recovered	Percent Recovered								
Currency, Notes, etc.	\$3,808,052	\$253,519	6.7%								
Jewelry, Precious Metals	\$1,434,795	\$96,802	6.7%								
Clothing and Furs	\$361,416	\$76,480	21.2%								
Locally Stolen Motor Vehicles	\$5,238,317	\$3,305,683	63.1%								
Office Equipment	\$393,004	\$66,957	17.0%								
TVs, Radios, VCRs, Cameras	\$373,112	\$39,011	10.5%								
Firearms	\$267,492	\$57,018	21.3%								
Household Goods	\$307,644	\$53,502	17.4%								
Consumable Goods	\$469,476	\$53,531	11.4%								
Livestock	\$17,338	\$659	3.8%								
Miscellaneous	\$4,713,574	\$816,144	17.3%								
Totals	\$17,384,220	\$4,819,306	27.7%								

Clearance Rate

For Uniform Crime Reporting purposes, a crime index offense is cleared when a law enforcement agency has identified the offender, there is enough evidence to charge him, and he is actually taken into custody. The arrest of one person can clear several crimes, or several persons may be arrested in the process of clearing one crime.

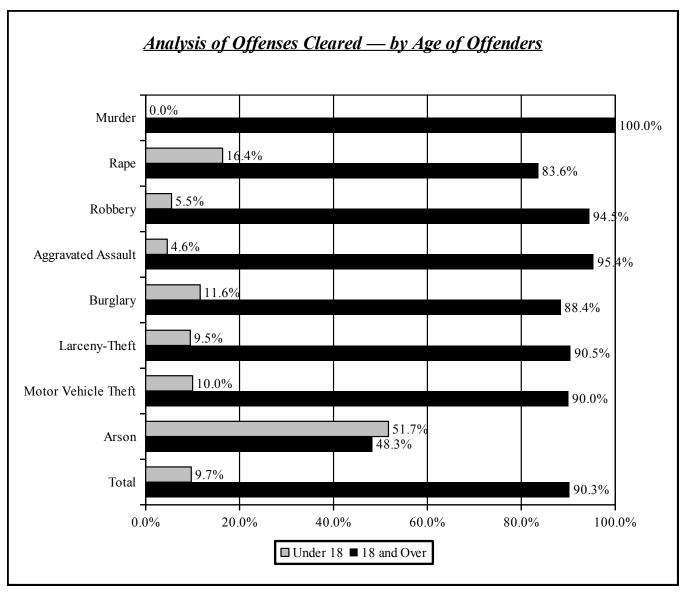
Crime solutions are also recorded in exceptional circumstances when some elements beyond law enforcement control precludes formal charges against the offender. An offense may be exceptionally cleared when it falls into one of the following categories:

- 1. The offender commits suicide.
- 2. A double murder occurs (two persons kill each other).
- 3. The offender dies after making a confession (dying declaration).
- 4. The offender is killed by law enforcement officers.
- 5. The offender confesses to committing a crime while already in custody for another crime or serving a sentence.
- 6. The offender is prosecuted in another city for a different crime by federal, state or local authorities, or for the same offense, and the other jurisdiction refuses to release the offender.
- 7. Another jurisdiction refuses to extradite the offender.
- 8. The victim of a crime refuses to cooperate in the prosecution.
- 9. The offender is prosecuted for a less serious charge than the one for which he was arrested.
- 10. The offender is a juvenile who is handled by a verbal or written notice to the parents in instances involving minor offenses such as petit or simple larceny.
- 11. Prosecution declined.

During 2017, 36.1% of reported index crimes were cleared, either by arrest or exceptional means. The state clearance rate, higher than the 34.7% rate for 2016, continues to be consistently higher than the national average of approximately 23.0% (2016 data). The percentage of violent crimes cleared in 2017 was 64.0%, while the clearance rate for property crimes was 33.9%.

Clearance Rate of Index Offenses, January–December 2017										
Classification	Number of Offenses	Number Cleared	Percent Cleared							
Murder	21	15	71.4%							
Rape	448	165	36.8%							
Robbery	247	128	51.8%							
Aggravated Assault	875	711	81.3%							
Burglary	3,316	833	25.1%							
Larceny-Theft	15,968	5,628	35.2%							
Motor Vehicle Theft	792	339	42.8%							
Arson	136	60	44.1%							
Totals	21,803	7,879	36.1%							

(Note: Offenses cleared do not necessarily relate to the actual offenses during the January-December period. Offenses can be cleared from prior periods.)



ARREST DATA

In addition to the monthly reports on the number of index crimes reported, law enforcement agencies also submit monthly forms detailing the number of persons arrested. For UCR statistical purposes, "arrests" also include those persons cited or summonsed for criminal acts in lieu of actual physical custody. These forms categorize the arrests by offense classification (both Part I and Part II crimes), and by age, sex and race. The same individual may be arrested several times over a period of time; each separate arrest is counted. A person may be arrested on several charges at one time; only one arrest is counted and is listed under the most serious charge. For UCR purposes, a juvenile is counted as "arrested" when the circumstances are such that if he or she were an adult, an arrest would result; in fact, there may not have been a formal charge.

During 2017:

- 7.6% of all arrests were juveniles, 92.4% were adults.
- Index offenses accounted for 27.5% of juvenile arrests.
- For adults, 14.8% of arrests were for index offenses.
- Nearly one third (32.7%) of adult arrests were between the ages of 25–34, inclusive.

The total number of arrests for 2017 was down 7.0%. Part I offenses were down 1.4%, Part II offenses were down 8.0%.

The report form on juvenile arrests used by the police agencies in Maine includes a section on the disposition of each person. These categories are as follows.									
Disposition	Number	Percent Distribution							
1. Handled within the department (released to parents, etc.)	194	6.4%							
2. Referred to juvenile court or juvenile intake	2,797	91.6%							
3. Referred to welfare agency (i.e., Dept. of Health and Human Services)	15	0.5%							
4. Referred to other police agency	5	0.2%							
5. Referred to criminal or adult court	44	1.4%							
Total Dispositions	3,055	100.0%							
(Percentages may not equal 100% because of rounding.)									

On the next page is a summary of total arrests made this year and last. Then begins a section showing arrests made by each reporting agency in the state. County arrest summaries may be found on pages 74–76. Starting this year, arrest reports from the Maine State Fire Marshal's Office, the Maine Drug Enforcement Agency, and the Maine State Police are no longer broken down by county, but are given as statewide totals on page 76. Those three agencies are followed by a total of all state arrests for 2017.

The table on page 77 shows a breakdown of arrests by age category; that on pages 78–79 shows total state arrests classified by age and sex; and that on pages 80–81 gives arrest data for the last ten years.

Total Arres	sts — Pe 2016–20		ange
Offenses	2016	2017	% Chg
Murder	14	13	-7.1%
Rape	60	74	23.3%
Robbery	139	124	-10.8%
Aggravated Ass	sault 556	560	0.7%
Burglary	677	60 6	-10.5%
Larceny-Theft	4,706	4,690	-0.3%
Motor Vehicle 7	Theft 214	223	4.2%
Arson	77	64	-16.9%
Subtotal for Pa		enses 6,354	-1.4%
Manslaughter			
Other Assaults	4,723	4,858	
Forgery and Co	ounterfeit 228		-11.0%
Fraud	558	516	-7.5%
Embezzlement	67	40	-40.3%
Stolen Property	/: Buy, R 91	eceive, P 91	ossess
Vandalism	1,053	1,059	0.6%
Weapons: Pos	session, 149		-13.4%
Prostitution and	d Comme 105		Vice 13.3%
Sex Offenses	187	173	-7.5%
Drug Abuse Vic	olations 5.411	3.387	-37.4%
Gambling			200.0%
Offenses again	st Family 106	and Chil 105	dren _0.9%
Driving under t	he Influe 5,828	nce 5,838	0.2%
Liquor Laws	2,227	2,160	-3.0%
Drunkenness	10	12	20.0%
Disorderly Con	duct 1,305	1,239	-5.1%
All Other (exce) 14,053	-5.6%
Human Traffick	ing —	1	100.0%
Curfew and Loi	tering_		
Pupawaya	(50	12	71.4%
Runaways	59	37	-37.3%
Subtotal for Pa	37,006	enses 34,038	-8.0%
GRAND TOTA	LS 43,449	40,392	-7.0%

ARRESTS	ΒY	AGENCY
---------	----	--------

			An	droscog	ain Cou	ntv	
		Andros		Aubu		Lewist	on PD
J /	Sex	Juv.	Adult	Juv.	Adult	Juv.	Adult
Murder & Non-negligent Manslaughter	F M						
Manslaughter by Negligence	F M						
Rape	F M				4	1	3
Robbery	F M		2		1 4	4	4 9
Aggravated Assault	F M		1	2	1 10	2	2 19
Burglary, Breaking & Entering	F	2	1 6		4	14	13
Larceny-Theft (except	F	2	8	29	167	4	58
Auto Theft)	М	2	9	41	123	14	63
Motor Vehicle Theft	F M	1	1 3	2	1		1 6
Other Assaults	F M	5	10 42	14 25	36 97	4 14	35 137
Arson	F						
	M F				1		1
Forgery & Counterfeiting	н М		1		1 5		4 3
Fraud	F M		1	2	18 19		4 9
Embezzlement	F M				1 1		1 4
Stolen Property: Buying, Receiving, Possessing	F 1 M					1	
Vandalism	F	1	1	2	6	4	5
Weapons: Carrying,	M F	1	5	6	12	6	17
Possessing, etc.	М				2		3
Prostitution & Commercialized Vice	F M				1		1 6
Sex Offenses	F M		2	1	3		2
Drug Abuse Violations	F	1	8	10	23	1	20
Gambling	M F	3	7	8	40	3	58
	M						
Offenses Against Family	F				1 2		1 2
& Children Driving Under the	M F		14		31		23
Influence	М		29	1	48		53
Liquor Laws	F M	1	2 5	4 14	7 19	3 6	11 22
Drunkenness	F M						
Disorderly Conduct	F M		4 2	6 4	15 32	7 3	35 74
All Other Offenses	F	4	44	7	126	16	272
<u>(Except Traffic)</u> Human Trafficking	M F	4	136	9	325	27	565
Curfew & Loitering	M F				1		
	М F			5		5	<u> </u>
Runaways	М						
Total	F	6	95	72	439	39	477
Grand Total	М	19 25	251 346	120 192	752 1,191	100 139	1,069 1,546

		1				gin Count		Ochell				k County	
Offenee Category	Gav	Liverm. Juv.	F. PD Adult	Lisbor	n PD Adult	Mechanic	F. PD Adult		s PD Adult	Aroosto	ok SO Adult	Caribo	
Offense Category Murder & Non-negligent	Sex	Juv.	Adult	Juv.	Adult	Juv. A	Adult	Juv. A	Adult	Juv.	Adult	Juv.	Adult
Manslaughter	M												
Manslaughter by	F												
Negligence	M												
Rape	F												
	М				1								
Robbery	F												1
	M F										1		4
Aggravated Assault	Г		1						2		4		4 2
Burglary, Breaking &	F								1		1		-
Entering	M			5	2				•		1		5
Larceny-Theft (except	F		2		6		1		1		5	1	11
Auto Theft)	М		4	1	15	1	3		1	1	7		26
Motor Vehicle Theft	F		1	1									1
	M F		0		1	1		•	7		-		3
Other Assaults	н М	1	9 17	3	4 12	1	2 5	2 1	7 7	1	9 34	3	6 12
Arson	F	I	17		14		5		1			0	14
	Ň												
Forgery &	F												
Counterfeiting	М						1						2
Fraud	F			1	-		1		1				
Fuels a mail a ser a ser a	M			1	4				1				
Embezzlement	F M												
Stolen Property: Buying,													
Receiving, Possessing	чМ												1
Vandalism	F	1	3		1		2						5
	Μ		4	1	4		2		2				6
Weapons: Carrying,	F		-										1
Possessing, etc.	M		2										7
Prostitution & Commercialized Vice	F M												
Sex Offenses	F												
	M			1									7
Drug Abuse Violations	F				1		4		2		1	1	2
	Μ		4	6	7	2	3		6		8	1	9
Gambling	F												
Offenees Areinst Fra "	M												
Offenses Against Family & Children	F M												1 11
Driving Under the	F		5		21		4		3		2		12
Influence	M		3		21		19		3		5		30
Liquor Laws	F		1		2								
	Μ		1	4	1			4			1		4
Drunkenness	F												
Discussion Construct	M		1										-
Disorderly Conduct	F M		3		7		2		2		1 4	1	1 4
All Other Offenses	F		7	4	28		13		8	1	27	1	45
(Except Traffic)	M		, 36	5	56	1	26	1	19	3	74	5	153
Human Trafficking	F												
	М												
Curfew & Loitering	F												
	M												
Runaways	F M												
Total	F	1	31	6	63	0	27	2	23	2	46	2	90
	M	1	73	27	131	6	61	6	23 43	8	139	10	286
Grand Total		2	104	33	194	6	88	8	66	10	185	12	376

					M'was	ska PD	ok Coun Presque Juv.	e Isle PC	Van B Juv.	uren PD Adult	Ashla Juv.		Limes Juv.	tone PD Adult
1				1			1	2						
1			3	2 18				20						
1	3	3	2	1		1		2	1					
3		5	8	34	1	2	2	37				1		1
	5			2		2	2					I		<u> </u>
1		2	2	18		2		24		2 3		1		
		7		44		4	5	30		5		3		1
			2											
				12				5						
				7		2								
			0	1				- 1						
			4	3			2							
			1	1				1						
								3						
				1			1			1				
1	1 1	1 1	2 5	5 16			1 5	7 16				4		
				2								1		
2	1	1		7		4		16		2		3		
1		2	3	2		0	2	8				I		1
2	2	11	2	13			5		3	5				
			1	1				<u>1</u> 3		2				
3		5 3	2	5	2	2		8		4		3		
6	2		4	95			4			20		15		
10		47	05	110	^	4 -	-	150					-	
12 13 25	2 13 15	17 77 94	25 23 48	118 258 376		30	25 30	159 329 488	6	5 39	0	26		3
	1 1 3 1 1 1 1 1 1 1 1 1 2 2 1 2 1 2 1 2	Adult Juv. 1	Adult Juv. Adult 1	Adult Juv. Adult Juv. 1 1 1 1 1 1 1 1 1 3 2 3 1 3 2 3 1 3 2 3 3 5 8 3 3 5 8 3 1 2 2 1 1 2 2 1 1 2 2 1 1 1 1 2 2 1 1 1 1 1 1 1 1 1 1 1 1 1 1 5 1 1 1 1 5 1 1 1 1 5 1 1 1 1 5 1 1 1 2 3 2 1 1	Adult Juv. Adult Juv. Adult 1 1 1 1 1 1 1 1 1 1 1 1 1 3 2 1 1 3 2 1 1 3 2 1 3 5 8 34 1 2 2 3 3 5 8 34 2 2 18 2 1 2 2 18 1 2 2 18 1 2 2 18 1 2 2 18 1 1 2 2 1 1 1 1 1 1 1 1 1 1 1 1 1 1 1 2 5 1 1 1 2 5 1 1 1 2 16 1	Adult Juv. Adult Juv. Adult Juv. 1 1 1 1 1 1 1 1 1 1 1 1 1 1 1 1 3 2 1 1 1 3 3 2 1 3 5 8 34 1 3 7 22 18 1 3 7 22 18 1 1 2 2 18 1 1 2 1 1 1 1 7 5 44 1 1 1 1 1 1 1 1 1 1 1 1 1 1 1 1 1 1 1 1 1 1 1 1 1 1 1 1 <td< td=""><td>Adult Juv. Adult Juv. Adult Juv. Adult 1 1 1 1 1 1 1 1 1 1 1 1 1 3 2 1 1 1 3 3 2 1 1 1 3 5 8 34 1 2 2 2 18 1 2 1 3 5 8 34 1 2 2 2 18 2 1 2 1 2 2 18 2 1 1 1 2 18 2 1 1 1 1 1 1 1 1 1 1 1 1 1 1 1 1 1 1 1 1 1 1 1 1 1</td><td>ddult Juv. Adult Juv. Juv. Adult Juv. Juv. Juv. Adult Juv. Juv. Juv. Juv. Juv. Juv. Juv. Juv. Ju</td><td>ddult Juv. Adult Juv. Adult Juv. Adult Juv. Adult 1</td><td>Iduit Juv. Aduit Juv. <</td><td>Iduit Juv. Aduit Juv. Aduit Juv. Aduit Juv. Aduit 1</td><td>Iduit Juv. Aduit Juv. Juv. Aduit <t< td=""><td>Iduit Juv. Aduit Juv. <t< td=""><td>Juv. Aduit Juv. Aduit <t< td=""></t<></td></t<></td></t<></td></td<>	Adult Juv. Adult Juv. Adult Juv. Adult 1 1 1 1 1 1 1 1 1 1 1 1 1 3 2 1 1 1 3 3 2 1 1 1 3 5 8 34 1 2 2 2 18 1 2 1 3 5 8 34 1 2 2 2 18 2 1 2 1 2 2 18 2 1 1 1 2 18 2 1 1 1 1 1 1 1 1 1 1 1 1 1 1 1 1 1 1 1 1 1 1 1 1 1	ddult Juv. Adult Juv. Juv. Adult Juv. Juv. Juv. Adult Juv. Juv. Juv. Juv. Juv. Juv. Juv. Juv. Ju	ddult Juv. Adult Juv. Adult Juv. Adult Juv. Adult 1	Iduit Juv. Aduit Juv. <	Iduit Juv. Aduit Juv. Aduit Juv. Aduit Juv. Aduit 1	Iduit Juv. Aduit Juv. Juv. Aduit Juv. Aduit <t< td=""><td>Iduit Juv. Aduit Juv. <t< td=""><td>Juv. Aduit Juv. Aduit <t< td=""></t<></td></t<></td></t<>	Iduit Juv. Aduit Juv. <t< td=""><td>Juv. Aduit Juv. Aduit <t< td=""></t<></td></t<>	Juv. Aduit Juv. Aduit <t< td=""></t<>

			ook Cty					umberlar					
Offense Category	Sex		ourn PD Adult	Cumber Juv.	land SO Adult	Brunsw Juv.	vick PD Adult	Cape E Juv.	liz. PD Adult	Falmou Juv.	th PD Adult	Gorhar Juv.	n PD Adult
Murder & Non-negligent		JUV.	Auun	Juv.	Auun	JUV.	Auuit	JUV.	Auun	Juv.	Auuit	JUV.	Auun
Manslaughter	Μ												
Manslaughter by Negligence	F M												
Rape	F												
	М				4								
Robbery	F M				2		1					2	1
Aggravated Assault	F			1	3		<u> </u>					2	1
	Μ				11		6		1		2		6
Burglary, Breaking &	F M		1	6	3 30		1 5		2		2 1	1 1	0
Entering Larceny-Theft (except	F			3	30	3	38		2		3	1	2
Auto Theft)	Μ		1	9	56	4	58				6	1	18
Motor Vehicle Theft	F			1	3		0		4				1
Other Assaults	M F		1	3	10 21	3	2		<u>1</u> 1		2	1	<u>1</u> 11
	Μ		1	9	91	10	38	1	3		8	•	22
Arson	F												
Forgery &	M F				3		2						
Counterfeiting	M				2		2						
Fraud	F				3		_				1		
Embezzlement	M F				9 4		3				1		- 1
Empezziemeni	М				4		1						1
Stolen Property: Buying					1								
Receiving, Possessin Vandalism	_				3								
vandalism	F M			21	3 14	3	14	1				2	1 7
Weapons: Carrying,	F												-
Possessing, etc.	M						1						6
Prostitution & Commercialized Vice	F M												1 3
Sex Offenses	F				1								
-	Μ			7	9		2		1			1	
Drug Abuse Violations	F M			1 17	11 42	1	6 27	2	7		2 2	3 6	8 32
Gambling	F						_,					0	
	Μ												
Offenses Against Family & Children	F M				1								1 1
Driving Under the	F				54		41		5		2		24
Influence	Μ		1	1	131		102		6		14		59
Liquor Laws	F M			4	4	1 1	4 12	1	2			4 6	16 20
Drunkenness	F						12		1			0	20
	Μ							3	2				
Disorderly Conduct	F M			1	6 19	1	2 17		2		1	4	6
All Other Offenses	F		1	3	107	13	67		4		15	<u>1</u>	6 16
(Except Traffic)	Μ		4	22	273	20	147		18	2	40	7	31
Human Trafficking	F												
Curfew & Loitering	M F												
	Μ												
Runaways	F			7									
Total	<u>М</u> F	0	3	12 19	260	21	169	1	11	0	27	10	89
	M	0	7	114	710	39	438	7	45	2	75	27	216
Grand Total		0	10	133	970	60	607	8	56	2	102	37	305

th PD Adult	Yarmouti Juv. A	rt PD Adult	Freepoi Juv.	PD dult	Cumb'd Juv. A	PD dult	d County Bridgtor Juv.	nberlaı ok PD Adult	Westbro		Scarbor Juv.	nd PD Adult	S. Portla Juv.	nd PD Adult	Portla Juv.
		1				1		3	2	1				3	
		1						2		1		7	1	8	3
1		4				1		1 7	1			3 15	1 2	5 29	
	4				1		1	4	6	1 2	1 1	1	13	2 1	30
2		35	2	1		4	•	55	13	57	10	32	29	72	8
6	1	35 1	9	2		9		74	22	50	7	52 1	28	152 2	9
2		2	2	2	2	2		1 28	10	15	4	1 13	3	6 82	1 12
8	2	9	3	2	5	8		20 65	9	35	2	53	5	196	12
														2	1
1								2 3		2 3		2		1 4	
		1						6	1	2		1			
		11						5 2		7		3 2		2	
								_				5	1		
								2				1 5	1	6 11	2
			3					2 17	2 5	6	1	1 8	1	8 65	3 8
			0			1		2							
		1				2		6 38	1	2		6	1	5 3	1
		11						13				9		1	
		2			1	1		4		3		1	1	3	
1 3	5	1 9	2	1	4	3		24 74	1 5	11 8	3 4	8 33	10	41 126	3
								2						2	
13		21		10		1 10		1 43		38		1 28		58	
17		33		17		20		85		69		70		135	
2 7	2 3	3 12	1 1	2 3	2 5	1		11 7	4 4	1 7	1	7 31	4 9	15 211	1
						2		8	2	2	<u> </u>	2	1	19	
<u>1</u> 3	1	14	3	1 6	3	5 5		21 74	3	6 31	1	18 28	2	96 290	<u>1</u> 5
11	1	23	9	15	2	14		211	12	70	2	69	7	1,076	10
									1						
26 60 86	3 12 15	78 152 230	8 27 35	22 42 64	7 17 24	25 66 91	0 0 0	302 607 909	36 64 100	161 269 430	20 18 38	133 396 529	41 71 112	610 2,158 2,768	28 52 80

ARRESTS BY AGENCY ------

				nd Coun		F acadali				County		\ A /!!!	
Offense Category	Sex	Windha Juv.	Adult	USM Juv.	Adult	Frankli Juv.	n SO Adult	Farmingt	on PD Adult	Jay Juv.	PD Adult	Wiltor Juv.	Adult
Murder & Non-negligent		our.	Addit	047.	Addit	our.	Addit		haan	our.	Addit	our.	Addit
Manslaughter	М										1		
Manslaughter by Negligence	F M												
Rape	F												
	Μ					1	1						2
Robbery	F M												
Aggravated Assault	F									1	1		2
	Μ		3		1		2		3	1	5		2
Burglary, Breaking & Entering	F M	2	1 7				1 2		2		1	1	1
Larceny-Theft (except	F	3	28				2	2	18	1	5	I	2
Auto Theft)	М	4	32				1	2	17	3	4	2	4
Motor Vehicle Theft	F						-				4		1
Other Assaults	M F	2	16				<u>1</u> 4	2	8	1	1 8	1	<u>5</u> 11
	М	6	33		1		16	<u> </u>	24	1	10	1	14
Arson	F												
Forgery &	M F		1				2		2				
Counterfeiting	М		2				2		2		2		
Fraud	F	1					4		3				
Fuch a selection and	M		1				2		3				
Embezzlement	F M							1	1				
Stolen Property: Buying	, F								•				
Receiving, Possessin	-								1				
Vandalism	F M	4	1 3		2 2		1		1 4	1	2 3		2 2
Weapons: Carrying,	F		0		2						0		2
Possessing, etc.	М		1				1				1		1
Prostitution & Commercialized Vice	F M		2 3								1		
Sex Offenses	F		5										
	M		3				2		1				1
Drug Abuse Violations	F	3	3		0	1	2		1	2	5		0
Gambling	M F	2	9		2	1	4	6	9	2	12		3
admbillig	M								1				
Offenses Against Family			1										
& Children Driving Under the	M F		12				11		18		1 4		4
Influence	Г		46		1		32	1	64		4 13		4 13
Liquor Laws	F	3	2		5		2	6	12		10		4
<u> </u>	M	3	5		3	1		5	24	2	13	3	3
Drunkenness	F M												
Disorderly Conduct	F		1						2				
_	M	2	7				4		2		2		
All Other Offenses (Except Traffic)	F M	5	25 42		1 4	2	36 114	1	27 111	1	13 26	1 1	9 26
Human Trafficking	F	5	42		4	2	114			1	20	1	20
	Μ												
Curfew & Loitering	F]]		
Runaways	M F												
	M									5			
Total	F	10	93	0	8	1	64	12	92	6	49	1	36
Grand Total	М	29 39	197 290	0	14 22	5 6	185 249	16 28	267 359	17 23	95 144	9 10	78 114
			200		(Ŭ		0		. 20			

rbor PI	SW Ha	oort PD	Bucksr	County th PD	lswor	ם וו כ	rbor PD	Bar Ha	k SO	Hanco	ssett PD	Carrabas	PD	Franklin UMF	ngeley PD
Adult	Juv.	Adult	Juv.	Adult	uv.		Adult			Juv.	Adult	Juv.	Adult	Juv.	v. Adult
						+									
							1								
							1								
		3		2		,	2		5						
		0		1					3						
1	1	3	1	1 51	4		1	<u>1</u> 2	5	3	1				1
1		1		45	9		6	1	4	1	1				2
				1		2	2				5	1			1
3		5 11		13 18	5		4 15	1	3 18		1		1		1
0		11		10	5	,	10	I	10				- 1		<u> </u>
		2				_			2						
		2							1						
						+									
				2		_			2						
		3		2	1	2	2		8	1	2				
		1		2					4						
				1											
1		8	1	3 12	1 1		1	2	1						
3		5	1	16	2		5	3	17	1					
2		8		8			27		6		1				2
5		10 2	<u>1</u> 4	34	2	3	53		28 2		7				7
		5	2	3	2				14	1					
		1		2					1						
2		8		2 42		+			2		1				<u>1</u> 5
14		5		103			1	1	17		3		1		9
						1									
9	1	31	6	133	7			4	28	0	2	0	0	0	0 8
26 35	0	52 83	4 10	234 367	18 25)	89 123	7 11	121 149	7 7	20 22	1 1	2 2	0 0	0 22 0 30

					חח	Korneb				c Count		Hallass	םם ווא
Offense Category	Sex		oro PD Adult		PD ult	Kennebo	ec SO Adult	August Juv.	a PD Adult	Gardin Juv.	er PD Adult	Hallow Juv.	ell PD Adult
Murder & Non-negligent	F			//4									
Manslaughter	M												
Manslaughter by Negligence	F M												
Rape	F												
Robbery	M F					1	1		1				
	М								3				
Aggravated Assault	F M						1 6		4 6		1		
Burglary, Breaking &	F					1			1	1	1		
Entering	M					2	1	7	7	4	3		2
Larceny-Theft (except Auto Theft)	F M		1			1	3 11	7 12	60 81	4	11 17		1 3
Motor Vehicle Theft	F								2	· ·			
	M						1	1	2		1		1
Other Assaults	F M		1			2	10 45	4 4	47 73	3	3 2	1	4 8
Arson	F												
Forgery &	M F						1		1				
Counterfeiting	M		1				1		5				
Fraud	F						3 7		5		1		
Embezzlement	M F						1		19 5		2		
	М						3		1				
Stolen Property: Buying, Receiving, Possessing													
Vandalism	F						1		5				1
	M F		1			3	3	4	23	1			
Weapons: Carrying, Possessing, etc.	г М						1		1 2				
Prostitution &	F												
Commercialized Vice Sex Offenses	M F												
Sex Ollerises	M						1		2			1	
Drug Abuse Violations	F		2			2	10	1	9		8		2
Gambling	M F		2			2	22	1	18	4	15		6
	М												
Offenses Against Family											1		
& Children Driving Under the	M F						19	2	24		11		10
Influence	М		5			1	21	2	61		25		13
Liquor Laws	F M					2	4	2 4	4 11	3 5	2 10		1
Drunkenness	F					1	4	4		5	10		1
	М												
Disorderly Conduct	F M		1				2 10		10 18		3		2
All Other Offenses	F		2			1	32	4	96		38		2
(Except Traffic)	M		4			3	116	6	223	8	97		11
Human Trafficking	F M												
Curfew & Loitering	F												
Bunowork	M F												
Runaways	н М												
Total	F	0	6	0	0	8	82	20	274	4	75	0	25
Grand Total	М	0 0	14 20	0	0 0	21 29	254 336	34 54	556 830	29 33	176 251	2 2	47 72
·		•		-	-			5.				_	

Watervil Juv.	le PD Adult	Oakla Juv.	nd PD Adult		K Duth PD Adult	Winsl	ec Count ow PD Adult	Winth	rop PD Adult	Capito Juv.	l Police Adult		on PD Adult	Kno	x Cty x SO Adult
	1						1						1		1
	1		3				2		3			1			7
	1 4		1	2	3		1					5		1	2
12 20	130 95	1	3		1	1	4 13		3 3		1		1	1	9 16
	2 4		1			1			2						3
1 5	32 68	2 4	3 15	1 2	1	1	12 21		4 7		1 3	1 3	1 11		18 42
1	16 21		9 1		1		<u>1</u> 4		1		1		1		2
1	7		1										1		3
9	11 3	1	4		1		3		2			1	1	2	15
							•		1				•		
1													1		2
1	17 26	1 3	4	1	1	2	7 10	1	3 1				1 3	1	12 17
	1														
													- 10	1	5 6
1 5	98 151		11 18		4 14	2	58		5 12		1		10 21	1	13 43
2 2	45 60		13	1	1 2	2 3	3 7							8	2
	2 13	1	1		2		4							1	7
6 9	147 262	5	16 37		16 28	3 18	70 113		7 14		1 5	1	6 33	1	63 156
24 52 76	499 726 1,225	9 11 20	43 99 142	3 5 8	22 55 77	10 26 36	123 239 362	0 1 1	23 45 68	0 0 0	2 11 13	1 11 12	72	0 17 17	331

Knox County Lincoln County Boothbay H. PD Camden PD **Rockland PD** Thomaston PD Rockport PD Lincoln SO **Offense Category** Sex Juv. Adult Juv. Adult Juv. Adult Juv. Adult Juv. Adult Juv. Adult Murder & Non-negligent F Manslaughter Μ Manslaughter by F Negligence Μ F Rape Μ 4 Robbery F Μ 2 F Aggravated Assault 1 2 1 1 7 1 Μ 4 1 Burglary, Breaking & F 1 Entering 5 Μ 2 5 3 1 1 2 Larceny-Theft (except F 2 3 1 1 6 3 6 1 Auto Theft) Μ 2 3 4 9 7 2 10 7 Motor Vehicle Theft F 1 Μ 2 2 1 Other Assaults F 1 1 5 1 2 1 16 2 18 4 6 2 7 Μ 1 3 1 52 Arson F Μ Forgery & F Counterfeiting Μ 1 2 F 2 Fraud Μ 1 Embezzlement F Μ Stolen Property: Buying, F 2 Receiving, Possessing M 1 Vandalism 2 3 F 1 Μ 6 1 2 12 2 Weapons: Carrying, F Possessing, etc. 2 5 Μ Prostitution & F 1 **Commercialized Vice** Μ 8 Sex Offenses F 2 3 Μ 1 1 1 **Drug Abuse Violations** F 3 6 2 3 7 3 13 2 2 6 Μ 1 1 5 1 1 Gambling F Μ Offenses Against Family F & Children Μ 1 2 1 Driving Under the F 3 27 13 5 18 16 Influence Μ 6 83 26 18 2 51 1 20 Liquor Laws 2 F 2 8 10 2 1 4 Μ 3 1 3 7 21 1 7 Drunkenness F Μ **Disorderly Conduct** 3 3 F 4 М 18 З 7 1 All Other Offenses F 3 7 37 60 14 (Except Traffic) Μ 3 120 27 178 32 1 1 Human Trafficking F Μ Curfew & Loitering F Μ Runaways F Μ Total F 2 14 3 84 0 29 2 14 12 130 0 42 5 7 74 374 7 7 80 Μ 18 15 285 0 1 33 22 **Grand Total** 32 18 369 0 103 3 47 34 504 122

Dam'scoti Juv. A	ta PD	Waldob	County ooro PD Adult	Wiscas	set PD Adult		rd SO Adult		ord PD Adult	Dixfie	County eld PD Adult	Mexi	co PD Adult	Norw	ay PD Adult
JUV. A	uun	Juv.	Auun	Juv.	1	JUV.	Adun	Juv.	Auun	Juv.	Auun	JUV.	Adun	Juv.	Auun
			1				1						1		
	1		4				4		3			1	2		1
		1	1		1		7					5		1	2
3	4 8		3 1	1	1 3		3	1	7 8	1			9 8	2	
0	0		<u> </u>	!	0		1		0	<u> </u>				!	
	4	1	5		1		<u>1</u> 1		4	1	2		2	2	
3	5	3	12	1	9		5	5	8	3			10	3	1
										1					
	1						0		1						
	<u>1</u> 1		2		1		2								
	2				1						1				
							2								
	1		1				L								
1		2			1										
							6		0				-		
	2	2	2		1		6 8		3				<u>1</u> 1		
		5	3	2	3		9	1	7				2		6
										3					
	3		9		7		16		6		1		4		5
	14	1	25		11		44 1		14		6		8		11
5		3	1	1			2		2	1			2		
	1		2	1	1 2		2 9	3 3		1	4		1 4	1	3
	5	4	11		8	<u> </u>	13	1	12		5		15	2	11
3	16		39	3	23		41	1	45	2	19	2	47	5	49
0	22	11	34	0	21	0		5		1		0		7	
15 15	47 69	14 25	88 122	9 9	54 75	0	135 178	10 15	101 143	12 13	31 39	8 8		10 17	86 111

ARRESTS BY AGENCY ------

Offense Category		Dorie											
	Sex	Juv.	s PD Adult	Juv.	urg PD Adult	Oxfo Juv.	rd PD Adult	Penobs	scot SO Adult	Bango Juv.	or PD Adult	Brew Juv.	er PD Adult
Murder & Non-negligent		Juv.	Adult	Juv.	Adult	Juv.	Adult	Juv.	Adult	Juv.	Adult	Juv.	Adult
Manslaughter	М								1		1		
Manslaughter by	F												
Negligence	M F								2				
Rape	н М			1				1	1		4		
Robbery	F								1		3		
	М								1		6		
Aggravated Assault	F								1		2		2
Burglary, Breaking &	M F				2				<u>5</u>		<u>17</u>		2
Entering	M				1			3	14	6	31		5
Larceny-Theft (except	F						5	1	21	16	174	5	70
Auto Theft)	М		2		2	1	14	1	23	16	289	7	74
Motor Vehicle Theft	F M						1	1	1		2 11		0
Other Assaults	F				6	1	2	1	15	10	82		2 5
othor Aboutio	M		1	2	21	3	4	2	60	8	208		16
Arson	F												
	M									1	3		
Forgery & Counterfeiting	F M								2 4		3 7		2 1
Fraud	F								2	1	16		1
	M				1		1	1	8	1	17		3
Embezzlement	F												
Otalaa Daarata Daariaa	M												
Stolen Property: Buying, Receiving, Possessing									1		4 3		2
Vandalism	F				1			1	3	2	28	1	3
	М			1	3			4	11	4	78		1
Weapons: Carrying,	F										1		0
Possessing, etc. Prostitution &	M F								4		3		2
Commercialized Vice											4		
Sex Offenses	F							1			1		
	M							2	4	1	8		
Drug Abuse Violations	F M			2	4 18		4 4	1	7 24	6 2	73 152	1	12 34
Gambling	F				10		4	2	24	2	152	1	- 34
Gambing	M												
Offenses Against Family					1				1		4		
& Children	M				1				1		1		<u>1</u>
Driving Under the Influence	F M		2 5		11 16		7 15		14 28		49 152		5 10
Liquor Laws	F				11		10		2	2	17		1
	М				15		2		7		72		
Drunkenness	F												
Disorderly Conduct	M F						1		6		22		2
Disordeny Conduct	M		1				11		8	2	98		2 5
All Other Offenses	F				3		19	1	47	2	145		29
(Except Traffic)	М		11	1	11		49	7	111	7	366	3	61
Human Trafficking	F												
Curfew & Loitering	M F												
Currew & Lonening	M												
Runaways	F							5					
	M		_					4					
Total	F M	0 0	2 20	07	37 91	1 4	38 101	12 27	124 318	39 48	627 1,531	6 11	132 219
Grand Total	IVI	0	20	7	128	45	139	39	442	40 87	2,158	17	351

Dexter Juv. A		Lincol Juv.		Old Tov Juv.		Oror	Penobsc no PD Adult	Hamp	ty den PD Adult	Millino Juv.	cket PD Adult	E. M'no Juv.	ocket PD Adult	Newp Juv.	ort PD Adult
											1				
			2		1										
	_				1 2										
	1				1			1			<u> </u>				
	2	2	<u>1</u> 15		1 8		<u>1</u> 4	1			1 2	1		1	6
1	5	2	13		7	1	17		2	6	3	2	4		8
	4	1	7		5		1 11		1		5			1	4
1	13	1	18	2	16		10	2	10	4			9		8
							5								
	1				1	1	30 30								
	1				3 2		1				1 1		1		1 2
			1				1								
	2		4	1	1 5		2 21	1	1	1	1 3		1	4	3
					0		1								
							I								
					2										
	1 5		3	2	4		14		1		1		3		
	11		3		14	1	34	1	5		4	1	4	1	1
							1		2						
	3		1 3		6		1 13		1 6	1	3		1		1
	11		7		7		68	1	9		7		14		1
2	2		3		1 6	2	49 124		1	2	7	1	1 3		1
	1		4		2 3	1 1	5 6		2		1				1 4
2	6 17	2	4 18	1	4 22	2	8		4 14	3	4 8	1	2 18		8 16
						<u> </u>									
		1				<u> </u>									
0	21	3 4	33	0	36	2	112	1	18	0	16	1		2	23
6 6	65 86	8 12	78 111	6 6	89 125	7 9	381 493	6 7		17 17		5		5 7	44

		., .		enobsco				_	Pi	iscataqu	is Count		
Offense Category	Sex	Veazie Juv.	e PD Adult	U. of Ma Juv.	aine PD Adult	Holden F Juv. Ac	PD Jult	Piscatac Juv.	luis SO Adult	Dover-F Juv.	oxc. PD Adult	Milo Juv.	PD Adult
Murder & Non-negligent Manslaughter	F	000.	Addit	007.	Addit			000.	Addit	000.	Addit	000.	Addit
Manslaughter by	M F												
Negligence Rape	M F												
Robbery	M F							1					
Aggravated Assault	M F						1						
	М						1					1	
Burglary, Breaking & Entering	F M						1		1 2	1			
Larceny-Theft (except Auto Theft)	F M		1		2			1	8	1	1 6		
Motor Vehicle Theft	F		<u> </u>										
Other Assaults	F				2		1		4	1	3		3
Arson	M F				4		3	2	16	1	5	1	3
Forgery &	M F										1		
Counterfeiting	М				2								
Fraud	F M		1 1				1				1		
Embezzlement	F M												
Stolen Property: Buying Receiving, Possessin	, F a M												
Vandalism	F M			1	3			2	3	1	3		
Weapons: Carrying,	F							2					
Possessing, etc. Prostitution &	M F										2		
Commercialized Vice Sex Offenses	M F												
Drug Abuse Violations	M F				21		2		3				1
	М				83		2		1		3		1
Gambling	F M												
Offenses Against Family & Children	F M						1		1				
Driving Under the Influence	F M		1		5		2 5		1 8		2 4		2
Liquor Laws	F		I		32		5		0	1	1		2
Drunkenness	M F				69					1			
Disorderly Conduct	M F										1		2
All Other Offenses	M F				2				2				
(Except Traffic)	М		1 4		7 35		9		13 43	1 5	3 9		1 2
Human Trafficking	F M												
Curfew & Loitering	F M												
Runaways	F												
Total	F	0	2	0	62 205	0	6	1	23	5	16	0	7
Grand Total	М	0 0	7 9	1	205 267	0 0	23 29	6 7	83 106	9 14	36 52	2 2	8 15

scataqu	uis Cty.	Conodo		Deth	Sa	agadaho	c Coun	lty ⊨ Diahaa		Dhinnel		Samar	Somerse	t Count	y Jalono
reenvi	ille PD Adult	Sagadal	hoc SO Adult	Bath Juy	PD Adult	l opsha Juv	am PD Adult	Richmo	Adult	Phippst	Adult	Somer	set SO Adult	Fairfie	Adu
047.	Addit	ouv.	Addit	047.	Addit	041.	Addit	000.	Addit	ouv.	Addit	047.	Addit	047.	Add
									1						
							1						4		
							·						•		
						1							1		
			2		2		2						<u>6</u> 7		
					6						1	5	16		
			4	4 11	14 15	5 3	11 7	1			1 1	3	6 16	1	
					1								3		
			1 3		2 12	3	<u>1</u> 9		3			1	28	1	1
	1	3	18	5	16		11	1	2			8	74	4	1
													1		
					1							1	1 3		
												1	1 9		
												<u> </u>	9		
				1			1								
			2	1	1		1								
			1 2	2 6	7		1 2	1	2			1	4 10		
			4		1								3	1	
			4										3	1	
			1												
			1		2								2	1	
		1 2	2 11	5	4 5	4 5	3 6	1	1				16 18	2 2	2
			1		1		1								
			12	1	26		8		2				1 24		
	1		43	2	41		19		7		2		91		1
		4	3 5	7 7	4 6	5 3	1 6		2				2 8	3	
							2								
			1		4		1						8		
		2	2 65	4	5 37		1 18		2 59		1 2	1	10 81	1	3
		3	192	8	123	1	44		90		Ľ	1	218	2	8
0	0	3	89	19	104	18	53	0	64	0	3	5	179	4	1
0 0	2 2	12 15	287 376	45 64	233 337	12 30	104 157	4	107 171	0	5 8	18 23	493 672	15 19	16 24

		5	Somerse	t Count	y				Waldo	County		
		Skowhe	egan PD	Pittsfi	eld PD		lo SO		st PD	Searsport PD	Islesbo	
Offense Category Murder & Non-negligent	Sex	Juv.	Adult	Juv.	Adult	Juv.	Adult	Juv.	Adult	Juv. Adult	Juv.	Adult
Manslaughter	Μ											
Manslaughter by Negligence	F M											
Rape	F M					1	2					
Robbery	F M		1		1		2					
Aggravated Assault	F		7				36	1	1			
Burglary, Breaking & Entering	F	1 2	2		1 2	1	18			2		
Larceny-Theft (except	F	3	2 16		4	1	3	2	<u>1</u> 10	2		
Auto Theft)	M	2	45	9	7	1	15		13			
Motor Vehicle Theft	F M	1	2 3				2					
Other Assaults	F M	1 5	17 53	2	3 9	4	9 36	12	7 19	1		
Arson	F								1			
Forgery &	F		1									
Counterfeiting	Μ		1									
Fraud	F M		11 22						1 1			
Embezzlement	F M											
Stolen Property: Buying Receiving, Possessin	, F a M											
Vandalism	F M	3 4	3 15	1	4							
Weapons: Carrying, Possessing, etc.	F		10				7		1			
Prostitution & Commercialized Vice	F						1					
Sex Offenses	F											
	M					1	3		2			
Drug Abuse Violations	F M	5	3		1	3	8 15	1	3 9	1		
Gambling	F M											
Offenses Against Family & Children					2		1		1	1		
Driving Under the	F		18		2		10	1	22	3		
Influence	М		43		5		31		48	6		1
Liquor Laws	F M	1 2	3 13		1 3	2 2	1 17	2 3	3 3			
Drunkenness	F M											
Disorderly Conduct	F		6 22		1	1	7 22	2 3	3 19	1		
All Other Offenses	F	1	50		7		12	1	14			
(Except Traffic) Human Trafficking	M F	4	113	2	15	5	45		31	2		
Curfew & Loitering	M F											
	<u>М</u> F											
Runaways	М											
Total	F M	10 25	127 343	1 16		6 16	53 222	12 21	66 147	0 5 0 15	0	0 1
Grand Total		35	470	17	69	22	275	33	213	0 20	0	1

		Washingt	on County			York	c Cty.
Washington SO	Calais PD	Eastport PD	Machias PD	Baileyville PD	Milbridge PD	York SO	Biddeford PD
Juv. Adult	Juv. Adult	Juv. Adult	Juv. Adult	Juv. Adult	Juv. Adult	Juv. Adult	Juv. Adult
2						2	1
1	1					2 5	2
3	1 7	1	3	2		1 13	27
2 1 1 9				4	3	75	
8	7		1		1	11	18 96
12 1	12		1 5	1	1	<u>4 35</u> 1	14 124 1 ·
3				3		3	-
1 7 1 38	7	1	5	4		7 17 10 45	10 55 21 149
	1	-					
							8
						1	20
4 8	1						1
1							
							2
1	1		2	1		1 1	2 4
4	6		2 1			3 14	6 2
1	1					6	
5	4				2	<u> </u>	2 4
5	7			1 3	5	9 35	6 4
						3	
9	3		5	1	1	3 2 18	3 3
2 40	10	2	4	1 8	2	81	2 6
1 5	1		2	2 3	2	6 9 12 13	3 5 12 8
	1		3			1	
3 1 29	<u>4</u> 19		1 4		6	4 1 53	3 6 16
2 102	47	1	1 19	10	20	12 178	8 25
4 68 7 235	0 38 0 104	0 1 0 5	0 17 5 39	0 6 5 37	0 10 0 33	20 129 63 446	49 46 76 87 125 1,33
11 303	0 142	0 6	5 39 5 56	5 43	0 43	83 575	125 1

— ARRESTS BY AGENCY

						York County							
Offense Category	Cov		ry PD	OOE		Saco		Sanfo		Berwi			t PD
Offense Category Murder & Non-negligent	Sex F	Juv.	Adult	Juv.	Adult	Juv.	Adult	Juv.	Adult	Juv.	Adult	Juv.	Adult
Manslaughter	Μ												
Manslaughter by Negligence	F M												
Rape	F M		1			1	1	2	1				
Robbery	F		2		1				4				
Aggravated Assault	F M		2	4	1	1	1 5	1	2 10		2		5
Burglary, Breaking & Entering	F M		2		1		1	1	5				
Larceny-Theft (except	F	2	19		1	2	18	4	48				1
Auto Theft)	М	23	33		10	5	17	8	50		3	1	1
Motor Vehicle Theft	F M				1	1	2 3		1 3				1
Other Assaults	F M		5 18		16 40	2 3	22 43	5 14	50 76	6 1	8 16	1	2 6
Arson	F												
Forgery &	M F						2		2	1		1	
Counterfeiting	M		1		1		1		1			1	
Fraud	F M		1		2 1		2 3		7 5				
Embezzlement	F												
Stolen Property: Buying Receiving, Possessin	, F								1				
Vandalism	F		1		2	2	3		4				
Weapons: Carrying,	M F	3	4	3	4	3	10	5	19		2	2	1
Possessing, etc.	Μ						2		1				
Prostitution & Commercialized Vice	F												
Sex Offenses	F M					1	2				1		
Drug Abuse Violations	F		4 19	1	3	1	8 18	5	17 24	3	7 14	1	1
Gambling	F	1	19	4	14	4	10	/	24	1	14	2	4
Offenses Against Family	M / F				1								
& Children	/г М				I		1		2				
Driving Under the	F		12		8		29		20		13	2	10
Influence Liquor Laws	M F		33	1 5	26 38	1	<u>61</u> 1	1	44 2		24 3	1	<u>18</u> 1
	Μ	2	6	9	62	7	7	4	4	1	4		4
Drunkenness	F M												2
Disorderly Conduct	F M		2 4	1	3 16	1	1 6	7 10	2 8	1	1 9		2
All Other Offenses	F	1	33	1	41	1	79	1	99		17	1	10
(Except Traffic)	Μ	1	64	3	84	6	182	11	199		26		34
Human Trafficking	F M												
Curfew & Loitering	F M												
Runaways	F												
Total	F	3	78	7	116	11	169	24	254	10	49	7	25
Grand Total	М	30 33	189 267	25 32	269 385	32 43	364 533	62 86	457 711	4 14	101 150	5 12	78 103

Kennebu Juv.	nk PD Adult	K'bunk Juv.	port PD Adult	N. Berw Juv.	vick PD Adult	Oguno Juv.	York (quit PD Adult	County S. Berv Juv.	wick PD Adult	Wel Juv.	ls PD Adult	Yor Juv.	k PD Adult		on PD Adult
	1														
														1	
	1			1					2		1		3	1	7
	2				1		1	3	1		3	1	4	2	1
	5		3		2 1		2	1			3	1	3		<u>4</u> 1
1	8 12	1	2 5	2	2 8		4 7	1	4	1	1 6 15	1	3 2 11	1 1 7	
								2			2				
	1				2				1						1
	1		1		1 1		2				2				1 2
															2
3	3		4	3	2		3	1	2		1	2	7	2	1
															1
													1		
1 5	5		3	4	2 7			4 9		1	3	2 6	3 12	4	
	8 23		1 6		3 13		6 9	1	13 25		21 71	2	26 75	1	3 16
3	4 7	1 2	5	2		2		2	5 10		1 1	1 2	2 16		1 4
			1		1		4	1				1	1		2
	5 12	1	2	4	1 15		2 2	2		2	2 30	1	4 33	1	2
4	43		17	4	54		7		28	3	58	1	50	1	
2 15 17	35 106 141	3 2 5	46	6 14 20	28 88 116	0 2 2	30	10 17 27	85	3 4 7	160	8 14 22	72 185 257	7 19 26	87

ARRESTS BY AGENCY ------

TRAESTS DT TREERET							County	/ Totals					
	_	Andros			stook	Cumb	erland	Frar	nklin		cock	Kenn	
Offense Category Murder & Non-negligent	Sex	Juv.	Adult	Juv.	Adult	Juv.	Adult	Juv.	Adult	Juv.	Adult	Juv.	Adult
Manslaughter	Μ								1				
Manslaughter by Negligence	F M												
Rape	F M	1	8	1	1 3	2	10	1	3		1	1	2
Robbery	F	4	5 15		1 6	6	6 21		0		1		1 6
Aggravated Assault	F	4	4 33	3	6 45	2 3	14 85	1	3 12		12	1	6 27
Burglary, Breaking & Entering	F	21	6 24	2	9 21	2 14	14 103	1	2	4	4	2 13	2 22
Larceny-Theft (except	F	33	243	11	98	69	364	3	27	8	63	21	216
Auto Theft)	М	59	218	6	116	94	550	7	29	11	57	39	228
Motor Vehicle Theft	F M	1 4	3 11	1	3 9	1 4	8 24	5	1 13		1 3	2	4 12
Other Assaults	F M	20 50	103 317	9 17	67 141	41 64	206 572	2 2	32 67	6	29 65	11 30	117 254
Arson	F		0			-	0						
Forgery &	M F		2 5	3		1	2 12		4		4		2
Counterfeiting	M		10		2		19		4		2		9
Fraud	F M	1 3	25 34		17 9	2	14 42		7 5			1	36 54
Embezzlement	F M		2 5			1	10 8	1	1				5 4
Stolen Property: Buying		4			4	2	8 21		1		4		
<u>Receiving, Possessin</u> Vandalism	F	<u>1</u> 8	18	2	<u>1</u> 7	3	18		5		2	1	16
Weapons: Carrying,	M F	14	46	6	<u>16</u> 1	50	136 3	1	12	2	16	19	<u>47</u> 1
Possessing, etc.	Μ		7	2	9	3	24		3		7		9
Prostitution & Commercialized Vice			2 6		3		50 40		1				
Sex Offenses	F M	2	7	1	0	10	1 29		4	4	1 4	2	1
Drug Abuse Violations	F	2 12	58	6	9 18	11	117	3	<u>4</u> 8	1 4	28	2 8	<u>4</u> 57
Gambling	M F	22	125	13	57	61	378	9	28	7	48	11	106
	Μ								1				1
Offenses Against Family & Children	/F M		2 4		2 15		7 5		1				1
Driving Under the	F		101	1	49		359	1	40		51	5	219
Influence Liquor Laws	M F	<u>1</u> 7	176 23	2	147 13	1 22	805 68	1	136 28	1 6	135 4	10 12	<u>395</u> 55
	Μ	29	23 48	12	45	38	325	11	20 40	3	22	12	108
Drunkenness	F M		1		1	3	1 2						
Disorderly Conduct	F M	13 7	57 119	1	8 32	5 9	48 200		2 9		4 13	1	14 53
All Other Offenses	F	31	498	5	183	35	686	3	91		50	19	436
(Except Traffic)	M	47	1,163	19	520	99	2,044	4	290	1	144	46	939
Human Trafficking	F M		1										
Curfew & Loitering	F M	10				1							
Runaways	F	10				7							
Total	M F	126	1,155	45	483	12 204	2,014	5 20	251	18	241	79	1,188
Grand Total	M	279 405	2,380 3,535	88 133	1,207 1,690	479 683	5,445 7,459	48 68	669 920	36 54	536 777	192 271	2,280 3,468
			-		-		-						-

Kno Juv.		Linc Juv.	oln Adult	Oxfo Juv.	ord Adult	Penol Juv.	County oscot Adult	Piscat	aquis Adult	Sagac Juv.	lahoc Adult	Some Juv.	erset Adult	Wa Juv.	ldo Adult
			1				3				1				
							2								
			4	1		1	8	1			1		4	1	2
	1		3				4 7						2		2
2	1 13	1	13	1	2 12	1	7 30	1		1	6		1 15	1	3
	1	1	1				3	1	1		1	1	9		
6 3	8 22	1	8 15	6	15 23	9 27	56 308	1	2	9	7 26	7	22 31	<u>3</u> 5	21 13
7	37 3	4	29 1	3	44	<u>36</u> 1	448 5	2	14	15	27 1	13	74 2	1	28
1	4 27	3	1 28	4	2 17	13	15 141	1	10	3	4 27	<u>1</u> 3	7 61	4	2 17
1	73	10	85	16	54	20	383	4	25	9	47	19	153	13	<u>58</u> 1
			1	1	1	<u>1</u>	3 12		1				1 3		
	1		3		2	1	46 27		1		1	1	4 14		1
	4		4		3	2	36					1	34		1
											1				
1	2		-		2		5 7			1	4				
2	5 22	5	6 15	1	1 3	4 16	39 132	1 2	3 10	2 7	2 13	4 8	8 33		
	5		5				1 10		2		5	1	3		1 7
			1 8				6								
1	7	1	2 1		11	1 5	1 17				1 3	1	3	1	5
2	23 35	5 13	15 13	3	25 46	7 9	145 371		4 5	5 13	9 23	2 7	24 47	1 3	11 25
1	5 9		1	3	1	1	8 7		1		3		6		2
	61	0	53		52		106		3	1	48		52	1	35
<u>1</u> 3	176 8	<u>3</u> 9	121 12		119 14	<u>1</u> 2	325 103	1	15 1	2 12	112 8	1	152 9	4	86
11	9	17	29	1	23	7	295	1		14	19	5	25	5	20
	10		9	4	15	1	38		3		2 6		18	2	10
1	29 110	<u>1</u> 4	12 98	4	45 78	<u>3</u> 3	134 269	1	<u>2</u> 17	6	11 181	1 2	36 172	4	42 26
2	306	8	288	11	272	28	764	5	54	12	449	9	434	5	78
						6									
7	278	23	249	14	230	7	1,222	6	46	40	313	20	404	18	124
38	741	67 90	643 892	51 65	654 884	147	3,105 4,327	17 23	129 175	73	736 1,049	74	1,055 1,459	37 55	385 509

ARRESTS BY AGENCY ------

County Totals State-Wide Agencies State Wide Agencies State Voide Agencies State Voide Agencies State Voide Agencies Offense Category M Jux. Aduit	ARRESTS BY AGENCY -			County	Totals			St	atewide /	Agenci	96		State ⁻	Totals		
Murder & Non-negligent F Imagle F Imagl						rk	Fire Ma					Police				
Manslaughter M Image Image <thimage< th=""> Image <thimage< th=""> <t< td=""><td></td><td></td><td>Juv.</td><td>Adult</td><td>Juv.</td><td>Adult</td><td>Juv.</td><td>Adult</td><td>Juv.</td><td>Adult</td><td>Juv.</td><td></td><td>Juv.</td><td></td></t<></thimage<></thimage<>			Juv.	Adult	Juv.	Adult	Juv.	Adult	Juv.	Adult	Juv.		Juv.			
Marsaughter by Negligence F 1 1 3 Rape F 1 1 5 5 1 5 5 Robbery F 2 1 9 12 89 Aggravated Assuit F 1 2 14 9 12 89 Aggravated Assuit F 1 2 3 1 6 6 9 64 Burglary, Breaking & F 2 1 2 3 1 6 6 9 64 16 53 17 42 24 45 Burglary, Breaking & F 1 7 2 12 90 30 17 41 6 84 230 17 43 30 16 33 314 34 34 34 34 34 34 34 34 34 34 34 34 34 34 34 34 34 34																
Rape F 1 1 5 5 1 5 5 1 5 5 1 5 5 1 5 5 1 5 5 5 1 5 5 1 5 5 5 1 5 5 5 1 5 5 5 1 5 5 2 1 2 1 6 6 6 9 6 6 6 6 9 6 6 6 7 2 1 <th1< th=""> 1 <th1< th=""> <th1< th=""></th1<></th1<></th1<>	Manslaughter by	F										1				
Robbery F 2 4 9 4 23 Aggravated Assault F 1 2 10 9 9 6 9 64 Aggravated Assault F 1 2 10 6 14 63 Entering M 1 16 15 23 1 6 14 63 Motor Vehicle Theft F 17 27 207 1 2 12 90 368 2316 Motor Vehicle Theft F 1 12 1 10 12 14 18 141 12 22 140 141 14		F			5						1		16	2		
Aggravated Assault F 1 2 10 6 9 64 Burglary, Breaking & F 2 1 2 3 1 6 14 63 Entering M 1 16 15 23 1 0 53 117 412 Lacery, Theft (except F 1 2 7 2 1 50 64 6 Motor Vehicle Theft F 1 12 34 210 2 14 10 10 101 161 11 16 1 23 30 For 1 1 23 2 14 19 1 123 30 110 10 11 18 11 14 19 1 123 30 11 16 34 7 302 34 7 302 11 19 11 19 11 19 11 19 11 19 11	Robbery	F										4		23		
Burgleny, Breaking & F 2 1 0 6 11 6 11 6 11 6 11 7 12 23 1 10 6.53 117 412 Larceny-Theff (except F 17 27 207 1 2 12 90 368 2.316 Motor Vehicle Theft F 1 2 7 1 5 6 46 Other Assaults F 1 12 34 210 20 327 343 314 Arson F 1 15 61 471 2 20 327 343 314 Fraud M 3 2 14 19 1 123 30 31 34 7 302 31 34 31 34 7 302 46 31 19 36 36 31 14 1 19 35 11 10 90	Aggravated Assault	F		1	2	10						6	9	64		
Larceny-Theff (except F 17 27 207 1 2 12 90 368 236 Auto Theft) M 2 30 57 295 1 2 12 90 368 236 Motor Vehicle Theft F 1 1 2 1 2 6 6 46 Motor Vehicle Theft F 1 12 34 210 10 101 101 11 120 22 14 34 210 1 10		F		1	2	3						6	14	63		
Auto Theft M 2 30 57 295 2 1 2 1 2 1 5 6 466 Motor Vehicle Theft M 6 1 16 1 20 1 5 6 46 Other Assaults F 1 12 34 210 20 327 343 3,149 Arson F 1 1 1 8 - 1 10 10 101 161 123 30 Fraud F 1 15 - 1 8 - 1 13 2 14 19 - 1 13 3 1 34 7 302 Embezzlement F 5 26 1 1 1 19 33 10 9 52 18 10 9 52 18 10 9 52 18 10 9 52 18			1				1	1								
$\begin{array}{c c c c c c c c c c c c c c c c c c c $	Auto Theft)	М	2	30	57	295				2		90	368	2,316		
M 1 55 61 471 2 20 327 343 3,149 Arson F 1 3 2 14 19 1 10 Forgery & F 1 15 6 2 66 2 66 Counterfeiting M 233 34 7 300 34 7 300 Embezzlement F 5 26 1 1 1 19 Stolen Property: Buying, F A 4 2 1 10 9 52 181 670 Vandalism F 5 6 18 1 3 16 38 170 Vandalism F 5 6 18 1 2 17 2 6 116 Prostitution & F 11 30 92 184 6 1 2 2 18 6 Orunalism F	Motor Vehicle Theft	М		6		16										
M 3 2 14 19 1 23 30 Forgery & F 1 15 6 2 66 Counterfeiting M 28 31 134 7 302 Embezzlement F 5 26 22 4 203 Embezzlement F 1 1 19 334 7 302 Stolen Property: Buying, F 4 2 11 36 105 1 1 19 9 62 181 670 Vandalism F 5 6 18 1 3 16 38 170 Weapons: Carrying, F - 4 1 2 1 64 Sex Offenses F 1 1 20 32 134 Drug Abuse Violations F 11 30 92 1 166 19 164 Gambling F 120 61	Other Assaults	-						2								
Forgery & F I 1 15 6 2 6 2 6 Counterfeiting M 9 33 3 34 7 32 Fraud F 5 26 22 4 203 Embezzlement F 1	Arson			1	3	2						1				
Fraud F 5 26 22 4 203 Embezzlement F 1		F				15							2	66		
Embezzlement F 1 <t< td=""><td>· · · · · · · · · · · · · · · · · · ·</td><td>F</td><td></td><td></td><td></td><td>26</td><td></td><td></td><td></td><td></td><td></td><td>22</td><td>4</td><td>203</td></t<>	· · · · · · · · · · · · · · · · · · ·	F				26						22	4	203		
Stolen Property: Buying, F 4 2 1 19 Receiving, Possessing M 1 3 9 10 9 62 Vandalism F 5 6 18 1 3 10 9 62 Weapons: Carrying, F - - 7 7 7 7 Possessing, etc. M 2 15 1 2 6 116 Prostitution & F 1 - 55 7 7 7 Commercialized Vice M 1 1 - - 1 20 32 134 Drug Abuse Violations F 11 30 92 1 164 2 71 97 880 Gambling F - - 1 371 19 242 254 215 5 6 1 3 16 1 3 16 1 3 16 16 16 1 1	Embezzlement	F											1	19		
Receiving, Possessing M 1 3 9 10 9 62 Vandalism F 5 6 18 1 3 16 38 170 Weapons: Carrying, Prostitution & Sex Offenses F 1 36 105 1 1 9 52 181 670 Prostitution & Sex Offenses F 1 2 6 116 7 7 Organization & Sex Offenses F 1 0 1 2 6 116 Sex Offenses F 11 30 92 1 164 2 71 97 880 M 1 20 61 216 371 19 242 254 2,156 Gambling F 11 30 92 1 164 2 71 97 880 Offenses Against Family F 4 1 2 33 66 6 55 61	Stolen Property: Buying					4						2				
M 2 11 36 105 1 1 9 52 181 670 Weapons: Carrying, F M 2 15 1 2 6 116 Prossitution & F 1 2 6 116 55 Commercialized Vice M 1 1 6 16 64 Sex Offenses F 11 30 92 1 164 2 71 97 880 Gambling F 11 30 92 1 164 2 71 97 880 Gambling F 11 30 92 1 166 19 242 245 2156 Gambling F 1 1 2 39 36 61 5 61 Driving Under the F 19 10 227 166 19 1,641 Liquor Laws F 2 23 12	Receiving, Possessing	gМ				9						10	9	62		
Possessing, etc. M 2 15 1 2 6 116 Prostitution & F 1 55 55 64 55 Commercialized Vice M 6 10 1 20 32 134 Drug Abuse Violations F 11 30 92 1 164 2 71 97 880 Gambling F 11 30 92 1 164 2 71 97 880 Offenses Against Family F 4 1 2 39 371 19 242 254 2,156 Gambling F 4 1 1 2 39 34 1641 1 3 384 34,140 12 15 125 491 124 15 52 244 12 15 52 244 30 3 3 3 3 3 3 3 3 3 3		M	2				1									
$ \begin{array}{c c c c c c c c c c c c c c c c c c c $	Weapons: Carrying, Possessing, etc.	-		2		15				1		2	6			
Sex Offenses F 6 10 1 20 32 134 Drug Abuse Violations F 11 30 92 1 164 2 71 97 880 Gambling F 1 20 61 216 371 19 242 254 2,154 2,154 2,154 2,154 2,154 2,154 2,154 2,154 2,154 2,154 2,154 2,154 2,154 2,155 391 371 19 242 2,54 2,156 391 371 19 242 2,54 2,156 391 31 3		•														
Drug Abuse Violations F 11 30 92 1 164 2 71 97 880 Gambling F <th< td=""><td>Sex Offenses</td><td>•</td><td></td><td></td><td>6</td><td>10</td><td></td><td></td><td></td><td></td><td>-</td><td>20</td><td></td><td>6</td></th<>	Sex Offenses	•			6	10					-	20		6		
Gambling F I<	Drug Abuse Violations			11					1	164						
M 1 3 Offenses Against Family F 4 1 2 39 & Children M 6 1 2 39 & Children M 6 1 2 39 & Children M 6 5 5 61 Driving Under the F 19 10 227 166 19 1,641 Liquor Laws F 2 23 124 12 15 125 491 Liquor Laws F 2 23 124 15 52 244 1,300 Drunkenness F 2 23 12 15 125 491 M 2 1 3 8 36 279 M 1 7 12 105 1 29 46 878 Disorderly Conduct F 4 10 25 1 5 160 142	Gambling		1	20	61	216				371	19	242	254	2,156		
& Children M 6 5 5 61 Driving Under the Influence F 19 10 227 166 19 1,641 Influence M 3 66 6 585 66 589 38 4,140 Liquor Laws F 2 23 124 12 15 125 491 M 3 13 56 227 15 52 244 1,300 Drunkenness F 2 23 124 15 52 244 1,300 Disorderly Conduct F 4 10 25 3 8 36 279 M 1 7 12 105 1 29 46 878 All Other Offenses F 1 58 23 621 12 5 160 142 3,746 (Except Traffic) M 3 199 54 1,309 3		М														
Driving Under the Influence F 19 10 227 166 19 1,641 Influence M 3 66 6 585 6 589 38 4,140 Liquor Laws F 2 23 124 12 15 125 491 M 3 13 56 227 15 52 244 1,300 Drunkenness F 2 23 621 12 15 3 8 Disorderly Conduct F 4 10 25 3 8 36 279 M 1 7 12 105 1 29 46 878 All Other Offenses F 1 58 23 621 12 5 160 142 3,746 (Except Traffic) M 3 199 54 1,309 3 23 16 517 369 9,796 Human Trafficking										1			5			
Liquor Laws F 2 23 124 12 15 52 244 1,300 Drunkenness F 2 2 401 15 52 244 1,300 Drunkenness F 2 2 10 1 3 8 Disorderly Conduct F 4 10 25 8 36 279 M 1 7 12 105 1 29 46 878 All Other Offenses F 1 58 23 621 12 5 160 142 3,746 (Except Traffic) M 3 199 54 1,309 3 23 16 517 369 9,796 Human Trafficking F 1 12 1 12 1 12 1 1 12 1 1 12 1 1 1 1 1 1 1 1 1 1	Driving Under the	F	0			227					0	166	19	1,641		
M 3 13 56 227 15 52 244 1,300 Drunkenness F 4 2 1 3 8 Disorderly Conduct F 4 10 25 8 36 279 M 1 7 12 105 1 29 46 878 All Other Offenses F 1 58 23 621 12 5 160 142 3,746 (Except Traffic) M 3 199 54 1,309 3 23 16 517 369 9,796 Human Trafficking F			3													
M 2 3 8 Disorderly Conduct F 4 10 25 8 36 279 M 1 7 12 105 1 29 46 878 All Other Offenses F 1 58 23 621 12 5 160 142 3,746 (Except Traffic) M 3 199 54 1,309 3 23 16 517 369 9,796 Human Trafficking F			3											1,300		
M 1 7 12 105 1 29 46 878 All Other Offenses (Except Traffic) F 1 58 23 621 12 5 160 142 3,746 (Except Traffic) M 3 199 54 1,309 3 23 16 517 369 9,796 Human Trafficking F 1 12 5 160 142 3,746 M 3 199 54 1,309 3 23 16 517 369 9,796 Human Trafficking F 1 12 1 </td <td></td> <td>М</td> <td></td> <td>8</td>		М												8		
All Other Offenses F 1 58 23 621 12 5 160 142 3,746 (Except Traffic) M 3 199 54 1,309 3 23 16 517 369 9,796 Human Trafficking F ////M ////M ////M ////M ////M ///M ///M ///M ///M ///M ///M ///M //M //M <th m<="" th=""> //M <th m<="" th=""> //M //M</th></th>	//M //M <th m<="" th=""> //M //M</th>	//M //M	Disorderly Conduct		1				1							
Human Trafficking F M 1 1 Curfew & Loitering F 1 12 M 1 12 1 12 Runaways F 1 13 24 Total F 4 170 1,595 2 10 1 177 36 695 900 10,815 M 17 453 384 3,562 17 25 0 397 111 2,120 2,155 26,522								3						3,746		
Curfew & Loitering F I 12 Runaways F 1 13 M I 13 24 Total F 4 140 170 1,595 2 10 1 177 36 695 900 10,815 M 17 453 384 3,562 17 25 0 397 111 2,120 2,155 26,522		F				,		-								
Runaways F M 13 24 Total F 4 140 170 1,595 2 10 1 177 36 695 900 10,815 M 17 453 384 3,562 17 25 0 397 111 2,120 2,155 26,522	Curfew & Loitering	F									4		10	<u> </u>		
Total F 4 140 170 1,595 2 10 1 177 36 695 900 10,815 M 17 453 384 3,562 17 25 0 397 111 2,120 2,155 26,522	Runaways	F									I		13			
M 17 453 384 3,562 17 25 0 397 111 2,120 2,155 26,522	Total		4	140	170	1,595	2	10	1	177	36	695		10,815		
			17	453	384	3,562	17	25	0	397	111	2,120	2,155	26,522		

Age N	Number of Persons Arrested	Percent Distribution	Cumulative Percent
Juveniles			
Under 10	33	0.1%	0.1%
10–12	163	0.4%	0.5%
13–14	597	1.5%	2.0%
15	532	1.3%	3.3%
16	732	1.8%	5.1%
17	998	2.5%	7.6%
Fotal Juveniles	3,055	7.6%	
Adults			
18	1,599	4.0%	11.5%
19	1,666	4.1%	15.6%
20	1,417	3.5%	19.2%
21	1,221	3.0%	22.2%
22	1,117	2.8%	24.9%
23	983	2.4%	27.4%
24	1,220	3.0%	30.4%
25–29	6,496	16.1%	46.5%
30–34	5,709	14.1%	60.6%
35–39	4,762	11.8%	72.4%
40-44	3,089	7.6%	80.1%
45–49	2,740	6.8%	86.8%
50–54	2,234	5.5%	92.4%
55–59	1,497	3.7%	96.1%
50–64	846	2.1%	98.2%
65 and over	741	1.8%	100.0%
Total Adults	37,337	92.4%	
GRAND TOTAL — ARRES	STS 40,392	100.0%	

See explanation of juvenile arrest procedure on page 54. (Cumulative percentage may not total 100% because of rounding.)

					,			Total
Classification of Offenses	Sex	Under 10	10–12	13–14	15	16	17	<18
Murder and	F							0
Non-negligent Manslaughter	M		_	_	_		_	0
Manslaughter by Negligence	F							0
manelaughter by Heghgenee	M		_	_	_	_	_	0 0
Rape	F		_					0
Паро	M	_	_	4	4	5	3	16
Robbery	F		_					0
	M		1	1	2	4	4	12
Aggravated Assault	F	1	_	2	1	3	2	9
33 4 4	М		1	3	4	5	9	22
Burglary, Breaking and Entering	F		_	6	5	1	2	14
3	М	_	11	40	16	34	16	117
Larceny-Theft (except Auto Theft)	F	1	10	49	42	59	69	230
, , , , , , , , , , , , , , , , , , ,	М	3	24	61	60	95	125	368
Motor Vehicle Theft	F		_	1	3	_	2	6
	М		—	6	2	2	12	22
Other Assaults	F	1	8	32	39	34	47	161
	М	9	28	84	62	82	78	343
Arson	F	—	—	1	—		—	1
	М	1	5	7	3	6	1	23
Forgery and Counterfeiting	F	—	—				2	2
	М		_				1	1
Fraud	F		—	2	—	1	1	4
	М		1	3		1	2	7
Embezzlement	F	—	—	—	—	—	1	1
	М	_	—	_	_	1	_	1
Stolen Property: Buying,	F		—	—	1	—	—	1
Receiving, Possessing	М	_	—	3	2	3	1	9
Vandalism	F		3	11	10	8	6	38
	М	3	15	54	35	31	43	181
Weapons: Carrying,	F		—	—	—		—	0
Possessing, etc.	М		1	1		1	3	6
Prostitution and	F		_		_		—	0
Commercialized Vice	М		—					0
Other Sex Offenses	F					1		1
	M		1	12	5	7	7	32
Drug Abuse Violations	F		5	9	24	26	33	97
	M		8	44	34	73	95	254
Gambling	F		_					0
Offenses Assessed	<u>M</u>		_					0
Offenses Against	F		_					0
Family and Children	M F					<u>1</u> 5	4	<u>5</u> 19
Driving Under the Influence	м		_	1 1	1 3	5 6	12 28	38
Liquor Laws	F		1	17	26	25	56	125
LIQUUI Laws	М	4	4	11	20 36	25 55	134	
Drunkenness	F	4	4	11	30	55	134	<u>244</u> 0
Diurkenness	M		_		1	1	1	3
Disorderly Conduct	F		1	6	12	9	8	36
	M	_	1	10	10	12	13	46
All Other Offenses	F	1	6	33	35	36	31	142
(Except Traffic)	M	6	24	71	46	88	134	369
Human Trafficking	F	0	<u> </u>	71	40	00	104	009
	M				_		_	0
Curfew and Loitering	F							0
Canow and Lottening	M	_	1	5	1	2	3	12
Runaways	F	_		3	1	4	5	13
. G. Arrayo	M	3	3	3	6	5	4	24
Total	F	4	34	173	200	212	277	900
	Ň	29	129	424	332	520	721	2,155
Grand Total		33	163	597	532	732	998	3,055
79								

Total State Arrests 2017 (by Age and Sex)

78 ——

<u>Total State Arrests 2017 (by Age and Sex)</u>																	
18	19	20	21	22	23	24	25- 29	· 30- 34			45- 49		55– 59	60– 64	65+	Total >18	Grand Total
_	1	_	_	_	1	_	2	- 1	2	1	1	- 1	- 1	- 1	_	4 0	4 9
	_	_	_		—	_	_	_	_		_	_	_	_	_	0	0
			_		1		1	1	1	1				_		3	3
4	3	3	2	3		2	2	10	4	8	5	4	1	4	1	56	72
8	2 4	4	2 5	4	1 2	2 4	6 21	3 13	5 10	1 3	1 7	3	_	1	_	23 89	23 101
2	1	1	4	2	1	1	13	12	13	1	8	4	_	1	_	64	73
8	<u>11</u> 3	<u>11</u> 4	20 2	<u>15</u> 4	<u>11</u> 1	<u>11</u> 4	90 13	<u>91</u> 6	<u>67</u> 7	<u>39</u> 4	<u>33</u> 3	<u>31</u> 6	<u>14</u> 2	8	5	465 63	<u>487</u> 77
39	26	4 15	23	4 12	11	4 20	76	41	62	4 34	25	20	2 4	4	_	412	529
71 115	77 109	42 82	52 73	39 70	40 58	66 77	326 433	333 326	239 295	150 172	124 186	98 126	55 86	34 44	30 64	1,776 2,316	2,006 2,684
3	3	1	- 13	- 70	 1	 2	433	<u>320</u> 10	295	5	100	126		<u>44</u> 1		<u>2,310</u> 46	2,004
6	11	12	5	8	2	7	28	20	14	10	7	10	8		1	149	171
45 79	32 96	37 81	44 104	40 90	34 71	45 99	227 505	186 508	153 412	102 342	83 263	77 206	59 139	18 76	23 78	1,205 3,149	1,366 3,492
		_	_			_	_	3	1	2	_	1	2		1	10	11
2	4	<u>1</u> 5	2	1	5 2	3	3 12	4 13	4	<u>1</u> 3	<u>1</u> 5	<u>1</u> 4	2		1	30 66	53 68
8	17	10	3	6	3	1	17	18	16	15	9	7	1	1	2	134	135
5 10	4 7	3 10	5 6	5 5	1 6	8 10	35 47	36 47	31 46	16 24	10 30	22 26	11 14	5 8	6 6	203 302	207 309
1	3	_	_	1	_	2	2	4	1	_	1	2	1	1	_	19	20
	1	1	2	1	2	1	<u>5</u> 4	3	<u>1</u> 4	3	2	1		1		19 19	20 20
3	2		4	1	1	2	12	14	18	2	2	_			1	62	71
7 51	3 29	15 44	13 32	5 37	5 26	4 32	29 129	32 90	9 59	14 44	14 39	11 29	5 15	3 7	1 7	170 670	208 851
	_	_	_		_	1	1	2	1	1	_	_	1	_	_	7	7
<u>6</u> 1	2	5 4	3	7	6 2	5 5	19 13	19 14	<u>13</u> 5	8	<u>6</u> 1	<u>5</u>	6	3	<u>3</u> 1	<u>116</u> 55	<u>122</u> 55
	1		1	1	1	1	8	9	8	8	6	8	5	3	4	64	64
6	3	5	1 4	4	2	1 4	 18	1 12	1 13	1 9	13	 13	6	1 9	 13	6 134	7 166
50	43	34	14	26	21	20	187	194	129	70	41	21	22	5	3	880	977
218	141	120	51	49	51	52	399	385	310	159	93	68	42	10	8	2,156 0	<u>2,410</u> 0
1	_	_	_	_	_	_	_	1	_	1	_	_	_	_	_	3	3
	- 1	_2	1 2	5	2	1 1	4 12	12 14	5 7	8 2	1 6	1 2	1 4	1	3 2	39 61	39 66
14	22	27	52	53	<u>-</u> 54	79	271	245	219	165	120	136	103	49	32	1,641	1,660
<u>75</u> 114	83 165	79 121	169 14	<u>142</u> 3	<u>138</u> 1	<u>136</u> 6	<u>771</u> 6	<u>531</u> 9	465 11	<u>309</u> 13	350 14	<u>332</u> 11	260 3	169	131	4,140 491	<u>4,178</u> 616
265	303	257	34	31	9	14	52	9 48	42	43	63	68	41	19	11	1,300	1,544
—	2	1 3	—		—	—	- 1	- 1	_	—	—	- 1	—	_	—	1 8	1
7	<u>2</u> 8	7	10	9	8	12	1 41	1 41	33	36	19	1 23	18	5	2	279	<u>11</u> 315
<u>23</u> 80	23 90	24 85	41 108	37 85	32	32 129	145 746	134 708	98	87	63	35	61	27 79	16	878	924
266	90 328	85 261	108 311	85 314	104 265			708 1,500	541 1,375	309 859	302 781	209 609	108 393	79 247	63 221	3,746 9,796	3,888 10,165
	_	_	_	_	_	_	_	_	_	_	_	_	_	_	_	0	0
		_	_		_				_	_		1	_	_		<u>1</u> 0	<u>1</u> 0
	_	—	_	_	_	_	_	_	_	_	_	_	—	_	_	0	12
_	_	_	_	_	_	_	_	_	_	_	_	_	_	_	_	0 0	13 24
406 1,193			324 897	275 842	278 705	829	4,545		3,342		750 1,990			203 643	166 575	10,815 26,522	11,715 28,677
1,599	1,666	1,417	1,221	1,117	983	1,220	6,496	5,709	4,762	3,089	2,740	2,233	1,497	846	741	37,337	40,392

Total State Arrests 2017 (by Age and Sex)

Classification of Offenses Sex '17 Adult '17 Juv. '16 Adult '16 Juv. '15 Adult '15 Juv. | '14 Adult '14 Juv. Murder and F Non-negligent Manslaughter Μ Manslaughter by Negligence F Μ З F Rape Μ F Robbery Μ Aggravated Assault F Μ Burglary, Breaking and Entering F Μ Larceny-Theft (except Auto Theft) F 1,776 1,804 2,067 2,397 Μ 2,316 2,300 2,646 2,973 Motor Vehicle Theft F Μ Other Assaults F 1,205 1,129 1,190 1,304 3,149 3,237 Μ 3,147 3,387 Arson F Μ Forgery and Counterfeiting F Μ Fraud F Μ Embezzlement F Μ Stolen Property: Buying, F Receiving, Possessing Μ Vandalism F Μ Weapons: Carrying, Possessing, etc. F Μ Prostitution and Commercialized Vice F Μ Sex Offenses (except Rape and F Prostitution) Μ Drug Abuse Violations, Grand Total F 1,379 1,501 1,332 Μ 2,156 3,650 3,998 3,997 Gambling Total F Μ Offenses Against Family and F Children Μ Driving Under the Influence F 1,641 1,564 1,584 1,460 Μ 4,140 4,236 4,018 4,132 Liquor Laws F 1,300 Μ 1,313 1,607 1,815 Drunkenness F Μ **Disorderly Conduct** F Μ 1,091 All Other Offenses (Except Traffic) F 3,746 3,661 3,601 3,904 Μ 9,796 10,662 10,395 10,990 Human Trafficking F Μ Curfew and Loitering Law Violations F Μ F Runaways Μ Total F 10,815 11,092 11,609 12,361 1,070 1,232 2,234 30,040 2,694 Μ 26,522 2,155 29,135 31,596 2,477 **Grand Total** 37,337 3,055 40,227 3,222 41,649 43,957 3,926 3,547

TEN-YEAR ARREST DATA -

Ten-Year Arrest Data

'13 Adult	'13 Juv.	'12 Adult	'12 Juv.	'11 Adult '	'11 Juv.	'10 Adult	'10 Juv.	'09 Adult	'09 Juv.	'08 Adult	'08 Juv.
1 17		4 18	1	1 17		1 18		3 17	1	2 18	1
1		2		1		1			•	10	
2		1		1		1		1		1	
59	16	47	5	52	22	60	8	57	19	64	10
21	1	34	1	24	2	29	6	21	45	25	3
<u>133</u> 77	<u>19</u> 5	178 63	16 7	165 69	<u>17</u> 3	146 76	10 21	148 92	<u>15</u> 14	127 99	21 15
415	36	355	38	346	29	449	64	452	54	470	72
134	22	162	22	143	35	134	23	164	44	126	46
775	162	915	201	1,004	222	980	303	846	264	847	320
2,289 3,153	328 585	2,441 3,094	478 619	2,161 3,173	425 632	2,019 2,853	503 744	2,191 2,777	575 843	2,015 2,908	654 888
29	14	42	10	36	16	30	16	27	21	42	16
173	36	153	61	184	65	132	51	147	54	195	76
1,398	196	1,364	291	1,434	274	1,406	275	1,372	293	1,413	291
<u>3,852</u> 9	444 2	4,263	444 8	4,311 7	557 4	4,145 9	<u>579</u> 1	4,417	<u>561</u> 5	4,398 9	578
17	18	34	31	38	28	49	44	41	24	26	28
107	3	104	1	138		110	1	94		105	5
<u>160</u> 279	2	175 255	3	228 303	<u>2</u> 1	200 291	<u>4</u> 5	169 350	4	189 381	7
380	4	389	12	440	14	412	19	497	9 17	475	19
16		22		25	1	15		20	1	20	1
27		34	1	27	3	25	3	14		25	2
35 133	1 18	41 147	1 9	41 130	6 21	35 157	3 16	31 127	6 28	31 116	5 34
171	44	162	53	186	50	210	56	205	78	174	73
798	242	886	348	903	320	839	351	898	383	868	361
25	2	26	3	27	7	19	8	27	5	19	4
<u>262</u> 27	15	<u>347</u> 17	28	<u>337</u> 16	34	336	<u>50</u> 1	<u>337</u> 18	42	291 14	42
23	1	37	2	10		7	2	10	1	14	
8	3	8	2	9	5	5	4	7	3	9	1
160 1,214	48 121	217 1,196	50 91	201 1,181	38 106	220 1,232	50 111	197 1,134	28 114	217 1,217	49 99
3,884	380	3,814	426	3,934	407	4,113	456	4,128	503	3,997	456
1								1		1	
<u>6</u> 25	1	2 26	1	1 29		2 27	3	1 25		2 20	1
23 64	3	90	1	29 99	1	74	3	25 75	4	72	1
1,512	14	1,562	14	1,477	9	1,672	8	1,777	12	1,801	27
4,265	39	4,221	39	4,288	38	4,493	32	5,019	55	5,378	69
822 2,089	290 435	881 2,115	367 527	859 2,184	335 558	1,072 2,773	458 647	1,263 3,051	477 727	1,034 2,661	426 644
1	2	7	1	2,101	1	6	9	5	4	5	4
6		19	1	15	4	19	5	21	10	29	5
372	27	410	40	388	49	414	83	387	66	397	64
<u>1,156</u> 3,604	108 176	1,284 3,266	144 197	1,182 3,536	96 218	1,245 3,524	179 289	1,291 3,531	141 286	1,288 3,726	137 244
10,852	576	10,727	693	10,938	628	11,731	836	11,988	806	12,654	874
	10		7		5		13		28		22
	40		61		30		46		62		42
	35 41		56 76		55 82		43 50		56 45		57 45
12,178	1,303	12,099	1,652	12,094	1,607	12,341	1,940	12,753	2,097	12,686	2,060
32,861 45,039	3,268 4,571	33,562 45,661	3,837 5,489	34,207 46,301	3,848 5,455	35,479 47,820	4,552 6,492	36,725 49,478	4,691 6,788	37,329 50,015	4,782 6,842

Arrests — Drug and Liquor Violations

Due to the nature of the violations and a high interest and concern by public officials and the citizens of Maine generally, a special review is provided of drug- and alcohol-related arrests. The charts displayed reveal the number and age of people arrested during 2017.

The information provided here should be of interest to social agencies involved in the study of drug and alcohol problems in Maine. The information pinpoints the predominant drug and liquor arrests in Maine by age and identifies possible problem areas.

Facts revealed by the chart on drug violations:

- 85.8% of all juvenile drug arrests involved possession violations, while 14.2% were for sale or manufacturing of drugs.
- 68.5% of all adult drug arrests involved possession violations, while 31.5% were for sale or manufacturing of drugs.
- Of the 3,387 total drug arrests: 2,410 were male, 977 were female.
- Total drug arrests decreased by 37.4% from the 5,411 arrests in 2016.

Facts revealed by the chart on liquor violations:

- 86.6% of all juvenile arrests involving liquor were for violations of liquor laws, while 13.4% were for driving under the influence of liquor.
- 76.3% of all adult arrests involving liquor were for driving under the influence of liquor, while 23.7% were for violations of liquor laws.
- Arrests for driving under the influence of liquor during 2017 increased by 0.2% from the 2016 total. There were 5,828 OUI arrests in 2016 5,838 in 2017. Adult OUI arrests decreased by 0.3% and juvenile OUI arrests increased by 103.6% from the previous year.
- Of the 5,838 OUI arrests in 2017, 4,178 were male 1,660 were female.
- Adults accounted for 99.0% of all OUI arrests for 2017.
- Juvenile liquor arrests decreased 12.3%, from 486 in 2016 to 426 in 2017.

		0	£	ests by Age - aving been fo		rged)	
Age	D Sale or Manufacturing	RUG ARRES Possession	TS Total	LIC Operating Under Influence	UOR ARRE Liquor Laws	ESTS Total	Total Drug & Liquor Arrests
Under 10		_	0	_	4	4	4
10-12	3	10	13	_	5	5	18
13–14	7	46	53	2	28	30	83
15	6	52	58	4	62	66	124
16	19	80	99	11	80	91	190
17	15	113	128	40	190	230	358
Total Juvenile A	rrests 50	301	351	57	369	426	777
Percent of Total	14.2%	85.8%	100.0%	13.4%	86.6%	100.0%	
18	32	236	268	89	379	468	736
19	33	151	184	105	468	573	757
20	36	118	154	106	378	484	638
21–29	283	587	870	1,865	170	2,035	2,905
30–39	369	649	1,018	1,460	110	1,570	2,588
40-49	129	234	363	944	133	1,077	1,440
50–59	61	92	153	831	123	954	1,107
60 and over	12	14	26	381	30	411	437
Total Adult Arre	ests 955	2,081	3,036	5,781	1,791	7,572	10,608
Percent of Total	31.5%	68.5%	100.0%	76.3%	23.7%	100.0%	
Grand Totals	1,005	2,382	3,387	5,838	2,160	7,998	11,385
Percent of Total	29.7%	70.3%	100.0%	73.0%	27.0%	100.0%	

Arrest Data —

Drug Arrest Analysis 2017 SALE/MANUFACTURING POSSESSION													
Age	Opium, cocaine and derivatives	SALE/M Mari- juana	IANUFAC Synthetic		Sub- totals	Opium, cocaine and derivatives		Synthetic	DN Other dangerous non- narcotics	Sub- totals	Grand Totals Drug Arrests		
Under 10					0	_					0		
10–12	_	3		_	3		10	_		10	13		
13–14	_	7		_	7		44	_	2	46	53		
15	_	6		_	6	_	46	3	3	52	58		
16	2	9	1	7	19	1	73	4	2	80	99		
17		10		5	15	3	99	2	9	113	128		
Total < 18	8 2	35	1	12	50	4	272	9	16	301	351		
18	5	12	1	14	32	7	204	5	20	236	268		
19	8	14	2	9	33	7	115	6	23	151	184		
20	13	7	2	14	36	21	82	4	11	118	154		
21	10	4		6	20	17	10	7	11	45	65		
22	9	2		9	20	12	12	5	26	55	75		
23	5	5	2	7	19	15	8	6	24	53	72		
24	11	1	2	14	28	15	6	5	18	44	72		
25–29	82	5	19	90	196	150	28	49	163	390	586		
30–34	63	7	21	102	193	156	21	39	170	386	579		
35–39	66	8	15	87	176	108	11	29	115	263	439		
40–44	27	3	4	43	77	50	12	18	72	152	229		
45–49	14	2	4	32	52	32	1	10	39	82	134		
50-54	19	1	4	12	36	22	2	9	20	53	89		
55–59	6		2	17	25	8	3	6	22	39	64		
60–64	2	1		2	5	2	1	1	6	10	15		
Over 65	1		2	4	7		1		3	4	11		
Total > 18	3 341	72	80	462	955	622	517	199	743	2,081	3,036		
Grand Total	343	107	81	474	1,005	626	789	208	759	2,382	3,387		

POLICE EMPLOYMENT DATA

The Uniform Crime Reporting System in Maine incorporates a collection of important data relating to police within the state. Information such as ratio of police to population, assaults on officers, and related analysis are covered in this section.

As of October 31, 2017, the following information was gathered from 132 reporting agencies.

Sworn Personnel

- There were 1,615 full-time municipal law enforcement officers, representing 1.92 officers per 1,000 population for urban population areas.
- There were 369 full-time sworn law enforcement officers employed by Maine's 16 Sheriff's Departments. There were 322 sworn officers employed by the Maine State Police. The ratio of officers per 1,000 population in rural areas is 1.40.
- Statewide, there were 2,321 full-time sworn law enforcement officers. The total complement of officers represents a rate of 1.74 officers per 1,000 population.
- Nationally, in 2016, the average rate per 1,000 was 2.4. The average 2016 rate for the New England states was 2.4.

Civilian Personnel

- The number of full-time civilian support personnel employed by the municipal departments in Maine was 369.
- There were 78 civilians employed full-time by the county Sheriff's Departments. The Maine State Police employed 114 full-time civilians.
- The total number of full-time civilian support personnel employed statewide was 584.

Caution should be exercised in using rates for comparative purposes, since a wide variety of factors dictate the number of employees necessary to various law enforcement agencies. The term "full-time sworn" officers does not mean that these personnel are performing regular police enforcement duties in investigations, patrol and deterrent practices. The need for regulatory duties, correction duties, administrative duties and assigned special duties affects the number of personnel avail-able for regular law enforcement duties. Comparing agencies should not be done without considering the "in-house" duties and responsibilities of the agencies involved.

Figures for Sheriff's Department personnel for the year 2017 do not include persons serving as correctional or court personnel in all Sheriff's Departments.

	S	worn Law Offi	Enforcer	nent Officers/		ilian onnel	То	otal	
Agency	Population	M	F	/1000	M	F	м	F	Total
Androscoggin SO	28,608	19	_	1.2	8	6	27	6	33
Auburn PD	22,931	52	2	2.6	2	4	54	6	60
Lewiston PD	36,067	71	7	2.5	3	8	74	15	89
Livermore Falls PD	3,104	6	_	1.9		_	6	_	6
Lisbon PD	8,820	11	1	2.0	5	1	16	2	18
Mechanic Falls PD	2,986	3	_	1.0		_	3	_	3
Sabattus PD	5,038	5	1	1.4		1	5	2	7
Total Androscoggin	107,554	167	11	2.0	18	20	185	31	216
Aroostook SO	27,115	17	3	1.0	3	4	20	7	27
Caribou PD	7,666	15	_	2.1		1	15	1	16
Fort Fairfield PD	3,294	4		1.2	_	_	4	_	4
Fort Kent PD	3,900	5		2.3	1	3	6	3	9
Houlton PD	5,781	11	1	3.3	2	5	13	6	19
Madawaska PD	3,760	5		1.6		1	5	1	6
Presque Isle PD	9,016	14	3	2.4	2	3	16	6	22
Van Buren PD	2,068	3	_	1.5		_	3	_	3
Ashland PD	1,217	2		1.6	_	_	2	_	2
Limestone PD	2,165	3		1.4	_	_	3	_	3
Washburn PD	1,558	2		1.3	_	_	2	_	2
Total Aroostook	67,540	81	7	1.7	8	17	89	24	113
Cumberland SO	54,555	56	3	1.3	6	6	62	9	71
Brunswick PD	20,711	29	3	2.2	4	10	33	13	46
Cape Elizabeth PD	9,383	13	_	1.5	1	_	14	_	14
Falmouth PD	12,260	18	_	2.2	4	5	22	5	27
Gorham PD	17,554	22	2	1.5		2	22	4	26
Portland PD	67,079	127	20	3.1	17	45	144	65	209
South Portland PD	25,679	48	5	2.3	3	4	51	9	60
Scarborough PD	20,215	33	7	3.0	11	9	44	16	60
Westbrook PD	18,560	32	6	2.4	2	5	34	11	45

	S	worn Law	Enforcem	nent	Civ	ilian			
_			icers	Officers/		onnel		otal _	_
Agency	Population	M	F	/1000	М	F	M	F	Total
Bridgton PD	5,414	8 11	1	1.8	—	1	8	2	10
Cumberland PD Freeport PD	7,956 8,520	12	2	1.5 1.9	_	1 2	11 12	1 4	12 16
Yarmouth PD	8,594	12	1	1.9		1	12	2	14
Windham PD	18,175	26	1	1.7		3	26	4	30
Univ. Maine - Gorham		9	1		4	4	13	5	18
Total Cumberland	294,655	456	52	2.2	52	98	508	150	658
Franklin SO	11,906	18	1	2.9	8	7	26	8	34
Farmington PD	7,548	13	1	2.0	—	1	13	2	15
Jay PD	4,628	6		1.5		1	6	1	7
Wilton PD	3,944	5	1	1.5			5	1	6
Rangeley PD	1,159	2 4		1.7		1	2 4	1	2 5
Univ. Maine - Farmington Carrabassett Valley PD	781	4	_	1.3			4	I	5
Total Franklin	29,966	49	3	2.3	8	10	57	13	70
Hancock SO	32,249	18	_	0.6		2	18	2	20
Bar Harbor PD	5,422	19	_	5.2	4	5	23	5	28
Ellsworth PD	7,940	14	4	2.6	_	3	14	7	21
Bucksport PD	4,924	8	—	2.4	1	3	9	3	12
Southwest Harbor PD	1,780	5	—	5.1	3	1	8	1	9
Gouldsboro PD	1,750	1	—	0.6	—		1		1
Winter Harbor PD	515		_		_				_
Total Hancock	54,580	65	4	1.7	8	14	73	18	<u>91</u>
Kennebec SO Augusta PD	50,860	19 41	1 4	0.5 3.1	9	3 3	19 50	4 7	23 57
Gardiner PD	18,394 5,592	9	4	2.1	9	1	50 9	3	12
Hallowell PD	2,318	5		2.1	_		5		5
Waterville PD	16,522	29	2	2.5	9	1	38	3	41
Oakland PD	6,145	9	1	1.8	_	1	9	2	11
Monmouth PD	4,036	4	_	1.0	_	_	4		4
Winslow PD	7,534	10	1	1.6		1	10	2	12
Winthrop PD	5,950	6	1	2.0	2	3	8	4	12
Capitol Police		13	_		5	_	18	_	18
Clinton PD	3,300	4		1.2			4		4
Total Kennebec Knox SO	120,651 21,704	<u>149</u> 20	<u>12</u> 2	1.6 1.1	25	13 1	<u>174</u> 20	25 3	1 99 23
Camden PD	4,833	20	2	2.1	_		20	1	23 10
Rockland PD	7,161	15	1	2.5	1	1	16	2	18
Thomaston PD	2.772	5	_	1.8	_	_	5		5
Rockport PD	3,389	6	_	1.8	_	_	6	_	6
Total Knox	39,859	55	4	1.6	1	2	56	6	62
Lincoln SO	21,225	23		1.2		2	23	2	25
Boothbay Harbor PD	2,188	7	—	3.7	—	1	7	1	8
Damariscotta PD	2,166	5	—	2.8		1	5	1	6
Waldoboro PD	5,023	7	—	1.6		1	7	1	8
Wiscasset PD	3,680	3	_	0.8	_	5	3		3
Total Lincoln Oxford SO	34,282 29,104	45 22	3	1.5 1.0	1	2	45 23	5	50 28
Rumford PD	5,692	11	1	2.1		2	11	1	12
Dixfield PD	2,457	2	1	1.2			2	1	3
Mexico PD	2,584	4		1.5	_	_	4		4
Norway PD	4,902	9	_	2.0	_	1	9	1	10
Paris PD	5,119	7	_	1.6	_	1	7	1	8
Fryeburg PD	3,389	3	3	1.8	_	_	3	3	6
Oxford PD	4,037	8		2.2		1	8	1	9
Total Oxford	57,284	66	8	1.4	1	5	67	13	80
Penobscot SO	60,832	29 70	2	0.6		5	29 77	7	36
Bangor PD Brower PD	31,814	73 16	7	3.0	4	10	77 16	17	94
Brewer PD Dexter PD	9,048 3,710	16 4	2 1	2.2 1.3	_	2	16 4	4 1	20 5
Lincoln PD	4,944	4 5		1.3	_	1	4 5	1	5 6
Old Town PD	7,466	14	2	2.3		1	14	3	17
Orono PD	11,400	13	2	1.4	_	1	13	3	16
Hampden PD	7,363	11	_	1.6		1	11	1	12
	,								

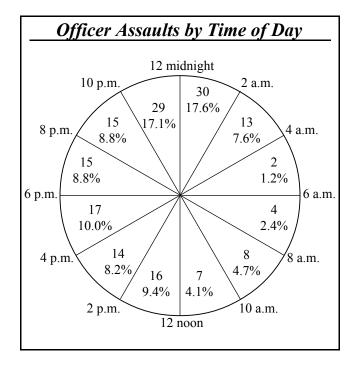
		Sworn Lav			Civ	vilian			
_			icers_	Officers/		onnel		otal _	
Agency	Population	M	<u> </u>	/1000	М	F	M	F	Total
Millinocket PD	4,267	5	1	1.4	—		5	1	6
East Millinocket PD	2,943	2	—	0.7	—		2	—	2
Newport PD	3,224	6		1.9			6		6
Veazie PD	1,827	4		2.2	_		4		4
Univ. Maine - Orono	_	17	1	—	6	2	23	3	26
Holden PD	3,049	4	—	1.3			4		4
Total Penobscot	151,887	203	18	1.7	10	23	213	41	254
Piscataquis SO	8,890	8	_	1.0		1	8	1	9
Dover-Foxcroft PD	4,045	5		1.2			5		5
Milo PD	2,256	2	1	1.3			2	1	3
Greenville PD	1,585	2	_	1.9	_	1	2	1	3
Total Piscataquis	16,776	17	1	1.2	_	2	17	3	20
Sagadahoc SO	12,658	19		1.7	_	2	19	2	21
Bath PD	8,272	18	1	2.8	1	3	19	4	23
Topsham PD	8,790	13	1	1.7	_	1	13	2	15
Richmond PD	3,412	4		1.2		,	4	2	4
	,	4	_	0.4	_		1	_	4
Phippsburg PD	2,246					_			
Total Sagadahoc	35,378	55	2	1.8	1	6	56	8	64
Somerset SO	31,946	21	1	0.8	—	4	21	5	26
Fairfield PD	6,560	9	1	1.7		1	9	2	11
Skowhegan PD	8,255	10	4	1.9		2	10	6	16
Pittsfield PD	4,076	6		1.5			6		6
Total Somerset	50,837	46	6	1.2	_	7	46	13	59
Waldo SO	29,719	20	2	0.8		2	20	4	24
Belfast PD	6,644	15		2.6	1	1	16	1	17
Searsport PD	2,638	3		1.1	_		3		3
Islesboro PD	565	1	_	1.8	_		1		1
Total Waldo	39,566	39	2	1.1	1	3	40	5	45
Washington SO	22,334	12		0.6	1	1	13	1	14
Calais PD	2,940	7	1	2.7			7	1	8
Eastport PD	1,243	3	1	3.2			3	1	4
Machias PD	2,087	4	_	1.9			4	_	4
Baileyville PD	1,433	3	_	2.1	_		3	_	3
Milbridge PD	1,277	2	_	1.6	_		2		2
Total Washington	31,314	31	2	1.1	1	1	32	3	35
York SO	49,868	29	1	0.7		3	29	4	33
Biddeford PD	21,378	48	2	3.4	10	12	58	14	72
Kittery PD	9.669	19	1	2.7	1	5	20	6	26
	,	19	-	2.7	I			6	
Old Orchard Beach PD	8,842		4			2	18		24
Saco PD	19,332	29	4	2.3	5	6	34	10	44
Sanford PD	20,963	36	3	2.1		4	36	7	43
Berwick PD	7,627	11	—	1.6		1	11	1	12
Eliot PD	6,481	8	_	1.4		1	8	1	9
Kennebunk PD	11,406	16	4	1.9	1	1	17	5	22
Kennebunkport PD	3,604	11	1	4.7	2	3	13	4	17
North Berwick PD	4,690	8	—	1.9		1	8	1	9
Ogunquit PD	922	9	1	11.9	—	1	9	2	11
South Berwick PD	7,469	9	—	1.7	1	3	10	3	13
Wells PD	10,287	21	2	3.0	3	5	24	7	31
York PD	13,018	25	1	2.8	6	5	31	6	37
Buxton PD	8,222	5	2	1.5	2	3	7	5	12
Total York	203,778	302	26	2.0	31	56	333	82	415
All Other Dept. of Pub. Sfty.		14	1		12	11	26	12	38
Maine State Police		297	25		49	65	346	90	436
Total State	1,335,907	2,137	184	2.2	226	358	2,363	542	2,905
	.,,	_,					_,		_,

ASSAULTS ON LAW ENFORCEMENT OFFICERS

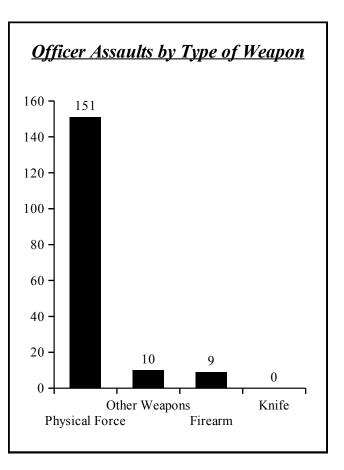
The following information is based on a detailed monthly collection of data in the Uniform Crime Reporting system regarding the problem of assaults on municipal, county and state law enforcement officers.

During 2017:

- There were 170 assaults on law enforcement officers, an increase from the 2016 figure of 149.
- The ratio of assaults per 100 officers during 2017 was 7.4, compared to 6.5 assaults per 100 officers during 2016.
- The greatest number of officer assaults occurred while the officer was responding to disturbance calls 65, or 38.2% of the total.
- Personal weapons (hands, fists, feet, etc.) were used in 88.8% or 151 of the assaults.
- Of the 170 assaults, 24.1% (41) resulted in personal injury to the officer, while 75.9% (129) produced no injury.
- 43.5% of assaults were aimed at officers who were alone (74), 56.5% were directed at assisted officers (96).
- The most common time period of assaults was 8 p.m. to 2 a.m. (43.5%), with 17.6% occurring from 12 a.m. to 2 a.m.
- Law enforcement cleared 95.9% (163) of all assaults on officers.
- Of the 170 reported assaults on officers, 19 were on sheriff's deputies, 8 were on state police officers, and 143 were on municipal officers.



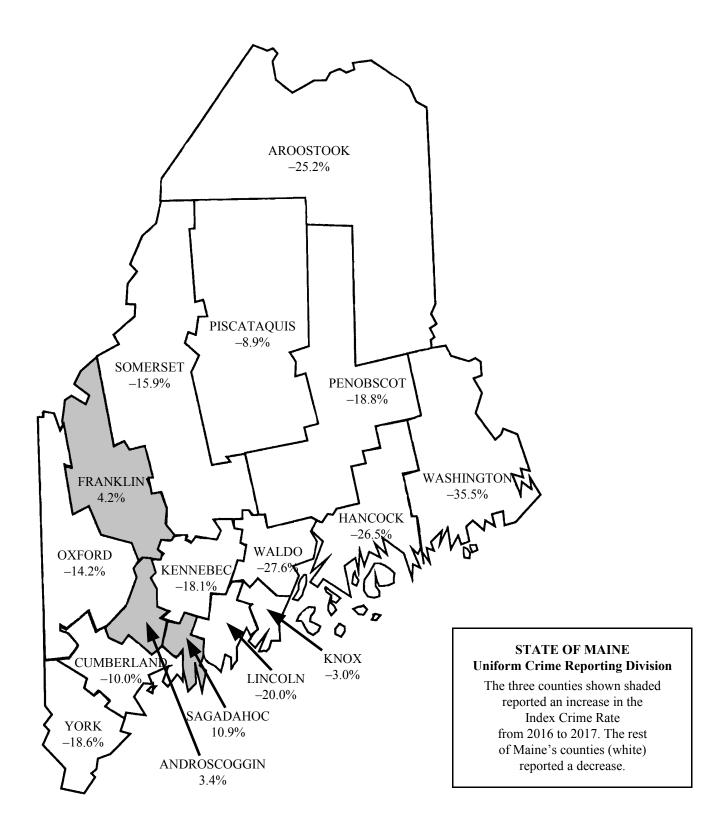
	Assa	aults or	Officers	2017 Rate Per
County	2016	2017	% Change	100 Officers
Androscoggin	12	8	-33.3%	4.4
Aroostook	3	10	233.3%	11.4
Cumberland	27	49	81.5%	9.5
Franklin	2	2		3.6
Hancock				
Kennebec	31	30	-3.2%	18.4
Knox				
Lincoln	4	3	-25.0%	6.7
Oxford	5	1	-80.0%	1.4
Penobscot	20	12	-40.0%	5.5
Piscataquis				
Sagadahoc	4	9	125.0%	16.1
Somerset	7	4	-42.9%	8.0
Waldo				
Washington	4	1	-75.0%	3.3
York	30	33	10.0%	10.1
Fire Marshal				
MDEA				
State Police		8	100.0%	2.4
Totals	149	170	14.1%	7.4



Assaults on Officers by County

	<i>Of</i>	ficer	Assaı	ilts b	y Circ	cumst	ances	s — 2	2017				
		Г	Type of	Weapo	n]	Type of	Assign	ment			
			nent	Sn		-)fficer icle	Detect Spec. A		Ot	her	
	Total Assaults	Firearm	Knife or Other Cutting Instrument	Other Dangerous Weapon	Hands, Fists, Feet, etc.	Two-Officer Vehicle	Alone	Assisted	Alone	Assisted	Alone	Assisted	Police Assault Cleared
Type of Activity	(A)	(B)	(C)	(D)	(E)	(F)	(G)	(H)	(I)	(J)	(K)	(L)	(M)
 Responding to disturbance calls, domestic 	65	2		2	61	3	28	25	1	2	1	5	63
1b. Responding to disturbance calls, all other					_				_				
2. Burglaries in progress or pursuing burglary suspects	8			1	7		6	2					8
3. Robberies in progress or pursuing robbery suspects													
4. Attempting other arrests	14			1	13	3	4	6		1			13
5. Civil disorder (riot, mass disobedience)	4		_	_	4	_	_	2	1	_	1	_	4
6. Handling, transport- ing, custody of prisoners	16			2	14		4	10	_		1	1	15
7. Investigating suspicious persons		7							2				
or circumstances 8. Ambush —	18	7		2	9		10	5	2		1		18
no warning 9. Mentally deranged	6				6		1	3		1		1	6
10. Traffic pursuits and stops	14			1	13	1	7	6					14
11. All other	25			1	24	-	3	16	1		2	3	22
1111111000000000000000000000000000000	170	9		10	151	7	63	75	5	4	6	10	163
13. Number with personal injury	41		_	3	38						-		
14. Number without personal injury	129	9		7	113								
15. Time of assaults A.M.	30	13	2	4	8	7							
A.M. P.M.	16	$\begin{array}{r} 13 \\ 14 \\ 00 2 \end{array}$	17	15	15								

COUNTY CRIME ANALYSIS



Androscoggin Cour	nty						Janu	ary-	Dec	ember	2017
	Estimated Population	Crime In Rate X	Rape	Robbery	Aggravated Assault	Burglary	Larceny	M/V Theft	Arson	Total Index Crimes	Clearance Rate
Androscoggin SO	28,608	5.17 —	8	2	2	32	95	8	1	148	41.2
Auburn	22,931	33.23 —	14	10	23	55	645	11	4	762	50.7
Lewiston	36,067	24.34 —	20	30	43	164	579	42		878	25.2
Livermore Falls	3,104	22.55 —	1	1	2	13	51	2		70	14.3
Lisbon	8,820	14.29 —	6	1	1	19	93	6	_	126	32.5
Mechanic Falls	2,986	10.72 —	1			7	20	4		32	21.9
Sabattus	5,038	7.94 —	2		3	14	21		_	40	55.0
Androscoggin County Total	s 107,554	19.12 —	52	44	74	304	1,504	73	5	2,056	36.4
Total Urban Areas	78,946	24.17 —	44	42	72	272	1,409	65	4	1,908	36.0
Total Rural Areas	28,608	5.17 —	8	2	2	32	95	8	1	148	41.2

Aroostook County							Janu	ary-	Dec	ember	2017
Contributing Agency	Estimated Population	Crime Rate W	Rape	Robbery	Aggravated Assault	Burglary	Larceny	M/V Theft	Arson	Total Index Crimes	Clearance Rate
Aroostook SO	27,115	2.25 —	_	1	5	17	36	2	_	61	42.6
Caribou	7,666	14.61 1		3	3	16	84	5		112	45.5
Fort Fairfield	3,294	10.02 —	1	1	4	9	17		1	33	78.8
Fort Kent	3,900	8.46 —			_	6	25	2	—	33	78.8
Houlton	5,781	28.20 —	6		30	19	101	6	1	163	58.9
Madawaska	3,760	5.05 —			_	3	16		—	19	36.8
Presque Isle	9,016	25.07 —	13		21	21	167	4	—	226	48.7
Van Buren	2,068	7.25 —				1	13	1		15	20.0
Ashland	1,217	9.86 —				5	4	3		12	50.0
Limestone	2,165	6.93 —				5	9	1		15	13.3
Washburn	1,558	1.28 —				1	1			2	100.0
Aroostook County Totals	67,540	10.23 1	20	5	63	103	473	24	2	691	51.4
Total Urban Areas	40,425	15.58 1	20	4	58	86	437	22	2	630	52.2
Total Rural Areas	27,115	2.25 —		1	5	17	36	2		61	42.6

Cumberland Count	ty						Janu	ary-	Dec	ember	2017
Contributing Agency	Estimated Population	Crime In Rate W	Rape	Robbery	Aggravated Assault	Burglary	Larceny	M/V Theft	Arson	Total Index Crimes	Clearance Rate
Cumberland SO	54,555	8.80 —	3	3	17	145	289	23	_	480	34.2
Brunswick	20,711	16.66 —	11	4	14	50	254	10	2	345	36.2
Cape Elizabeth	9,383	4.48 —			1	9	31	1		42	11.9
Falmouth	12,260	10.28 —	2		2	23	97	2		126	53.2
Gorham	17,554	6.89 —	—	1	10	13	93	4		121	33.1
Portland	67,079	29.32 2	48	55	81	166	1,504	97	14	1,967	24.3
South Portland	25,679	24.69 —	4	13	39	78	481	19		634	29.3
Scarborough	20,215	15.34 —	5	2	1	20	274	8		310	45.5
Westbrook	18,560	23.11 —	15	4	15	41	344	10		429	42.2
Bridgton	5,414	20.13 —	3	1		34	67	4		109	73.4
Cumberland	7,956	3.02 —				5	18	1		24	20.8
Freeport	8,520	18.66 —	2	2	5	12	137	1		159	57.9
Yarmouth	8,594	7.80 —	2		4	6	52	3		67	23.9
Windham	18,175	15.41 —	4	1	5	27	236	7		280	35.4
University of Southern Mai	ne —		1		1		21			23	13.0
Cumberland County Totals	294,655	17.36 2	100	86	195	629	3,898	190	16	5,116	32.9
Total Urban Areas	240,100	19.31 2	97	83	178	484	3,609	167	16	4,636	32.7
Total Rural Areas	54,555	8.80 —	3	3	17	145	289	23		480	34.2

Franklin County							Janu	ary-	Dec	ember	2017
Contributing Agency	Estimated Population	Crime n Rate X	Rape	Robbery	Aggravated Assault	Burglary	Larceny	M/V Theft	Arson	Total Index Crimes	Clearance Rate
Franklin SO	11,906	4.96 —	5	1	4	9	34	6	_	59	23.7
Farmington	7,548	18.95 —	5		7	9	117	5		143	30.1
Jay	4,628	11.88 1			8	8	37	1		55	40.0
Wilton	3,944	11.66 —	2		4	6	29	5		46	50.0
Rangeley	1,159	12.08 —			_	1	12	1		14	85.7
University of ME Farming	gton —		5			_	22			27	
Carrabassett Valley	781	42.25 —			_	2	27	4		33	18.2
Franklin County Totals	29,966	12.58 1	17	1	23	35	278	22		377	31.8
Total Urban Areas	18,060	17.61 1	12	_	19	26	244	16	_	318	33.3
Total Rural Areas	11,906	4.96 —	5	1	4	9	34	6	_	59	23.7

Hancock County							Janu	ary-	Dec	ember	2017
Contributing Agency	Estimated Population	Crime In Rate X	Rape	Robbery	Aggravated Assault	Burglary	Larceny	M/V Theft	Arson	Total Index Crimes	Clearance Rate
Hancock SO	32,249	4.06 —			4	32	92	3		131	56.5
Bar Harbor	5,422	15.49 —	1	1	3	7	66	6		84	48.8
Ellsworth	7,940	34.76 —			5	28	241	2	—	276	65.2
Bucksport	4,924	11.78 1			2	9	44	2		58	70.7
Southwest Harbor	1,780	12.36 —				3	19			22	40.9
Gouldsboro	1,750	5.71 —				3	7			10	40.0
Winter Harbor	515	0.00 —		_							_
Hancock County Totals	54,580	10.64 1	1	1	14	82	469	13		581	60.1
Total Urban Areas	22,331	20.15 1	1	1	10	50	377	10	_	450	61.1
Total Rural Areas	32,249	4.06 —			4	32	92	3		131	56.5

Kennebec County

January–December 2017

v								2			
Contributing Agency	Estimated Population	Crime In Rate M	Rape	Robbery	Aggravated Assault	Burglary	Larceny	M/V Theft	Arson	Total Index Crimes	Clearance Rate
Kennebec SO	50,860	3.60 —	5	1	18	41	103	15	_	183	36.6
Augusta	18,394	33.00 —	16	8	29	70	475	9		607	47.1
Gardiner	5,592	15.56 —			2	18	66	1		87	33.3
Hallowell	2,318	12.94 —	1			4	23	2		30	30.0
Waterville	16,522	43.70 —	8	9	13	64	616	12		722	38.6
Oakland	6,145	12.53 —	3	1	4	15	48	6		77	20.8
Monmouth	4,036	6.44 —			3	8	13	2		26	38.5
Winslow	7,534	13.54 —	5	1	4	12	76	4		102	24.5
Winthrop	5,950	11.26 —	-2	1	4	21	39	4		67	44.8
Capitol Police					2		6			8	37.5
Clinton	3,300	19.39 —	4	1	2	11	45	1		64	10.9
Kennebec County Totals	120,651	16.35 —	40	22	81	264	1,510	56		1,973	38.6
Total Urban Areas	69,791	25.65 —	35	21	63	223	1,407	41	_	1,790	38.8
Total Rural Areas	50,860	3.60 —	5	1	18	41	103	15		183	36.6

Knox County							Janu	ary-	Dec	ember	2017
Contributing Agency	Estimated Population	Crime n Rate M	Rape	Robbery	Aggravated Assault	Burglary	Larceny	M/V Theft	Arson	Total Index Crimes	Clearance Rate
Knox SO	21,704	8.48 —		2	14	23	134	11		184	33.7
Camden	4,833	6.21 —		_	1	4	25			30	40.0
Rockland	7,161	24.16 —	1		7	14	146	5		173	32.9
Thomaston	2,772	29.94 —	1			6	76			83	44.6
Rockport	3,389	4.13 —			1	3	10			14	57.1
Knox County Totals	39,859	12.14 —	2	2	23	50	391	16	_	484	36.4
Total Urban Areas	18,155	16.52 —	2		9	27	257	5		300	38.0
Total Rural Areas	21,704	8.48 —		2	14	23	134	11		184	33.7

Lincoln County							Janu	ary-	Dec	ember	2017
Contributing Agency	Estimated Population	Crime In Rate W	Rape	Robbery	Aggravated Assault	Burglary	Larceny	M/V Theft	Arson	Total Index Crimes	Clearance Rate
Lincoln SO	21,225	10.13 —	16	2	8	33	147	9	_	215	20.9
Boothbay Harbor	2,188	5.48 —	_	_	1	1	10		_	12	66.7
Damariscotta	2,166	30.01 —		_	1	5	59		_	65	50.8
Waldoboro	5,023	11.55 —	_	1	5	17	32	3		58	41.4
Wiscasset	3,680	7.07 1	_	—		8	16	1		26	38.5
Lincoln County Totals	34,282	10.97 1	16	3	15	64	264	13		376	31.9
Total Urban Areas	13,057	12.33 1		1	7	31	117	4		161	46.6
Total Rural Areas	21,225	10.13 —	16	2	8	33	147	9	—	215	20.9

Oxford County							Janu	ary	Dec	ember	2017
Contributing Agency	Estimated Population	Crime In Rate M	Rape	Robbery	Aggravated Assault	Burglary	Larceny	M/V Theft	Arson	Total Index Crimes	Clearance Rate
Oxford SO	29,104	10.55 —	15	2	11	73	186	20		307	43.0
Rumford	5,692	37.95 —	3	2	3	32	171	5		216	24.1
Dixfield	2,457	10.58 —	—			5	20	1	—	26	46.2
Mexico	2,584	64.63 —	3		4	24	136			167	15.6
Norway	4,902	16.32 —	2		3	8	65	2		80	58.8
Paris	5,119	16.60 —	4		2	13	52	14		85	37.6
Fryeburg	3,389	7.67 —	1		2	4	17	2		26	26.9
Oxford	4,037	31.71 —				7	119	2		128	36.7
Oxford County Totals	57,284	18.07 —	28	4	25	166	766	46		1,035	34.3
Total Urban Areas	28,180	25.83 —	13	2	14	93	580	26	_	728	30.6
Total Rural Areas	29,104	10.55 —	15	2	11	73	186	20		307	43.0

Penobscot County							Janu	ary_	Dec	ember	2017
Contributing Agency	Estimated Population	Crime In Rate X	Rape	Robbery	Aggravated Assault	Burglary	Larceny	M/V Theft	Arson	Total Index Crimes	Clearance Rate
Penobscot SO	60,832	4.72 —		1	3	84	181	18		287	25.8
Bangor	31,814	39.57 1	8	14	25	181	1,004	24	2	1,259	43.0
Brewer	9,048	29.84 —	—	2	6	7	248	7		270	61.1
Dexter	3,710	11.86 —			1	6	33	4		44	36.4
Lincoln	4,944	24.47 —	2		—	26	91	2		121	31.4
Old Town	7,466	10.72 —	3	2	4	9	61	1		80	35.0
Orono	11,400	7.72 —	5	2	2	13	59	7		88	50.0
Hampden	7,363	7.33 —	—			24	27	3		54	31.5
Millinocket	4,267	13.83 1	—		2	6	46	4		59	20.3
East Millinocket	2,943	12.91 —			1	4	33			38	36.8
Newport	3,224	17.68 —	1		1	4	47	4		57	54.4
Veazie	1,827	10.95 —	1			7	10	2		20	5.0
University of ME Orono			9		1	7	96	1	1	115	7.0
Holden	3,049	7.87 —			2	8	14			24	41.7
Penobscot County Totals	151,887	16.56 2	29	21	48	386	1,950	77	3	2,516	39.7
Total Urban Areas	91,055	24.48 2	29	20	45	302	1,769	59	3	2,229	41.5
Total Rural Areas	60,832	4.72 —		1	3	84	181	18		287	25.8

Piscataquis Count	<i>y</i>						Janu	ary-1	Dec	ember	2017
Contributing Agency	Estimated Population	Crime In Rate X	Rape	Robbery	Aggravated Assault	Burglary	Larceny	M/V Theft	Arson	Total Index Crimes	Clearance Rate
Piscataquis SO	8,890	6.30 —	1	_	2	14	35	4	_	56	35.7
Dover-Foxcroft	4,045	24.23 —	1		1	10	81	5		98	18.4
Milo	2,256	3.10 —				1	6			7	0.0
Greenville	1,585	10.09 —				2	13	1		16	31.3
Piscataquis County Tota	ls 16,776	10.55 —	2	_	3	27	135	10	_	177	24.3
Total Urban Areas	7,886	15.34 —	1	_	1	13	100	6	_	121	19.0
Total Rural Areas	8,890	6.30 —	1		2	14	35	4		56	35.7

Sagadahoc County	,						Janu	ary-	Dec	ember	2017
Contributing Agency	Estimated Population	Crime In Rate X	Rape	Robbery	Aggravated Assault	Burglary	Larceny	M/V Theft	Arson	Total Index Crimes	Clearance Rate
Sagadahoc SO	12,658	8.06 —	1	_	4	41	50	6	_	102	29.4
Bath	8,272	24.42 —	5	1	6	16	167	7		202	40.6
Topsham	8,790	15.02 —	_		2	21	104	5		132	28.0
Richmond	3,412	4.10 1	—		1	6	5	1	—	14	92.9
Phippsburg	2,246	10.24 —	_			5	16	2		23	34.8
Sagadahoc County Total	s 35,378	13.37 1	6	1	13	89	342	21		473	35.9
Total Urban Areas	22,720	16.33 1	5	1	9	48	292	15		371	37.7
Total Rural Areas	12,658	8.06 —	1	_	4	41	50	6		102	29.4

Somerset County							Janu	ary-	Dec	ember	2017
Contributing Agency	Estimated Population	Crime n Rate X	Rape	Robbery	Aggravated Assault	Burglary	Larceny	M/V Theft	Arson	Total Index Crimes	Clearance Rate
Somerset SO	31,946	12.24 —	13	1	13	95	245	24	_	391	37.1
Fairfield	6,560	23.93 —	1	1	3	25	120	7		157	16.6
Skowhegan	8,255	37.07 —	4	3	12	47	229	11		306	31.0
Pittsfield	4,076	11.29 —		1		7	36	2		46	60.9
Somerset County Totals	50,837	17.70 —	18	6	28	174	630	44	_	900	32.7
Total Urban Areas	18,891	26.94 —	5	5	15	79	385	20	_	509	29.3
Total Rural Areas	31,946	12.24 —	13	1	13	95	245	24		391	37.1

Waldo County							Janu	ary–	Dec	ember	2017
Contributing Agency	Estimated Population	Crime n Rate X	Rape	Robbery	Aggravated Assault	Burglary	Larceny	M/V Theft	Arson	Total Index Crimes	Clearance Rate
Waldo SO	29,719	5.72 —	4	1	8	39	113	5	_	170	51.2
Belfast	6,644	15.05 —		—	3	30	64	3		100	19.0
Searsport	2,638	14.40 —		—		9	20	9		38	28.9
Islesboro	565	17.70 —		—		1	8	1		10	0.0
Waldo County Totals	39,566	8.04 —	4	1	11	79	205	18		318	36.8
Total Urban Areas	9,847	15.03 —	_	_	3	40	92	13	_	148	20.3
Total Rural Areas	29,719	5.72 —	4	1	8	39	113	5		170	51.2

Washington Coun	ty						Janu	ary-1	Dec	ember	2017
Contributing Agency	Estimated Population	Crime n Rate X	Rape	Robbery	Aggravated Assault	Burglary	Larceny	M/V Theft	Arson	Total Index Crimes	Clearance Rate
Washington SO	22,334	5.37 —	1	4	2	42	65	6	_	120	30.0
Calais	2,940	28.91 —	1		4	11	68	1		85	30.6
Eastport	1,243	4.02 —				2	2	1		5	20.0
Machias	2,087	22.04 —	2		2	9	33			46	23.9
Baileyville	1,433	11.17 —	1		2	4	7	2		16	37.5
Milbridge	1,277	3.92 —			_	3	2			5	100.0
Washington County Tota	als 31,314	8.85 —	5	4	10	71	177	10		277	30.7
Total Urban Areas	8,980	17.48 —	4	_	8	29	112	4	_	157	31.2
Total Rural Areas	22,334	5.37 —	1	4	2	42	65	6		120	30.0

York County							Janu	ary-	Dec	ember	2017
Contributing Agency	Estimated Population	Crime In Rate W	Rape	Robbery	Aggravated Assault	Burglary	Larceny	M/V Theft	Arson	Total Index Crimes	Clearance Rate
York SO	49,868	5.78 —	4	5	14	78	180	7	_	288	33.0
Biddeford	21,378	37.09 —	12	12	49	73	632	15		793	40.4
Kittery	9,669	17.17 —	3	4	3	5	148	3		166	45.2
Old Orchard Beach	8,842	20.36 —	8	1	22	21	121	7		180	17.8
Saco	19,332	18.62 1	12	3	9	58	254	23		360	23.9
Sanford	20,963	29.29 —	19	8	21	69	483	12	2	614	23.9
Berwick	7,627	8.13 —	1		5	8	42	4	2	62	48.4
Eliot	6,481	3.86 —	2		6	1	14	2		25	44.0
Kennebunk	11,406	4.47 —	3		3	5	38	2		51	17.6
Kennebunkport	3,604	5.83 —		1		4	16			21	19.0
North Berwick	4,690	5.12 —	1	1	1	1	18	2		24	20.8
Ogunquit	922	36.88 —	1			3	30			34	8.8
South Berwick	7,469	4.82 —	1		2	8	21	1	3	36	19.4
Wells	10,287	8.55 —	1		3	19	62	3		88	15.9
York	13,018	11.83 —	2	_	7	40	100	5	_	154	14.9
Buxton	8,222	10.46 —	2	1	13	13	54	3		86	31.4
York County Totals	203,778	14.63 1	72	36	158	406	2,213	89	7	2,982	29.8
Total Urban Areas	153,910	17.50 1	68	31	144	328	2,033	82	7	2,694	29.4
Total Rural Areas	49,868	5.78 —	4	5	14	78	180	7	_	288	33.0

Statewide Agencie	S						Janu	ary-	Dec	ember	2017
Contributing Agency	Estimated Population	Crime In Rate M	Rape	Robbery	Aggravated Assault	Burglary	Larceny	M/V Theft	Arson	Total Index Crimes	Clearance Rate
Fire Marshal			_	_		2	2	_	102	106	48.1
MDEA						_	2			2	50.0
State Police		— 11	36	10	91	385	759	70	1	1,363	41.5
Statewide Agencies Total	ls —	- 11	36	10	91	387	763	70	103	1,471	42.0
Total Urban Areas Total Rural Areas		- $ 11$	36	10	91	387	763	70	103	1,471	42.0

			Å	State	e Tota	ıls						
Grand Total	1,335,907	16.32	21	448	247	875	3,316	15,968	792	136	21,803	36.1
Total Urban Areas	842,334	20.41	10	336	211	655	2,170	13,220	555	32	17,189	35.7
Total Rural Areas	493,573	9.35	11	112	36	220	1,146	2,748	237	104	4,614	37.9





PROGRAMMED CRIME PROFILES

Reprogramming of UCR-generated data was initiated in 1975 to provide maximum utilization of computer efficiency. In January of 1976 the new programs became operational. Chief benefactors of the new format are the contributors who make this comprehensive program possible by their outstanding support and cooperation.

On the following pages are sample printouts of generated data which are available monthly to every contributor. Quarterly printouts are mailed routinely to every reporting agency. The state total data has been selected as the sample for explanation in this publication. This sample is applicable monthly to every community submitting data through direct reporting to the UCR Division, the state police by the county and troop, the sheriff's departments, the county totals, state totals, and urban and rural breakdowns.

PRINTOUT 1

Printout number 1 consists of offense data submitted monthly on Part I, or index, crimes.

To the left of the vertical line are the cumulative figures on each index crime to date, and the projected crime rate per 1,000 population. The right-hand column reflects the cumulative crime-to-date comparison from the preceding year, and the percent change in all crime classifications, based on the comparison figures.

Totals for all reported offenses appear at the bottom of the printout, with distinctions being made between the total index crimes and total crimes reported (includes manslaughter by negligence, and non-aggravated assault). Law enforcement officers assault data for the accumulated total is included. The sample printout is for the month of December; however, any particular selected monthly printout will provide similar year-to-date data.

PRINTOUT 2

Printout number 2 consists of data on property stolen and recovered by property type and value. The printout includes data for the year to date and last year to date comparison figures. Recovery percentages are computed for each property type on all entries. Totals of each column, and a total with motor vehicle values removed, are included.

PRINTOUT 3

Printout number 3 is a breakdown of offense data reported on form number 1. It primarily identifies locations of crime occurrence in crimes of robbery and burglary, and expands data on larceny by the analysis of larceny types and location. This printout systematically records the values of property stolen during commission of the various types and methods of the criminal act. This particular printout records the year-to-date data and year-to-date totals from the previous year. The final column indicates percentage of change from the previous year in both the number of offenses and the value of stolen property by crime.

PRINTOUT 4

Printout number 4 relates to the clearance of particular offenses by the reporting agency. The form is divided into two areas: the year to date and last year to date for comparison purposes. It reflects the number of actual offenses, number of offenses cleared, percentage of offenses cleared, and the number of clearances involving only persons under 18 years of age.

PRINTOUT 5

Printout number 5 is intended to indicate to the police administrator on a month-to-month, year-to-year comparison any large variances in crime that require further analysis. The final column, showing change in a crime class, may signal needed change.

a a a a anna a an an a a a a a a a a a	Printout 1		es Known	to Police for	- Offenses Known to Police for December 2017	2	
	Offenses		Actual	Number	Projected		Percent
Classification of Offenses	Reported	Unfounded	Offenses	Cleared	Rate/1000	Last YTD	Change
Criminal Homicide							
A. Murder	29	∞	21	15	0.02	18	16.7%
B. Manslaughter*	 Fand	I.		5	0.00	-	
2. Rape, Total	484	36	448	165	0.34	383	17.0%
A. Rape	474	35	439	161	0.33	370.	18.6%
B. Attempts to Commit	10		6	۲	0.01	- 13 -	-30.8%
3. Robbery, Total	251	4	247	128	0.18	266	-7.1%
A. Firearm	57		56	33	0.04	59	-5.1%
B. Knife	31	, 	30	. 14	0.02	40	-25.0%
C. Other Weapon	30		30	15	0.02	34	-11.8%
D. Strong Arm	133	7	131	66	0.10	133	-1.5%
Assault — Aggravated, Total	892	17	875	111	0.65	1,002	-12.7%
A. Firearm	80	1	- 79	64	0.06	74	6.8%
B. Knife	148	7	141	107	0.11	160	-11.9%
C. Other Weapon	254	4	250	202	0.19	229	9.2%
D. Hands, Fist, Feet, etc.	410	5	405	338	0.30	539	-24.9%
5. Burglary, Total	3,418	102	3,316	833	2.48	3,991	-16.9%
A. Forcible Entry	1,507	26	1,481	410	1.11	1,712	-13.5%
B. Unlawful - No Force	1,706	-67	1,639	391	1.23	1,996	-17.9%
C. Attempt Forcible Entry	205	9	196	32	0.15	283	-30.7%
6. Larceny-Theft, Total	16,499	531	15,968	5,628	11.95	17,104	-6.6%
7. Motor Vehicle Theft, Total	841	49	792	339	0.59	775	2.2%
A. Autos	689	44	645	292	0.48	607	6.3%
B. Trucks and Buses	69	ŝ	64	23	0.05	68	-5.9%
C. Other Vehicles	83		83	24	0.06	100	-17.0%
Arson Total	136		136	60	0.10	209	-34.9%
Index Crimes Total	22,550	747	21,803	7,879	16.32	23,748	-8.2%
Index Crimes Less Arson	22,414	747	21,667	7,819	16.22	23,539	-8.0%
E. Other Assaults — Simple*	9,814	287	9,527	6,762		9,320	2.2%
Reported Offenses Total	32,365	1,034	31,331	14,643		33,069	-5.3%
Officers Villed as Accelled VTD			UL I			140	
			1 1 1 1			t -	

PROGRAMMED CRIME PROFILES

State Totals		This Year to Date			Last Year to Date	
-			Percent			Percent
Type of Property	Stolen	Recovered	Recovered	Stolen	Recovered	Recovered
Currency, etc.	\$3,808,052	\$253,519	6.7%	\$4,063,209	\$194,589	4.8%
Jewelry and					· · ·	
Precious Metals	\$1,434,795	\$96,802	6.7%	\$1,488,549	\$247,528	16.6%
Clothing and Furs	\$361,416	\$76,480	21.2%	\$288,319	\$85,002	29.5%
Locally Stolen				-		
Motor Vehicles	\$5,238,317	\$3,305,683	63.1%	\$5,050,313	\$2,924,891	57.9%
Office Equipment	\$393,004	\$66,957	17.0%	\$473,048	\$76,479	16.2%
Televisions, Radios,	•		-			
Cameras, etc.	\$373,112	\$39,011	10.5%	\$451,297	\$51,679	11.5%
Firearms	\$267,492	\$57,018	21.3%	\$288,669	\$61,220	21.2%
Household Goods	\$307,644	\$53,502	17.4%	\$290,397	\$23,627	8.1%
Consumable Goods	\$469,476	\$53,531	11.4%	\$362,323	\$38,259	10.6%
Livestock	\$17,338	\$659	3.8%	\$10,997	\$2,182	19.8%
Miscellaneous	\$4,713,574	\$816,144	17.3%	\$5,139,472	\$1,400,744	27.3%
Fotals	\$17,384,220	\$4,819,306	27.7%	S17,906,593	\$5,106,200	28.5%
Fotal Less Locally		-				
Stolen MVs	\$12,145,903	\$1,513,623	12.5%	\$12,856,280	\$2,181,309	17.0%

- PROGRAMMED CRIME PROFILES

State Totals Classification of Offenses		to Date			, ,		
	This Year to Date	10 1001	Last	Last Year to Date	Percent	Percent Change	
	Offenses	Value	Offenses	Value	Offenses	Value	
1. Murder and Non-Negligent Manslaughter, Total	21	-	18	\$23,000	16.7%	-100.0%	
2. Rape, Total	448	\$1	- 383		17.0%	100.0%	
3. Robbery, Total	247	\$297,744	266	\$170,713	-7.1%	74.4%	
A. Highway (Streets, Alleys, etc.)	59	\$25,196	67	\$9,422	-11.9%	167.4%	
B. Commercial House (except C, D & F)	39	\$106,882	46	\$58,320	-15.2%	83.3%	
C. Gas or Service Station	6	\$2,435	7	\$2,840	28.6%	-14.3%	
D. Convenience Store	29	\$3,731	23	\$5,134	26.1%	-27.3%	
E. Residence (anywhere on premises)	49	\$101,149	82	\$71,161	-40.2%	42.1%	
F. Bank	12	\$22,021	іс	\$6,936	140.0%	217.5%	<u>.</u>
G. Miscellaneous	50	\$36,330	36	\$16,900	38.9%	115.0%	
5. Burglary — Breaking & Entering, Total	3,316	\$3,194,490	3,991	\$4,309,318	-16.9%	-25.9%	
(1) Residence Night 6 p.m.–6 a.m.	829	\$740,780	746	\$630,612	11.1%	17.5%	
(2) Residence Day 6 a.m6 p.m.	1,248	\$1,023,870	1,624	\$1,861,383	-23.2%	-45.0%	
(3) Residence Unknown	403	\$434,049	622	\$673,472	-35.2%	-35.6%	
(1) Non-Residence Night 6 p.m.–6 a.m.	231	\$197,031	329	\$547,005	-29.8%	-64.0%	
(2) Non-Residence Day 6 a.m.–6 p.m.	472	\$715,870	448	\$319,071	5.4%	124.4%	
(3) Non-Residence Unknown	133	\$82,890	222	\$277,775	-40.1%	-70.2%	
6. Larceny Value, Total	15,968	\$8,538,521	17,104	\$8,545,583	-6.6%	-0.1%	
A. Over \$200	5,189	\$8,087,526	5,588	\$8,061,280	-7.1%	0.3%	•
B. \$50 to \$200	3,583	\$369,371	3,856	\$396,138	-7.1%	-6.8%	
C. Under \$50	7,196	\$81,624	7,660	\$88,165	-6.1%	-7.4%	
7. Motor Vehicle Theft, incl. Joy Rides, Total	792	\$5,353,464	775	\$4,857,979	2.2%	10.2%	
Grand Total		\$17,384,220		\$17,906,593		-2.9%	
6x. Nature of Larcenies, Total	15,968	\$8,538,521	17,104	\$8,545,583	-6.6%	-0.1%	
A. Pocket-Picking	13	\$1,289	13	\$2,501		-48.5%	
B. Purse-Snatching	- 58	\$8,628	38	\$7,925	52.6%	8.9%	
C. Shoplifting	3,138	\$412,415	3,425	\$466,363	-8.4%	-11.6%	
D. From Motor Vehicles (except E)	2,444	\$898,382	2,720	\$1,258,335	-10.1%	-28.6%	***
E. Motor Vehicle Parts & Accessories	333	\$185,424	434	\$197,723	-23.3%	-6.2%	
F. Bicycles	538	\$150,562	567	\$178,608	-5.1%	-15.7%	
G. From Buildings (except C & H)	1,753	\$1,161,024	2,171	\$1,473,121	-19.3%	-21.2%	
H. From Any Coin-Operated Machine	27	\$4,171	23	\$6,969	17.4%	-40.1%	
I. All Other	7,664	\$5,716,626	7,713	\$4,954,038	-0.6%	15.4%	
7x. Total Locally Stolen Motor Vehicles Recovered	324		321		0.9%	•	
	221	·	229		-3.5%		
B. Stolen Locally, Recovered Other Jurisdictions	103		92		12.0%		
C. Stolen Out of Town, Recovered Locally	45		55		-18.2%		

PROGRAMMED CRIME PROFILES

			و		Thursday of ciculatics for recenter 401			
State Totals		This Yea	Year to Date			Last Year to Date	r to Date	
Classification of Offenses	Reported	Cleared	Rate	< 18	Reported	Cleared	Rate	< 18
1. Criminal Homicide								
A. Murder	21	15	71.4%	.	18	16	88.9%	7
B. Manslaughter*		7	200.0%		1	1	100.0%	
2. Rape, Total	448	165	36.8%	27	383	135	35.2%	20
A. Rape	439	161	36.7%	27	370	129	34.9%	20
B. Attempts to Commit	6	4	44.4%		13	6	46.2%	ĺ
3. Robbery, Total	247	128	51.8%	7	266	142	53.4%	9
A. Firearm	56	. 33	58.9%	1	59	29	49.2%	I
B. Knife	30	14	46.7%		40	25	62.5%	
C. Other Weapon	30	15	50.0%		34	20	58.8%	-
D. Strong Arm	131	66	50.4%	5	133	68	51.1%	9
4. Assault — Aggravated, Total	. 875	711	81.3%	33	1,002	781	77.9%	39
A. Firearm	79	64	81.0%	5	74	52	70.3%	4
B. Knife	141	107	75.9%	∞ ∞	160	112	70.0%	17
C. Other Weapon	250	202	80.8%	14	229	169	73.8%	8
D. Hands, Fists, Feet, etc.	405	. 338	83.5%	6	539	448	83.1%	10
5. Burglary, Total	3,316	. 833	25.1%	6	3,991	- 831	20.8%	89
A. Forcible Entry	1,481	410	27.7%	52	1,712	380	22.2%	48
B. Unlawful, No Force	1,639	391	23.9%	41	1,996	406	20.3%	36
C. Attempt Forcible Entry	196	. 32	16.3%	4	283	45	15.9%	5
6. Larceny-Theft, Total	15,968	5,628	35.2%	534	17,104	5,972	34.9%	546
7. Motor Vehicle Theft, Total	792	339	42.8%	34	775	282	36.4%	39
A. Autos	645	292	45.3%	27	607	223	36.7%	32
B. Trucks and Buses	64	23	35.9%	من	. 89	27	39.7%	4
C. Other Vehicles	83	24	28.9%	5	100	. 32	32.0%	ŝ
8. Arson, Total	136	60	44.1%	31	209	82	39.2%	22
Index Crimes Total	21,803	7,879	36.1%	763	23,748	8,241	34.7%	763
Index Crimes Less Arson	21,667	7,819	36.1%	732	23,539	8,159	34.7%	741
E. Other Assaults — Simple*	9,527	6,762	71.0%	650	9,320	6,703	71.9%	646
Danawad Affansas Tatal	100 10	01/11		677 F	32.000	21015	100 21	1 400

PROGRAMMED CRIME PROFILES -

			Printout 5	out >	-An	- Analysis of Index Urimes 12 Months	J IMUN	ex url	Mes 14	NOM ?	NS				
Total State		Jan.	Feb.	Mar.	Apr.	May	June	July	Aug.	Sep.	Oct.	Nov.	Dec.	6 GLY	YTD % Change
Murder	This Year		4		5		-	. S		5	. 2	1	ŝ	21	16.7%
Murder	Last Year	.2	.	5	Ļ	Ц	64	2	7		m			18	
Rape	This Year	30	31	37	30	50	47	. 37	- 39 -	39	49	31	28	448	17.0%
Rape	Last Year	31	27	28	32	34	26	31	47	30	34	33	30	383	
Robbery	This Year	15	21	23	16	18	22	26	25	20	24	19	18	247	-7.1%
Robbery	Last Year	23.	12	29	15	26	19	25	26	29	20	20	- 22	266	
Agg. Assault	This Year	73	57	69	53	80	74	- 26	. 73	78	76	73	72	875	-12.7%
Agg. Assault	Last Year	56	85	76	LL	93	75	108	96	84	89	78	85	1,002	
Burglary	This Year	239	184	184	226	317	350	355	355	331	314	272	189	3,316	-16.9%
Burglary	Last Year	296	282	289	297	335	309	394	437	370	349	364	269	3,991	÷
Larceny	This Year	1,176	877	1,061	1,178	1,387	1,594	1,656	1,598	1,549	1,483	1,267	1,142	15,968	-6.6%
Larceny	Last Year	1,183	1,022	1,237	1,327	1,495	1,486	1,736	1,798	1,591	1,594	1,385	1,250	17,104	
M/V Theft	This Year	59	51	- 58	58	68	19	86	. 62	70	68	. 63	58	792	2.2%
M/V Theft	Last Year	41	49	39	69	58	74	93	75	82	72	65	58	775	
Arson This	Year	4	9	15	6	10	11	15	16	15	14	14	7	136	-34.9%
Arson Last	Year	14	17	20	20	17	23	16	25	14	13	16	14	209	
Index Offenses This Year	This Year	1,597	1,231	1,447	1,572	1,930	2,178	2,289	2,168	2,104	2,030	1,740	1,517	21,803	-8.2%
Index Offenses Last Year	Last Year	1,646	1,494	1,720	1,838	2,059	2,014	2,405	2,506	2,201	2,174	1,962	1,729	23,748	
Percent Change	•	-3.0% -	3.0% -17.6% -15.9%		-14.5%	-6.3%	8.1%		-4.8% -13.5%	-4.4%	-6.6% -11.3%	-11.3%	-12.3%	-8.2%	

CLASSIFICATION OF OFFENSES

Uniformity in reporting under the Maine Uniform Crime Reporting System is based on the proper classification of offenses reported to or known by the police.

The adoption of the National System of Uniform Crime Reporting included the utilization of the offense classifications of that system. Law enforcement in this state has made accurate application of those classifications in the reports submitted to the Maine Uniform Crime Reporting System.

In view of the need for compatibility with the National System, "offenses" under the program are not distinguished by designation of "misdemeanors," "felonies," or violations of municipal ordinances.

The explanations of offense classifications may vary slightly from language used by those familiar with Maine state law. However, the major categories of offense classification remain the same between the national and state levels.

PART I OFFENSES

Offense data consists of information that has been extracted from reports of Part I crimes that have come to the attention of Maine law enforcement agencies. In general, Part I crimes are usually reported to law enforcement agencies. Part I crimes are comprised of the following offenses.

1. HOMICIDE

1a. Murder and Non-Negligent Manslaughter — The unlawful killing of a human being with malice aforethought.

General Rule — Any death due to a fight, quarrel, argument, assault or commission of a crime.

1b. Manslaughter by Negligence — The unlawful killing of a human being, by another, through gross negligence.

General Rule — The killing may result from the commission of an unlawful act or from a lawful act performed with gross negligence.

2. RAPE

- **2a. Rape** Penetration, no matter how slight, of the vagina or anus with any body part or object, or oral penetration by sex organ of another person, without the consent of the victim.
- **2b.** Attempts to Commit Rape Assaults or attempts to rape are classified as Attempts to Commit Rape.

3. ROBBERY

The felonious and forcible taking of the property of another, against his will, by violence or by putting him in fear. Includes all attempts.

3a. Gun — All robberies and attempted robberies involving the use of any type of firearm (revolvers, automatic pistols, shotguns, zip guns, rifles, pellet guns, etc.).

- **3b. Knife or Cutting Instrument** All robberies and attempted robberies involving the use of cutting or stabbing objects (knife, razor, hatchet, axe, scissors, glass, dagger, ice pick, etc.).
- **3c.** Other Dangerous Weapon All robberies or attempted robberies when any other object or thing is used as a weapon. (This includes clubs, bricks, jack handles, explosives, acid, etc.)
- **3d.** Strong Arm Hands, Fists, Feet, Etc. All robberies which include mugging and similar offenses where no weapon is used, but strong arm tactics are employed to deprive the victim of his property. This is limited to hands, arms, fists, feet, etc. As in armed robbery, includes all attempts.

4. ASSAULT

An assault is an attempt or offer, with unlawful force or violence, to do physical injury to another.

General Rule — All assaults will be classified in the following categories excluding assaults with intent to rob or rape.

- **4a. Gun** All assaults and attempted assaults involving the use of any type of firearm (revolvers, automatic pistols, shotguns, zip guns).
- **4b. Knife or Cutting Instrument** All assaults and attempted assaults involving the use of cutting or stabbing objects (knife, razor, hatchet, axe, scissors, glass, dagger, ice pick, etc.)
- **4c.** Other Dangerous Weapon All assaults or attempted assaults when any other object or thing is used as a weapon (clubs, bricks, jack handles, explosives, acid, poison, burning, and cases of attempted drowning, etc.).
- **4d. Hands, Fists, Feet, Etc.** Aggravated Assaults which are of an aggravated nature when hands, fists, feet, etc., are used. To be classified as aggravated assault, the attack must result in serious injury.

5. BURGLARY

Breaking and Entering — Unlawful entry or attempted forcible entry of any structure to commit a felony or larceny.

Note: For Uniform Crime Reporting purposes, the terms "Burglary" and "Breaking and Entering" are considered synonymous. All such offenses and attempts are scored as burglary. Do not score the larceny. Breaking and Entering of a motor vehicle is classified as a larceny for Uniform Crime Reporting purposes.

General Rule — Any unlawful entry or attempted forcible entry of any dwelling house, attached structure, public building, shop, office, factory, storehouse, apartment, house trailer (considered to be a permanent structure), warehouse, mill, barn, camp, other building, ship or railroad car.

5a. Forcible Entry — All offenses where force of any kind is used to enter unlawfully a locked structure, with intent to steal or commit a felony.

This includes entry by use of a master key, celluloid, or other device that leaves no outward mark but is used to open a lock. Concealment inside a building, followed by the breaking out of the structure, is also included.

- **5b.** Unlawful Entry No Force Any unlawful entry without any evidence of forcible entry.
- **5c.** Attempted Forcible Entry When determined that forcible entry has been attempted.

6. LARCENY-THEFT (Except Auto Theft)

The unlawful taking of the property of another with intent to deprive him of ownership.

General Rule — All larcenies and thefts resulting from pocket-picking, purse-snatching, shoplifting, larceny from auto, larceny of auto parts and accessories, theft of bicycles, larceny from buildings, and from coin-operated machines. Any theft that is not a robbery or the result of breaking and entering is included. Embezzlement, larceny by bailee, fraud or bad check cases are excluded.

7. MOTOR VEHICLE THEFT

The larceny or attempted larceny of a motor vehicle.

General Rule — This classification includes the theft or attempted theft of a motor vehicle which, for Uniform Crime Reporting designation, is described as a selfpropelled vehicle that runs on the surface of the land and not on rails. Excludes reported offenses where there is a lawful access to the vehicle, such as a family situation or unauthorized use by others with lawful access to the vehicle (chauffeur, employees, etc.). Includes "joy riding." Excluded from this category are airplanes, boats, farm equipment and heavy construction vehicles, which are scored in the larceny category.

8. ARSON

Includes all arrests for violations of state laws and municipal ordinances relating to arson and attempted arson.

The willful or malicious burning to defraud, a dwelling house, church, college, jail, meeting house, public building, or any building, ship or vessel, motor vehicle or aircraft, contents of buildings, personal property of another, goods or chattels, crops, trees, fences, gates, lumber, woods, bogs, marshes, meadows, etc., should be scored as arson.

HUMAN TRAFFICKING CLASSIFICATIONS

The FBI UCR program collects offense and arrest data regarding human trafficking as authorized by the William Wilberforce Trafficking Victims Protection Reauthorization Act of 2008. The act requires the FBI to collect human trafficking offense data as Part I violent crimes and to make distinctions between assisting or promoting prostitution, purchasing prostitution, and prostitution in Part II arrest data (see Part II offenses). To comply with the Wilberforce Act, the FBI UCR program created for the SRS two additional Part I offenses for which the UCR Program will collect offense and arrest data.

9. HUMAN TRAFFICKING — COMMERCIAL SEX ACTS

Definition: Inducing a person by force, fraud, or coercion to participate in commercial sex acts, or in which the person induced to perform such act(s) had not attained 18 years of age.

10. HUMAN TRAFFICKING — INVOLUNTARY SERVITUDE

Definition: The obtaining of a person(s) through recruitment, harboring, transportation, or provision, and subjecting such persons by force, fraud, or coercion into involuntary servitude, peonage, debt bondage, or slavery (not to include commercial sex acts).

PART II OFFENSES

The Maine Uniform Crime Reporting System requires information on persons arrested and charged by municipal, county and state agencies on a monthly basis. In compiling data for the monthly returns, the violations of municipal ordinances as well as state laws are to be included.

11. OTHER ASSAULTS

This class is comprised of all assaults and attempted assaults which are simple or minor in nature. These "Other Assaults" are also scored on ME UCR-1 under item 4e as an offense known to police. However, for the purpose of this return, arrests for non-aggravated assaults are scored in this class.

12. FORGERY AND COUNTERFEITING

Place in this class all offenses dealing with the making, altering, uttering or possessing, with intent to defraud, anything false in the semblance of that which is true.

Include:

- Altering or forging public or other records.
- Making, altering, forging or counterfeiting bills, notes, drafts, tickets, checks, credit cards, etc.
- Forging wills, deeds, bonds, seals, etc.
- Counterfeiting coins, plates, checks, etc.
- Possessing or uttering forged or counterfeited instruments.
- Signing the name of another or fictitious person with intent to defraud.
- All attempts to commit any of the above.

13. FRAUD

Fraudulent conversion and obtaining money or property by false pretense.

Include:

- Bad checks, except forgeries or counterfeiting.
- Leaving full-service gas station without paying attendant.
- Unauthorized withdrawal of money from an automatic teller machine.
- Failure to return rented VCRs or videotapes.

14. EMBEZZLEMENT

Misappropriation or misapplication of money or property entrusted to one's care, custody or control.

15. STOLEN PROPERTY: BUYING, RECEIVING, POSSESSING

Include in this class all offenses of buying, receiving, and possessing stolen property, as well as all attempts to commit any of these offenses.

16. VANDALISM

Vandalism consists of the willful or malicious destruction, injury, disfigurement or defacement of any public or private property, real or personal, without consent of the owner or person having custody or control by cutting, tearing, breaking, marking, painting, covering with filth, or any other such means as may be specified by local law. Count all arrests for the above, including attempts.

17. WEAPONS: CARRYING, POSSESSING

This class deals with violations of weapons laws such

- as:
 - Manufacture, sale or possession of deadly weapons.
 - Carrying deadly weapons.
 - Furnishing deadly weapons to minors.
 - Aliens possessing deadly weapons.
 - All attempts to commit the above.

18. PROSTITUTION AND COMMERCIAL VICE

Include in this class the sex offenses of a commercialized nature such as:

- Prostitution.
- Keeping a bawdy house, disorderly house or house of ill repute.
- Pandering, procuring, transporting or detaining women for immoral purposes.
- All attempts to commit the above.

19. SEX OFFENSES

(Except rape, prostitution, and commercialized vice.) Include offenses against chastity, common decency, morals, and the like.

- Adultery and fornication.
- Buggery.
- Incest.
- Indecent exposure.
- Sodomy.
- Statutory rape (no force).
- All attempts to commit any of the above.

20. DRUG ABUSE VIOLATIONS

Drug abuse violation arrests are requested on the basis of the narcotics used. Include all arrests for violations of state and local ordinances, specifically those relating to the unlawful possession, sale, use, growing, manufacturing and making of narcotic drugs. Make the following subdivisions of drug law arrests, keeping in mind to differentiate between sale/manufacturing and possession.

- Opium or cocaine and their derivatives: morphine, heroin, codeine.
- Marijuana.
- Synthetic narcotics, manufactured narcotics which can cause true drug addiction: Demerol, methadones.
- Dangerous non-narcotic drugs: barbiturates, benzedrine.

21. GAMBLING

All charges which relate to promoting, permitting or engaging in gambling. To provide a more refined collection of gambling arrests, the following breakdown should be furnished:

- Bookmaking (horse and sport books).
- Numbers and lottery.
- All other (include all attempts).

22. OFFENSES AGAINST FAMILY AND CHILDREN

Include here all charges of non-support and neglect of family and children.

- Desertion, abandonment, or non-support.
- Neglect or abuse of children.
- Non-payment of alimony.

Note: Do not count victims of these charges who are merely taken into custody for their own protection.

23. DRIVING UNDER THE INFLUENCE

This class is limited to the driving or operating of any vehicle while drunk or under the influence of liquor or narcotic drugs.

24. LIQUOR LAWS

With the exception of "Drunkenness" (Class 25) and "OUI" (Class 23), liquor law violations, state or local, are placed in this class. Do not include federal violations.

Include:

- Manufacturing, sale, transportation, furnishing, possessing, etc.
- Maintaining unlawful drinking places.
- Operating a still.
- Furnishing liquor to a minor.
- Illegal transportation of liquor.
- Possession of liquor by a minor.
- All attempts to commit any of the above.

25. DRUNKENNESS

Include in this class all offenses of drunkenness or intoxication, with the exception of "OUI" (Class 23).

Note: Although "Drunkenness" and/or "Intoxication" offenses have been removed from a criminal offense category by the Maine Legislature, the category remains in the Uniform Crime Reporting Part II offenses and is to be used administratively. Persons taken into custody and/or referred to alcohol rehabilitation or "De-Tox" centers should be scored in this category by age, sex and race.

26. DISORDERLY CONDUCT

Count in this class all disorderly persons arrested except those counted in classes 1 through 25.

27. VAGRANCY

Maine criminal code has eliminated this as a violation, therefore arrests should no longer be scored for this offense.

28. ALL OTHER OFFENSES

Include in this class every other state or local offense not included in classes 1 through 27.

- Admitting minors to improper places.
- Bigamy and polygamy.
- Blackmail and extortion.
- Bribery.
- Contempt of court.
- Discrimination, unfair competition.
- Kidnapping.
- Offenses contributing to juvenile delinquency (except as provided for in classes 1 through 26), such as employment of children in immoral vocations or practices, etc.
- Perjury and subornation of perjury.
- Possession, repair, manufacture, etc. of burglar's tools.
- Possession or sale of obscene literature, pictures, etc.
- Public nuisances.
- Riot and rout.
- Trespass.
- Unlawfully bringing contraband into prisons or hospitals.
- Unlawful use, possession, etc. of explosives.
- Violations of state regulatory laws and municipal ordinances.
- Service of warrants.
- All offenses not otherwise classified.
- All attempts to commit any of the above.

29. SUSPICION

Not reported in Maine.

30. CURFEW AND LOITERING LAWS

(Juveniles) Count all arrests made for violations of local curfew or loitering ordinances.

31. RUNAWAY (Juveniles)

For purposes of the UCR program, report in this category apprehensions for protective custody as defined by local statute. Arrest of runaways from one jurisdiction by another agency should be counted by the home jurisdiction. Do not include protective custody actions with respect to runaways taken for other jurisdictions.

CALCULATION OF RATES

The Uniform Crime Reporting program provides data for police executives to measure local problems. To facilitate this function, the local data must be converted into terms of rates and percentages. Simple formulas are presented which may assist in these computations.

CRIME RATES

One of the most meaningful crime statistics is the crime rate. This is the number of Part I offenses per 1,000 inhabitants. This rate can be calculated for any city, town or county.

To compute crime rates, divide the community population by 1,000 and divide the number of offenses in each class by that number. The answer is the number of offenses per 1,000 population and is the crime rate for that particular offense.

Example:

a. Population = 75,000.

b. Number of burglaries = 215. Divide 75,000 \div 1,000 = 75.0.

Divide $215 \div 75.0 = 2.87$.

The crime rate for burglary is 2.87 per 1,000 inhabitants. This same computation can be completed to give you arrest rates per 1,000 inhabitants.

CLEARANCE RATES

The percentage of crimes cleared is obtained by dividing the number of offenses cleared by the number of offenses known. This answer is then multiplied by 100.

Example:

a. Number of clearances in robbery = 38.

b. Number of total robberies = 72.

Divide $38 \div 72 = 0.528$.

Multiply $0.528 \times 100 = 52.8$. The clearance rate for robbery is 52.8%.

CRIME TREND DATA

Local agencies can compute crime trends for a given offense for their individual agency for a particular period of time.

Example:

a. Auto thefts in your jurisdiction for July through December last year were 21.

b. Auto thefts in your jurisdiction for July through December this year were 29.

Subtract 29 - 21 = 8. Notice that 8 is an increase over the past year.

Divide $8 \div 21 = 0.38$. Always divide the difference by the total in the earlier time period.

Multiply $0.38 \times 100 = 38.0$.

Your trend in auto theft is a 38.0% increase for the last six months of this year as compared to the last six months of last year.

POLICE EMPLOYEE DATA

Police employee rates are expressed as the number of employees per 1,000 inhabitants of your city or town. To compute this rate, divide your population by 1,000 and divide the number of employees in your department by this number.

Example:

a. Your jurisdiction's population = 75,000.

b. Your agency's number of employees = 102.

Divide $75,000 \div 1,000 = 75$.

Divide $102 \div 75 = 1.36$.

Your employee rate is 1.36 employees per 1,000 inhabitants.

AUTHORITY

The Maine Uniform Crime Reporting Act was passed by the Special Session of the 106th Legislature and was signed into law by the Honorable GOVERNOR KENNETH M. CURTIS on February 28, 1974.

AN ACT RELATING TO THE INSTALLATION OF A UNIFORM CRIME REPORTING SYSTEM.

Revised Statutes, Title 25, Section 1544, amended. Section 1544 of Title 25 is amended by adding the new paragraph at the end to read as follows:

It shall be the duty of all state, county and municipal law enforcement agencies, including those employees of the University of Maine appointed to act as policemen, to submit to the State Bureau of Identification uniform crime reports, to include such information as is necessary to establish a Criminal Justice Information System and to enable the supervisor to comply with section 1544. It shall be the duty of the Bureau to prescribe the form, general content, time and manner of submission of such uniform crime reports. The Bureau shall correlate the reports submitted to it and shall compile and submit to the Governor and Legislature annual reports based on such reports. A copy of such annual reports shall be furnished to all law enforcement agencies.

The Bureau shall establish a category for abuse by adults of family or household members and a category for crimes that manifest evidence of prejudice based on race, religion, sexual orientation, ethnicity, or disability that are supplementary to its other reported information. The Bureau shall prescribe the information to be submitted in the same manner as for all other categories of the uniform crime reports.