

STATE OF MAINE DEPARTMENT OF TRANSPORTATION 16 STATE HOUSE STATION AUGUSTA, MAINE 04333-0016

Bruce A. Van Note

June 5, 2025

Subject: UV Cured Pipe Liner

WIN: 023683.00 Location: Mexico Amendment No. 1

Dear Sir/Ms.:

The following questions have been received:

Question: Please provide estimated catch basin depths.

Response: 4ft, 6ft and 10ft basins

Question: Maps appear to be missing for some of the Roxbury Rd lines. Please provide if

available.

Response: See the attached maps

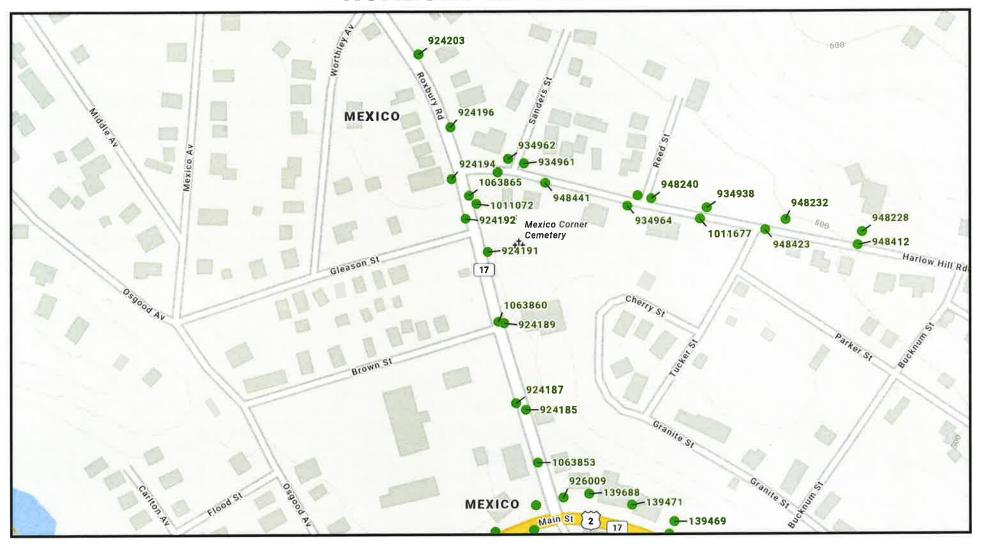
Consider these changes and information prior to submitting your bid on June 11, 2025.

Sincerely,

George M. A. Macdougall P.E. Contracts & Specifications Engineer

Jage Wachagell

ROXBURY RD BASINS



The Maine Department of Transportation provides this publication for information only. Reliance upon this information is at user risk. It is subject to revision and may be incomplete depending upon changing conditions. The Department assumes no liability if injunes or damages result from this information. This map is not intended to support emergency dispatch.

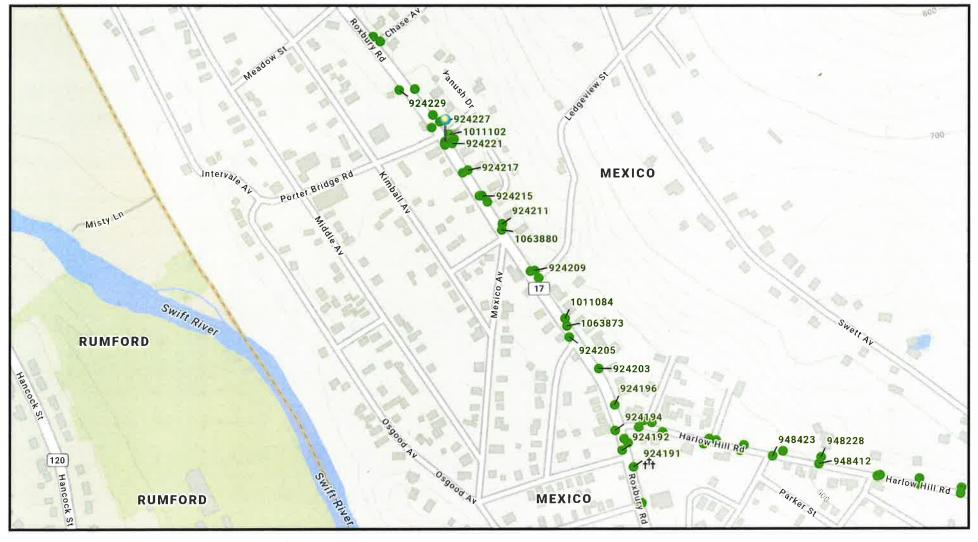
0.07 Miles 1 inch =0.05 miles

Date: 6/4/2025 Time: 12:22:34 PM

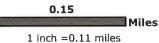
LEGEND

Guardrail — Route XY — Catch Basins ○ Off System Bridges - All ○ Closed ○ Proposed ○ Culverts - Large ○ On System ○ Off System □ In-Service ○ Closed ○ Proposed ○ Proposed ○ Network Type ○ On System ○ On System ○ Off System □ In-Service ○ Closed ○ Proposed ○ Proposed ○ Network Type ○ On System □ In-Service

ROXBURY RD BASINS



The Maine Department of Transportation provides this publication for information only Reliance upon this information is at user risk. It is subject to revision and may be incomplete depending upon changing conditions. The Department assumes no liability if injunes or damages result from this information. This map is not intended to support emergency dispatch.



Time: 12:16:49 PM

Date: 6/4/2025

LEGEND

