## STANDARD LEASE APPLICATION: NON-DISCHARGE

#### 1. APPLICANT CONTACT INFORMATION

÷.

Applicant	Robert	E. Breu	ver	
Contact Person	Robert Baner or Donna Bremer			
Address	140 Stanley Field Drive			
City	Deer Is	le ME.		
State, Zip	ME O	4627		
County	Hancock			
Telephone	1207-217	- 4659) 00	- (20-	-367-5100)
Email	Marsden	Rrewer	Ø (	vahoo. Com
Type of Application	Draft Ap	pplication		Final Application
Dates	Pre-Application Meeting 2-9-23	Draft Application Submitted: 6/1/2		Scoping Session:
Payment Type	Draft Application: Check (included	l) 🗆 Credit Card		plication: (included)

Note: The email address you list here will be the primary means by which we will contact you. Please provide an email address that is checked regularly. If you do not use email, please leave this blank.

### 2. PROPOSED LEASE SITE INFORMATION

Location of Proposed Lease Site				
Town	Deer Isle			
Waterbody	East Penobscot Bay			
General Description (e.g. south of B Island)	N W OF Sellers Rock			
	Lease Information			
Total acreage requested (100-acre maximum)	4			
Lease term requested (20-year maximum)	20			
Type of culture (check all that apply)	<ul> <li>Bottom (no gear)</li> <li>Suspended (gear in the water and/or on the bottom)</li> </ul>			
Is any portion of the proposed lease site above mean low water?	Yes No			

Note: If you selected yes, you need to complete the steps outlined in the section titled: "19. Landowner/Municipal Permission Requirements".

### 3. GROWING AREA DESIGNATION

Directions: Information for growing area designations can be found here:

https://www.maine.gov/dmr/shellfish-sanitation-management/closures/index.html

Growing Area Designation (e.g. WL):	EG.
Growing Area Section (e.g. "A1"):	(A)

Note: If you are proposing to grow molluscan shellfish in waters classified as anything other than open/approved, you will need to contact the Bureau of Public Health to discuss your plans at the following email: DMRPublicHealthDiv@maine.gov

#### 4. SPECIES INFORMATION

A. Please complete the table below and add additional rows as needed.

Name of species to be cultivated (include both common and scientific names):	Name and address of the source of seed stock or juveniles	Maximum number (or biomass) of organisms you anticipate on the site at any given time
<sup>1</sup> . Sca Scallop Placepecter Magellania	Robert Bewer 190 stanleyfield Dr. Deer Iste ME 04627 \$ (Wild seed Stock)	2 million
Placepecter Magellania <sup>2</sup> . Sugar Kelp Saicharing latissing	Natural Set on g scallop gear	> 1 Ton
3.		
4.		
5.		

**B**. Do you intend to possess, transport, or sell whole or roe-on scallops?  $\square$  Yes  $\square$  No

If you answered "yes" please contact the Bureau of Public Health to discuss your plans at the following email: <u>DMRPublicHealthDiv@maine.gov</u> We have discussed over Phys W/ Dav/2 MilleC and Khol and cliffer that scallops have Special Testing Countermative Note: If you are proposing to grow molluscan shellfish, this application also serves as your " written operational plan as required in the National Shellfish Sanitation Program (NSSP) Model Ordinance Chapter 2 and must be maintained in your files. If you wish to submit an operational plan separate from this application, please contact: <u>DMRPublicHealthDiv@maine.gov</u>

#### **5. VICINITY MAP**

Note: Please label as: 'Vicinity Map'.

**Directions:** Using a NOAA Chart or USGS topographic map, show the area within a minimum of one-half mile of the proposed lease site.

The map needs to display the following:

- The waters, shore lands, and lines of mean high and mean low water within the general area of the lease
- An arrow indicating true north
- A scale bar
- The approximate lease boundaries

#### 6. BOUNDARY DRAWING

Note: Please label as: 'Boundary Drawing'.

**Directions:** Depict the boundaries of the proposed lease site. Provide a drawing with all corners, directions, and distances labeled. Provide coordinates for each corner as follows:

Coordinate Description

Provide geographic coordinates for each corner of the lease site in latitude and longitude as accurately as possible (e.g., to the nearest second or fraction of a second). Identify the datum from the map, chart, or GPS unit used to develop these coordinates. The datum will be shown on the map or chart you are using. The Coordinate Description may be provided separately from the Boundary Drawing.

Vicinity Map + Boundry drawing DEN-SK2x NG comor 44-189284 -68:735439 /200 Sunset SPIRE 40 VE cornor 44-189269 -68735287 184 SE corner 44,177426 MSG 51, -68-737601 Sheep es 5W corner 44.177452 48 -68-737749 28-173 78 Sheephead Ledge SON 78 14 1/2 51 33,5 INIA 87 Smalls Cove 50 63 126 Sh 37 Jen Sh 246 F Robersrowit 110 86 100 (110) 74 Burner 45 77 138 31 (57)rocket Cove Sellers Rk 108 SOUL XXXX0V39W 76 -6<sup>0</sup> 36 108 18) 201 1 XEA rky RΛ 99 78 つつ =¥7 121 171 Chart 13302 Edition 25 10TAL 1723 pg 3 CNM 1623

# 7. SITE DEVELOPMENT

**Directions:** If your operations require the use of cages, nets, ropes, trays, or any object (structure) other than the organism to be grown directly on the bottom or buoys to mark the corners of the lease site, you must submit <u>gear drawings</u> and <u>maximum structure schematics</u> (information below). This section is intended to provide accurate plans depicting the physical structures to be placed in the proposed area. All dimensions need to be labeled with the appropriate units (i.e. 10ft, 10in). If you are proposing a bottom lease (no gear), please skip to question "F. Marking".

Note: You may embed the schematics within the document or attach them to the end of your application. If you attach the schematics, please label them according to the instructions provided below.

## A. Gear Information

**Directions:** Include a drawing of an individual piece of gear for each of the gear type(s) you plan to use. Include units referenced (i.e. 10in, 10ft, etc.).

- 1. <u>Gear Drawing:</u> Please include the following for each gear type that will hold organisms to be cultured (e.g. polar circles, marine algae longlines, oyster cages) and label as "Gear Drawing". This view must show the following:
  - Length, width, and height of each gear type.
- 2. <u>Gear Table</u>: List and describe each individual gear type that you will use in the table below. (e.g. polar circles, marine algae longline, oyster cages, moorings, mooring lines, buoys, etc.).

Maximum amount **Specific Gear** Time of year Dimensions Species that of this gear type gear will be Type will be that will be (e.g. deployed (e.g. soft mesh deployed on the site 16"x20"x2") grown using (e.g. Spring, bag) (i.e. 200 cages, 100 this gear Winter, etc.) lantern nets, etc.) type Nets ch ange Long 1000 Sca VODS Scallops Kelio year Round granite Bloch year Round

#### Traditional de la factoria

TAI Geor Drowing Spat Bang ' 30″ Lonter Net 6 14 " 20" Diameter

#### B. Maximum Structure and Mooring System Schematic

**Directions:** Include drawings of your maximum gear layout. Include units referenced (i.e. 10in, 10ft, etc.).

- 1. <u>Overhead View.</u> Please include the following and label as "Overhead View":
  - Maximum layout of gear, including moorings.
  - Length and width of project.
  - Approximate spacing between gear.
  - Lease boundaries and the location of proposed corner markers and any additional gear markers that would be present.
- 2. <u>Cross-Section View.</u> Please include the following and label as "Cross-Section View":
  - The sea bottom.
  - Profile of gear in cross-section as it will be deployed.
  - Label gear with dimensions and materials.
  - Show mooring gear with mooring type, scope, hardware, and line type and size.
  - Depth of gear in relation to the water's surface at mean low water and mean high water (if applicable).

**Note:** Please include an additional Cross Section View, depicting the elements listed above, if there will be seasonal changes to gear layout (i.e. over wintering).

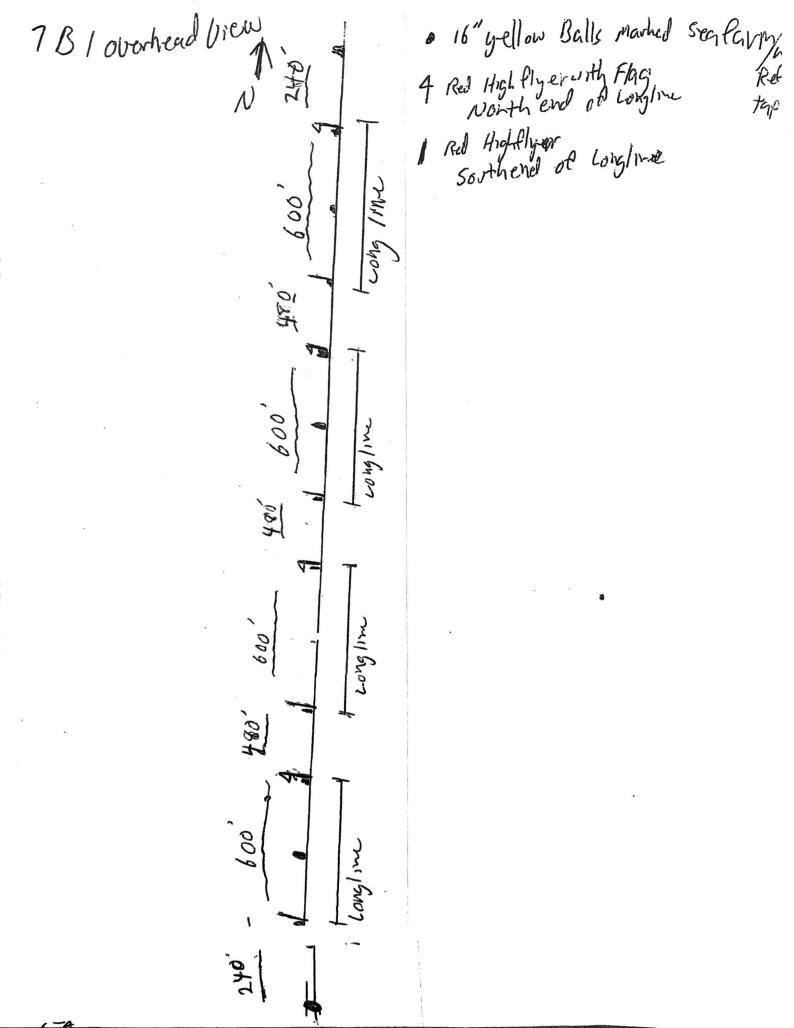
#### C. On-Site Support Structures

1. Describe structures such as barges, sheds, etc., to be located on-site. Provide a schematic and indicate the dimensions, including height above sea level, materials, etc.

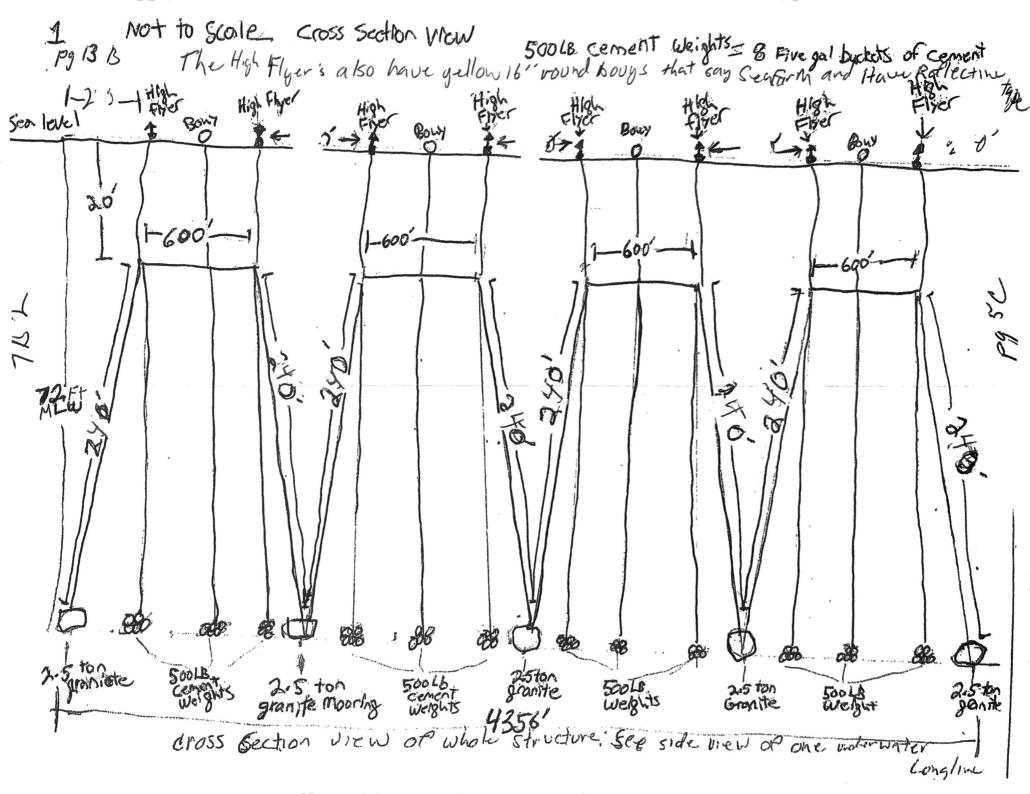
None

2. Describe the storage and use of oil, gasoline, or other hazardous materials on site. If petroleum products are to be stored on site, provide a spill prevention plan.

None



vor or one underwater longline VC 1990 500 62 1,00 Filler Sea Surface BOWY 20 240 Habers 16" balls 70465 IAA Per bali >00000 00000 0000 73 MLW 0 TENYES! 9-<del>93006086</del> Lantern Nets रंधते स् ८.६ 2/4 53' Callb ? spat Bogs X CONCINE Bottom Mud 500465 cement Wieghts



#### D. Gear Color

Provide the color of the gear and structures proposed to be used at the lease site. Structures on site gellow Balls that say sea Farm on them that Mark ands of the rease-and the moorings and ends and Peach Long Inc with a red High flyer with at Flag orth end of each Long I've gird a Red Hightlyer on the Lavour South end ottached to a yellow Marker boug on Each hightlyer E. Equipment Lavout

Provide schematic or photographic renderings of the generalized layout of the equipment as depicted from two vantage points on the water. Provide the locations of the two vantage points.

#### F. Marking

Will you be able to mark your site in accordance with DMR regulations, Chapter 2.80? In part, this requires marker buoys which clearly display the lease ID and the words SEA FARM to be located at each corner of the lease. Effective January 1, 2023, marker buoys need to be yellow and host reflective material.

Yes 🗶 No

If you answered no, explain why and suggest alternate markings.

This site is 40 wide and 4500 that a yellow Marker Bory on either end that Sea farm Pen-SR2 and have reflective Materia Note: If a lease is granted, you will also be required to mark the site in accordance with appropriate US Coast Guard Regulations. If you have questions about US Coast Guard Regulations contact 1st Coast Guard District, Aids to Navigation Office (617-223-3293) Be additional boys like the end boys spaced out along the liner We hold our gear at a depth of 20' below the surface at Low tide to allow Vessels to pass over our site without problem. This site is 40' wich and it would be hard not to have 2 yellow ballstangled up if set 40' apart.

East 1006 the from Line Equipment 49400 Ulew trom 4356 ft 16 gellow seq for m bouy
 High Flievs o al a fla a of the a lad a the

View From West 1000 From the Line

Both views are from the water as the Lines are over 1000' From any Land

6 t

\$

#### 8. PRODUCTION ACTIVITIES

Directions: If you are cultivating more than one species, you will need to provide the following information for each species. Please attach additional pages if needed.

A. Please explain your proposed seeding activities. What months will seeding occur and

We are not growing Scallops on Bottom so there is NO seeding.

B. Please explain your proposed tending/maintenance activities.

Going over the gear to remove Biotouling and Moung wets to our float to be emptied restoched, and what we don't sell will be brought hach to the Line to grow some More

C. How frequently will you visit the site for routine tending/maintenance (i.e. flipping cages, etc.)?

We will usite the site to take Nots on or At the Lines once or twice a work from April to Novembe and Imspect in the winter a couple of times por month

D. Describe the harvesting techniques you will use. If you plan on using a drag, please provide the dimensions.

Harvesting involves taking the Nets of the Longine and taking them to our workfloat where domping the scallops out of the Nets. We cook the Nets the scallops out of the Nets. We cook the Nets in our pot water barreland wash them in Net washes The scallops are then put through a scallop washer and grad of for size and then the stoched into Nets for selling. The Float is i washes in shelted waters worth of sand Island and east of protsh. Tisland, crowing area EC section A scallops are then

E. How often will you be at the site during harvesting periods? We will be on the site Once a week sometimes twice for a couple of hours to take Nets off the Live and and put product in Jean Nets back on the Live And to and from the lines in tanks to Minamile stress on the sallows **F.** Will gear be on the site year-round?  $\boxed{1}$  Yes  $\boxed{1}$  No G. Describe any overwintering or "off season" plans for the site. For example, will you remove gear from the site and/or deploy gear in different areas within the proposed site? Please include where gear or product will be located if removed from the site. there will be NO changes in the grav configuration during the year. H. Please provide details on any predator control techniques you plan to employ. We haven't had Problems with Predators in the Last 6 years

I. Suspended culture gear can attract birds that roost on the gear and defecate, potentially creating a pollution source impacting shellfish held within the gear. In order to comply with the National Shellfish Sanitation Program (NSSP) Model Ordinance (MO), DMR is requiring that applications for the suspended culture of shellfish include a description of mitigation or deterrent measures to minimize the potential pollution impacts of birds at the proposed site. If appropriate, include sketches or photos that clearly depict those measures put into practice.

Examples may include:

- Submerging suspended gear and associated product at a depth sufficient to deter roosting for two weeks before harvest
- Attaching physical deterrents (i.e. zip ties) to gear
- The site is proposed for the culture of seed only
- The site is proposed for the culture of adductor-only scallops (i.e. no other shellfish species would be grown on the site)
- Proposed gear would always be suspended below the surface of the water at a depth sufficient to deter roosting (i.e. as is common for scallop lantern nets)

The nets are 20 ft below Surface at low water 36 feet below Surface of high water. No birds ever roostry.

#### 9. NOISE AND LIGHT

*Directions:* If a question does not pertain to your proposed operations, please write "**not** applicable" or "N/A".

A. What type of boats will be used on the site? When and how often will these vessels be on the site? O 38' NOVI boot. It will be there to pick up or deploy nets. "A Novi boot is a canadian boat"

**B.** What type of powered equipment (e.g. generator, power washer, grading equipment, barges, etc.) will be used on the site? When and how often will the equipment be used?

A side from the deside engine that powers the 38 Boat there will be no powered equipment used on the the site This site is in exposed waters so there will not Be any Finats Located on site.

**C.** Specify how you intend to reduce noise levels from the boats and other powered equipment.

The vessel has a multifler and the phydrolics are only running at and an ide.

D. Provide the number, type (whether fixtures are shielded), wattage and location of lights, other than those used for navigation or marking, that will be used at the proposed lease site.
 We will only be at the site alwing day/ight hours
 So Lights will not be used

i

E. Indicate under what circumstances you might work at your site beyond daylight hours.

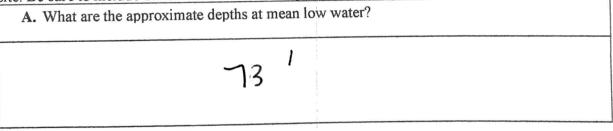
we have NO plans to work of the site Before daylight or after darh. It would be to easy to get in a mess rrying to work the line in the dark so we will not work on the site after dark

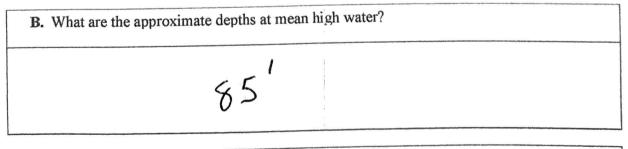
#### **10. CURRENT OPERATIONS**

*Directions:* If a question does not pertain to your proposed operations, please write "**not** applicable" or "N/A".

#### 11. ENVIRONMENTAL CHARACTERIZATION

*Directions*: Using your knowledge of the area, describe the environment of the proposed lease site. Be sure to include units of measurement in your answers (i.e. feet, cm/s).





C. Provide the approximate current speed and direction during the ebb and flow. No(th & Sonth 1.25 to 2 knots depending on the moon,

D. The following questions (D.1 through D.6) may be answered in writing or by submitting a video. If you plan to submit a video, please contact the Department prior to video collection.

1. What are the bottom characteristics (mud, sand, gravel, rock, ledge or some mix, etc.)?

Mud

2. Describe the bottom topography (flat, steep rough, etc.).

Flat

3. Describe marine organisms by species or common names. Based on your personal observations or other sources of information, are these species abundant, common, or rare?

low density of lobester of crab based on amount of sear in the area.

4. Are there shellfish beds or fish migration routes in the surrounding area? If so, please describe.

none that iAm otwore of.

5. Describe the presence and extent of submerged aquatic vegetation, i.e. eelgrass, within the proposed lease area. Please include the date of this observation along with the method of observation. If submerged aquatic vegetation is observed, please also describe the abundance below and sketch the limits of the beds in the vicinity map.

none observed on bottom machine.

6. Describe the general shoreline and upland characteristics (rocky shoreline, forested, A rochy shore line mostly Forested with a few residential homes bach from the shore residential, etc.) E. Is your proposed lease located within a Maine Department of Inland Fisheries and Wildlife designated Essential Habitat?

🗌 Yes 🕅 No

**Note:** The location of Essential Habitats in the State of Maine, along with information on how projects within these areas are reviewed, can be found here: <u>https://www.maine.gov/ifw/fish-wildlife/wildlife/endangered-threatened-species/essential-wildlife-habitat/index.html</u>

If a project is located within an Essential Habitat, applicants are strongly encouraged to contact the MDIFW Environmental Review Coordinator (John.Perry@maine.gov, phone: 207-287-5254) prior to application submission.

#### **12. EXISTING USES**

Describe the existing uses of the proposed area in questions A.1 through A.5 below. Please include the a) type b) time of year c) frequency and d) proximity to the lease site for each existing use. This area was chosen for its lach of commercial Fishing activity a Low Density Lobsterring. We have a good relation ship with the Lobster Fishermen and when a mistake is Made and we have a shart we will get a elegit and clear and Return to owners 2. Recreational Fishing None

3. Boating Activities (please also include the distance to any navigable channel(s) from your proposed site at low water) There is a boug Marking Sellers Roch but Nothing I would call a Navigable channel for a mile or More Some Sall and Recreational. The Lines are down 20'at Low water so the VESSels can go through our Lease without any problem. 4. Ingress and egress (i.e. coming and going) of shorefront property owners within 1,000 feet of the proposal (e.g. docks, moorings, landing boats on shore, etc.) Over 1000 feet From shore dochs or moorings 5. Other uses (kayaking, swimming, etc.) None

**B.** Are there private docks, moorings, or other access points within 1,000 feet of the proposed lease? If yes, please include approximate distance from the proposed lease.

**C.** Are there public beaches, parks, docking facilities or federally, state, or municipally conserved lands within 1,000 feet of the proposed lease site? If yes, please describe and include approximate distances from proposed lease.

NI

- **D.** Are there any Limited Purpose Aquaculture (LPA) licenses or aquaculture leases within 1,000 feet of your proposed lease site? If yes, please list their acronyms below.

Current and pending aquaculture leases and active LPA licenses may be found here: <u>https://www.maine.gov/dmr/aquaculture/leases/index.html</u>

Just 1 that will go away if applications once approved, marsben Brewer's 3 1 pais Brew 418, 518, 618

#### **13. EXCLUSIVE USE**

If your lease is granted, what activities would you request be excluded from occurring within the boundaries of the lease site? In your answer please address applicable commercial and recreational fishing, boating activities, and other activities you listed in the 'Existing Uses' section of this application.

Scallop dragging, lobester traps, we work w/ local for lobester men to resour isnes.

#### 14. RIPARIAN LANDOWNERS AND SITE ACCESS

- A. If your lease is within 1,000ft of shorefront land (which extends to mean low water or 1,650 ft. from shore, whichever is less, according to NOAA charts), the following supporting documents are required:
  - 1. A <u>labeled</u> copy of a tax map(s) depicting the location of the proposed lease site and including the following elements:
    - Label the map "Tax Map: Town of (name of town)."
    - Legible scale
    - Tax lot numbers clearly displayed
    - The boundaries of the proposed lease
  - 2. Please use the <u>Riparian Landowner List</u> (included on the next page) to list the name and address of every shorefront landowner within 1,000ft of the proposed lease site. Have the tax collector or clerk of the municipality certify the list. Refer to the riparian determination guidance document to ensure all riparian landowners are included: <u>https://www.maine.gov/dmr/aquaculture/forms/documents/RiparianDetermination.pdf</u>

<u>Note:</u> When the application and riparian list are both ready to be submitted, you may choose to email a copy of the riparian list and proposed lease coordinates to <u>DMRAquaculture@maine.gov</u> for staff to verify that all required parcels are included on the list *before* having it certified by the municipality. DMR will not verify a riparian list multiple times, so please ensure there will be no additional changes to the application before emailing the riparian list for verification.

3. If any portion of the site is intertidal, you need to complete the steps outlined in the section titled: "19. Landowner/Municipal Permission Requirements".

B. Will your access to the lease area be across riparian land?
Yes No

Note: If you selected yes, you will need to complete the landowner permission requirements included in "19. Landowner/Municipal Permission Requirements" of this application.

C. How will you access the proposed site? Pier in Stanmaton from The Commercicial Fish

D. How will your proposed activities affect riparian ingress and egress? It will not affect (iparian ingless and egreg

#### **RIPARIAN LANDOWNER LIST**

#### \*THIS LIST MUST BE CERTIFIED\*

On this list, please show the current landowners' names and mailing addresses as listed in the municipal tax records for all riparian shorefront parcels within 1,000 feet of the proposed lease site along with the map and lot number for each parcel. It is the applicant's responsibility to assemble the information for the Town Clerk to certify. The Town Clerk <u>only</u> certifies that the information is correct according to the Town's records. Once you have completed the form, ask the Town Clerk to certification section below. If the parcels are within more than one municipality, provide a separate, certified riparian list for each municipality.

TOWN OF:	Deer	Isle	lease	is	over	000	+10M) WORC	-

MAP #	LOT #	Landowner name(s) and address(es)

Please use additional sheets if necessary and attach hereto.

#### **CERTIFICATION**

I, \_\_\_\_\_\_, Town Clerk for the Town of \_\_\_\_\_\_ certify that the names and addresses of the property owners listed above, as well as the map and lot numbers, are those listed in the records of this municipality and are current as of this date.

SIGNED: \_\_\_\_\_DATE: \_\_\_\_\_

#### **15. TECHNICAL CAPABILITY**

Provide information regarding professional expertise. Attaching resume or documentation of practical experience necessary to accomplish the proposed project would satisfy this requirement.

25 year experime w/ commercial fishing 6 year experimente w/ aquachiture growing scallops

#### **16. FINANCIAL CAPABILITY**

#### A. Financial Capability

Please submit a letter from a financial institution indicating the applicant has an account in good standing.

**Note:** Any financial information you submit with your application is part of the public record. Please exercise discretion when submitting financial information.

#### B. Cost Estimates

Please provide cost estimates of the proposed aquaculture activities.

\$11,000.00 Per line \$4 1/25



5/2/2023

To Whom it may Concern,

Robert Brewer has multiple accounts with us here at Camden National Bank in Stonington and they are all in good standing. Please feel free to call with any questions. 367-2201

Regards,

Sarah Larragee Xanal Larragee



#### **17. ESCROW ACCOUNT OR PERFORMANCE BOND**

Check the category that describes your operation:

Check Here	Lease Category	Amount of Required Escrow or Performance Bond
	No gear/structure, no discharge	\$500.00
	No gear/structure, discharge	\$500.00
	≤ 400 square feet of gear/structure, no discharge	\$1,500.00
V	>400 square feet of gear/structure, no discharge	\$5,000.00*
	Gear/Structure, discharge	\$25,000.00

1

\*DMR may increase the bond/escrow requirements for leases with more than 2,000 square feet of structure.

I, (printed name of applicant) Robert Breuce have read DMR Aquaculture Regulations Chapter 2.64(10) (D) and if this proposed lease is granted by DMR, I will either open an escrow account or obtain a performance bond, in the amount determined by the lease category.

oplicant Signature Note: Add title if signing on behalf of a corporate applicant.

ADDITIONAL APPLICANTS: Each applicant must sign this section indicating that they will open an escrow account or obtain a performance bond. Use the space below for additional persons listed on the application. You may attach additional pages, if necessary.

I, (printed name of applicant) Kober Brance have read DMR Aquaculture Regulations Chapter 2.64(10) (D) and if this proposed lease is granted by DMR, I will either open an escrow account or obtain a performance bond, in the amount determined by the lease category.

pplicant Signature Note: Add title if signing on behalf of a corporate applicant.

#### **18. APPLICANT SIGNATURE PAGE**

I hereby state that the information included in this application is true and correct. I have also read and understand the requirements of the Department's rules governing aquaculture and the application instructions pertaining to the standard lease process.

Printed name: Robert Brune

Title (*if corporate applicant*):

Signature: R R Date: 04-18-23

18 U.S.C. Section 1001 provides that: Whoever, in any manner within the jurisdiction of any department or agency of the United States knowingly and willfully falsifies, conceals, or covers up any trick, scheme, or disguises a material fact or makes any false, fictitious or fraudulent statements or representations or makes or uses any false writing or document knowing same to contain any false, fictitious or fraudulent statements or entry, shall be fined not more than \$10,000 or imprisoned not more than five years or both.

#### Note:

- All applicants must sign and date this page. Please use the space below, if additional signatures are required.
- Corporate applicants, please be sure to include the title(s) (i.e. President, Treasurer, etc.) of the individual(s) signing on the company's behalf.

#### **Additional Applicant:**

Printed name: Robert Brever

Title (*if corporate applicant*):

Signature: R \_ Date: 04-18-23

#### **19. LANDOWNER/MUNCIPAL PERMISSION REQUIREMENTS** (*if applicable*)

Directions: If any portion of the site is intertidal, you need to complete the steps outlined below.

#### Step I: Obtain written permission from all intertidal landowners.

Pursuant to DMR Regulations Chapter 2.10(3)(G) the Department requires *written permission of every owner of intertidal land in, on, or over which the activity will occur.* It is your responsibility to obtain written permission and include it with your application materials. Please note that the Department does not provide forms for landowner permission.

# Step II: Determine if the municipality where your site is located has a shellfish conservation program.

Pursuant to 12 MRSA §6072(3) In any municipality with a shellfish conservation program under section 6671, the Commissioner may not lease areas in the **intertidal zone** within the municipality without the consent of the municipal officers.

If the municipality where the proposed lease site is located has a shellfish conservation program, it is your responsibility to obtain consent for the proposed lease site from the municipal officers (i.e. the selectmen or councilors of the town, or the mayor and aldermen or councilors of a city.) Consent means a majority vote of the municipal officers as recorded in a public meeting.

It is your responsibility to contact the municipality and determine if they have a shellfish conservation program. Best practices would include discussing your plans with shellfish committee members, but <u>only the consent of municipal officers is required</u>.

Does the municipality, where the proposed site is located, have a shellfish conservation program? Yes No

If you answered yes, please attach documentation from a public meeting demonstrating that a majority of municipal officers have consented to your proposal.

Our Site is located a 1/2 mile Off shore and there is no clams there. We had a me pre aplication meeting with D.M.R representative and slectmen who had no concerns.