Received: 7.13.22 Revised: 9.8.22 Complete: 10.5.22

STANDARD LEASE APPLICATION: NON-DISCHARGE

1. APPLICANT CONTACT INFORMATION

Applicant	Carlton Yentsch			
Contact Person	Carlton Yentscl	1		
Address	P.O. Box 254			
City	West Boothbay	Harbor		
State, Zip	ME 04575			
County	Lincoln			
Telephone	207-380-2749			
Email	cryentsch@aol.com			
	☐ Draft Ap	plication	X	Final Application
Type of Application	[submitted before scoping session][submitted after scoping session]			
	Pre-Application Draft Application Scoping Session:			Scoping Session:
Dates	Meeting: 2/24/22	Submitted: 4/	4/22	6/22/22
	Draft Application	:	Final Ap	plication:
Payment Type	□Check (included)□Credit Card □Check (included)□Credit ((included)□Credit Card

2. PROPOSED LEASE SITE INFORMATION

	Location of Proposed Lease Site				
Town	Boothbay Harbor				
Waterbody	Bottle Cove				
General Description (e.g. south of B Island)	West of Samoset Road at 176 Samoset Road				
	Lease Information				
Total acreage requested	1.12 acres				
(100-acre maximum)					
Lease term requested	20 years				
(20-year maximum)					
	□ Bottom (no gear)				
Type of culture (check all that apply)	Suspended (gear in the water and/or on the bottom)				
Is any portion of the					
proposed lease site	☐ Yes ☒ No				
above mean low water?					

3. GROWING AREA DESIGNATION

Growing Area Designation (e.g. WL):	WN	
Growing Area Section (e.g. "A1"):	A (inset F)	

4. SPECIES INFORMATION

A. Please complete the table below and add additional rows as needed.

Name and address of the source of seed stock or juveniles	Maximum number (or biomass) of organisms you anticipate on the site at any given time
Muscongus Bay Hatchery 48 Ring Point Lane Edgecomb, ME 04556	300,000 oysters, 100,000 in each of three year classes
	the source of seed stock or juveniles Muscongus Bay Hatchery 48 Ring Point Lane

B . Do you intend to possess, transport, or sell whole or roe-on scallops?	□Yes	\boxtimes No	

5. VICINITY MAP

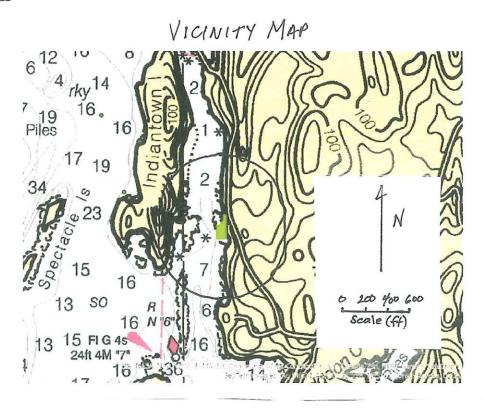


Figure 1: NOAA Chart #13293 showing the area within 1/2 mile of the proposed lease site. Lease site shown in green, 1000' distance shown by dark black oval.

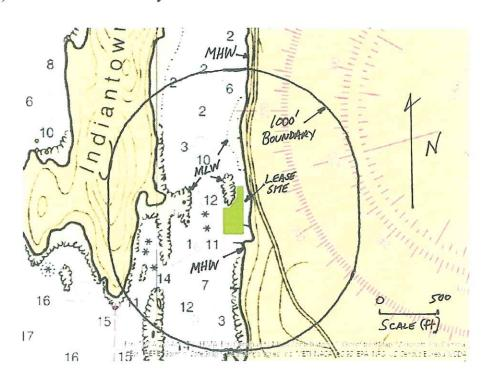


Figure 2: NOAA Chart #13296 showing lease site in green at higher magnification. Mean high and low water denoted by arrows, 1000' distance shown by black oval.

NORTH AMERICAN DATUM OF 1983 (WORLD GEODETIC SYSTEM 1984)

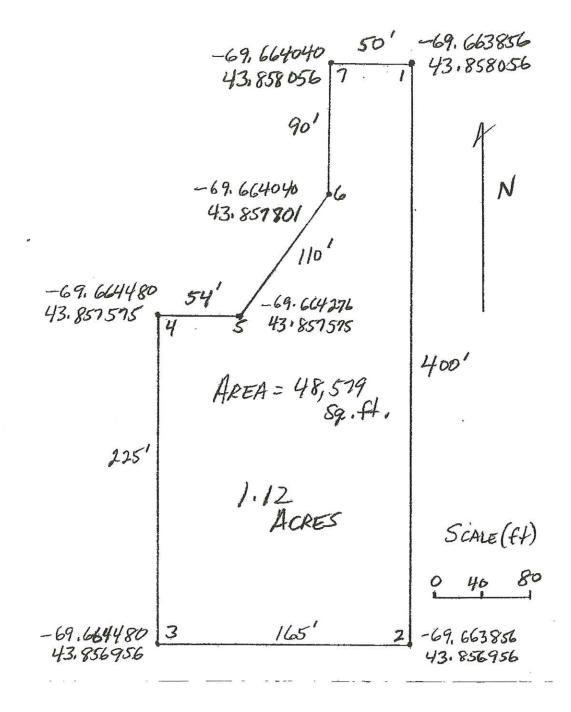


Figure 3: Boundary drawing. Coordinates taken from DMR Aquaculture Map, NOAA chart #13296. Distances and areas determined using the Web Map Tool.

7. SITE DEVELOPMENT

1. Gear Drawing:

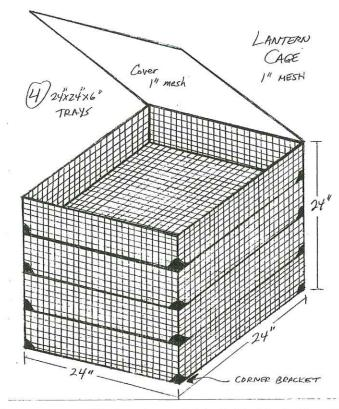


Figure 4a: Gear diagram of lantern cage with four trays. Material is 1" vinyl coated welded wire mesh.

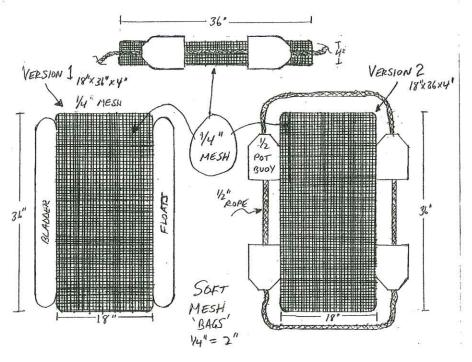


Figure 4b: Gear diagram of soft mesh bags for juvenile oysters. Material is 1/4" PVC mesh.

1. Gear Drawing:

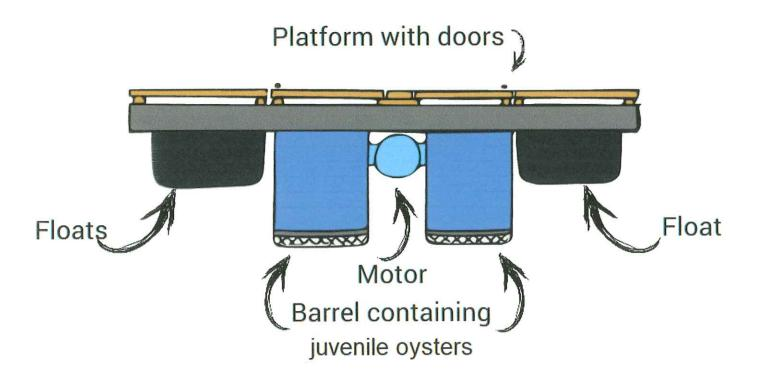


Figure 5: FLUPSY (FLoating UPwelling SYstem) upweller for juvenile growth acceleration. Platform size will be 10'x6'x3' deep and house 6 barrels.

2. Gear Table:

Specific Gear Type (e.g. soft mesh bag)	Dimensions (e.g. 16"x20"x2")	Time of year gear will be deployed (e.g. Spring, Winter, etc.)	Maximum amount of this gear type that will be deployed on the site (i.e. 200 cages, 100 lantern nets, etc.)	Species that will be grown using this gear type
Lantern cage	24"x24"x24"	Year-round	250 lantern cages	Crassostrea virginica
Soft mesh bag	18"x36"x4"	Year-round	150 soft mesh bags	Crassostrea virginica
Upweller	10'x6'x 3'	Spring and summer	one	oysters
Mooring anchor	14lb Danforth	various	12 Moorings	oysters
Mooring float	24" Norway	various	12 Moorings	oysters
chain and line	1/2"line 3/8"chain	various	12 Moorings	oysters
Taglines: surface	1/2"line 12"buoys 3/8" shackles	various	6 Taglines 30'-60'	oysters
Tagline floats	8" pot buoys	various	6 Taglines 30'-60'	oysters
Gear string rope	1/2" sinking line	various	8 - 1200' coils	oysters

1. Gear Drawing:

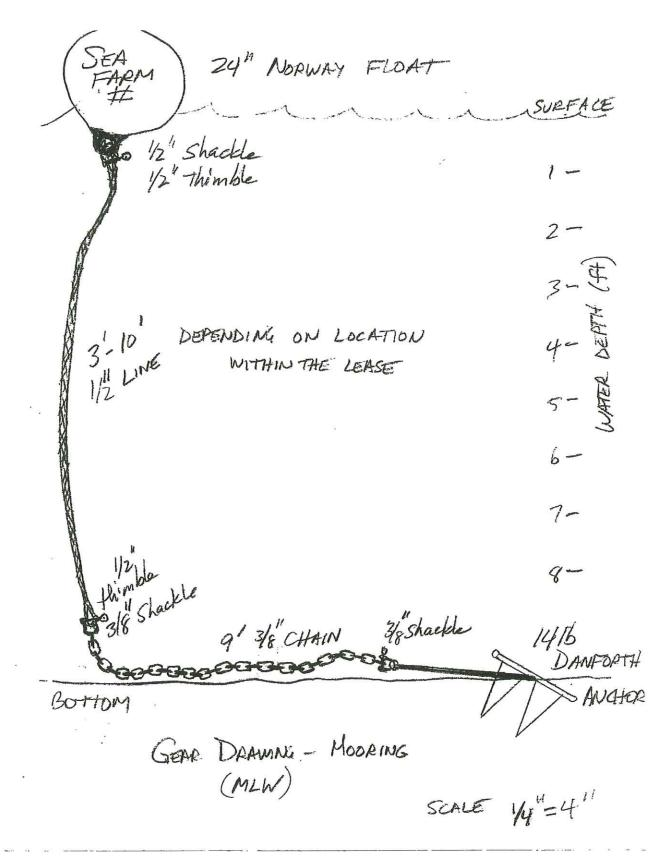


Figure 6: Gear drawing of mooring at Mean Low Water. Chain vertical at high tide.

1. Gear Drawing:

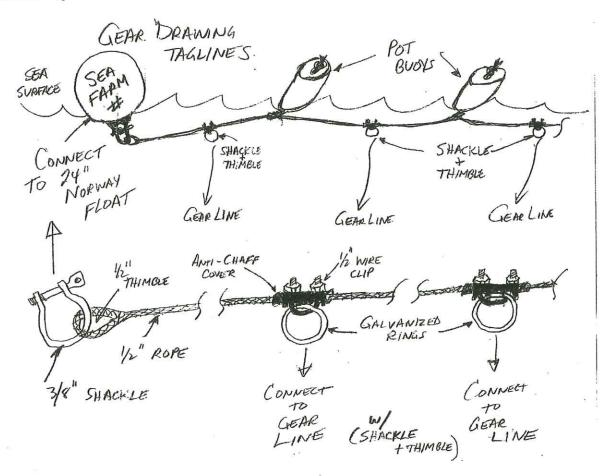


Figure 7: Tagline gear diagram. Mirror image at other end of tagline. Soft mesh bag taglines have 5 rings, lantern cage taglines have 10 rings. Anti-chafe material is 1/8" leather between wire clip and line.

1. Gear Drawing:



Figure 8: Pot buoy (5"x11") and 1/2" sink line diagram. Esterpro sink line has 5,000lb. break strength.

B. Maximum Structure and Mooring System Schematic

1. Overhead View - Summer

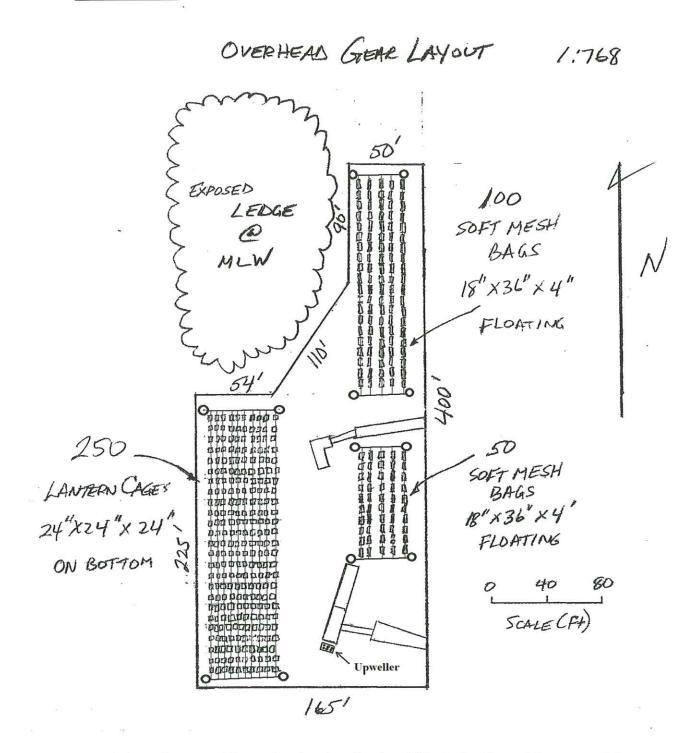


Figure 9: Overhead view of proposed lease site showing floating 1/4" vinyl soft mesh bags containing juvenile oysters from spring through fall in the eastern sections and 1" vinyl coated wire mesh lantern cages on the bottom in the deeper western section with mooring buoys and taglines. An upweller is located off the south end of the landing float of the southern dock.

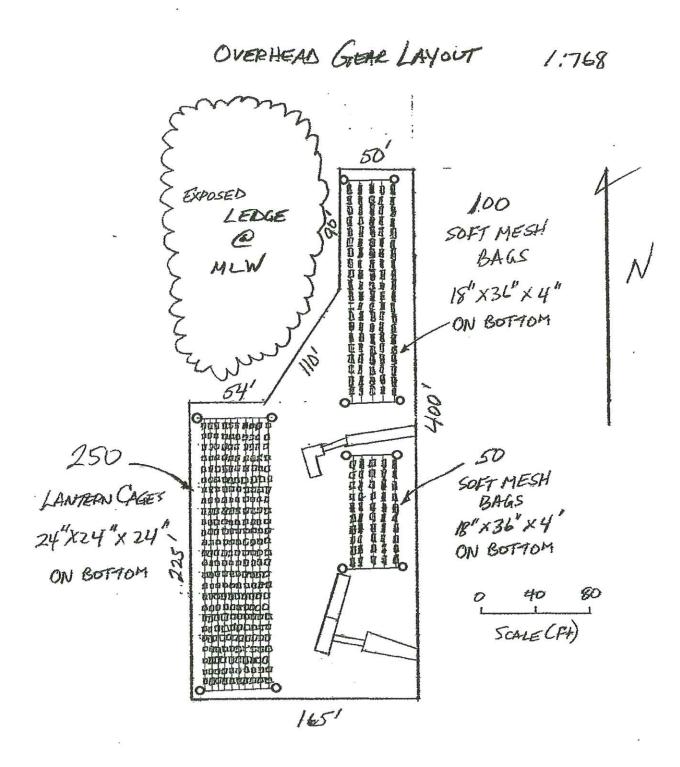


Figure 10: Overhead view of proposed lease site in winter. Upweller has been removed. Floats have been removed from soft mesh bags containing juvenile oysters and sunk on bottom.

2. Cross-Section View.

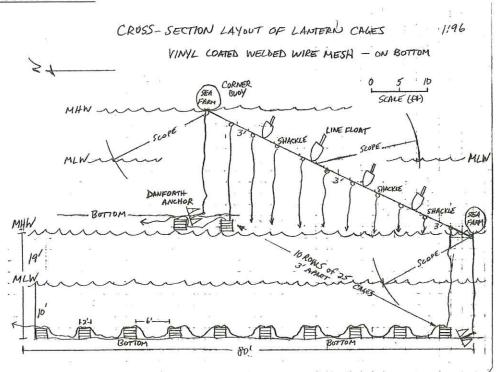


Figure 11: Cross-section view of lantern cages in deeper water along the western boundary of lease site. All ropes are 1/2" sinking line, including between corner floats (marked Sea Farm) and anchors with chain. Mirror image of gear deployment at opposite end of 10 rows of 25 cages per row.

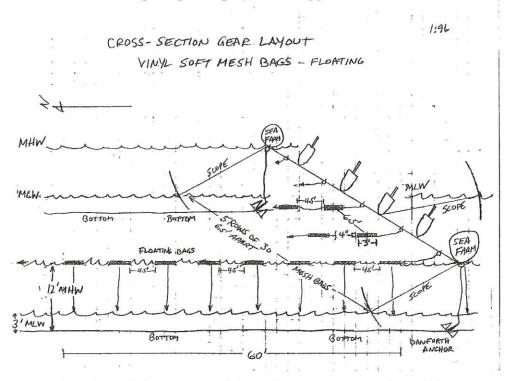


Figure 12: Cross-section view of vinyl soft mesh bags floating on the surface of the northern section of the lease. All lines are 1/2" sinking rope, including between corner floats (marked Sea Farm) and anchors with chains. Mirror image of gear deployment at opposite end of 5 rows of 20 bags. Identical arrangement of 5 rows of 10 bags per row will occupy the space between the docks.

C. On-Site Support Structures

1. Describe structures such as barges, sheds, etc., to be located on-site. Provide a schematic and indicate the dimensions, including height above sea level, materials, etc.

There are two docks located within the lease site at 176 Samoset Road, Boothbay Harbor, ME. All structures are constucted of wood. The southern dock owned by Carlton Yentsch consists of a 24'x60' loading area built on wood pilings with a 12'x18' bait shed (one story with dormer) in the northwest corner. A 12'x70' pier extends from the southwest corner into Bottle Cove with a 4'x36' ramp connecting to a 12'x30' landing float. A 12'x36' work float is attached to the north end of the landing float. The northern dock is owned by Colin Yentsch and will not be used for aquaculture operations.




Figure 13: Southern dock, ramp and floats with bait shed. White line indicates mean high water mark, structure 5' above mean high water. Due to perspective, neighbor's shed appears to be on this dock.

2. Describe the storage and use of oil, gasoline, or other hazardous materials on site. If petroleum products are to be stored on site, provide a spill prevention plan.

No gasoline, oil or hazardous materials will be stored on the lease site.

D. Gear Color

Provide the color of the gear and structures proposed to be used at the lease site.

Variously colored vinyl coated wire mesh, green, yellow, black or red. Black soft mesh bags.

E. Equipment Lavout

Provide schematic or photographic renderings of the generalized layout of the equipment as depicted from two vantage points on the water. Provide the locations of the two vantage points.




Figure 14: Conceptual diagram of 100 soft mesh bags (black lines) in the northern section of the lease site with buoy taglines at each end. View is looking north from the float of the northern dock.




Figure 15: Conceptual diagram of corner buoys and floats marking lantern cages on the bottom along the deeper offshore area of the lease as noted by the text window. Placement of fifty floating soft mesh bags also shown as black lines in the foreground. View is looking west. Length of outer float lines is 40', distance between lines is 205'. Corner buoys do not interfere with shallow channel. Length of inner float lines is 30', distance between lines is 100'.

F. Marking

Will you be able to mark your site in accordance with DMR regulations, Chapter 2.80? In part, this requires marker buoys which clearly display the lease ID and the words SEA FARM to be located at each corner of the lease. 区 Yes □ No
If you answered no, explain why and suggest alternate markings.
8. PRODUCTION ACTIVITIES
A. Please explain your proposed seeding activities. What months will seeding occur and how often will you be onsite to seed during this time.
Juvenile oysters as small as 4mm will be placed in an upweller located off the south end of the landing float of the southern dock within the lease in late spring. An upweller pumps water over the young oysters to increase their growth rate to as much as 1mm/day. Larger juveniles of 1/2" shell size will be placed in soft mesh bags in late June to early July. We will be on-site daily during this time.
B. Please explain your proposed tending/maintenance activities.
Lantern cages will be retrieved off the bottom. Cages and contents will be power washed on the work float using shore power, the contents culled for debris and dead oysters, returned to their cages and, then, to the bottom. Floating soft mesh bags will be power washed from the Whaler with a generator onboard, flipped over, and power washed again without removing the contents.
C. How frequently will you visit the site for routine tending/maintenance (i.e. flipping cages, etc.)?
Tending/maintenance activities will be performed daily, on weekdays, as necessary in order to clean the gear once every two to three weeks.
D. Describe the harvesting techniques you will use. If you plan on using a drag, please provide the dimensions.
Hand harvesting after cleaning and culling.
E. How often will you be at the site during harvesting periods?
Daily, weekdays, as necessary.
F. Will gear be on the site year-round? ✓ Yes No

G. Describe any overwintering or "off season" plans for the site. For example, will you remove gear from the site and/or deploy gear in different areas within the proposed site? Please include where gear or product will be located if removed from the site.

The upweller will be stored on the work float during the winter. Floats will be removed from soft mesh bags and the bags, with juvenile oysters inside, will be sunk to the bottom in their usual location in shallow water. The floats will be stored on the landing area of the southern dock. Larger oysters will be over-wintered in lantern cages in their usual location on the bottom in the deepest water along the western boundary of the lease site.

H. Please provide details on any predator control techniques you plan to employ.

None

I. Suspended culture gear can attract birds that roost on the gear and defecate, potentially creating a pollution source impacting shellfish held within the gear. In order to comply with the National Shellfish Sanitation Program (NSSP) Model Ordinance (MO), DMR is requiring that applications for the suspended culture of shellfish include a description of mitigation or deterrent measures to minimize the potential pollution impacts of birds at the proposed site. If appropriate, include sketches or photos that clearly depict those measures put into practice.

Lantern cages containing adult oysters will be kept on the bottom at all times. Floating soft mesh bags will contain only juvenile oysters. All oysters will be kept at a depth sufficient to deter roosting for at least two weeks before harvesting.

9. NOISE AND LIGHT

A. What type of boats will be used on the site? When and how often will these vessels be on the site?

Currently have a 13' Boston Whaler w/outboard. We have plans to get an 18' Carolina Skiff w/outboard. All boats will be kept on-site at the southern dock at all times.

B. What type of powered equipment (e.g. generator, power washer, grading equipment, barges, etc.) will be used on the site? When and how often will the equipment be used?

Outboard driven 13' Boston Whaler for gear tending/maintenance, up to 6 hrs/day weekdays Honda 1800W gas powered generator (noise level = 57dB at load), 2 hrs/day weekdays while floating bags are power washed from the boat

Heavy duty electric power washer (noise level = 65dB at 25'), up to 6 hrs/day weekdays, 2 hours washing floating bags with generator and 4 hours washing lantern cages using shore power Electric hoist on the work float for lifting lantern cages for cleaning, up to 6 hrs/day weekdays

C. Specify how you intend to reduce noise levels from the boats and other powered equipment.

Outboard will only be used for short intervals to retrieve up to 6 lantern cages at a time from the sea floor and transport to the work float for cleaning and, then, to replace the cages back to the sea floor. Also, to maneuver to the floating bag arrays to use the generator, power washer and overboard submersible sump pump to clean the soft bags in place, the outboard will not operate continuously. The power washer can be muted in an enclosure with the hose and handle extending from the enclosure if necessary. The generator can be muted under a cuddy cabin cover over the bow section of the boat that allows air circulation and heat dissipation. No concerns about noise of the proposed operations were raised by neighbors at the scoping session

D. Provide the number, type (whether fixtures are shielded), wattage and location of lights, other than those used for navigation or marking, that will be used at the proposed lease site.

None

E. Indicate under what circumstances you might work at your site beyond daylight hours.

None

10. CURRENT OPERATIONS

A. Describe your existing aquaculture operations, including the acronyms of all active leases and/or licenses.

Currently growing 10,000 American oysters from 1/2" seed annually at LPA YENT-1-11, LPA YENT-2-14 is inactive.

B. What are your plans for any existing leases and/or Limited Purpose Aquaculture (LPA) licenses if the lease is granted? Will any existing leases and/or LPA licenses be relinquished if the lease is granted? If so, please indicate which ones.

LPAs YENT-1-11 and CYEN-1-12 will be relinquished if this lease is granted. CYEN-1-12 is held by the applicant's brother Colin Yentsch who has agreed to relinquish it if this lease is granted, see attached letter.

11. ENVIRONMENTAL CHARACTERIZATION

A. What are the approximate depths at mean low water?
One to ten feet
B. What are the approximate depths at mean high water?
Ten to nineteen feet
C. Provide the approximate current speed and direction during the ebb and flow.
The total tidal excursion is less than 500 feet, approximate current speed is less than 0.05 knots at full flood or ebb. Direction is due north on flood, due south on ebb.
D. The following questions (D.1 through D.6) may be answered in writing or by submitting a video. If you plan to submit a video, please contact the Department prior to video collection.
1. What are the bottom characteristics (mud, sand, gravel, rock, ledge or some mix, etc.)?
Mud and some ledge
2. Describe the bottom topography (flat, steep rough, etc.).
Gently sloping
3. Describe marine organisms by species or common names. Based on your personal observations or other sources of information, are these species abundant, common, or rare?
Periwinkle - common, green crab - common, rock crab - rare, blood worm - common, soft shelled clam - common (clam larvae accumulate and grow in the bags), lobster - occasional
4. Are there shellfish beds or fish migration routes in the surrounding area? If so, please describe.
None
5. Describe the presence and extent of submerged aquatic vegetation, i.e. eelgrass, within
the proposed lease area. Please include the date of this observation along with the method
of observation. If submerged aquatic vegetation is observed, please also describe the
abundance below and sketch the limits of the beds in the vicinity map.
There is a ledge under each dock and a very small ledge in the northern section with attached rockweed (<i>Ascophyllum nodosum and Fucus sp.</i>).
 Describe the general shoreline and upland characteristics (rocky shoreline, forested, residential, etc.)
Steeply sloped rocky shoreline adjacent to the site with sparse evergreen forest at the top of the ledges.
 E. Is your proposed lease located within a Maine Department of Inland Fisheries and Wildlife designated Essential Habitat? ☐ Yes ☒ No

12. EXISTING USES

- A. Describe the existing uses of the proposed area in questions A.1 through A.5 below. Please include the a) type b) time of year c) frequency and d) proximity to the lease site for each existing use.
 - 1. Commercial Fishing

Some lobstering and menhaden seining occurs within 1000' of the lease site, in summer.

2. Recreational Fishing

Some mackeral and striped bass occur within 1000' of the lease site, in summer.

3. Boating Activities (please also include the distance to any navigable channel(s) from your proposed site at low water)

Minimal boating activity, mostly by neighbors. A shallow channel (10' to 12' at mean low water) is adjacent to the western boundary of the lease site, boats transit via this channel.

4. Ingress and egress (i.e. coming and going) of shorefront property owners within 1,000 feet of the proposal (e.g. docks, moorings, landing boats on shore, etc.)

There are nine docks within 1000' feet of the site belonging to properties along the eastern shore of Bottle Cove. There are two docks within the lease site belonging to the Applicant and his brother. Eleven moorings lie within 1000' of the site, 5 adjacent to the site belong to the Applicant. Two moorings north and 4 more moorings south of the site are connected to dock owners.

5. Other uses (kayaking, swimming, etc.)

Minimal kayaking occurs, mostly by neighbors via the shallow channel west of the lease site.

B. Are there private docks, moorings, or other access points within 1,000 feet of the proposed lease? If yes, please include approximate distance from the proposed lease.

Docks north of site	Benoit = 950'	south of site	Witt = 100'	Moorings	Benoit = $900' \text{ N}$
	McKendrick = 675	; '	Patch = $475'$	McK	Kendrick = 125' N
	Hennigar = 350'		Duffy = 625'		Witt = $125' S$
	Rickeman = 125'		Watson = 925'		Patch = $400'$ S
					Duffy = $550'$ S
					Watson = $850' S$

- 5 Moorings belonging to the Applicant lie between 35' and 450' west and northwest of site within the shallow channel of Bottle Cove.
 - C. Are there public beaches, parks, docking facilities or federally, state, or municipally conserved lands within 1,000 feet of the proposed lease site? If yes, please describe and include approximate distances from proposed lease.

Maine Bureau of Parks and Lands ledges south of Indiantown Island are 950' southwest of the lease site.

D. Are there any Limited Purpose Aquaculture (LPA) licenses or aquaculture leases within 1,000 feet of your proposed lease site? If yes, please list their acronyms below.

LPAs YENT-1-11 and CYEN-1-12 are within the proposed lease boundaries.

13. EXCLUSIVE USE

If your lease is granted, what activities would you request be excluded from occurring within the boundaries of the lease site? In your answer please address applicable commercial and recreational fishing, boating activities, and other activities you listed in the 'Existing Uses' section of this application.	
None	
4. RIPARIAN LANDOWNERS AND SITE ACCESS	
A. 1. A <u>labeled</u> copy of a tax map(s)	
See next page.	
B. Will your access to the lease area be across riparian land?	
□ Yes ⊠ No	
C. How will you access the proposed site?	
By boat from the southern dock within the lease at 176 Samoset Road, Boothbay Harbor, ME.	
D. How will your proposed activities affect riparian ingress and egress?	
The site lies offshore of the Applicant's property tucked between a large ledge to the northwest and a small headland to the south. The Applicant's property is designated Working Waterfront, with a right of way granted to his brother (Colin Yentsch) for the northern dock located within the proposed lease. The aquaculture activities will not affect access to the brother's dock and his dock will not be used for the purpose of aquaculture operations. A letter of support for the proposed lease from Colin Yentsch is attached to the application. The site lies east of the	

shallow channel used for vessel traffic by riparian owners to the north and will not affect their

ingress or egress through Bottle Cove.

A. 1. A <u>labeled</u> copy of a tax map(s)

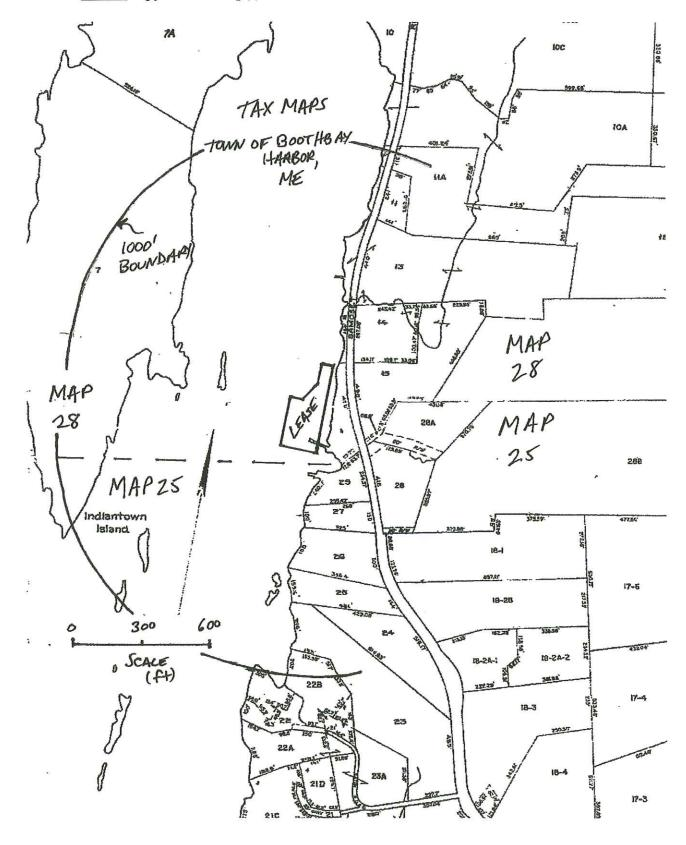


Figure 16: Boothbay Harbor, Maine Tax Maps 25 and 28 showing proposed lease site and 1000' boundary.

RIPARIAN LANDOWNER LIST

THIS LIST MUST BE CERTIFIED

On this list, please show the current landowners' names and mailing addresses as listed in the municipal tax records for all riparian shorefront parcels within 1,000 feet of the proposed lease site along with the map and lot number for each parcel. It is the applicant's responsibility to assemble the information for the Town Clerk to certify. The Town Clerk only certifies that the information is correct according to the Town's records. Once you have completed the form, ask the Town Clerk to complete the certification section below. If the parcels are within more than one municipality, provide a separate, certified riparian list for each municipality.

TOWN OF: Boothbay Harbor, ME

MAP#	LOT#	Landowner name(s) and address(es)		
28	7	William Tung 1266 Hamilton Ave, Palo Alto, CA 94301		
28	7A	Boothbay Region Land	1 Trust 60 Samoset Road Boothbay Harbor, ME 04538	
28	10A	Max Rothman Trust	791 Crandon Blvd, Apt. 602 Key Biscayne, FL 33149	
28	11	Stephen McKendrick	211 Forest Ave, Unit 3 Narberth, PA 19072	
28	11A	Andre Benoit, Jr.	277 Samoset Road Boothbay Harbor, ME 04538	
28	13	Susan & Howard Hennigar	207 Samoset Road Boothbay Harbor, ME 04538	
28	14	Virginia Rickeman	195 Samoset Road Boothbay Harbor, ME 04538	
28	15	Colin Yentsch	P.O Box 62 West Boothbay Harbor, ME 04575	
28	1	Carlton Yentsch	P.O. Box 254 West Boothbay Harbor, ME 04575	
28 shown	2 on map	Virginia Rickeman	195 Samoset Road Boothbay Harbor, ME 04538	
25	29	Lucinda Witt	165 Samoset Road Boothbay Harbor, ME 04575	
25	27	Sea Breeze	PMB 271, 10 State Road, Suite 9 Bath, ME 04530	
25	26	Patch Family Home	150 Samoset Road Boothbay Harbor, ME 04538	
25	25	James & Mary Duffy	129 Pleasant Fun Road Flemington, NJ 08822	

25	23	Katherine& Ronald	15 Circle View Drive
		Thomson	Hampden, MA 01036
25	22B	Lowell & Cynthia	P.O. Box 10
		Watson	West Boothbay Harbor, ME 04575
25	22	Basil & Cynthia	7 Columbia Turnpike #201
		Maher	Florham Park, NJ 07932
		Maine Bureau of Parks and Lands	
designated as	conserved land	22 State House Station, 18 Elkins Lane, Augusta, ME 04333	

CERTIFICATI ON

I, Michelle Farnham, Town Clerk for the Town of Boothbay Harbor certify that the names and addresses of the property owners listed above, as well as the map and lot numbers, are those listed in the records as of April 1, 2021 of this municipality.

SIGNED: Meheleotanban DATE: 3/14/2002

15. TECHNICAL CAPABILITY

Provide information regarding professional expertise. Attaching resume or documentation of practical experience necessary to accomplish the proposed project would satisfy this requirement.

Technical Capabilities - Carlton R. Yentsch

Education

1991 Graduate New Hampton High School, New Hampton, NH

1994 AAS Civil Technology University of New Hampshire, Dover, NH - First Honorable Mention

2007 Able Seaman (unlimited) Quality Maritime Training, St. Petersburg, FL - Proficiency in survival

craft, personal survival and safety, vessel firefighting/damage control

2007 Merchant Mariner Credential Northeast Maritime, Fairhaven, MA - Rating Forming Part of a

Navigational Watch simulation training (RFPNW)

Credentials and Licenses

Merchant Mariners Document USA000086852 Able Seaman - Any Waters, unlimited tonnage STCW-95 Certificate - Proficient Use of Survival Craft Transportation Worker Identification Credential Maine Commercial Lobster License

Skills

Extensive experience with all aspects of the maritime industry and marine maintenance practices, in both the commercial and private sectors. I am a self-taught designer with strong mechanical skills. The ocean has been a major part of my life, I care deeply about natural history and maritime environments. I am an accomplished SCUBA diver with approximately 2000 hours of bottom time.

Employment History

1991-2011 Self-employed Lobster Fisherman, Boothbay Harbor, ME - Boat Captain of 15 gross ton F/V Bottom Line (210hp Cummins diesel). Responsibly maintained and navigated vessel while fishing 600 traps annually.

Hartly Marine Services, Boothbay Harbor, ME - Able seaman aboard tug and barge cement run from Rockland, ME to Boston, MA. Maintained equipment aboard 199 ton tug

Penobscot (2500hp Alco diesel), 197 ton tug Narragansett (3000hp EMD diesel) and a 1700 ton barge Mbt35 (1100hp Caterpillar diesel GenSet). Responsibilities included wheel house procedures and watch, engine room procedures and watch cargo wtch, discharge procedures, boat handling, line handling and safety procedures.

2011-present Self-employed lobster fisherman and aquaculturist. Started Ebenecook Oyster LLC, Booth-bay Harbor, ME. Permittee or assistant on several Limited Purpose Aquaculture leases located offshore of family property on Samoset Road. Grew and marketed 10,000 oyster annually.

16. FINANCIAL CAPABILITY

Financial Capability

Please provide documentation to show you have the financial resources to implement the proposal. For example, you may submit a letter from a financial institution or funding agency indicating that you have an account in good standing, or their willingness to commit funds



April 26, 2022

Carleton R. Yentsch PO Box 254 W. Boothbay Harbor, ME 04575

To Whom It May Concern:

This letter is to confirm that the above-mentioned has been a customer of Bath Savings Institution since January 2009.

All deposit accounts have been handled in a satisfactory manner.

Should additional information be required please contact us at (207) 633-5633.

Respectfully Submitted,

Sarah J. Winchenbach AVP/Branch Manager

> 1 Tordo Avenue, P.O. Berx 590, Bosothery Harbor, Maine 04538 Tel. 207-633-5633 Fax 207-633-3587 1-800-447-4559

B. Cost Estimates

Please	provide cost estimates of the proposed aquaculture activities	•	
Year 1	100,000 juvenile seed oysters		4000.00
	12 moorings - anchors, chain, line, floats		2400.00
	150 soft mesh bags 18"x36"x4" and line		4000.00
	FLUPSY upweller		10550.00
	Power equipment - 1800W generator, sump pump		1800.00
	Assorted galvanized marine hardware		1000.00
		total	23,750.00
Year II	100,000 juvenile seed oysters		4000.00
	125 lantern cages and line		15,800.00
	Assorted galvanized marine hardware		1000.00
		total	20,800.00
Year III	100,000 juvenile seed oysters		4000.00
Tour III	125 lantern cages and line		15,800.00
	Assorted galvanized marine hardware		1000.00
	č	total	20,800.00
3 Year Total			\$65,350.00

17. ESCROW ACCOUNT OR PERFORMANCE BOND

Check the category that describes your operation:

	eck ere Lease Category	Amount of Required Escrow or Performance Bond	
	No gear/structure, no discharge	\$500.00	
	No gear/structure, discharge	\$500.00	
	≤400 sq. ft. of gear/structure, no discharge	\$1,500.00	
X	>400 sq. ft. of gear/structure, no discharge	\$5,000.00*	
	Gear/Structure, discharge	\$25,000.00	

^{*}DMR may increase the bond/escrow requirements for leases with more than 2,000 square feet of structure.

	a	
1		
I, (printed name of applicant) / priron	1 YENTSCH	have read DMR Aquaculture Regulations MR, I will either open an <u>escrow account</u> or
Chapter 2.64(10) (D) and if this proposed 1	lease is granted by D	MR, I will either open an escrow account or
obtain a performance bond, in the amount	determined by the le	ase category.
1 se Atal 1/2		8/31/2022
Applicant Signature		Date
7	25	

18. APPLICANT SIGNATURE PAGE

program? Yes

No

I hereby state that the information included in this application is true and correct. I have also read and understand the requirements of the Department's rules governing aquaculture and the application instructions pertaining to the standard lease process.
Printed name: CARITOW YENTSCH
Title (if corporate applicant): Signature: Date: 3 / 3 / 2022
18 U.S.C. Section 1001 provides that: Whoever, in any manner within the jurisdiction of any department or agency of the United States knowingly and willfully falsifies, conceals, or covers up any trick, scheme, or disguises a material fact or makes any false, fictitious or fraudulent statements or representations or makes or uses any false writing or document knowing same to contain any false, fictitious or fraudulent statements or entry, shall be fined not more than \$10,000 or imprisoned not more than five years or both.
19. LANDOWNER/MUNCIPAL PERMISSION REQUIREMENTS (if applicable)
Step I: Obtain written permission from all intertidal landowners. Pursuant to DMR Regulations Chapter 2.10(3)(G) the Department requires written permission of every owner of intertidal land in, on, or over which the activity will occur.
The site is entirely located offshore of the Applicant's property, designated as Working Waterfront.
Step II: Determine if the municipality where your site is located has a shellfish conservation program. Pursuant to 12 MRSA §6072(3) In any municipality with a shellfish conservation program under section 6671, the Commissioner may not lease areas in the intertidal zone within the municipality without the consent of the municipal officers.
If the municipality where the proposed lease site is located has a shellfish conservation program, it is your responsibility to obtain consent for the proposed lease site from the municipal officers (i.e. the selectmen or councilors of the town, or the mayor and aldermen or councilors of a city.) Consent means a majority vote of the municipal officers as recorded in a public meeting.
Does the municipality, where the proposed site is located, have a shellfish conservation

June 30, 2022

Department Of Marine Resources ATTN: Aquaculture Leasing 21 State House Station Augusta, Maine 04333-0021

Dear Sirs:

This letter serves to communicate my support of the Aquaculture Lease Application submitted to your office by my brother Carlton Yentsch. The 20 year lease for a 1.12 acre site off 176 Samoset Road in Boothbay Harbor, ME, would include my dock and float. As indicated in the application, my dock and float will not be used for aquaculture activities. Further, I do not feel that the placement of gear or use of the site will interfere with my access.

Feel free to contact me at any time if you require anything more.

Sincerely,

Colin Yentsch

P.O. Box 62

W. Boothbay Harbor, ME 04575

Con- You

207-380-5864

August 30, 2022

Department Of Marine Resources ATTN: Aquaculture Leasing 21 State House Station Augusta, Maine 04333-0021

Dear Sirs:

This letter serves to communicate my willingness to relinquish my Limited Purpose Aquaculture Lease CYEN112 in the event that my brother Carlton Yentsch's Standard Lease Application for the encompassing area is awarded.

Feel free to contact me if you require any further information.

Sincerely,

Colin Yentsch P.O. Box 62

W. Boothbay Harbor, ME 04575

207-380-5864