EXPERIMENTAL LEASE APPLICATION

1. APPLICANT CONTACT INFORMATION

Applicant	Starburst Enterprises, Incorporated	
Contact Person	Rachel Bishop	
Address	1 Butler Rd	
City	Frenchboro	
State, Zip	Maine 04635	
County	Hancock	
Telephone	2074797330	
Email	rlbishop728@gmail.com	
Payment Type	X Check (included) □ Credit Card	

Note: The email address you list here will be the primary means by which we will contact you. Please provide an email address checked regularly. If you do not use email, please leave this blank.

2. PROPOSED LEASE SITE INFORMATION

Location of Proposed Lease Site		
Town	Frenchboro	
Waterbody	Entrance to Blue Hill Bay	
General Description (e.g. south of B Island)	Eastern Cove, Rich's Head	
Lease Information		
Total acreage (4-acre maximum) and lease term (3-year maximum) requested	3 year term	
Type of culture (check all that apply)	 □ Bottom (no gear) X Suspended (gear in the water and/or on the bottom) □ Net Pen (finfish) 	
How many pending experimental lease applications (including this one) do you have pending?	X One (1) ☐ Two (2) Note: An applicant may have no more than two pending experimental leases at any time.	

i | P a g e R e v 0 3 / 0 9 / 2 0 2 3

Do you have a legal interest in any entity that has a pending experimental application?	☐ Yes X No If "Yes" provide the name of the applicant(s):
Is any portion of the proposed lease site above mean low water?	☐ Yes X No Note: If you selected "Yes", you need to complete the steps outlined in the section titled: "17. Landowner/Municipal Permission Requirements".

3. GROWING AREA DESIGNATION

Directions: Information for growing area designations can be found here: https://www.maine.gov/dmr/shellfish-sanitation-management/closures/index.html

Growing Area Designation (e.g. "WL"):	EE
Growing Area Section (e.g. "A1"):	A

Note: If you are proposing to grow molluscan shellfish in waters classified as anything other than open/approved, you will need to contact the Bureau of Public Health to discuss you plans at the following email: DMRPublicHealthDiv@maine.gov

4. GENERAL LEASE INFORMATION

A. Please complete the table below and add additional rows as needed.

Name of species to be cultivated (include both common and scientific names):	Name and address of the source of seed stock or juveniles	Maximum number (or biomass) of organisms you anticipate on the site at any given time
Sugar kelp (saccharine latissima)	Summit Point LLC 16 Dartmouth St South Portland ME 04106	6000 lbs
2.Sugar Kelp (saccharine latissima)	Springtide Seaweed, 14 Factory Rd Gouldsboro, Maine 04664	6000 lbs
3.		
4.		
5.		

ii | Page Rev 03/09/2023

B. Do you intend to possess, transport, or sell whole or roe-on scallops? □ Yes **X** No

If you answered "Yes" please contact the Bureau of Public Health to discuss your plans at the following email: DMRPublicHealthDiv@maine.gov

Note: If you are proposing to grow molluscan shellfish, this application also serves as your written operational plan as required in the National Shellfish Sanitation Program (NSSP) Model Ordinance Chapter 2, and must be maintained in your files. If you wish to submit an operational plan separate from this application, please contact: DMRPublicHealthDiv@maine.gov

5. VICINITY MAP

Note: You may embed the maps within the document, or attach the maps to the end of your application. If you attach the maps, please label them according to the instructions provided below. If you attach the map, please label it: 'Vicinity Map'.

Directions: Using a NOAA Chart or USGS topographic map, show the area within a minimum of one-half mile of the proposed lease site.

The map needs to display the following:

- The waters, shore lands, and lines of mean high and mean low water within the general area of the lease
- An arrow indicating true north
- A scalebar
- The approximate lease boundaries

6. BOUNDARY DRAWING

Note: If you attach a drawing, please label it 'Boundary Drawing'.

Directions: Depict the boundaries of the proposed lease site. Provide a drawing with all corners, directions, and distances labeled. Provide coordinates for each corner as follows:

• Coordinate Description

Provide geographic coordinates for each corner of the lease site in latitude and longitude in decimal degrees (e.g., 43.123456 N, -69.123456 W). Identify the datum from the map, chart, or GPS unit used to develop these coordinates. The datum will be shown on the map or chart you are using. The Coordinate Description may be provided separately from the Boundary Drawing.

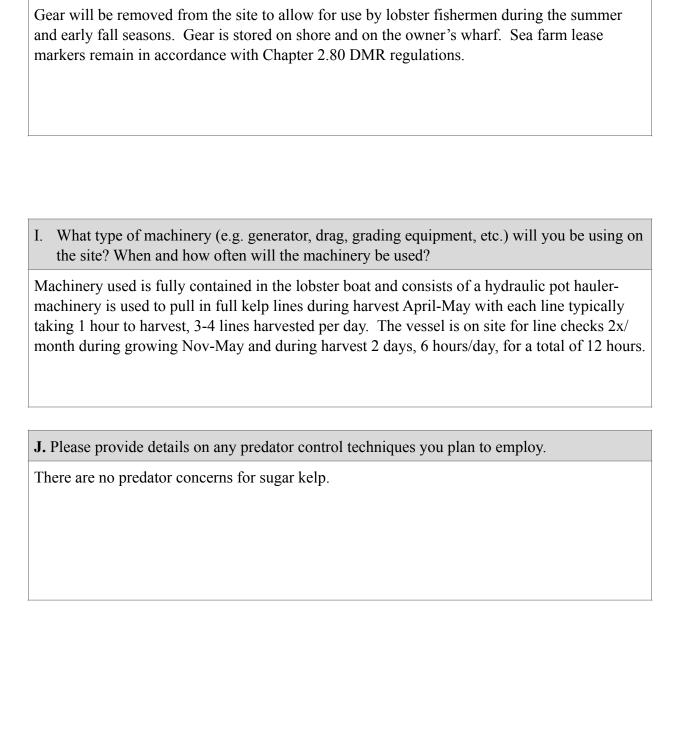
7. RESEARCH PROGRAM AND OPERATIONS

Directions: If you are cultivating more than one species, you will need to provide the below information for <u>each</u> species. Please attach a separate page if needed.

A. Type of study (check one): Scientific Research X Commercial Research
Please note: a) Product grown on experimental leases for scientific research cannot be sold. Results of scientific research are not kept confidential. b) Experimental leases for commercial research are not renewable. Results of commercial
research are kept confidential.
B. What is the purpose of the study? If scientific, please include a detailed study design.
To determine viability of large scale seaweed farming in this location, research and development of holding gear, lines, and buoy structures
C. Describe the general culture process for each species proposed.
Sugar kelp spores are seeded on a fine line in the hatchery, and then spooled onto heavier line on the lease site. The spores grow to maturity in place and are then harvested directly from the site.
D. What months will the proposed activities (i.e. seeding, tending, and harvesting) occur?
Planting is done in late October- mid November, growth is through the winter months, and harvest is done in mid April- early May.

v | Page Rev 03/09/2023

E. How often will you be at the site during seeding and harvesting periods?
Seeding will completed in 1-2 daily work sessions in the fall (October/November) Harvesting will be done over the course of several weeks, with at minimum 1 day in between sessions in the spring (April- May). Harvesting should take at least 4 days(3-4 lines per day).
F. How frequently will you visit/tend the site for routine maintenance (i.e. flipping cages, etc.)?
Farm visits occur a minimum of twice a month to check the integrity of the lines.
G. Describe the harvesting techniques you will use. If you plan on using a drag, please provide the dimensions.
Harvest is done by hauling in the kelp line with a hydraulic hauler, cutting the kelp into totes as it is lifted.
H. Describe any overwintering or "off season" plans for the site. For example, will you remove gear from the site and/or deploy gear in different areas within the proposed site? Please include where gear or product will be located if moved from the site.



K. Suspended culture gear can attract birds that roost on the gear and defecate, potentially creating a pollution source impacting shellfish held within the gear. In order to comply with the National Shellfish Sanitation Program (NSSP) Model Ordinance (MO), DMR is requiring that applications for the suspended culture of shellfish include a description of mitigation or deterrent measures to minimize the potential pollution impacts of birds at the proposed site. If appropriate, include sketches or photos that clearly depict those measures put into practice.

Examples may include:

- Submerging suspended gear and associated product at a depth sufficient to deter roosting for two weeks before harvest
- Attaching physical deterrents (i.e. zip ties) to gear
- The site is proposed for the culture of seed only
- The site is proposed for the culture of adductor-only scallops (i.e. no other shellfish species would be grown on the site)
- Proposed gear would always be suspended below the surface of the water at a depth sufficient to deter roosting (i.e. as is common for scallop lantern nets)

N/A		

8. EXISTING USES

Directions: Describe the existing uses of the proposed area. Please include the amount of activity, the time of year the activity occurs, frequency, and proximity to the lease site.

A. Describe the existing uses of the proposed area in questions A.1 through A.5 below. Please include the a) type b) time of year c) frequency, and d) proximity to the lease site for each existing use.

1. Commercial Fishing

Lobster fishing occurs on site late spring through mid fall. We avoid the trap gear if at all possible in setting our lines, and if not possible, we contact the owner to arrange relocation of trap gear. (See site drawing for trap gear locations)

2. Recreational Fishing

N/A	
	3 . Boating Activities (please also include the distance to any navigable channel(s) from your proposed site at low water)
Any	potential boating activities would occur outside of the growing season.
	4. Ingress and egress (i.e. coming and going) of shorefront property owners within 1,000 feet of the proposal (e.g. docks, moorings, landing boats on shore, etc.)
N/A	
	5. Other uses (kayaking, swimming, etc.)
N/A	
В.	Are there private docks, moorings, or other access points within 1,000 feet of the proposed lease? If yes, please include approximate distance from proposed lease.
No	
C.	Are there public beaches, parks, or docking facilities within 1,000 feet of the proposed lease site. If yes, please describe and include approximate distances from proposed lease.
No	

ix | P a g e R e v 0 3 / 0 9 / 2 0 2 3

D. Are there any Limited Purpose Aquaculture (LPA) licenses or aquaculture leases within 1,000 feet of your proposed lease site? If yes, please list their acronyms below.	
Current and pending aquaculture leases and active LPA licenses may be found here: https://www.maine.gov/dmr/aquaculture/leases/index.html	
LPAs listed in 9A	

9. CURRENT OPERATIONS

Directions: If a question does not pertain to your proposed operations, please write "**not applicable**" or "N/A."

A. Describe your existing aquaculture operations, including the acronyms of all active leases and/or licenses.

Applicants currently operate LPAs: RBIS 119, RBIS219, RBIS319, RBIS520 DLUN121; DLUN221, DLUN321, DLUN421

B. What are your plans for any existing leases and/or Limited Purposed Aquaculture (LPA) licenses if the lease is granted? Will any existing leases and/or Limited Purpose Aquaculture (LPA) licenses be relinquished if the lease is granted? If so, please indicate which ones.

Applicant will release the following LPA licenses:

RBIS219, RBIS520

DLUN121; DLUN221

10. EXCLUSIVE USE

x | Page Rev 03/09/2023

If your lease is granted, what activities would you request be excluded from occurring within the boundaries of the lease site? In your answer please address applicable commercial and recreational fishing, boating activities, and other activities you listed in the 'Existing Uses' section of this application.
None
11. ENVIRONMENTAL CHARACTERIZATION Directions: Using your knowledge of the area, describe the environment of the proposed lease site. Be sure to include units of measurement in your answers (i.e. feet, cm/s).
A. What are the approximate depths at mean low water?
42 feet
B. What are the approximate depths at mean high water?
52 feet
C. Provide the approximate current speed and direction during the ebb and flow.
East/west ebb and flow;

xi | P a g e R e v 0 3 / 0 9 / 2 0 2 3

D. The following questions (D.1 through D.6) may be answered in writing or by submitting a video. If you plan to submit a video, please contact the Department prior to video collection.
1. What are the bottom characteristics (mud, sand, gravel, rock, ledge or some mix, etc.)?
Sand and gravel
2. Describe the bottom topography (flat, steep rough, etc.).
Flat
3. Describe marine organisms by species or common names. Based on your personal observations or other sources of information, are these species abundant, common, or rare?
Lobster, crab, fish as based on personal observation are common.

4. Are there shellfish beds or fish migration routes in the surrounding area? If so, please describe.
No
5. Describe the presence and extent of submerged aquatic vegetation, i.e. eelgrass, within the proposed lease area. Please include the date of this observation along with the method of observation. If submerged aquatic vegetation is observed, please also describe the abundance below and sketch the limits of the beds in the vicinity map.
No eelgrass observed as of 06/24/2023
6. Describe the general shoreline and upland characteristics (rocky shoreline, forested, residential, etc.)
Rocky and forested shoreline
E. Is your proposed lease located within a Maine Department of Inland Fisheries and Wildlife designated Essential Habitat?
□ Yes X No

Note: The location of Essential Habitats in the State of Maine, along with information on how projects within these areas are reviewed, can be found here: https://www.maine.gov/ifw/fish-wildlife/endangered-threatened-species/essential-wildlife-habitat/index.html

xiii | P a g e R e v 0 3 / 0 9 / 2 0 2 3

If a project is located within an Essential Habitat, applicants are strongly encouraged to contact the MDIFW Environmental Review Coordinator (<u>John.Perry@maine.gov</u>, phone: 207-287-5254) prior to application submission.

F. Will your operations discharge anything into the water such as feed chemical additives (therapeutants, chemical treatments, etc.)?	l (pellets, kelp, etc.) or
□ Yes x No	

Note: If you answered yes, you must submit a video of the bottom using a method prescribed by the Department. **The video must be filmed between April 1 and November 15.** If a discharge is proposed you will also need to obtain a Maine Department of Environmental Protection (DEP) discharge permit. For information on this permit please contact DEP's Wastewater Licensing Program (<u>Gregg.wood@maine.gov</u>, 207-287-7693). Further sampling may be required by DMR, or DEP, depending on the characteristics of the site or the proposed activities.

12. STRUCTURES (if applicable)

If your operations require the use of cages, nets, ropes, trays, or any object (structure) other than the organism to be grown directly on the bottom or buoys to mark the corners of the lease site, you must submit an **Overhead View** and **Cross-Section View** of your gear plans. It is important to note that, unlike Limited Purpose Aquaculture (LPA) Licenses, experimental and standard leases require that all gear, including moorings, must be located within the proposed lease boundaries.

Note: You may embed the gear plans, or attach them to the end of your application. If you attach the plans, please label them according to the instructions provided below.

A) **Overhead View** (please label this "Overhead View"):

Directions: All dimensions need to labeled with the appropriate units (i.e. 10ft, 10in)

- Show maximum layout of gear including moorings.
- Show dimensions of entire gear layout
- Show approximate spacing between gear.
- Show lease boundaries and the location of proposed markers on all drawings.
- **B)** Cross-Section View (please label this "Cross Section View"):

Directions: The cross-section view must show the following:

- The sea bottom
- Profile of gear in cross-section as it will be deployed
- Label gear with dimensions and materials
- Show mooring gear with mooring type, scope, hardware, and line type and size
- Water depth at mean high and mean low water

Note: Please include an additional Cross Section View, depicting the elements listed above, if there will be seasonal changes to gear layout (i.e. over wintering).

C) Gear Description

Directions: List and describe each individual gear type that you will use in the table below.

Specific Gear Typ	Dimensio ns	Maximum amount of this gear type that will be	Species that will be grown	
75lb mushroom anchors	75#	Oct-May	28	Sugar kelp
50lb mushroom anchors	50#	Year round	4	
Horizontal 7/16" sink rope	300'	Oct-May	14	α.
1" neutrally buoyant vertical	42'	Oct-May	28	α.
1" neutrally buoyant vertical	42'	Year round	4	cc
7/16" vertical sink rope	7'	Oct-May	84	α.
Large buoy	20"	Year round	4	"
Small buoy	11"	Oct-May	84	

D) Gear Drawing (please label this "Gear Drawing").

Directions: Include a drawing of an individual piece of gear for each of the gear type(s) you plan to use. The drawing(s) needs to depict the length, width, and height of each gear type with appropriate units referenced (i.e., 10in, 10ft, etc.).

13. MARKING

Will you be able to mark your site in accordance with DMR regulations, Chapter 2.80? In part,											
this requires marker buoys which clearly display the lease ID and the words SEA FARM to be											
located at each corner of the lease. Effective January 1, 2023, marker buoys must be yellow											
and host reflective material.											
X Yes □ No											
If you answered no, explain why and suggest alternate markings.											

Note: If a lease is granted, you will also be required to mark the site in accordance with appropriate US Coast Guard Regulations. If you have questions about US Coast Guard regulations contact: 1st Coast Guard District, Aids to Navigation Office.

14. RIPARIAN LANDOWNERS AND SITE ACCESS

- A. If your lease is within 1,000ft of shorefront land (which extends to mean low water or 1,650 ft. from shore, whichever is less, according to NOAA charts), the following supporting documents are required:
 - 1. A <u>labeled</u> copy of a tax map(s) depicting the location of the proposed lease site and including the following elements:
 - Label the map "Tax Map: Town of (name of town)."
 - Legible scale
 - Tax lot numbers clearly displayed
 - The boundaries of the proposed lease
 - 2. Please use the <u>Riparian Landowner List</u> (included on the next page) to list the name and address of every shorefront landowner within 1,000ft of the proposed lease site. Have the tax collector or clerk of the municipality certify the list. Refer to the riparian determination guidance document to ensure all riparian landowners are included: https://www.maine.gov/dmr/aquaculture/forms/documents/RiparianDetermination.pdf

<u>Note:</u> When the application and riparian list are both ready to be submitted, you may choose to email a copy of the riparian list and proposed lease coordinates to <u>DMRAquaculture@maine.gov</u> for staff to verify that all required parcels are included on the list *before* having it certified by the municipality. DMR will not verify a riparian list multiple times, so please ensure there will be no additional changes to the application before emailing the riparian list for verification.

3.If any portion of the site is intertidal you need to complete the steps outlined in "17. Landowner/Municipal Permission Requirements".

xvi | Page Rev 03/09/2023

B. Will your access to the lease area be across riparian land?
□ Yes X No
Note: If you selected "Yes", you will need to complete the landowner permission requirements included in "17. Landowner/Municipal Permission Requirements" of this application.
C. How will you access the proposed site?
By water only

RIPARIAN LANDOWNER LIST

THIS LIST MUST BE **CERTIFIED** BY THE TOWN CLERK

On this list, please include the map number, lot number, and the current owners' names and mailing addresses for all shorefront parcels within 1,000 feet of the lease site. It is the applicant's responsibility to assemble the information for the Town Clerk to certify. The Town Clerk <u>only</u> certifies that the information is correct according to the Town's records. Once you have completed the form, <u>ask the Town Clerk to complete the certification section below.</u> If riparian parcels are located within more than one municipality, provide a separate, tax map and certified riparian list for each municipality.

TOWN OF: Frenchboro

MAP#	LOT#	Landowner name(s) and address(es)
1	4	Maine Coast Heritage Trust, 1 Bowdoin Mill Island, Suite 201, Topsham Maine 04086
1	5	Same as above

xvii | P a g e R e v 0 3 / 0 9 / 2 0 2 3

1			
- 1	i		
1	;		
- 1			
1			
1	1		
- 1			
1			
Ì			
1			·
1			
1	į		
- 1			
1			
1	1		
- 1	1		
1			
1			
1	1		
ì	1		
1			
1	5		
1	1		
1	î	3	
1			

Please use additional sheets if necessary and attach hereto.

CERTIFICATION

I, Jan Keiper, Town Clerk for the Town of Frenchboro, Maine certify that the names and addresses of the property owners listed above, as well as the map and lot numbers, are those listed in the records of this municipality and are current as of this date.

SIGNED:

DATE

15. ESCROW ACCOUNT OR PERFORMANCE BOND

Check the category that describes your operation:

Check Here	Lease Category	Amount of Required Escrow or Performance Bond
	No gear/structure, no discharge	None
	No gear/structure, discharge	\$500.00
	≤ 400 square feet of gear/structure, no discharge	\$1,500.00
Χ	>400 square feet of gear/structure, no discharge	\$5,000.00*
AND THE PROPERTY AND TH	Gear/Structure, discharge	\$25,000.00

^{*}DMR may increase the bond/escrow requirements for leases with more than 2,000 feet of structure.

Rev 03/09/2023

I, (<i>printed name of applicant</i>) Rachel Bishop have read DMR Aquaculture Regulations 2.64(12) (B)) and if this proposed lease is granted by DMR I will either open an <u>escrow account</u> or obtain a <u>performance bond</u> , depending on the category of lease.
Applicant Signature Note: Add title if signing on behalf of a corporate applicant. Date
ADDITIONAL APPLICANTS: Each applicant must sign this section indicating that they will open an escrow account or obtain a performance bond. Use the space below for additional persons listed on the application. You may attach additional pages, if necessary.
I, (printed name of applicant) David W. Lunt have read DMR Aquaculture Regulations 2.64(10) (D) and if this proposed lease is granted by DMR I will either open an escrow account or obtain a performance bond, depending on the category of lease. Applicant Signature Note: Add title if signing on behalf of a corporate applicant.
16. APPLICANT SIGNATURE PAGE
I hereby state that the information included in this application is true and correct. I have also read and understand the requirements of the Department's rules governing aquaculture and the application instructions pertaining to the experimental lease process.
Printed name: Rachel Bishop
Title (if corporate applicant): Treasurer
Signature: Rachel Bishop Date: 10/6/23

18 U.S.C. Section 1001 provides that: Whoever, in any manner within the jurisdiction of any department or agency of the United States knowingly and willfully falsifies, conceals, or covers up any trick, scheme, or disguises a material fact or makes any false, fictitious or fraudulent statements or representations or makes or uses any false writing or document knowing same to contain any false, fictitious or fraudulent statements or entry, shall be fined not more than \$10,000 or imprisoned not more than five years or both.

Note:

- All applicants must sign and date this page. Please use the space below, if additional signatures are required.
- Corporate applicants, please be sure to include the title (i.e. President, Treasurer, etc.) of the individual(s) signing on the company's behalf.

xx | Page Rev 03/09/2023

17. LANDOWNER/MUNCIPAL PERMISSION REQUIREMENTS (if applicable)

PART I: The use of private property to access your site.

Pursuant to 2.64(C)(6) if you are using private property to access the proposed lease site, you need to submit written permission from the property owner with your application. It is your responsibility to obtain written permission. Please note that the Department does not provide forms for landowner or municipal permission. If any portion of your site is also intertidal you will need to complete the steps outlined in Part II, below.

PART II: If any portion of the site is intertidal you need to complete the following steps:

Step I: Obtain written permission from all intertidal landowners.

Pursuant to 2.64(C)(6) the Department requires written permission of every owner of intertidal land in, on, or over which the experimental activity will occur. It is your responsibility to obtain written permission and include it with your application materials. Please note that the Department does not provide forms for landowner permission.

Step II: Determine if the municipality where your site is located has a shellfish conservation program.

Pursuant to 12 MRSA §6072(3) *In any municipality with a shellfish conservation program under section 6671, the Commissioner may not lease areas in the intertidal zone within the municipality without the consent of the municipal officers.*

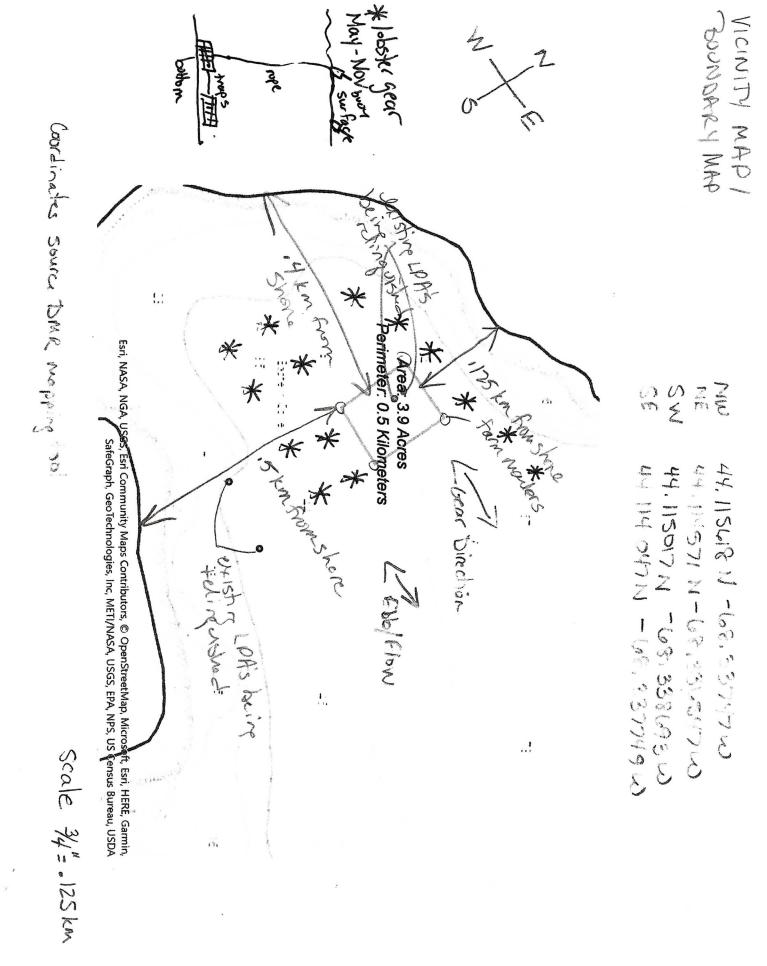
If the municipality where the proposed lease site is located has a shellfish conservation program, it is your responsibility to obtain consent for the proposed lease site from the municipal officers (i.e., the selectmen or councilors of the town, or the mayor and aldermen or councilors of a city.) Consent means a majority vote of the municipal officers as recorded in a public meeting.

It is your responsibility to contact the municipality and determine if they have a shellfish conservation program. Best practices would include discussing your plans with shellfish committee members, but *only the consent of municipal officers is required*.

1. Does th	e municipality,	where the	proposed	site is	located,	have a s	hellfish	conservat	tion
program?	☐ Yes X No								

If you answered yes, please attach documentation from a public meeting demonstrating that a majority of municipal officers have consented to your proposal.

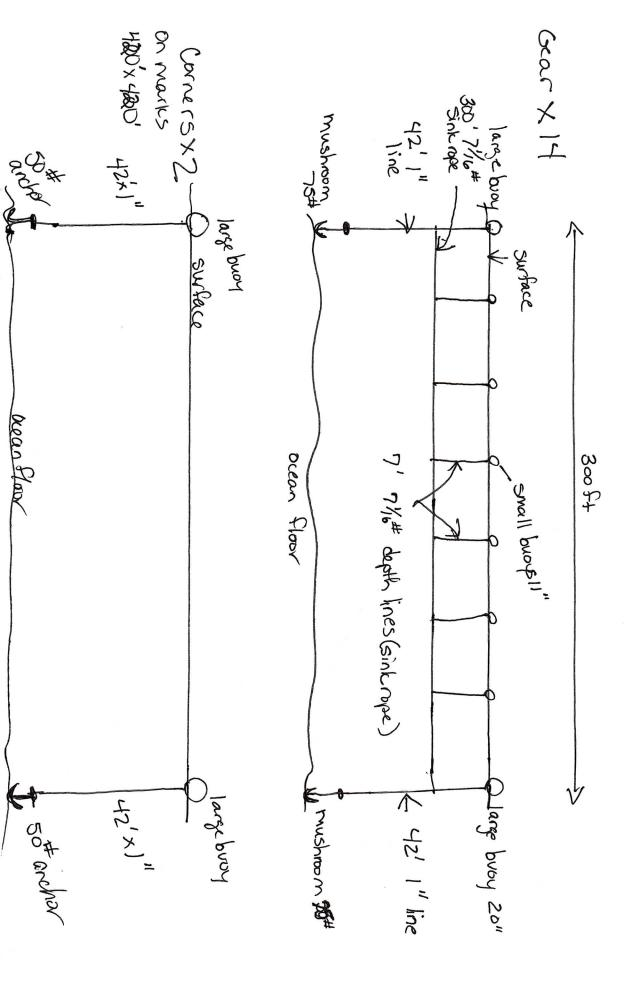
xxi | P a g e R e v 0 3 / 0 9 / 2 0 2 3



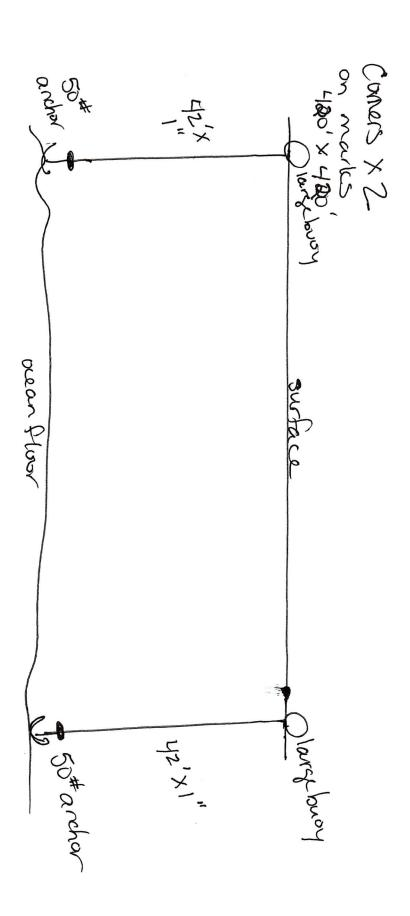
DANNIAM XXIIIB

																																•				Š
н	4		,	2				,		,					3			v							*	,			*		e	,				6
	,								ч			,				,	,	,			,	,					, ,		,		7	4				. Ś
	,	•							٠	,	×			,	,	v		,												No.	1			5		2
	,				,	,		,											. ,	. ,	,	,	ě	20	,	¥		-	7	,		v		C	_	n
		,											,	,				,	. ,				,		4			,					, ?	>	5	
,			,			,		,				4	•	,		,							,	,		,	. ,	,			,	,		=	1	. 5
		4							,	,				,		,				6 Se		*			i		. ,			¥	,	ь			3	(Q1
			,	٠		٠		,		y						v		,			,													10	7	3.
		,				ž	,	4						,	4		¥.																		ے	4
				•				4								¢			. ,									5	,				16	.5		· 🔾
			×							ā		1			4				. ,		2									×			,		,	Ä
,			,					,	,												۵			e	4		, .		7			4		٦	٠	17
						ж	*		•							*	·-			4	47	ci 1		,		·		•	e	y .	4	*		.X	<u>.</u>	·\\
																					12	Ů,	,	4				a						6	*	8
×					v											,	x		. ,			*		٠	•	×		4			3				×	\mathcal{Q}
6		,		*				,		*					-1	10	•	0	, 6	•	-	•.	6	99	•	9	•	0) . " ·	,				۵	4	, Q *
				,	*	,				Ā			*	×		<u>ئ</u>		¥				•	¥	2		×		0	1	٠.	z		×	,	,	- 5
	•				,			u	*		*	4	,			•	e						ı					•	-1		,					.)
	,	v	,			ā		,	,				•	*		•	۵						*	•	•			0	,			,	8	•		~
×				-		·		•	*				•			8					9			•	*			8	_	C		ч	,	•	,	
,	,	٠	,		4	٠				٠		*	•	,		٠			. ,	e w	¥			*	ь			ó		1.		,			х	.5
4		é	¥	b	,									×	٠	6	,					,	•	,	•	*		•	٠ () .		¢	•	a	*	0
s				,	,			,	*	,			k		•	í	y	>	, ,			¢	1				, ,	•	¢	~		*	,	•	×	- }
z		ø		4	,				•		,	•	4	,	\$	à								•	,	*	, ,	•		•		•	•	*	4	. *
K	٠	۳				•		>	×	3	*	٠			4	•								•	×	×				h	¢	,	¥	•	ř	\bigcirc
*	*	*		9		*	e	ν			٥	۳	4	٠	,	•	×	ø				•	4		*			P		1.	ν		~	,		\mathcal{C}
		,			•	^	4	•		v	•	٠				\$					ý		٠	*	*	*		•	·V	٠.	٠		ý		٠	. 7-
*	٠	•	•		*	*	4.	•		w	•	4	•	×	,						*	4		•	•			P	,	4	×		٠	•	٠	*
٧		•	v	٠	٣	×	,	٠		•	•	×	•		. [2	90	•		, 0	•	•	6	•	6	•	• 4	10].			,	9	•	•	•
н	*	9	•	*	*	•		•	•	4	*	•	٠	×	•					· v	•	•	*	*	•	٠	•			•	٠	•	٠	•	×	
		*	,	٠	4	*		*	>	•	•	٠	٠	•	٠	•	,	,	,		*	*	٠	•		•	•	~	S	٠	,	•			. >	*
٠	•	٠	,		٠	*	•		٠	4	*	*	٠	•	4	•	٠	·		• •	đ		*	4		*	, .: _	Lease	pea.	٠	٠	•		٠	*	×
t	1	٠			•	•	•	¥	•		*	*	•	٠	*		•	,			•		•	,	•	•	5	8	ج		•	•	•	*	*	
×		4	•	•	10		•	٠	,	1	٠	•	•	•	^	٠	\$					4	*	٠	٠	*		S. S.	· }	<u> </u>	•	•	•	٠	•	•
•	N	•	*	*	•		•	×	•	*	,	*			. v .:	*	1					٠	No.		q	•		٠ ع 'ڏ	5	7	,	٠		,		¥
*	•	•		٠	٠.	2	•	٠	4	*	•	•	•	*	•	×		*				а	•	•	•	*	. (7)	E	•	*	*	a	•	•	*
×	•	•	•	,	Þ	*	•	,	*	,		*		*	•	,	•	*			*		•	•		•		Ο,	V) "	,			4		9
	•	7	•		•	*	•	×	•	ь	*	٠	•		*	•	•				,	4	*	,	ę	•		4	•	•	5	•	4	*	,	
•	•	•		•	2			,	>	ε		4	4	,		•	*	,		. ,	٠	,	v		*	,	. ,	,	•	•	•	*	٠	a		•
•	•		٠	•		,	•	٠					•	•	•	•	*:	*			4	*	٠	,	*	•	, ,	•	•	,	•	•	•	4	•	
•	,	•	•	,	4	•	,	,	•	٠	,	٠	,	•	>	•	•	•	•				•			*			•	•			*			
2		•		*	•	1	•	,	,	2		*	*	٠	•	,	•		. ,		•	•	•	•	*	,		*			•					
									*																							,	,		,	,
						i							,			,													,		7	,				
				4									· ·					,								,				,	*					
							,			,																					,					a a
					,			,			,	,				id V		,					2	4	,				>			·	>		,	
		-				ani	-01		(8)						-0		-100-7											211				_				
pri	nt-	gra	ph-		er.	con	n																													

Cross Section (14 year lines; 4 corner tarm markers) In Season Nov- Nay



Cross Section Off - season June - Oct. corner farm markers only





MAINE DEPARTMENT OF MARINE RESOURCES

Aquaculture Division, 21 State House Station, Augusta, ME 04333-0021 (207) 624-6567

CORPORATE APPLICANT FORM For Standard and Experimental Aquaculture Lease Applications

Corporations or partnerships that apply for aquaculture leases in the State of Maine must complete this form. Corporations must submit information as requested under <u>A. Corporate Applicant</u>. Partnerships must submit information as requested under <u>B. Partnership Applicant</u>.

A. Corporate Applicant

Note: You must attach a copy of the Articles of Incorporation (Inc.) or Certificate of Formation (LLC) to your application.

1. Name of Corporation: ___Starburst Enterprises Incorporated

2. Date of incorporation: 06/04/2019 State of incorporation: Maine

3. List the names, addresses, and titles of all officers:

Name	Address	Title
David W. Lunt	1 Butler Rd, Frenchboro Maine 04635	President
Rachel Bishop	1 Butler Rd, Frenchboro Maine 04635	Treasurer
		The state of the s

Please use additional sheets if necessary and attach to the application.

4. List the names and addresses of all directors/members:



Name	Address
David W. Lont	Frenchboro ME 04635
and the state of t	

Please use additional sheets if necessary and attach to the application.

5. Has the corporation, or		applied for an	aquaculture	lease for
Maine lands in the past?	☐ Yes No			

If you selected "yes," please indicate who applied for the lease and the status of the application or lease.

6. List the names and addresses of all stockholders who own or control at least 5% of the outstanding stock and the percentage of outstanding stock currently owned or controlled by each stockholder.

Name	Address	Percentage of Owned Stock
David W. Lunt	1 Butler Rd, Frenchboro Maine 04635	100
:		

Please use additional sheets if necessary and attach to the application.

7. List the names and addresses of stockholders, directors, or officers owning an interest, either directly or beneficially, in any other Maine aquaculture leases, as well as the quantity of acreage

from existing aquaculture leases attributed to each such person based on the percentage of owned stock listed in question 6. If none, write, "None."

Name	Address	Lease Acronym	Acreage
-none-			
lease use additional	sheets if necessary and attach t	o the application.	
been arrested, indicted	or any officer, director, member, convicted of, or adjudicated to by vironmental protection law, whet	be responsible for any viol	em 5 above evation of any
If you selected	"yes", please provide details.		

B. Partnership Applicant

Note: You must attach a copy of either the Certificate of Limited Partnership or documentation of the formation of a General Partnership to your application.

1.	Name of Partnership:	
2.	Date of formation:	State of partnership:
3.	List the names, addresses, a	nd ownership shares of all partners:

Name	Address	Ownership Shares

Please use additional sh	eets if necessary and attach to the ap	olication.		
4. Has the partnership, or past? ☐ Yes ☑ No	any partner applied for an aquaculture	lease for Maine lan	ds in the	
If you selected "y application or lea	res," please indicate who applied for the se.	lease and the statu	s of the	
5. List the names and addresses of any partner owning an interest, either directly or beneficially, in any other Maine aquaculture leases, as well as the quantity of acreage from existing aquaculture leases attributed to each such person, based on their ownership shares from question 3.				
N T	Address	T aggs A amonyum		
Name	Auuress	Lease Acronym	Acreage	
Name	Address	Lease Acronym	Acreage	
Name	Address	Lease Acronym	Acreage	
Name	Address	Lease Acronym	Acreage	
Name	Address	Lease Acronym	Acreage	
	heets if necessary and attach to the ap		Acreage	

DOMESTIC BUSINESS CORPORATION

STATE OF MAINE

ARTICLES OF INCORPORATION

Deputy Secretary of State

A True Copy When Attested By Signature

Deputy Secretary of State

Pursuant to 13-	C MRSA	§202, the undersigned execute	es and delivers the following Articles of Incorporation:		
FIRST:	The name of the corporation is Starburst Enterprises Inc.				
SECOND:		only if applicable) This is a professional corporation orofessional services:	n**formed pursuant to 13 MRSA Chapter 22-A to provide the following		
	-		(type of professional services)		
THIRD:	The C	lerk is a: (select either a Comm	nercial or Noncommercial Clerk - Person must be a Maine resident)		
	\mathbf{Z}	Commercial Clerk	CRA Public Number: P10258		
		Mary Berry			
			(name of commercial clerk)		
·		Noncommercial Clerk	•		
			(name of noncommercial clerk)		
	×	(physical	location, not P.O. Box - street, city, state and zip code)		
			(mailing address if different from above)		
FOURTH:	Pursua	Pursuant to 5 MRSA §108.3, the clerk as listed above has consented to serve as the clerk for this corporation.			
FIFTH:	("X" o	ne box only)			
,	\checkmark	There shall be only one class	s of shares. The number of authorized shares is 1,000		
	(Optio	nal) Name of class: Common			
	each s		classes or series of shares. The information required by 13-C MRSA §601 concerning in Exhibit attached hereto and made a part hereof.		

Form No. MBCA-6 (1 of 2)



SIXTH:	TH: ("X" one box only)					
	\mathbf{Z}	The corporation will have a board of directo	ors.			
		There will be no directors; the business of	the Corpor	ation will be managed by shareholders. (13-C MRSA §743)		
SEVENTA:	(For co	rporations with directors, each of the followin	g provision	is is optional "X" only if applicable)		
	\square	The number of directors is limited as follow (13-C MRSA §803)	s: not fewo	er than 1 nor more than 99 directors.		
	Z	To the fullest extent permitted by 13-C MF shareholders for money damages for an act	RSA §202.2 tion taken o	2.D, a director shall have no liability to the Corporation or its or a failure to take an action as a director.		
	Z	Except as otherwise specified by contrindemnification (including advances of exlaw. (13-C MRSA §§202, 857 and 859)	ract or in expenses) to	its bylaws, the Corporation shall in all cases provide its directors and officers to the fullest extent permitted by		
EIGHTH:	("X" or	nly if applicable)				
		The Corporation elects to have preemptive r	ights as def	fined in 13-C MRSA §641.		
NINTH:	("X" or	("X" only if applicable)				
	. 🗆	Additional provisions of these Articles of In hereof. (13-C MRSA §202)	corporation	n are set forth in Exhibit attached hereto and made a part		
TENTH:	Name a	Name and address of each Incorporator is set forth below or on Exhibit attached hereto.				
Leg	galZoom.co	om, Inc.		101 N. Brand Blvd., 11th Floor		
	<u> </u>	(type or print name)		(street or mailing address)		
				Glendale, CA 91203		
				(city, state and zip code)		
		(type or print name)		(street or mailing address)		
Dated 06/03/2019		*Bý	(city, state and zip code) (signature of incorporator) Cheyenne Moseley, Asst. Secretary,			
		•		Legalzoom.com, Inc., A CA Corporation, Incorporator (type or print name)		

Please remit your payment made payable to the Maine Secretary of State.

Submit completed form to:

Secretary of State

Division of Corporations, UCC and Commissions 101 State House Station, Augusta, ME 04333-0101

Telephone Inquiries: (207) 624-7752 Email Inquiries: CEC.Corporations@Maine.gov

Form No. MBCA-6 (2 of 2) Rev. 10/31/2012



^{**}The professional corporation name must contain one of the following: "chartered." "professional corporation," "professional association" or "service corporation" or the abbreviation "P.C.," "P.A." or "S.C.". Examples of professional service corporations are accountants, attorneys, chiropractors, dentists, registered nurses and veterinarians. (This is not an inclusive list – see 13 MRSA §723.7.)

^{*}These articles must be dated and executed by an incorporator pursuant to the provisions of 13-C MRSA §121.5.



1-43 MCHT

R lease site

XXXV1



Maine Department of Marine Resources

Area 64-A: Stockton Springs/Deer Isle/Stonington to Machiasport
May 2, 2023



