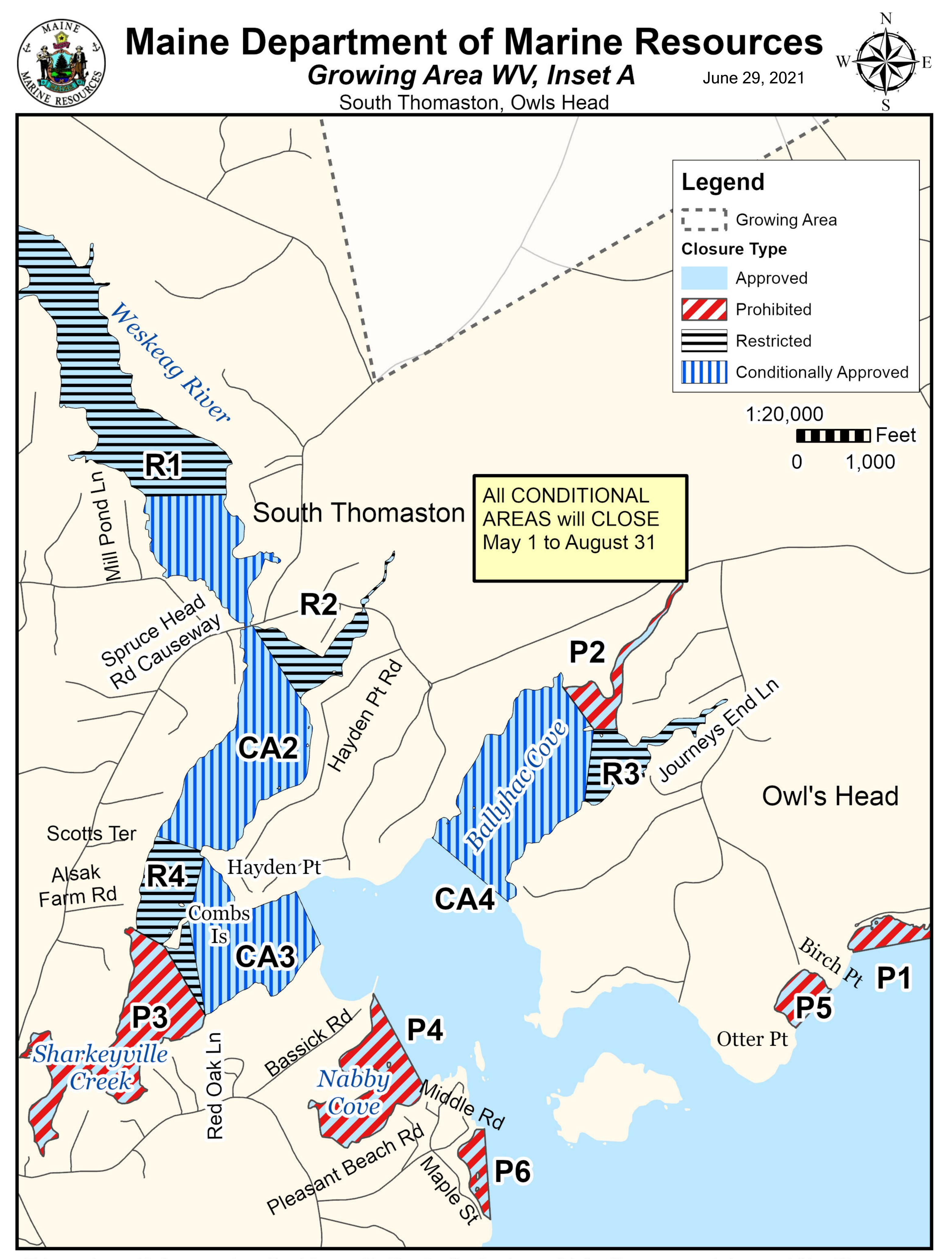
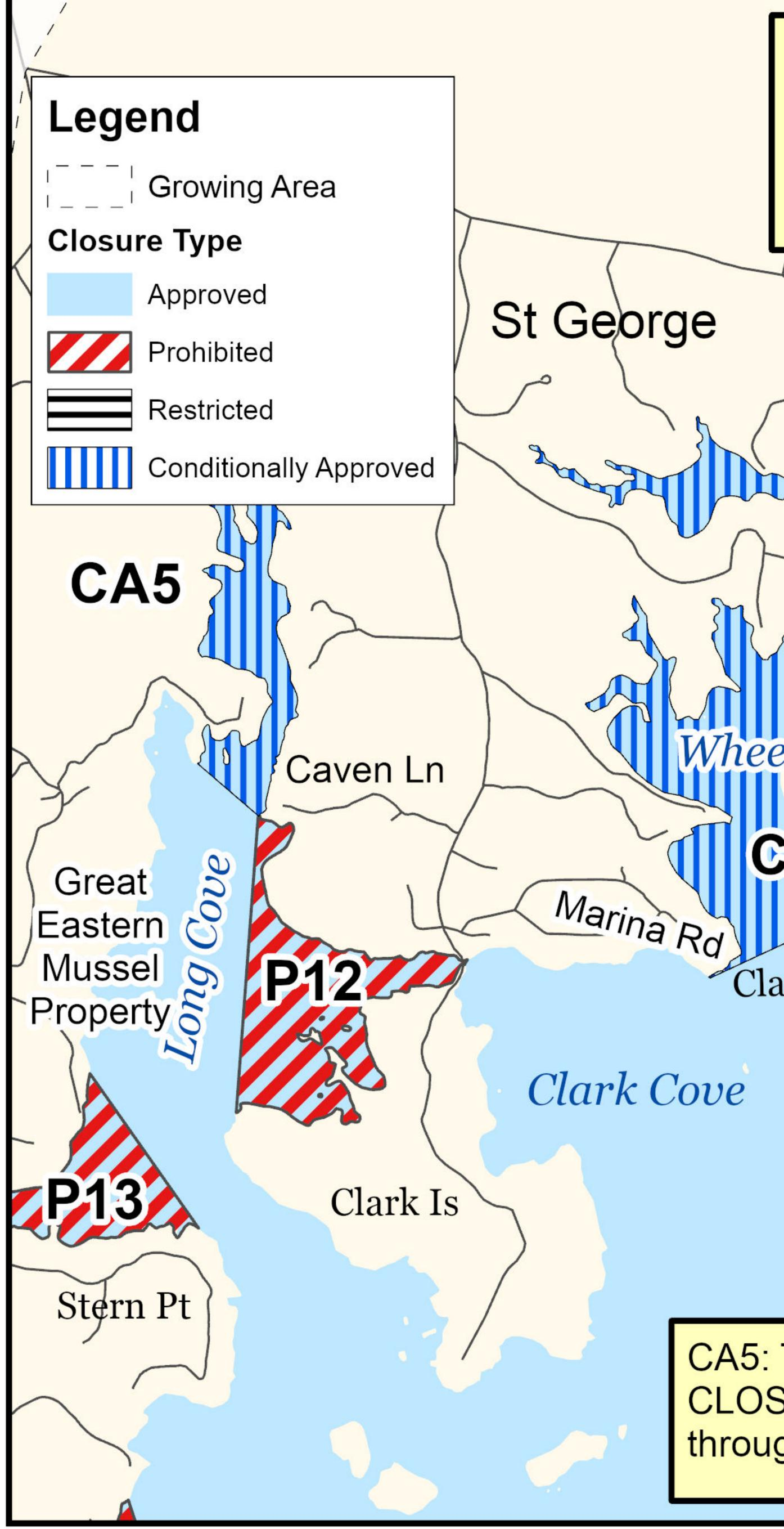


This map is provided as a courtesy. Read the provided legal notice for closure details. Closures are not shown outside of the designated growing area. Maritime navigational aids are for reference only and are not suitable for maritime navigation.



This map is provided as a courtesy. Read the provided legal notice for closure details. Closures are not shown outside of the designated growing area. Maritime navigational aids are for reference only and are not suitable for maritime navigation.

Maine Department of Marine Resources Growing Area WV, Insets B



are for reference only and are not suitable for maritime navigation.

South Thomaston, Owls Head, Saint George

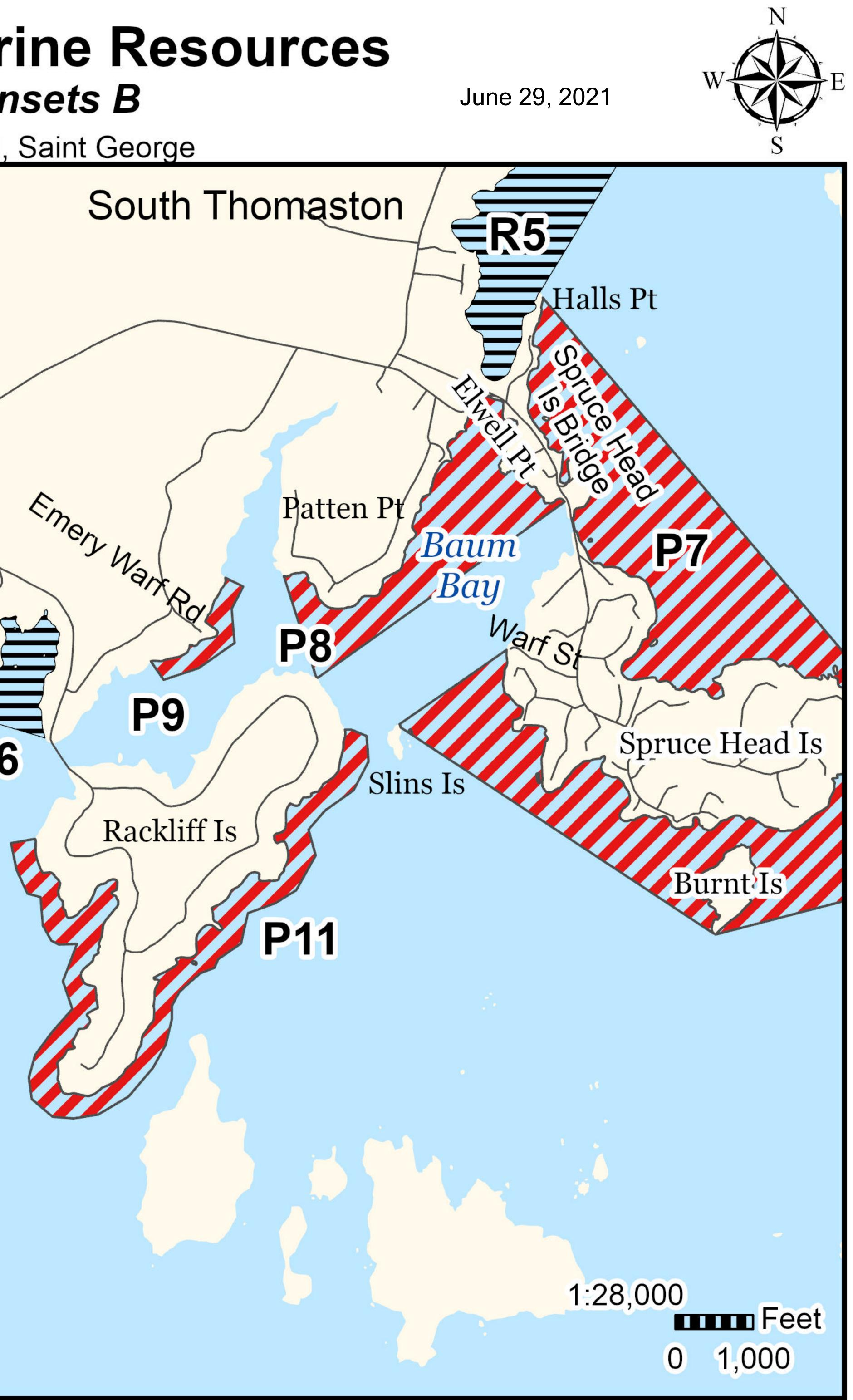
CA1: This area will **CLOSE** when rainfall meets or exceeds 1" in a 24 hour period St George P10 R6 CA

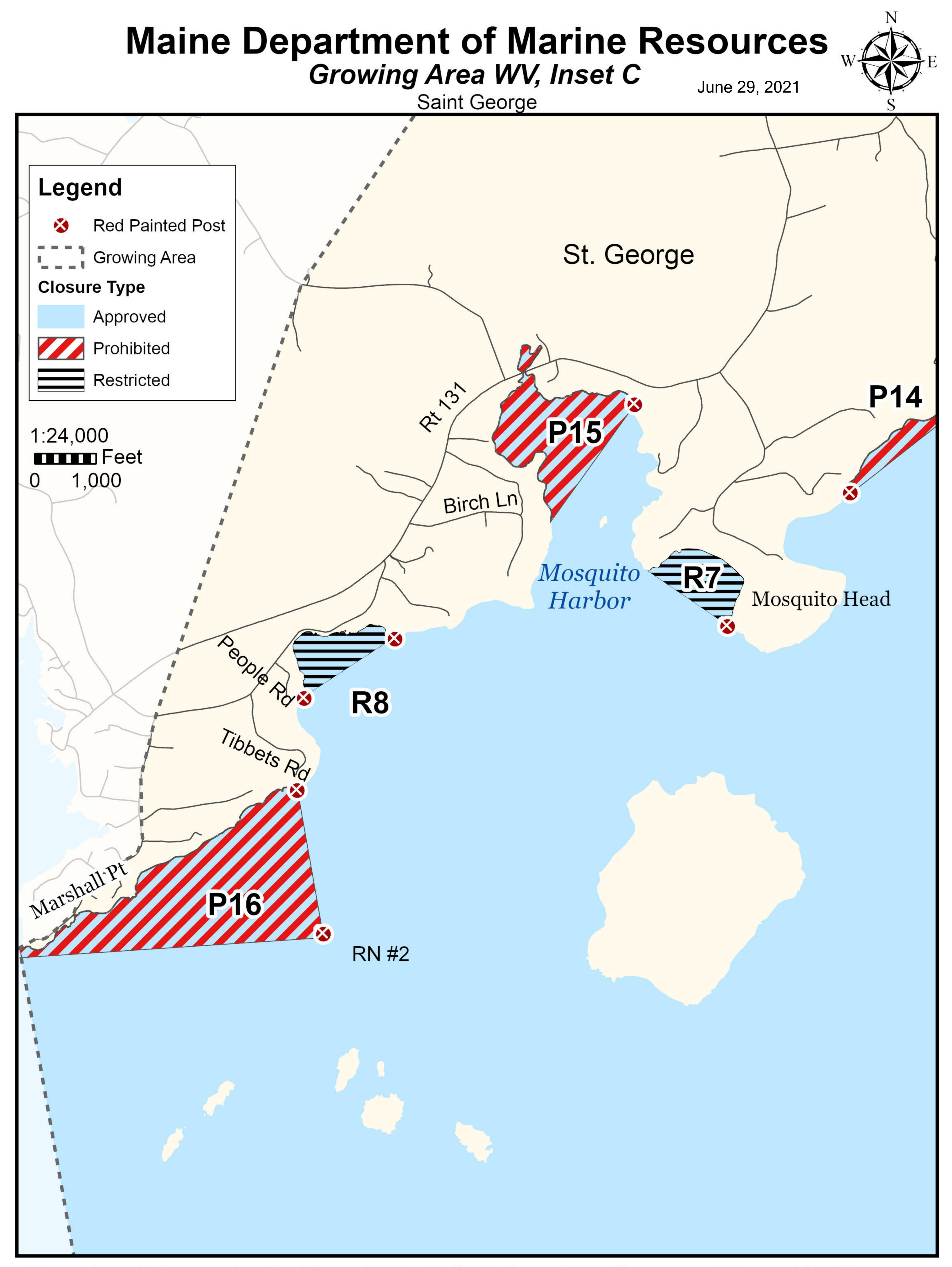
Clark's Pt

Clark Cove

CA5: This area will **CLOSE** from June 1 through August 31

This map is provided as a courtesy. Read the provided legal notice for closures are not shown outside of the designated growing area. Maritime navigational aids





This map is provided as a courtesy. Read the provided legal notice for closure details. Closures are not shown outside of the designated growing area. Maritime navigational aids are for reference only and are not suitable for maritime navigation.