# STANDARD LEASE APPLICATION: NON-DISCHARGE

# 1. APPLICANT CONTACT INFORMATION

Applicant	Ocean's Balance			
Contact Person	Mitchell Lench			
Address	PO Box 2150			
City	South Portland			
State, Zip	Maine, 04116			
County	Cumberland			
Telephone	917-319-5887			
Email	mlench@oceansba	alance.com		
Type of Application	Draft A		[subn	Final Application  nitted after scoping session]
Dates	Pre-Application Meeting: 3/15/22	Draft Applicati Submitted: 3/2		Scoping Session: t.b.d.
Payment Type	Draft Application:  ⊠ Check (included) □ Credit Card		_	oplication: k (included)   Credit

# 2. PROPOSED LEASE SITE INFORMATION

Location of Proposed Lease Site		
Town	Long Island	
Waterbody	Casco Bay	
General Description	West of Cow Island Ledge	
(e.g. south of B Island)		
	Lease Information	
Total acreage requested	4 acres	
(100-acre maximum)		
Lease term requested	20	
(20-year maximum)		
Type of culture (check	Bottom (no gear)	
all that apply)	Suspended (gear in the water and/or on the bottom)	
Is any portion of the		
proposed lease site	☐ Yes ☒ No	
above mean low water?		

# 3. GROWING AREA DESIGNATION

Growing Area Designation (e.g. WL):	WI
Growing Area Section (e.g. "A1"):	A

## 4. SPECIES INFORMATION

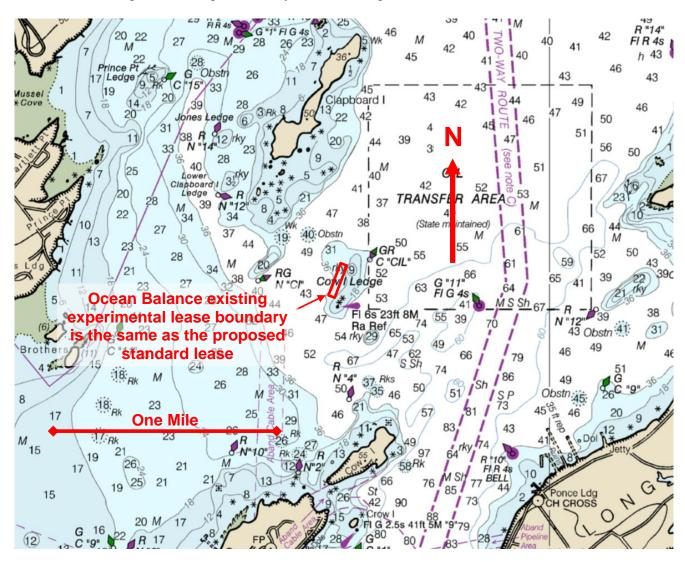
**A.** Please complete the table below and add additional rows as needed.

Name of species to be cultivated	Name and address of the source of seed stock or juveniles	Maximum number (or biomass) of organisms you anticipate on the site at any given time
1. Saccharina latissima (sugar kelp)	Ocean's Balance Hatchery, c/o Bigelow Labs, 60 Bigelow Dr., East Boothbay, ME	26,180 feet of seed lines (all species combined)
2. Saccharina latissimi forma angustissima (skinny kelp)	Ocean's Balance Hatchery, c/o Bigelow Labs, 60 Bigelow Dr., East Boothbay, ME	26,180 feet of seed lines (all species combined)
3. Alaria Esculenta (winged kelp)	Ocean's Balance Hatchery, c/o Bigelow Labs, 60 Bigelow Dr., East Boothbay, ME	26,180 feet of seed lines (all species combined)
4. Palmaria palmata (dulse)	Ocean's Balance Hatchery, c/o Bigelow Labs, 60 Bigelow Dr., East Boothbay, ME	26,180 feet of seed lines (all species combined)
5. Ulva lactuca (sea lettuce)	Ocean's Balance Hatchery, c/o Bigelow Labs, 60 Bigelow Dr., East Boothbay, ME	26,180 feet of seed lines (all species combined)

<b>B</b> . Do you intend to possess, transport, or sell whole or roe-on scallops? $\square$ Yes	No
---	----

#### 5. VICINITY MAP

Cow Island Ledge is submerged and only visible during extreme low tides.

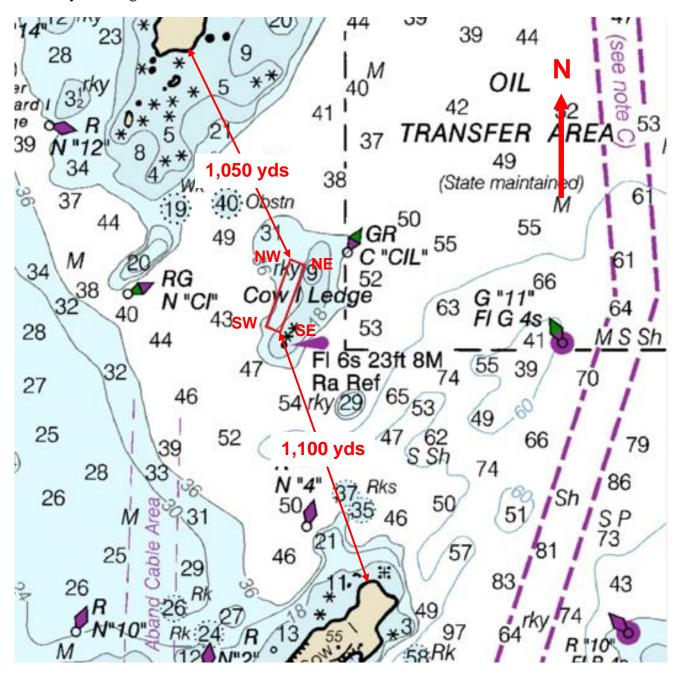


## 6. BOUNDARY DRAWING

## Coordinate Description

Southeast corner Latitude 43° 42' 12" Longitude 70° 11' 20" Northeast corner Latitude 43° 42' 21" Longitude 70° 11' 15" Northwest corner Latitude 43° 42' 22" Longitude 70° 11' 18" Southwest corner Latitude 43° 42' 13" Longitude 70° 11' 22" Datum WGS84

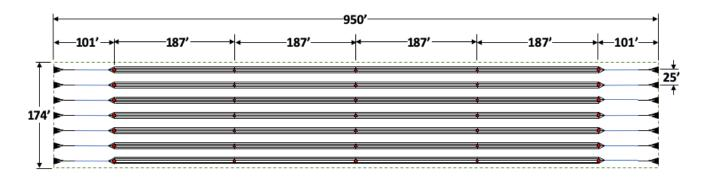
# **Boundary Drawing**



#### 7. SITE DEVELOPMENT

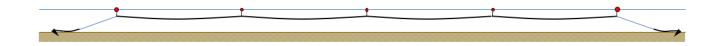
# A. Gear Information

## 1.a. Gear Drawing: Plan View (units in feet)

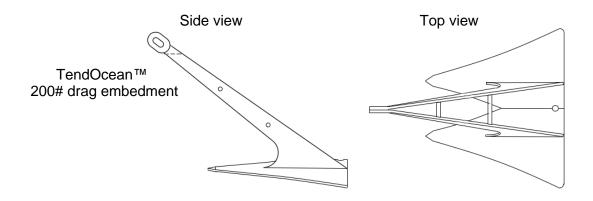


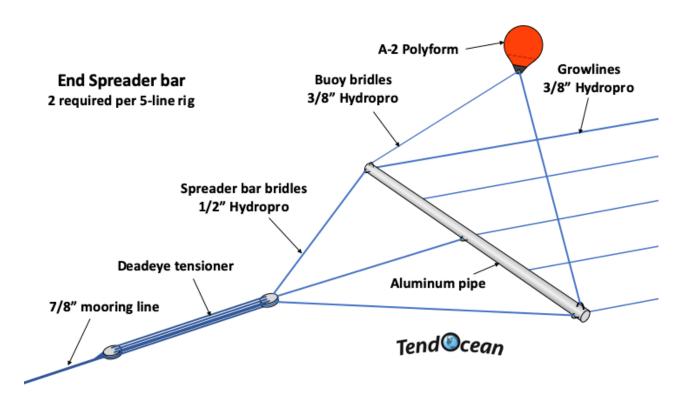
Seven 5-line arrays are shown. Each array is 950' long by 10' wide with the central growline portion being 748' long. Each array is supported by a 200-pound TendOcean drag-embedment anchor. Each array is spaced 25' on-center providing a gap of 15' between each array.

# 1.b. Gear Drawing: Side View

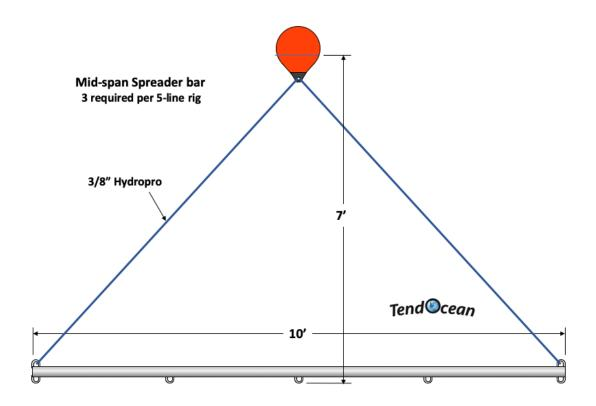


## 1.c. Gear Drawing: Anchor





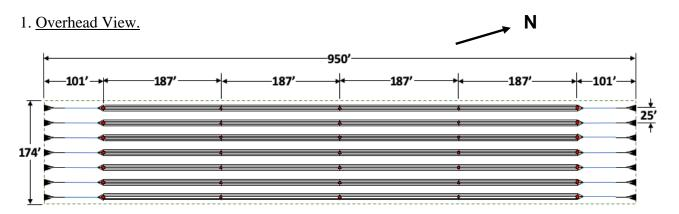
1.e. Gear Drawing: Mid-span spreader bar



2. <u>Gear Table</u>: List and describe each individual gear type that you will use in the table below. (e.g. polar circles, marine algae longline, oyster cages, moorings, mooring lines, buoys, etc.).

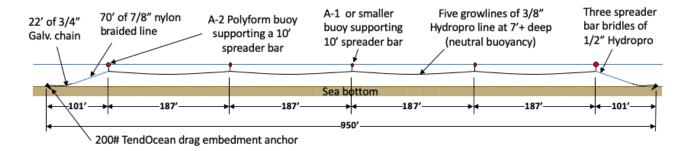
Specific Gear Type	Dimensions	Time of year gear will be deployed	Maximum amount of this gear type that will be deployed on the site	Species that will be grown using this gear type
TendOcean 5- line spreader bar array	950' x 10'	Earliest deployment November 1. Latest removal May 31.		Saccharina latissima (sugar kelp) Saccharina latissimi forma angustissima (skinny kelp) Alaria Esculenta (winged kelp) Palmaria palmata (dulse) Ulva lactuca (sea lettuce)

## B. Maximum Structure and Mooring System Schematic



The seven 5-line arrays make full use of the 950-foot x 174-foot lease boundary. Each array will be supported by a total of five surface floats. The outer two will be A-2 Polyform inflatables while the other three, spaced 187' apart will be smaller buoys, either foam, rigid, or inflatable. The two outer arrays will have crown buoys over each anchor, marking the four corners of the lease. Those crown buoys on the NW and SW corners will also be fitted with radar reflectors.

#### 2. Cross-Section View.



During the months from June through October, all gear will be removed except the anchors, the mooring chain, and a portion of the mooring lines sufficient to reach them at low tide. These offseason mooring components will be interconnected, then will rest on the seabed with a single pick-up buoy for fall retrieval. The four crown buoys on the four outermost anchors, two with radar reflectors, will remain in place throughout the year marking the boundary of the lease during the winter growing season and marking the narrow portion of bottom with gear remaining along the 174-foot north and south boundaries of the lease.

## C. On-Site Support Structures

1. Describe structures such as barges, sheds, etc., to be located on-site. Provide a schematic
and indicate the dimensions, including height above sea level, materials, etc.
No support structure
2. Describe the storage and use of oil, gasoline, or other hazardous materials on site. If
petroleum products are to be stored on site, provide a spill prevention plan.
No storage

## D. Gear Color

Provide the color of the gear and structures proposed to be used at the lease site.

The outer mooring buoys will be red A-2 Polyform buoys or equivalent
The line floatation buoys will be white or red foam, rigid, or inflatable buoys
The crown buoy corner markers will be white or red rigid buoys

#### E. Equipment Layout

Only the buoys described above will be visible during the November to June growing season. During the Summer and early Fall when the gear is removed there will be only the four corner markers and the two mooring-pickup buoys.

#### F. Marking

Will you be able to mark your site in accordance with DMR regulations, Chapter 2.80? In	
part, this requires marker buoys which clearly display the lease ID and the words SEA FAR	M
to be located at each corner of the lease.	
⊠ Yes □ No	

# 8. PRODUCTION ACTIVITIES

<b>A.</b> Please explain your proposed seeding activities. What months will seeding occur and how often will you be onsite to seed during this time.
The seeding of all species will be done during November and December and harvesting will take place from April to June. It is anticipated that a maximum of 3 days will be needed for seeding and a maximum of 10 days will be needed for harvest.
<b>B.</b> Please explain your proposed tending/maintenance activities.
Equipment and ropes are removed, cleaned, and taken ashore at the end of the season. Prior to re-deployment an additional cleaning will be done prior to putting the lines, spreader bars, bridles, buoys, and growlines back in the water in the fall/winter.
C. How frequently will you visit the site for routine tending/maintenance (i.e. flipping cages, etc.)?
Once lines are seeded they will be checked every two weeks or possibly more frequently if there is a major storm.
<b>D.</b> Describe the harvesting techniques you will use. If you plan on using a drag, please provide the dimensions.
The longlines will be run through a winch on a 32' boat and cut into tote bags. No dragging will occur.
<b>E.</b> How often will you be at the site during harvesting periods?
Daily during daylight and depending on the weather, for a maximum duration of ten days
<b>F.</b> Will gear be on the site year-round? ⊠ Yes □ No
<b>G.</b> Describe any overwintering or "off season" plans for the site. For example, will you remove gear from the site and/or deploy gear in different areas within the proposed site? Please include where gear or product will be located if removed from the site.
Only the anchors, chains and a portion of the mooring lines will remain on site during the off season. This gear will rest on bottom with a single pick-up buoy at each end of the site marking the location of the seven anchors and facilitating re-deployment in the Fall. The removed gear will be stored on land at Ocean's Balance's storage facility. The four outermost anchors will include crown buoys year-round to mark the perimeter of the site. The two western-most of these marker buoys will include radar reflectors.

**H.** Please provide details on any predator control techniques you plan to employ, including the use of bird deterrents. Will you use commercially available or custom equipment? If commercially available equipment, please include the brand and model names. If custom equipment, please attach a detailed schematic that includes the dimensions, materials, and function of the equipment.

N/A

#### 9. NOISE AND LIGHT

**A.** What type of boats will be used on the site? When and how often will these vessels be on the site?

22' skiff and a 32' boat at harvest. The boats will be onsite at planting, harvesting, and every few weeks to check lines during the growing season.

**B.** What type of powered equipment (e.g. generator, power washer, grading equipment, barges, etc.) will be used on the site? When and how often will the equipment be used?

N/A

**C.** Specify how you intend to reduce noise levels from the boats and other powered equipment.

The outboards have standard underwater exhaust and are relatively quiet.

**D.** Provide the number, type (whether fixtures are shielded), wattage and location of lights, other than those used for navigation or marking, that will be used at the proposed lease site.

No lights will be used as harvesting, etc. will be done during daylight hours.

**E.** Indicate under what circumstances you might work at your site beyond daylight hours.

We do not anticipate working beyond daylight hours.

#### 10. CURRENT OPERATIONS

**A.** Describe your existing aquaculture operations, including the acronyms of all active leases and/or licenses.

Ocean's Balance has been farming kelp in Casco Bay since 2016 and it has been operating an experimental lease on this Cow Island site since 2018. Currently, Ocean's Balance doesn't have active leases other than Cow Island.

**B.** What are your plans for any existing leases and/or Limited Purpose Aquaculture (LPA) licenses if the lease is granted? Will any existing leases and/or LPA licenses be relinquished if the lease is granted? If so, please indicate which ones.

This will replace our experimental lease CASClx.

#### 11. ENVIRONMENTAL CHARACTERIZATION

**Directions**: Using your knowledge of the area, describe the environment of the proposed lease site. Be sure to include units of measurement in your answers (i.e. feet, cm/s).

- **A.** What are the approximate depths at mean low water?
- 24 feet at mean low water
  - **B.** What are the approximate depths at mean high water?
- 34 feet at mean high tide.
  - C. Provide the approximate current speed and direction during the ebb and flow.

Tide changes and proximity to Cow Island Ledge cause the tidal currents to come from several directions depending on the severity of the tides. Velocities are typically less than 1.5 knots.

- **D.** The following questions (D.1 through D.6) may be answered in writing or by submitting a video. If you plan to submit a video, please contact the Department prior to video collection.
  - 1. What are the bottom characteristics (mud, sand, gravel, rock, ledge or some mix, etc.)?

The bottom is predominately mud.

2. Describe the bottom topography (flat, steep rough, etc.).

Relatively flat trending deeper towards the southwest corner.

3. Describe marine organisms by species or common names. Based on your personal observations or other sources of information, are these species abundant, common, or We have no direct knowledge of the bottom-dwelling organisms but assume it to typical of the general area. It is not an area of much lobster or recreational fishing. **4.** Are there shellfish beds or fish migration routes in the surrounding area? If so, please describe. Limited seasonal lobster migrations through the site during July and October. 5. Describe the presence and extent of submerged aquatic vegetation, i.e. eelgrass, within the proposed lease area. Please include the date of this observation along with the method of observation. If submerged aquatic vegetation is observed, please also describe the abundance below and sketch the limits of the beds in the vicinity map. None observed. **6.** Describe the general shoreline and upland characteristics (rocky shoreline, forested, residential, etc.) The proposed lease site is off of the ledge of Cow Island, which has a rocky shoreline. There are no houses on Cow Island. The other nearby island is Clapboard Island with a similar rocky shoreline. E. Is your proposed lease located within a Maine Department of Inland Fisheries and Wildlife designated Essential Habitat? ☐ Yes ⊠ No 12. EXISTING USES **A.** Describe the existing uses of the proposed area in questions A.1 through A.5 below. Please include the a) type b) time of year c) frequency and d) proximity to the lease site for each existing use. **1.** Commercial Fishing Fishing/lobstering is not conducted in this immediate area during the kelp growing season. **2.** Recreational Fishing Recreational fishing is not active in the lease area during the kelp growing season. 3. Boating Activities (please also include the distance to any navigable channel(s) from your proposed site at low water) Recreational boating activity takes place primarily during the summer months when the lease is inactive. There is little activity this close to Cow Island Ledge. It 3/4 of a mile to the West of the main navigation channel to Cousins Island.

**4.** Ingress and egress (i.e. coming and going) of shorefront property owners within 1,000 feet of the proposal (e.g. docks, moorings, landing boats on shore, etc.)

There are no riparian owners using the area for ingress or egress. The site is more than 3,000 feet from any shorefront.

**5.** Other uses (kayaking, swimming, etc.)

There is no kayaking, swimming, or recreational activities that are conducted in the area of the proposed lease site during the kelp growing season.

**B.** Are there private docks, moorings, or other access points within 1,000 feet of the proposed lease? If yes, please include approximate distance from the proposed lease.

No

**C.** Are there public beaches, parks, docking facilities or federally, state, or municipally conserved lands within 1,000 feet of the proposed lease site? If yes, please describe and include approximate distances from proposed lease.

No

**D.** Are there any Limited Purpose Aquaculture (LPA) licenses or aquaculture leases within 1,000 feet of your proposed lease site? If yes, please list their acronyms below.

Our existing experimental lease within the site boundary and we seek to replace that activity with the proposed standard lease. There are no other LPAs or other aquaculture leases within 1,000 feet of the proposed lease site.

#### 13. EXCLUSIVE USE

If your lease is granted, what activities would you request be excluded from occurring within the boundaries of the lease site? In your answer please address applicable commercial and recreational fishing, boating activities, and other activities you listed in the 'Existing Uses' section of this application.

We request exclusive use during the growing season from November 1 through May 31 for commercial or recreational fishing, commercial or recreational farming, or boat anchoring. The growlines are 7' deep or greater allowing the passage of boats over the farm. The buoys will provide clear marking of the site boundaries and of the gear when present.

#### 14. RIPARIAN LANDOWNERS AND SITE ACCESS

**A.** The lease is not within 1,000ft of shorefront land

B. Will your access to the lease area be across riparian land?

☐ Yes ☒ No

C. How will you access the proposed site?

By boat.

D. How will your proposed activities affect riparian ingress and egress?

N/A

#### 15. TECHNICAL CAPABILITY

Provide information regarding professional expertise. Attaching resume or documentation of practical experience necessary to accomplish the proposed project would satisfy this requirement.

Ocean's Balance is a vertically integrated seaweed business with substantial aquaculture experience on its team. It has been operating kelp farms since 2016. People with marine engineering, boating, and aquaculture experience will operate this lease site.

## 16. FINANCIAL CAPABILITY

## A. Financial Capability

Please provide documentation to show you have the financial resources to implement the proposal. For example, you may submit a letter from a financial institution or funding agency indicating that you have an account in good standing, or their willingness to commit funds.

**Note:** Any financial information you submit with your application is part of the public record. Please exercise discretion when submitting financial information.

Ocean's Balance is a financially secure company with 7 full-time employees and is currently looking to hire 2 more people. It has external funding provided by a third-party investor and it banks with Saco & Biddeford. It sells its seaweed products to retail chains such as Whole Foods and Hannaford as well as to ingredient buyers, etc.

	100 miles	The second	5221000000
12	Cost	Hetm	mates
10.	CUSE.	A contract	HIGHES

DIVAIIII	tely \$10,000 per annum.	
	ACCOUNT OR PERFORMANCE BON tegory that describes your operation:	ND
Check Here	Lease Category	Amount of Required Escrow or Performance Bond
	No gear/structure, no discharge	
	No gear/structure, discharge	\$500.00
	≤ 400 square feet of gear/structure, no discharge	\$1,500.00
$\boxtimes$	>400 square feet of gear/structure, no discharge	\$5,000.00*
	Gear/Structure, discharge	\$25,000.00
tchell Le	rease the bond/escrow requirements for leases with reach have read DMR Aquaculture Regulation is granted by DMR, I will either open an g	ns Chapter 2.64(10) (D) and if this
tchell Le osed leas in the a	nch have read DMR Aquaculture Regulation is granted by DMR, I will either open an grount determined by the lease category.	ns Chapter 2.64(10) (D) and if this scrow account or obtain a performa
tchell Le osed leas , in the a	nch have read DMR Aquaculture Regulation is granted by DMR, I will either open an granted by the lease category.	ns Chapter 2.64(10) (D) and if this scrow account or obtain a performa
tchell Le osed leas , in the a	nch have read DMR Aquaculture Regulation is granted by DMR, I will either open an grount determined by the lease category.	ns Chapter 2.64(10) (D) and if this
in the a  MA  hell Len  output  number of the service of the s	nch have read DMR Aquaculture Regulation is granted by DMR, I will either open an granted by the lease category.	as Chapter 2.64(10) (D) and if this scrow account or obtain a performa a performa Date  gn this section indicating that they were the space below for additional
tehell Lease osed lease, in the a hell Lease ons listed rinted nations (	nch have read DMR Aquaculture Regulation is granted by DMR, I will either open an granted by the lease category.  ch, CEO  AL APPLICANTS: Each applicant must sign account or obtain a performance bond. Using the count of the co	and this section indicating that they was the space below for additional hall pages, if necessary.  have read DMR Aquaculture are is granted by DMR, I will either

# 18. APPLICANT SIGNATURE PAGE

Printed name: Mitchell Lench

I hereby state that the information included in this application is true and correct. I have also read and understand the requirements of the Department's rules governing aquaculture and the application instructions pertaining to the standard lease process.

	·m. 71	Date: 3/29/2021
Signat	ture: 1990 /2/	Date: 5/27/2021
depart up any statem contai	ment or agency of the Unite trick, scheme, or disguises tents or representations or n	hat: Whoever, in any manner within the jurisdiction of any distates knowingly and willfully falsifies, conceals, or covers a material fact or makes any false, fictitious or fraudulent akes or uses any false writing or document knowing same to dulent statements or entry, shall be fined not more than an five years or both.
Note:	All applicants must sign a signatures are required. Corporate applicants, plea	nd date this page, Please use the space below, if additional se be sure to include the title(s) (i.e. President, Treasurer, etc.) to on the company's behalf.
Addi	tional Applicant:	
Pı	rinted name:	
T	itle (if corporate applicant):	
19. L	ANDOWNER/MUNCIPA	PERMISSION REQUIREMENTS (if applicable) ite is intertidal, you need to complete the steps outlined below

16 | Page

N/A



# MAINE DEPARTMENT OF MARINE RESOURCES

Aquaculture Division, 21 State House Station, Augusta, ME 04333-0021 (207) 624-6567

# CORPORATE APPLICANT FORM For Standard and Experimental Aquaculture Lease Applications

Corporations or partnerships that apply for aquaculture leases in the State of Maine must complete this form. Corporations must submit information as requested under <u>A. Corporate Applicant</u>. Partnerships must submit information as requested under <u>B. Partnership Applicant</u>.

A. Corporate Ap	plicant
-----------------	---------

1. Name of Corporation:

Note	You must attach a copy	of the Articles of	of Incorporation (	Inc.) or Cer	tificate of F	Cormation
(LLC	) to your application.					

Ocean's Balance

1		
2. Date of incorporation:5/2	23/2016 State of incorporation:N	ſE
3. List the names, addresses, and	titles of all officers:	
Name	Address	Title
Mitchell Lench	15 Lighthouse Point Rd., Cape Elizabeth, ME 04107	CEO, President
Lisa Scali	64 West. St., Portland ME 04102	Secretary

# Please use additional sheets if necessary and attach to the application.

#### 4. List the names and addresses of all directors/members:

Name	Address
	Same as above
Mitchell Lench	
	Same as above
Lisa Scali	
Whitt Barnard	455 Potamska Rd, South Dartmouth 02748
John Soukas	Regus One Marina Park Drive, suite 1410, Boston, MA 0210

Please use additional sheets if necessary and attach to the application.

5. Has the corporation, of for Maine lands in the pa		ockholder, director, or officer applied Yes No	l for an aqı	uaculture lease	
If you selected "gapplication or lea	-	ease indicate who applied for the leas	e and the s	tatus of the	
		of all stockholders who own or contra stage of outstanding stock currently o			
Name		Address		Percentage of Owned Stock	
Mitchell Lench		15 Lighthouse Point Rd. , Cape Eliz ME 04107	zabeth,	54	
Lisa Scali		64 West. St., Portland ME 04102		17	
Norfolk Green Venture	es s	Regus One Marina Park Drive, suite Boston, MA 0210	e 1410,	20	
directly or beneficially,	in any or e leases	of stockholders, directors, or officers ther Maine aquaculture leases, as wel attributed to each such person based e, write, "None."	ll as the qu	antity of acreage	
Name	Addre	ss	Lease Acronym	Acreage	
None					
Please use additional sl	heets if	necessary and attach to the applica	tion.		
ever been arrested, indic	ted, con	ficer, director, member, or shareholded victed of, or adjudicated to be responsible mental protection law, whether state	sible for a	ny violation of	
		2			

If you selected "yes", please provide details.

В.	Partn	ership	Api	plica	nt

**Note:** You must attach a copy of either the Certificate of Limited Partnership or documentation of the formation of a General Partnership to your application.

1. Name of Partnership	:		
2. Date of formation: _	State of partnership	o:	_
3. List the names, addre	sses, and ownership shares of all partner	rs:	
Name	Address		Ownership Shares
Di	heets if necessary and attach to the ap		
past? Yes No  If you selected " application or les  5. List the names and ad	yes," please indicate who applied for the ase.  Idresses of any partner owning an interesculture leases, as well as the quantity of	e lease and the statu	s of the beneficially,
	outed to each such person, based on their		
Name	Address	Lease Acronym	Acreage

Please use additional sheets if necessary and attach to the application.

6. Has the partnership or any partner been arrested, indicted or convicted of or adjudicated to be
responsible for any violation or marine resources or environmental protection law, whether State
or Federal?
☐ Yes ☐ No
If you selected "yes", please provide details.



March 29, 2022

RE: Proof of Financial Capability

Dear Whom It May Concern,

Ocean's Balance, Inc has been a customer with Saco Biddeford Savings Institution since 2016. The accounts for Ocean's Balance are and have always been in good standing. The business has showed steady growth in their accounts.

If you have any questions, please follow up with Mitchell Lench.

Amy m richards

Sincerely,

Amy Richards Customer Service Officer 601 Broadway South Portland, ME 207-602-7650



