
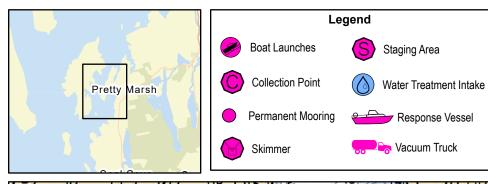
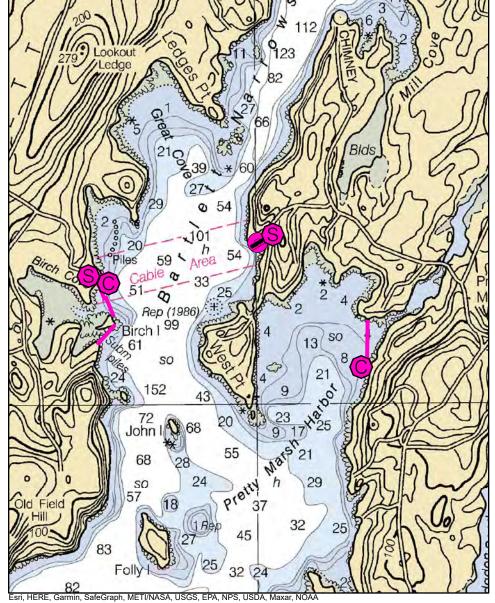
C-33-2

Bartlett Narrows: Pretty Marsh Harbor & Birch Cove Mount Desert, ME







C-33-2 Bartlett Narrows: Pretty Marsh Harbor & Birch Cove

Ebb

Town Mount Desert

Latitude 44° 20.211' N Longitude 68° 24.548' W

11

Approx. Tidal Range (feet)

Max Current (knots) Flood < 1 knot

Source Local knowledge estimate

Port Region Penobscot Bay
NOAA Chart # 13316 1

ESI Map # 21D

EVI Map #

DeLorme Map # (2019) 16 B2

60, 61

Resources At Risk

ESI Primary Shoreline Type Mixed sand and gravel beaches (5)

ESI Secondary Shoreline Type Exposed tidal flats (7)

Environmental Concerns Salt marsh, sheltered flats, eelgrass, shellfish beds

Archaeological Conflicts No conflict as designed. Deviations from GRS design will require MHPC review. Contact MHPC at (207) 287-

2132

Strategy Information

Strategy Purpose To exclude / divert oil from inner Pretty Marsh Harbor, which is first priority. Secondary strategy is to exclude /

divert oil from Birch Cove.

Staging Areas Bartlett Narrows boat launch, Bartlett Landing Road, Mount Desert or private landing on Bartlett Island owned by

Rockefeller family.

Site Access Bartlett Narrows boat launch or private landing on Bartlett Island

Nearest Boat Ramp Same as staging areas

Collection Points Pretty Marsh Harbor: Primary purpose is exclusion, but aerial photo shows a building on the shoreline at the

southern end of the strategy. Nearest address: 37 Tc North, Mount Desert

Birch Cove: Possibly from private boat launch on Bartlett Island. Southern piece of boom is exclusion only.

Special Instructions Caution with submerged pilings and cable area on Birch Cove

Work Assignment Place two 500 foot lengths of boom across inner Pretty Marsh Harbor.

Place two 400 foot lengths of boom from Birch Island to northern shoreline of Birch Cove. Note cable area on chart. Place a 500 foot length of boom from Birch Island to southern shoreline. Note submerged piles on chart.

Recommended Equipment / Resources

Length of Boom (feet) 2300

Recommended Equipment (Minimum) Pretty Marsh Harbor:

2 - anchor systems: 35 lb. Danforth or equivalent and line for 3:1 scope plus tag lines and buoys.

2 - shoreside connections

1 - vacuum truck or skimmer and storage

2 - workboats with minimum 90 hp

2 - boat operators

4 - laborers

Type of Boom 12" - 18" containment boom

Birch Cove:

2 - anchor systems: 35 lb. Danforth or equivalent and line for 3:1 scope plus tag lines and buoys.

2 shoreside connections

2 - shoreside connections

1 - vacuum truck or skimmer and storage

2 - workboats with minimum 90 hp

2 - boat operators

4 - laborers

Unless otherwise indicated, the boom length given is the distance measured on the chart. Actual length required may vary with conditions.

Last Desktop Validation: 1/16/2019 Last Field Visit Last Field Test:	p Validation: 1/	./16/2019 Last	: Field Visit	Last Field Test:	
--	------------------	----------------	---------------	------------------	--