

January 25, 2019

Mr. Bill Hinkel Land Use Planning Commission Department of Agriculture, Conservation and Forestry 18 Elkins Lane Augusta, Maine 04330

Mr. James R. Beyer
Maine Department of Environmental Protection
Division of Land Resources Regulation
106 Hogan Road
Bangor, ME 04401

RE: New England Clean Energy Connect Project
Project Design Modification & Beattie Pond Photosimulations

Dear Mr. Hinkel and Mr. Beyer:

Central Maine Power Company (CMP) has evaluated the engineering design associated with transmission line structures adjacent to Beattie Pond in Lowelltown Township on the proposed New England Clean Energy Connect (NECEC) Project. CMP has determined that lowering the structure closest to Beattie Pond (a Management Class 6, remote pond) by 39 feet is feasible. CMP is proposing this redesign to reduce the overall visual impact from the pond; as a result of this redesign, the Project will be minimally visible by recreational users on the pond.

Please find the attached photo simulation package that includes views of the original (September 2017) design and views of the proposed redesign depicting the reduced visibility associated with the new design.

If you have any questions regarding this submittal, please give me a call at (207) 629-9717 or email gerry.mirabile@cmpco.com.

middle

Sincerely,

Manager - Environmental Projects

Environmental Permitting AVANGRID Networks, Inc.

Enclosures

cc: MDEP Service List; LUPC Service List File: New England Clean Energy Connect





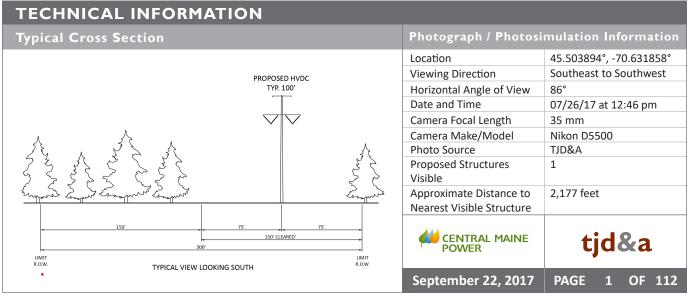


September 2017 Proposed Conditions: Panoramic view looking southeast to southwest from the northern end of Beattie Pond toward the proposed HVDC transmission line. Beattie Pond is a Management Class 6, Remote Pond. The tops of one structure and conductors will be visible at a distance of 1,300' +/- from this viewpoint. Existing topography and shoreline vegetation will screen the rest of the Project from view. Merrill Mountain is visible on the right side of the image. See Appendix B: Study Area Photographs for additional images.

The original September 2017 caption incorrectly noted the distance between the closest structure and the viewpoint as 1,300 feet, but that distance is actually the approximate distance between the closest structure and the edge of the pond.







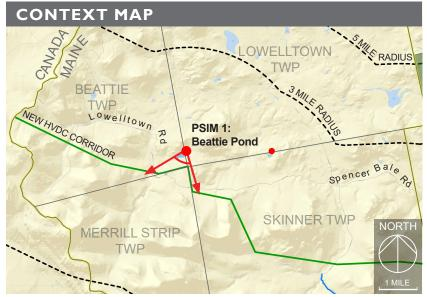


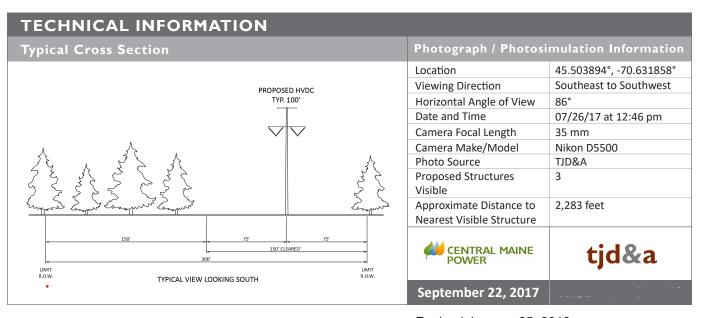


January 25, 2019 Proposed Conditions: Panoramic view looking southeast to southwest from the northern end of Beattie Pond toward the proposed HVDC transmission line as revised January 25, 2019. Beattie Pond is a Management Class 6, Remote Pond.

By re-engineering the transmission structures near Beattie Pond, the height of the closest structure (# 3006-794) has been reduced by approximately 39 feet below the structure height shown on the September 2017 original submission (see previous page). While a small portion of the top of the structure will still be visible above the treeline from a few areas on the pond, the structure will not appear above the skyline and will therefore be considerably less visually prominent, if it is noticeable at all. The top of Structure 3006-793 will be seen directly behind Structure 3006-794 from this viewpoint on the pond. Also, as a result of the re-engineering, a smaller portion of Structure 3006-795 will be visible above the treeline. In total, the tops of three HVDC structures and their shield wires will be visible just above the treeline, but will no longer be seen against the sky. The self-weathering steel used for the structures will minimize contrasts with the surrounding wooded hillside. Existing topography and shoreline vegetation will screen the rest of the Project from view. The re-engineered design will result in a reduced overall visual impact from the Pond and, as a result, the Project will be minimally noticeable from recreational users on the pond.















PAGE 3 OF 112














January 25, 2019 Proposed Conditions: Normal view looking southwest from Beattie Pond toward the proposed HVDC transmission line. Based on the re-engineered design, the top of Structure 3006-793 will be seen directly behind Structure 3006-794 from this viewpoint on the pond (on the left in image), and the top of Structure 3006-795 and shield wires will be visible (in the center of image) just above the treeline.





January 25, 2019 Proposed Conditions: Normal view looking southwest from Beattie Pond toward the proposed HVDC transmission line. Based on the re-engineered design, the top of Structure 3006-793 will be seen directly behind Structure 3006-794 from this viewpoint on the pond (on the left in image), and the top of Structure 3006-795 and shield wires will be visible (in the center of image) just above the treeline.