#### www.parksandlands.com Bureau of Parks and Lands

Agriculture, Conservation and Forestry To ine Department of



**Yild and Scenic River** e uo Zailbbeq sinosl



# WATERWAY **SSENDERNESS** HLAGASH

#### AROOSTOOK COUNTY REGION

#### DIRECTIONS

Access to the Waterway is over private roads that are managed and maintained by the landowners, organized together as North Maine Woods, Inc. They monitor vehicle access through a series of checkpoints. Fees are charged. Northern Access from Michaud Farm Latitude / Longitude: 46.952517/-69.195286

Southern Access fr Latitude / Longitude: 46.170889/-69.208944

Fees

North Maine Woods Fees: www.northmainewoods.org AWW Camping Fee: www.maine.gov/allagash

Official Maine State Parks Geocache: www.maine.gov/dacf/geotour

### CONTACTS

Bureau of Parks and Lands Northern Region Office 106 Hogan Road, Suite 7 Bangor, ME 04401 (207) 941-4014 www.maine.gov/allagash

Maine Department of Inland Fisheries and Wildlife State House Station 41 Augusta, ME 04333 (207) 287-8000 www.maine.gov/ifw

Round River Mt.

North Maine Woods, Inc.

**Emergency** Assistance

Radio Dispatch Center

Weekends & Off-hours:

(207) 532-5400, or

(207) 435-7963 M-F, 8-5

State Police Dispatch Center

I-800-924-226I (in-state only)

www.northmainewoods.org

Ashland, ME 04732

(207) 435-6213

P.O. Box 421

Deboullie

HISTORY Earliest History

The last Ice Age left a tundra-like environment in northern Maine that yielded to dense forest about 10,000 years ago. Though a few families of Paleoindians may have traveled through the Allagash region at that time, the archaeological record shows a larger population during the Archaic period, approximately 10,000 to 4,000 years ago. The people of this era were generally nomadic, using nets for fishing and stone or wood for tools. Most plentiful among the artifacts discovered from this period are stone axes and gouges for woodworking. Between 4,000 and 3,500 years ago these types of tools became less common, suggesting a shift from dugout canoes to



a birch bark type. This shift is also supported by the many sites archaeologists have found in drainage areas where heavier dugouts would have been difficult to use.

The Ceramic Period of 3,000 to 500 years ago is named for the emergence of the use of pottery. Though not very durable at this point, pottery enabled cooking directly on the fire, rather than the labor-intensive method of heating stones and placing them into a bark or wooden container. Although

AG

ceramic artifacts do not survive well in the conditions of the Allagash region, archaeologists have found pottery in the region at least 2,000 years old.

The archaeological record indicates that Native Americans began to move away from the Allagash region early in the 1800s. By this time, the Wabanaki had already survived initial contact (1500s) by European explorers, traders, and missionaries, the Great Dying (1616-1619) from the introduction of European diseases, followed 15 years later by an outbreak of small pox. The Waterway's Native American heritage is found in the names

of its places, such as Umsaskis Lake and Musquacook Stream. The Allagash is part of the original homeland and remains culturally significant to the Wabanaki.

Henry David Thoreau visited the Allagash in 1857 with Penobscot guide Joe Polis. Among other sites, they made camp on Pillsbury Island in Eagle Lake near what is now Thoreau campsite.

Read Thoreau's The Maine Woods to learn more about his journeys in Maine.

### The Logging Era

Shortly after Maine became a state in 1820, David Pingree, a businessman from Salem, Massachusetts foresaw the demise of his hometown as a major shipping port. Worried about the future value of his vast shipping enterprises, he looked elsewhere for investment opportunities. His keen eye for commerce eventually settled upon the seemingly unending tracts of timber-covered land in the northern half of Maine

Basing his new enterprise in Bangor, a town that hosted more than three hundred sawmills by the mid-1830s, Pingree, under the guidance of his partner Eben Coe, began to profit handsomely from his operations- harvesting trees from the virgin wilderness, running them down river to Bangor where they were milled into lumber and put aboard ships that could carry them wherever a market beckoned

A major impediment that limited the Bangor lumber interests' ability to profit from Allagash timber was the fact that the water flowed northward into the St. John River. Once there, it could be turned into lumber in mills but the only transportation route to sea was by way of British-controlled seaports in Canada. Nature's intended course for the waterway was not enough however, to deter the lumber barons for long.

People whose ingenuity was only exceeded by their vision of large profits scoffed at Mother Nature's plan for the river and sought to reverse the course of its flow, from northward to southward. By raising the level of the lakes and shifting the direction of the river current to the south, logs could be driven down East Branch of the Penobscot River to Bangor where American millers and shippers could profit.



In 1838, the owners of Township 6 Range 11 asked Shepard Body to devise a way to move logs from Chamberlain Lake into Telos Lake, then down East Branch of the Penobscot. Body proposed the raising of waters in Chamberlain Lake via a dam and then the digging of a canal across the space between Telos and Webster Lakes. This area included a ravine that dropped approximately 47 feet into Webster Lake. By fall 1841, Lock and Telos Dams were in place and a canal ten to fifteen feet wide and one to six feet deep stretched the 500-feet from Telos Lake to Webster Stream. It was thereafter known as the Telos Cut.



# GEAR

Pail

Boots, mocs, sneakers

Cooking/eating utensils

Extra clothing

Can opener

Sewing kit

A canoe trip in the Allagash need not be a survival test. Prior camping experience will be a good guide to determining your basic needs. Remember that once you are in the Waterway, there will be no opportunity to get items you have overlooked.

Consider t	Consider this list of equipment in p					
Maps- paper & phone apps.	First aid kit					
Compass	Insect repellent					
Satellite SOS	Flashlight					
GPS unit	Matches or lighter					
Hat	Camp stove and lamp					
Sunglasses	Water filtration pump					
Sunscreen	Sleeping bag and pad					
Raingear	Tarp					

Tent Toilet paper Towels Biodegradable soap Canoe patching material Pole, 10-12'

With the reversing of the flow of water in Chamberlain and Telos Lakes, logs could be cut and run via the log drive from Allagash Lake all the way to Bangor!

Today, there are rebuilt dams at Churchill, Chamberlain (Lock Dam), and Telos that regulate water levels for recreation and fisheries habitat. Remnants of the old Long Lake Dam can be seen at the outlet of Harvey Pond.

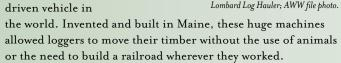
The most striking lumbering era relics in the Waterway are found at the stretch of land that separates Chamberlain and Eagle Lakes- known as the Tramway Historic District, a National Historic Site with remnants of the tramway and the Eagle Lake & West Branch Railroad.

The tramway is a unique log moving devise that consisted of two levels of small railroad "trucks" attached to a 6000 foot long steel cable. The drive mechanism was powered by a steam engine and boilers located near the shore of Chamberlain Lake. Logs were loaded onto the trucks and traveled on the upper level, from Eagle to Chamberlain Lake, a distance of 3000 feet. After the logs were dumped into Chamberlain Lake, the empty trucks returned upside down on the lower level back to Eagle Lake.

During the winter of 1926-1927, Edouard "King" LaCroix, hauled all the materials used to build the Eagle Lake & West Branch Railroad from Lac Frontier, Quebec. The railroad was used to haul four foot pulpwood from Eagle Lake to Umbazooksus Lake- a distance of 13 miles- where the wood was then transported via log drive to the paper mill in Millinocket. In an average week, 6,500 cords of pulpwood moved across the tracks. When the railroad operation ended in 1933, the locomotives were obsolete and not worth transporting for

Another innovation that aided logging in the Allagash was the Lombard Log Hauler, precurso of every track-

re-use elsewhere.



With lumber operations expanding and reaching more deeply into the region, farms sprang-up to provide hay and oats for the workhorses and winter vegetables for the lumber crews.

able, for a small fee, for canoes and/or gear around the most difficult section of Chase Rapids. Service is available from 8 a.m. until noon daily. See ranger at Churchill Dam to make arrangements for portage service. Canoeists who do not wish to run Chase Rapids or would like their gear shuttled around the rapids should plan accordingly. • Canoeists will find that the canoe route through the Waterway is not marked by signs.

TIMBER MANAGEMENT ON MAINE'S PUBLIC LANDS Sustainable forest management is one of the many principal land management activities that take place on Maine's Public Reserved Lands. Scientifically-based timber harvests are planned in coordination with recreation, wildlife, forest health, and scenic considerations. Revenues from certified sustainable forestry timber sales support the management and maintenance of trails, campsites, roads and other infrastructure and wildlife management projects.

#### blanning your trip:

- Supply of I/4" rope Extra paddle Ax Camp saw Knife Knapsack/pack basket Zipper seal bags
- Life preservers At least one Coast Guard-approved wearable personal flotation device per person (required by law).

These farms became supply points for logging activity in the area. Some of the more significant farms on the Waterway were located at: Chamberlain Farm, Churchill Depot, Harvey Farm, Michaud Farm, and the Moir Farm.

# CANOE TRIPS

• Because "ice-out" does not occur until early to mid-May, canoe trips should not be attempted before May 15. • Subscribe to the Waterway Conditions & Alerts at

ENTERING

ALLAGASH

VILDERNESS

WATERWAY

- www.maine.gov/allagash
- Plus view online: • Allagash Video
- Campsites via
- Google Earth
- · Children can safely make the trip under proper

adult supervision. · Portage service is avail-

# PARTNERS AND SUPPORTERS

Allagash Wilderness Waterway Foundation - partners on programs in the Waterway, collaborates on educational materials such as the Allagash Explorer, and assists in the selection of the AWW Visiting Artist each year. www.awwf.org

The Federal Highway Administration's Recreational Trails Program funds contributed to the 2019 AWW Guide & Map.

# CAMPSITES

Fire-safe, authorized campsites are located throughout the Waterway. When approaching from the water, you will see that they are clearly marked with a triangular sign.



• Camping is permitted only at these sites. Each individual campsite (cell) is equipped with a table, tarp poles, fireplace, and a shared outhouse

- FIRE Campfires may be built only in the fireplaces provided. Use only small dead wood; no cutting of green/live trees or vegetation. Because uncontrolled wildfire is extremely dangerous, campers should keep fires small and constantly tended. Before leaving your campfire, drown it with water and stir until you can place your hand in the ashes.
- WATER Tested public drinking water is available at Chamberlain Bridge and Churchill Dam. Other water sources should not be considered safe. Take appropriate precautions such as: filtration pumps, boiling, or adding a purifying agent. Springs should not be regarded as safe drinking water.
- WASHING Use only biodegradable soap. Dishes and clothing should be washed in a container away from lakes and streams. Personal washing should also be done from a basin or bucket. Wash water should be disposed of by dispersing on the ground at least IOO feet from the lake, river, or any other water source. This will help prevent the waste and biodegradable soap- which stimulate the growth of algae from polluting the water of the Allagash.
- TOILETS Outhouses are provided at all campsites and most access points in the Waterway. Should "nature call" and an outhouse is not available a shallow hole should be dug at least 100 feet from the water. Fill the hole with soil before leaving the area.
- TRASH The Allagash is a carry-in-carry-out waterway Plan ahead to reduce waste: avoid disposables and excessive packaging. Overnight, hang waste bags high and away from your campsite to keep animals out of the trash.
- CLOSED From time to time, waterway management SITES may close campsites for repairs or renovations. Closed sites will be posted "Closed." Camping at these sites is not allowed during the repairs.

# **RECREATIONAL ACTIVITIES**

Besides the enjoyment of camping, canoeing, and just being 'away from it all," visitors will find other recreational activities in the Waterway.

- HIKING TRAILS to the fire towers will afford visitors a fine view of the surrounding lakes and woodlands.
- An OFFICIAL GEOCACHE is hidden along the Waterway. FMI: www.maine.gov/dacf/geotour
- Stamp your PARK PASSPORT booklet at these Ranger Stations: Chamberlain Bridge, Churchill Dam,
- Umsaskis, and Michaud Farm. FMI: www.maine.gov/dacf/parkpassport.
- FIREARMS AND ARCHERY equipment are prohibited in the Restricted Zone from May I to Sept. 30; the Restricted Zone is closed to all hunting during this period.

• HUNTING, with proper licenses, is allowed from Oct I - April 30 • FISHING - Brook trout, togue, and lake white fish are plentiful. Licensed anglers are encouraged to try

their luck\*. • Hunting and FISHING LAWS are available in booklets

Fisheries and Wildlife or online at: www.maine.gov/ifw. \*Allagash Falls forms a natural barrier to the upstream

water fisheries thrive abov Allagash Falls. Please do not dump pails of bait in the Waterway. You cooperation w

preserve the native fisheries

of the Allagash for future generations.

# Rules

The rules governing the Allagash Wilderness Waterway (AWW) have been established to protect visitors and the wilderness character of the Waterway. These rules contain important information on several subjects, such as the limitations placed on the use of boats, motors, canoes, and kayaks. Please refer to the rules when planning your trip.

AWW Rules are available:

- Online at www.maine.gov/allagash
- By contacting the: Northern Region Office, Bureau of Parks and Lands 106 Hogan Road, Suite 7 Bangor, Maine 04401 (207) 941-4014



North Maine Woods checkpoints monitor access and collect fees. For their maps, rules, and road conditions visit www.northmainewoods.org



# LOW-IMPACT CAMPING

Human use of a wilderness area is bound to have some impact, but you can reduce your impact by careful planning and thoughtful use. Please consider the following tips, and consult a handbook on low-impact camping before your trip.

- · Choose reusables over disposables, especially for dishes and silverware.
- · Camp stoves have less impact on the wilderness than campfires made from gathered wood.
- If you make a campfire, use only small dead wood. Campfires must be supervised at all times.



· Burn only local fire wood to help stop the spread of invasive insects. See www.maine.gov/forestpests Out-of-State firewood is banned.

- Burn only paper waste. Plastic, foil, cans, and food scraps do not burn.
- Use only phosphate free soaps/detergents to wash dishes, clothes, and yourself in a basin away from the water. Dump waste water into a pit toilet, or disperse on the ground away from the campsite at least 100 feet from the water.
- If you need plastic to keep things dry, use and reuse durable plastic.
- Avoid trenching; choose higher ground for wet
- weather tenting.
- $\boldsymbol{\cdot}$  Sleep on a pad or air mattress, not gathered leaves or evergreen needles.
- Wear shoes and boots with low-profile treads that
- churn up less soil.
- Buy food in bulk and avoid individual and excessive packaging.
- Use powdered soft drinks to avoid cans, bottles, and
- foil-lined boxes. • Bring food in reusable containers and resealable plastic
- bags; reuse them. • Seal food wastes in a bag; take home and compost.
- Rinse and flatten cans; take home to recycle.
- Keep animals out the trash by hanging the bag high and away from the campsite.
- · Carry out all of your trash.





experience







Allagash Falls. Photo by Steve Do

from theMaine Department of Inland

otives at Eagle Lake. Photo by Kevin Brow

#### Access & Parking

Private roads provide access to the Waterway and are maintained by the landowners for rapid transit of logging trucks.

• Logging Trucks have right of way at all times.

• North Maine Woods checkpoints monitor access and collect fees. For maps, rules, and road conditions: www.northmainewoods.org

• Registration is Required for everyone entering the Waterway. Visitors must register at the first opportunity at a North Maine Woods checkpoint or with the first Waterway Ranger encountered. (See map for Ranger Station locations.)

• Vehicle Access Points provide the easiest accessible option. See map.

• Parking Areas are designated and shown on the map; return transport to points of departure should be arranged in advance.

• A list of Licensed Outfitters & Guides is available from North Maine Woods at: www.northmainewoods.org.

• Watercraft with Motors must be registered with the Maine Department of Inland Fisheries and Wildlife. FMI: www.maine.gov/ifw

· Launch Sites, hand-carry and trailerable, are highly variable; see map or use the Online Sortable Launch Listing: www.maine.gov/dacf/boatlaunches

· Aircraft Access to the Waterway is limited to a fewz designated sites. (Rules at www.maine.gov/allagash)

· Allagash Wilderness Waterway Conditions & Alerts: www.maine.gov/allagash Text AWW to 888-514-7527 to subscribe to the alerts.

### Organized Groups

To preserve the Allagash Wilderness Waterway (AWW)

• Group Size is strictly limited to 12 persons. All gear and camping equipment must be kept to one campsite ce

• Groups of more than 12 people must separate into smaller groups and travel and camp separately.

• Trip leaders of organized youth groups are require by law to obtain a permit from the Maine Department Inland Fisheries and Wildlife. FMI: www.maine.gov

• Boy Scout and Girl Scout groups are reminded to obtain a local or national tour permit in compliance with scouting regulations.

#### Welcome

or more than a century "the Allagash" has been praised and enjoyed as a sportsman's paradise. Many famous people, including Henry David Thoreau, have enjoyed its beauty and come away filled with determination to protect it for future generations. The people of Maine made what these men dreamed a reality. The State of Maine, through the Bureau of Parks and Lands within the Department of Agriculture, Conservation and Forestry, seeks to ensure that this area will be maintained forever as a place of solace and refuge.



The Allagash Wilderness Waterway was established by the Maine Legislature in 1966 to preserve, protect, and enhance the wilderness character of this unique area. It is a magnificent 92-mile-long ribbon of lakes, ponds, rivers, and streams winding through the heart of northern Maine's vast commercial forests. Protection of the Waterway was further enhanced in 1970 when it was named the first state-administered component of the National Wild and Scenic River System by the United States Department of the Interior.

The permanent residents in this area are the animals and plants; visitors show respect and care by leaving the fewest possible signs of their presence.



### **OVERVIEW**

The Allagash is not a wilderness in the sense of it being untouched by humans. It is a wilderness in that any time of year visitors may experience living under largely natural conditions, in striking contrast to the modern world's human environment. The Waterway's limited facilities will be appreciated by visitors who seek solitude and self-reliance. There is no public transportation; access is limited to gravel roads; camping facilities are primitive. Internet connectivity and cell phone coverage is nonexistant.

The key to an enjoyable and successful Allagash trip is careful advance planning. Thoughtful attention to detail and a realistic trip itinerary are important aspects of a pleasurable and safe Waterway adventure.

# When To Visit

Climate, Environment & Wildlife

ell.	Conditions	www.maine.gov/allagash					
		• The Allagash is a wilderness wonderland for year-round camping and recreation.					
_		<ul> <li>Weather conditions are variable throughout</li> </ul>					
ed		the year; cool is the rule.					
ent of		<ul> <li>Caution and self-reliance is mandatory.</li> </ul>					
v/ifw	Season						
	Spring/	<ul> <li>Ice out is in early or mid-May.</li> </ul>					
2	Summer	<ul> <li>Black fly season starts about June I and</li> </ul>					
~		begins to abate by the first part of July.					
		<ul> <li>Peak fishing is generally ice out to July.</li> </ul>					
		$\cdot$ Water levels are highest during the spring.					
	Autumn	<ul> <li>Great paddling amidst fall colors; water levels may be low; check conditions at www.maine.gov/allagash</li> </ul>					
and the second		• Firearms are not allowed until October 1st,					
ALC: NO		when the Waterway is open to general					
		hunting. FMI: www.maine.gov/ifw					
	Winter	• For only the most skilled and hardy.					
a second		Snowmobile use has increased visitation					
		during this season. Ride safely; help is not readily available.					
		• No marked trails except the single trail used					
B-14		to access Chamberlain Lake.					
199		$\cdot$ Thin ice and some open water should be					
Steve Day.		expected in the thoroughfares, where the					
		current keeps ice from forming.					

• Warming fires may be built in campsite fireplaces or below the high water mark to avoid scarring the shore.

# ALLAGASH WILDERNESS WATERWAY

### WATERCRAFT

#### The Waterway is managed as a traditional canoe route.

- · Motor size, outboard motor use, and type of watercraft are regulated.
- No motors allowed on Allagash Lake or Stream.
- All watercraft:
  - With motors must be registered with the Maine Department of Inland Fisheries and Wildlife, www.maine.gov/ifw.
  - Must have one wearable personal flotation device for each passenger on board. Children 10 years of age or younger must wear an approved life jacket at all times while on the water.
  - .Waterway rangers advise boaters to wear a good fitting personal flotation device at all times
  - Canoes and kayaks are defined by rules for the Waterway, see chart below. To measure the width:
  - I) Measure to the outside of the widest part of the hull.
  - 3) Pontoons, stabilizers, sponsons, or outriggers are included in the measurement of width.

LENGTH	10ft	11ft	12ft	13ft	14ft	15ft	16ft	17ft	18ft	19ft	20ft	21ft
Canoe												
≤ 20%	24"	26"	29"	31"	34"	36"	38"	41"	43"	46"	48"	50"
Kayak												
<b>≤ 25%</b>	30"	33"	36"	39"	42"	45"	48"	51"	54"	57"	60"	63"

# THE TRIP

Ability, desire, and time are among the most important factors to consider when planning the type of trip you wish to undertake. Some visitors will want to engage a guide, outfitter, or experienced canoeist. Others may wish to arrange for float plane transportation into or out of the Waterway. Information on outfitters, guides, and float plane services is available from North Maine Woods, Inc. at www.northmainewoods.org

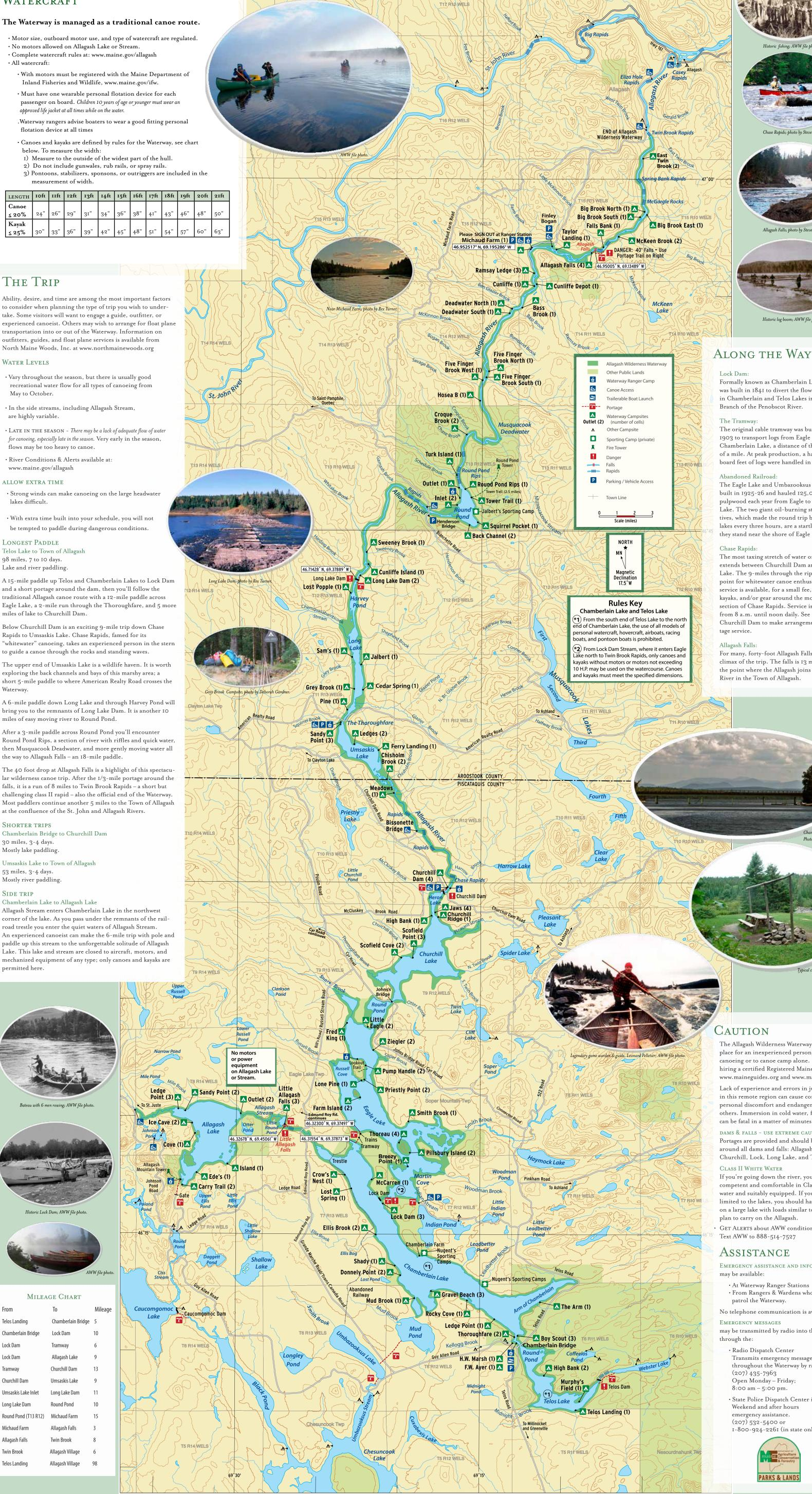
#### WATER LEVELS

- Vary throughout the season, but there is usually good recreational water flow for all types of canoeing from May to October.
- In the side streams, including Allagash Stream, are highly variable.
- LATE IN THE SEASON There may be a lack of adequate flow of water for canoeing, especially late in the season. Very early in the season, flows may be too heavy to canoe.
- River Conditions & Alerts available at: www.maine.gov/allagash

#### ALLOW EXTRA TIME

- · Strong winds can make canoeing on the large headwater lakes difficult.
- With extra time built into your schedule, you will not be tempted to paddle during dangerous conditions.

Longest Paddle Telos Lake to Town of Allagash 98 miles, 7 to 10 days. Lake and river paddling.



A 15-mile paddle up Telos and Chamberlain Lakes to Lock Dam and a short portage around the dam, then you'll follow the traditional Allagash canoe route with a 12-mile paddle across Eagle Lake, a 2-mile run through the Thoroughfare, and 5 more miles of lake to Churchill Dam.

Below Churchill Dam is an exciting 9-mile trip down Chase Rapids to Umsaskis Lake. Chase Rapids, famed for its "whitewater" canoeing, takes an experienced person in the stern to guide a canoe through the rocks and standing waves.

The upper end of Umsaskis Lake is a wildlife haven. It is worth exploring the back channels and bays of this marshy area; a short 5-mile paddle to where American Realty Road crosses the Waterway.

A 6-mile paddle down Long Lake and through Harvey Pond will bring you to the remnants of Long Lake Dam. It is another 10 miles of easy moving river to Round Pond.

After a 3-mile paddle across Round Pond you'll encounter Round Pond Rips, a section of river with riffles and quick water, then Musquacook Deadwater, and more gently moving water all the way to Allagash Falls - an 18-mile paddle.

The 40 foot drop at Allagash Falls is a highlight of this spectacular wilderness canoe trip. After the 1/3-mile portage around the falls, it is a run of 8 miles to Twin Brook Rapids - a short but challenging class II rapid - also the official end of the Waterway. Most paddlers continue another 5 miles to the Town of Allagash at the confluence of the St. John and Allagash Rivers.

#### Shorter trips

Chamberlain Bridge to Churchill Dam 30 miles, 3-4 days. Mostly lake paddling.

Umsaskis Lake to Town of Allagash 53 miles, 3-4 days. Mostly river paddling.

#### SIDE TRIP

From

Telos Landing

Lock Dam

Lock Dam

Tramway

Churchill Dam

Long Lake Dam

Michaud Farm

Allagash Falls

Twin Brook


**Telos Landing** 

Umsaskis Lake Inlet

Chamberlain Bridge

Chamberlain Lake to Allagash Lake

Allagash Stream enters Chamberlain Lake in the northwest corner of the lake. As you pass under the remnants of the railroad trestle you enter the quiet waters of Allagash Stream. An experienced canoeist can make the 6-mile trip with pole and paddle up this stream to the unforgettable solitude of Allagash Lake. This lake and stream are closed to aircraft, motors, and mechanized equipment of any type; only canoes and kayaks are permitted here.



Chase Rapids:

listoric fishing; AWW file photo

Chase Rapids; photo by Steve Day

Allagash Falls; photo by Steve Day.

Historic log boom; AWW file photo

Formally known as Chamberlain Lake Dam

was built in 1841 to divert the flow of water

Branch of the Penobscot River.

in Chamberlain and Telos Lakes into the East

The original cable tramway was built in 1902-

Chamberlain Lake, a distance of three-quarters

of a mile. At peak production, a half-million

board feet of logs were handled in a single day.

The Eagle Lake and Umbazooksus Railroad was built in 1925-26 and hauled 125,000 cords of

pulpwood each year from Eagle to Umbazooksus

Lake. The two giant oil-burning steam locomo-

tives, which made the round trip between the

lakes every three hours, are a startling sight as

they stand near the shore of Eagle Lake.

1903 to transport logs from Eagle Lake to

The most taxing stretch of water on the Allagash extends between Churchill Dam and Umsaskis Lake. The 9-miles through the rips is a high point for whitewater canoe enthusiasts. Portage service is available, for a small fee, for canoes, kayaks, and/or gear around the most difficult section of Chase Rapids. Service is available from 8 a.m. until noon daily. See ranger at Churchill Dam to make arrangements for portage service.

#### Allagash Falls:

Lock Dam:

The Tramway:

Abandoned Railroad:

For many, forty-foot Allagash Falls is the scenic climax of the trip. The falls is 13 miles from the point where the Allagash joins the St. John River in the Town of Allagash.

Chamberlain Lake Bridge

Typical campsite; AWW file photo

Photo by Rex Turner

CAUTION

The Allagash Wilderness Waterway is not the place for an inexperienced person to learn canoeing or to canoe camp alone. Consider hiring a certified Registered Maine Guide. See www.maineguides.org and www.maine.gov/ifw

Lack of experience and errors in judgment in this remote region can cause considerable personal discomfort and endanger oneself and others. Immersion in cold water, for example, can be fatal in a matter of minutes.

DAMS & FALLS - USE EXTREME CAUTION Portages are provided and should be used around all dams and falls: Allagash Falls and the Churchill, Lock, Long Lake, and Telos Dams.

#### CLASS II WHITE WATER

If you're going down the river, you should be competent and comfortable in Class II white water and suitably equipped. If your trip will be limited to the lakes, you should have practiced on a large lake with loads similar to what you plan to carry on the Allagash. • GET ALERTS about AWW conditions. Text AWW to 888-514-7527

#### ASSISTANCE

Emergency assistance and information may be available:

 At Waterway Ranger Stations • From Rangers & Wardens who patrol the Waterway.

No telephone communication is available.

#### Emergency messages

may be transmitted by radio into the Waterway through the:

• Radio Dispatch Center Transmits emergency messages throughout the Waterway by radio. (207) 435-7963 Open Monday – Friday; 8:00 am - 5:00 pm.

• State Police Dispatch Center in Houlton Weekend and after hours emergency assistance. (207) 532-5400 or I-800-924-2261 (in state only)

