

# Purpose of this Meeting

- Share information on new Plan effort
- Obtain input regarding interests and ideas for future management of
  - Tumbledown Public Reserved Land
  - Mount Blue State Park
- This is not the only opportunity!
  - Input via letter/email/phone is welcome
  - There will be additional opportunities to comment once a Draft Plan has been written
  - Follow process on the Plan webpage: http://www.maine.gov/dacf/tumbledown-mtblue

#### Agenda


- · Overview of BPL management planning
- · Overview of Tumbledown Public Land
  - public comment
- · Overview of Mount Blue State Park
  - public comment

## **Legislative Direction**

- Management plans legislatively required for <u>Public Reserved Lands</u> (12 MRSA 1833 & 1847)
- · Legislative direction includes:
  - > "multiple use"
  - "sustained yield of products and services"
  - > "sound planning"
  - "exemplary land management practices"
- Management to enhance 'timber, wildlife, recreation, economic and other values of lands"
- <u>State Parks</u> are to be managed "primarily for public recreation or conservation purposes" (12 MRSA 1801)

## Integrated Resource Policy (IRP)

- Management Plans are guided by the IRP, adopted in 2000 and amended in 2007
- IRP established the Resource Allocation System (more on this later)
- IRP provides specific guidance for management of
  - Natural resources
  - Historical/cultural resources
  - Wildlife and fisheries resources
  - Recreation resources
  - Timber resources



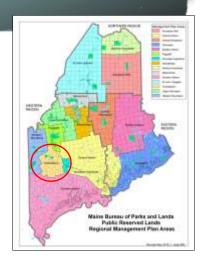
## **Management Plan Process**

- · Public Process begins with this Scoping Meeting
- Assisted by an Advisory Committee (AC) representing a diverse range of organizations and interests
  - AC meetings will be posted in advance on Plan webpage and BPL will send email notices
  - Public is welcome to attend
- A second Public Meeting will be scheduled when Draft Plan is ready
- Entire process expected to last 12—18 months.



#### **Management Plans**

- Plans are for 15 years with 5 year reviews
- Plans are regional—one plan includes several public lands in a region
- We look at planning context of the larger region



## **Management Plan Content**

- Regional Context
- Summary of the resources present on the public land, and management issues to address
- Three items that will guide management
  - Vision Statement
  - Management Recommendations
  - Resource Allocations



A <u>Vision</u> for each Public Land Vision is broad — our overarching goals for the types of recreation experiences, ecological protection and timber management we strive to manage for.



or designing a new trail

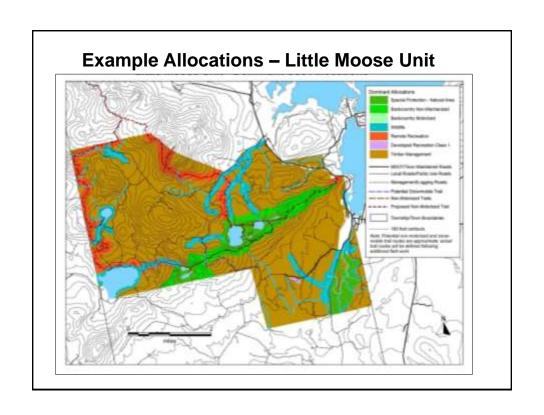
## **Resource Allocations**

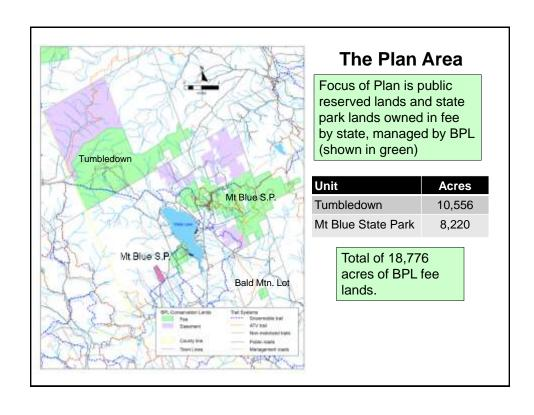
A system of designating and mapping all of the acres on Public Lands into categories (allocations).

Designation defines allowable management and recreation activities.

See IRP, Chapter VI for details

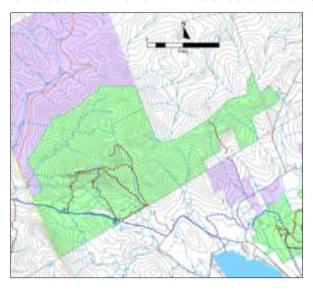
- Special Protection
- Backcountry Recreation
- Wildlife
- Remote Recreation
- Visual Consideration
- Developed Recreation
- Timber Management









#### **Tumbledown Public Land – Infrastructure and Recreation Facilities**




#### **KEY FACTS**


- 10,390 acres
- 12.5 miles of hiking trails
- Stocked brook trout fishery at 10-acre Tumbledown Pond
- Several user created campsites near pond
- Crossed by Byron Road (winter sled route)
- No management roads open to public






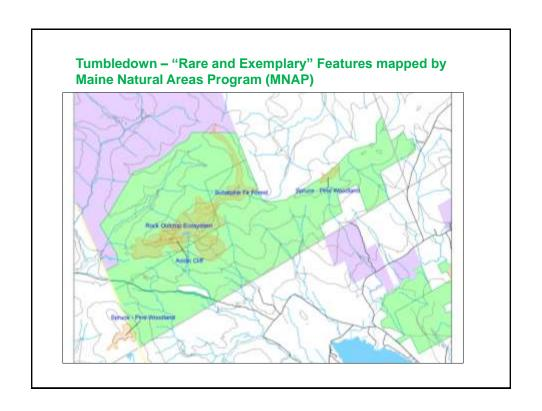


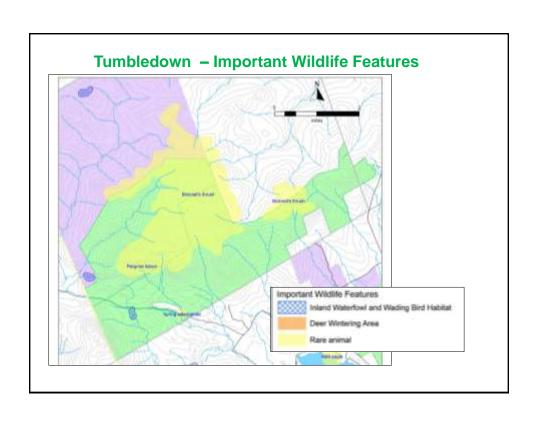










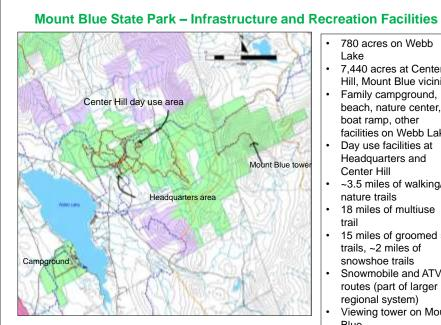


#### **QUESTIONS TO CONSIDER**

- What do you need to know more about?
- What current attributes do you value and why?
- What opportunities do you see in the next 15 years?
- What are some current or potential threats/issues to address? How can we handle them?
- What should be our 'vision' for these lands?








- - 780 acres on Webb Lake
  - 7,440 acres at Center Hill, Mount Blue vicinity
  - Family campground, beach, nature center, boat ramp, other facilities on Webb Lake
  - Day use facilities at Headquarters and Center Hill
  - ~3.5 miles of walking/ nature trails
  - 18 miles of multiuse trail
  - 15 miles of groomed ski trails, ~2 miles of snowshoe trails
  - Snowmobile and ATV routes (part of larger regional system)
  - Viewing tower on Mount Blue



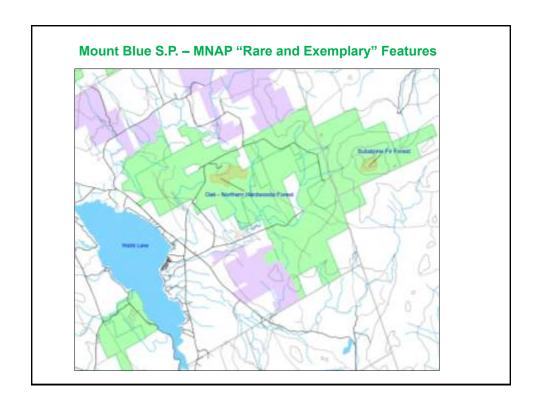


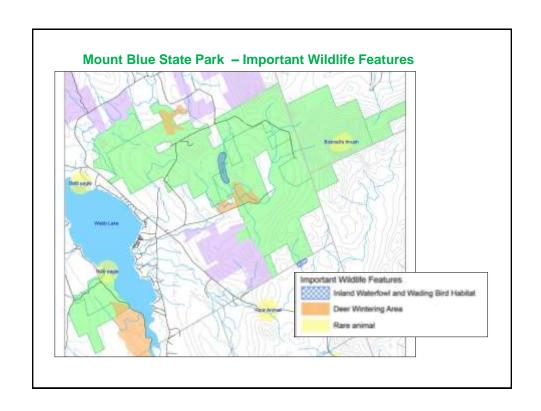















#### **QUESTIONS TO CONSIDER**

- What do you need to know more about?
- What current attributes do you value and why?
- What opportunities do you see in the next 15 years?
- What are some current or potential threats/issues to address? How can we handle them?
- What should be our 'vision' for these lands?



