2015 Shoreland Zoning Guidelines Shoreland Zoning Workshop 2024



Colin Clark Shoreland Zoning Coordinator

2015 Guidelines

1/26/15 amendments to Guidelines means:

- Ordinances are not currently consistent
- The Act requires ordinances to be consistent
- Officials have choices to make about amendments





Implementation Roles

Municipality

- Adopts/Amends ordinance
- Administers ordinance
- Enforces ordinance
- Decides administrative and variance appeals

Maine DEP

- Approves amendments
- Provides advisory opinions
- Provides enforcement assistance
- Comments on variances





Timber Harvesting Options

Municipalities must choose one option:

1. Repeal local regulation (recommended by DEP)

- Limited local resources and/or limited harvesting activity
- Applicants and harvesters deal with one set of standards

2. Adopt statewide standards

- Local oversight desired, perhaps due to lots of harvesting activity
- Applicants and harvesters deal with one set of standards

3. Retain original standards

- Default by not repealing or adopting
- MFS will not assist with local administration of local standards
- Applicants and harvesters deal with two sets of standards



Minor Timber Harvesting Amendments for Option 2 Municipalities

Standards:

 bridge & culvert sizing (25-yr storm; 3x crosssectional area

• Definitions:

- Bureau of Forestry
- timber harvesting



Timber Harvesting

Defined as:

 the cutting and removal of timber for the primary purpose of selling or processing forest products

Does NOT include removal in the shoreland zone:

- associated with any other land use activity
- on a lot that has less than 2 acres within the shoreland zone





Individual Private Campsites

Vacant lot: one campsite per lot...or 30,000sf

Lot with an existing principal use or structure:

requirements met for that principal use or structure, and

Additional 30,000sf of lot area required per individual private

campsite







Structures Defined

Amend definition:

Anything temporarily or permanently located, built, constructed or erected for the support, shelter or enclosure of persons, animals, goods or property of any kind or anything constructed or erected on or in the ground...

- Structure does not include subsurface wastewater disposal

systems.







Definition Options

Optional exemptions from definition of structure:

- fences, poles and equipment for service drops
- geothermal heat exchange wells
- wells or water wells





Decks over Rivers

Optional exemption from setbacks:

- Downtown revitalization along a river
- Pre-1971 commercial structure not meeting setbacks
- An attached, cantilevered deck allowed
 - No more than 700 square feet
 - Meets all other standards except setbacks



Height Exemptions

Optional exemptions:

- chimneys, steeples, antennas, and similar appurtenances
- transmission towers, windmills, antennas, and similar structures
- a non-habitable feature such as a cupola, a dome or a widow's walk, provided certain conditions are met







Non-Vegetated Surfaces

Total area is limited as percentage of lot area:

- 20% in most shoreland zone districts
- 70% in shoreland zone of coastal wetlands and rivers not flowing to great ponds where district is CFMA or GD





Non-veg. Surfaces & Exemptions

Surfaces include:

- Structures
- Parking areas
- Lands previously developed

2015 Guidelines

- Structures
- Driveways
- Parking areas
- Other areas from which vegetation was removed


Optional exemptions:

- Naturally occurring ledge and rock outcroppings- lots existing on 3/24/90
- Public boat launching facilities

^{*}No exemption for grass paver type products



Naturally Occurring Ledge...






Definition

Amend definition of functionally water-dependent:

- Correct inclusion of fish-related storage
- Include shoreline structures necessary for erosion control purposes (in place of retaining walls)
- Correct exclusion of recreational boat storage buildings





Structures Below the Shoreline

If regulated in your municipality, new changes:

- One structure (dock) per lot, but optional exception:
 - Two structures allowed if lot has double the frontage required
- New note:
 - A structure on floats is prohibited unless it is designed to function as, and is registered as, a watercraft.







Shoreline Stabilization

New standards:


- Planning board review
- Access by barge if feasible
- Vegetation removal limited
- Revegetation required








Functionally Water-Dependent: Problems...



Functionally Water-Dependent: Problems...



Functionally Water-Dependent?



Certified Contractors

Consistent with the Act, ordinance should require:

- A certified person be on-site to oversee controls
- When an excavation contractor performs activities disturbing more than one cubic yard of soil

Request Cert. # on permit applications







Excavation Contractor

Add definition, which excludes:

- Municipal, State, and federal employees conducting work associated w/their employment
- Timber harvesters conducting timber harvests
- Farmers conducting agriculture activities
- Homeowners doing work themselves





Reconstruction Standards

In-place reconstruction/replacement if:

• ≤ 50% of the market value of the structure is removed, damaged, or destroyed

Relocation required if:

 > 50% of the market value of the structure is removed, damaged, or destroyed





Relocation Review

When relocation is required:

 The reviewing authority determines where the existing structure could be relocated to meet the setback to the greatest practical extent

Criteria for making this determination includes:

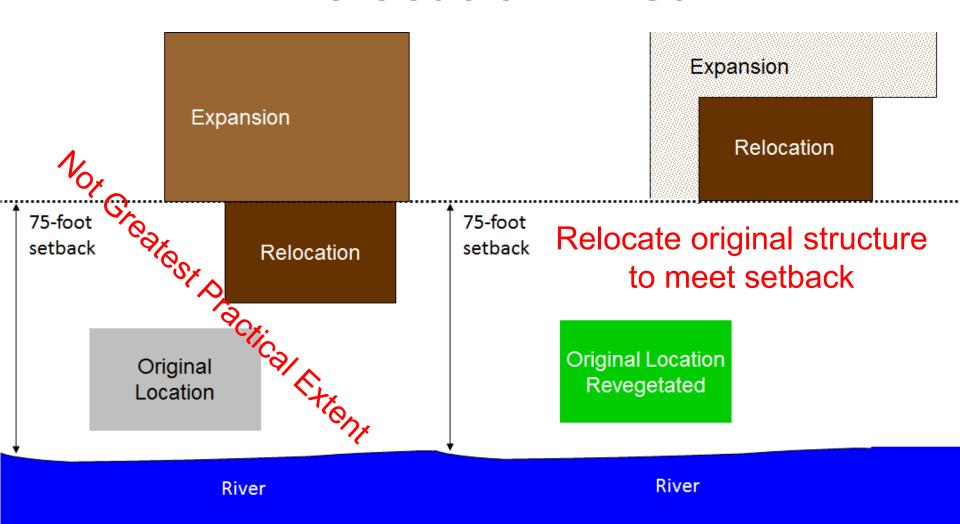
- Characteristics of the land and lot
- Locations of existing structures
- Existing and future septic systems
- The condition of existing foundation

Seek advisory opinions





Relocation First





NEW!! Footprint and Height Method

Change from floor area and volume to "footprint" and height- tiered, based on distance from shore

- Landowners choose between the cap limit or 30% for footprint, and existing height or height cap
- Plans recorded at registry of deeds

Municipal officials may choose to:

- Limit expansions by the caps or by 30%, instead of allowing landowner choice
- Allow limited expansions within 25 feet of the shoreline
- Allow limited expansions in Resource Protection District



What is "Footprint"?

 Footprint - the entire area of ground covered by the structure(s) on a lot, including but not limited to cantilevered or similar overhanging extensions, as well as unenclosed structures, such as patios and decks

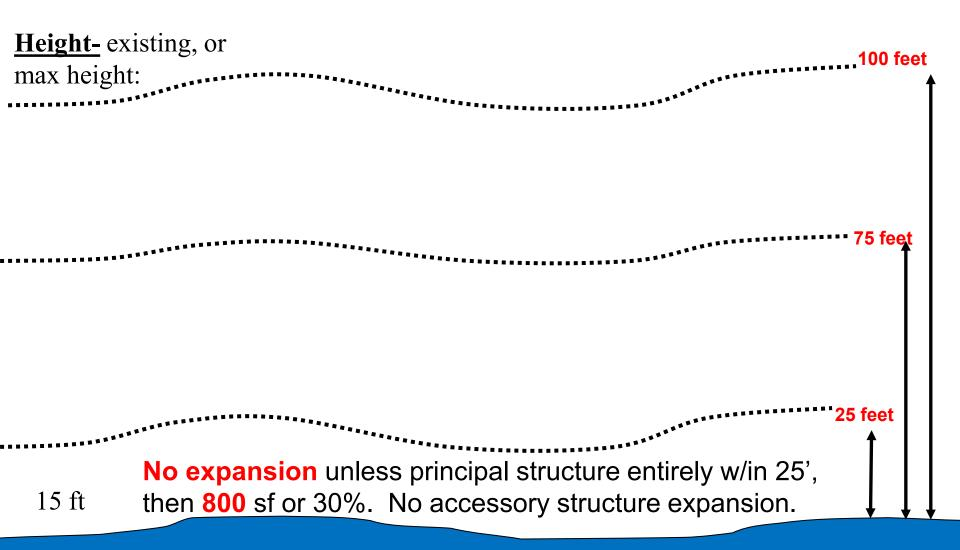


Other Definitions using "Footprint"

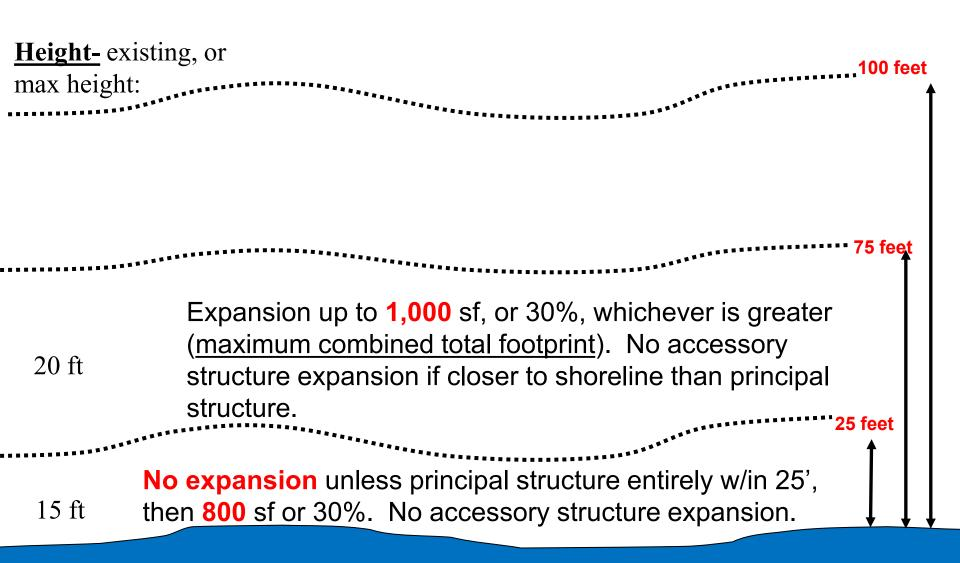
- Expansion of a structure, change floor area & volume
- Expansion of a use, change floor area
- Floor area, remove reference to unenclosed structures
- Nonconforming structure, add footprint



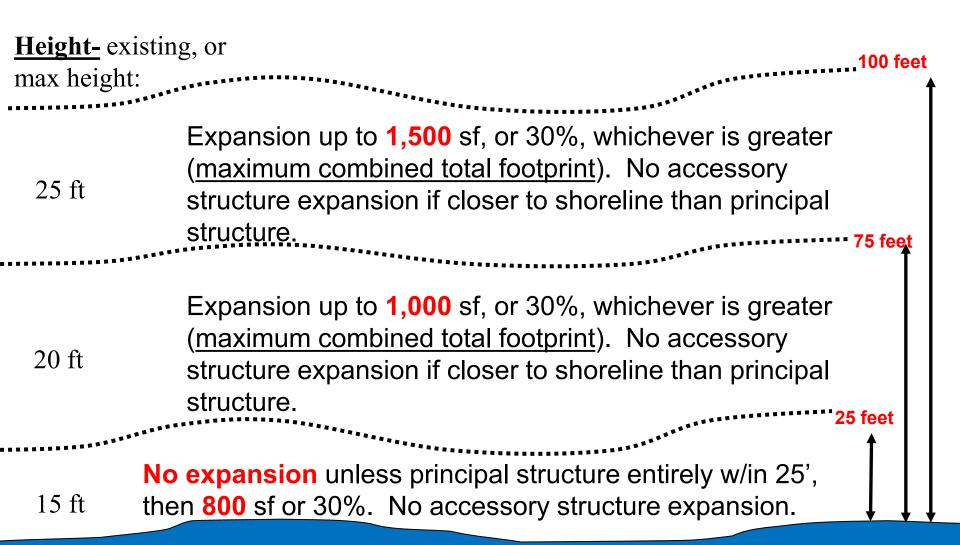
Footprint expansion-highlights



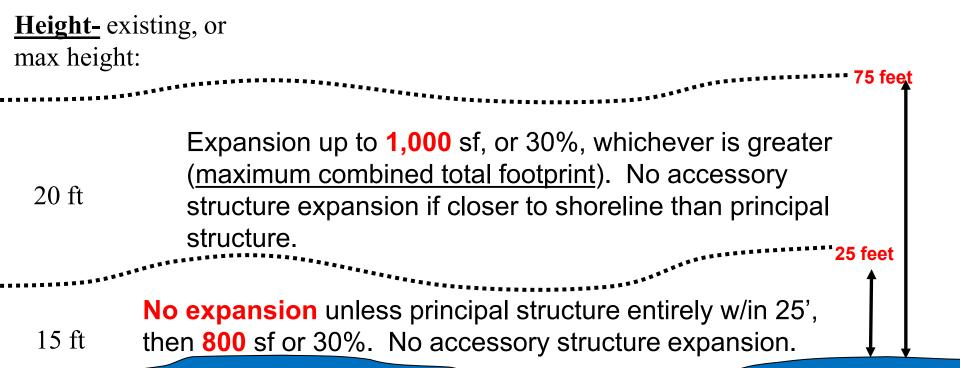
Footprint expansion- highlights



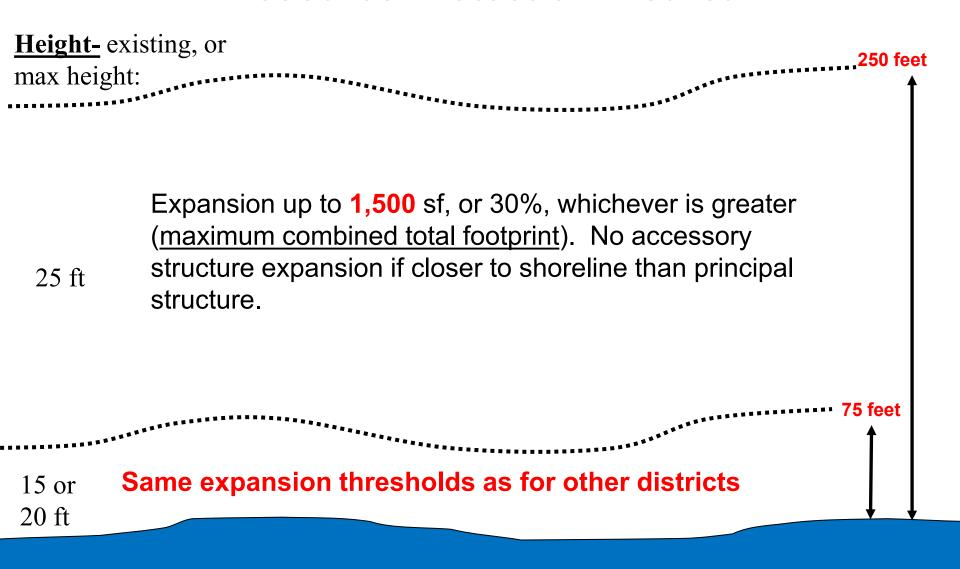
Footprint expansion- highlights



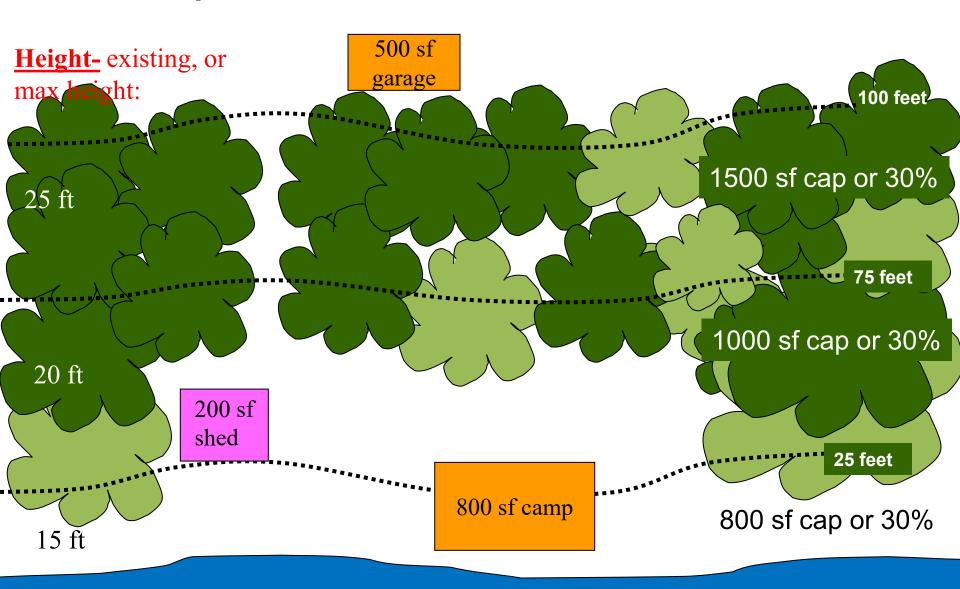
Footprint expansion- highlights



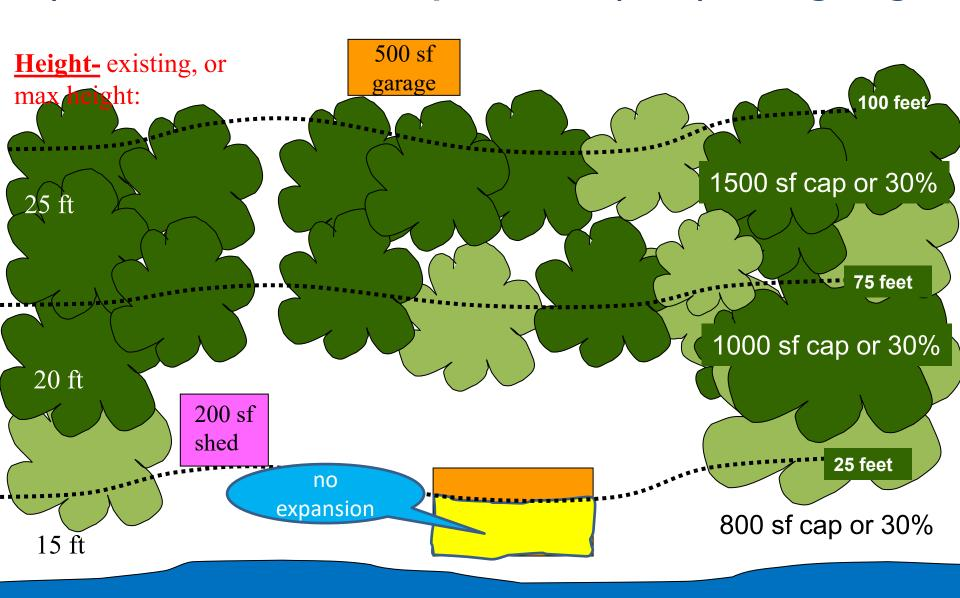
Footprint expansion- highlights Resource Protection District



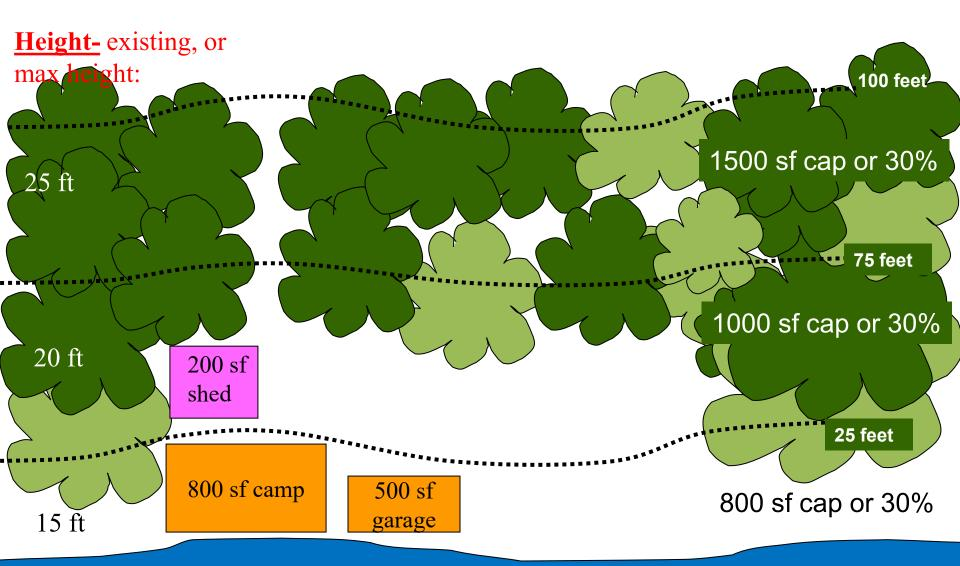
1) What can be expanded?



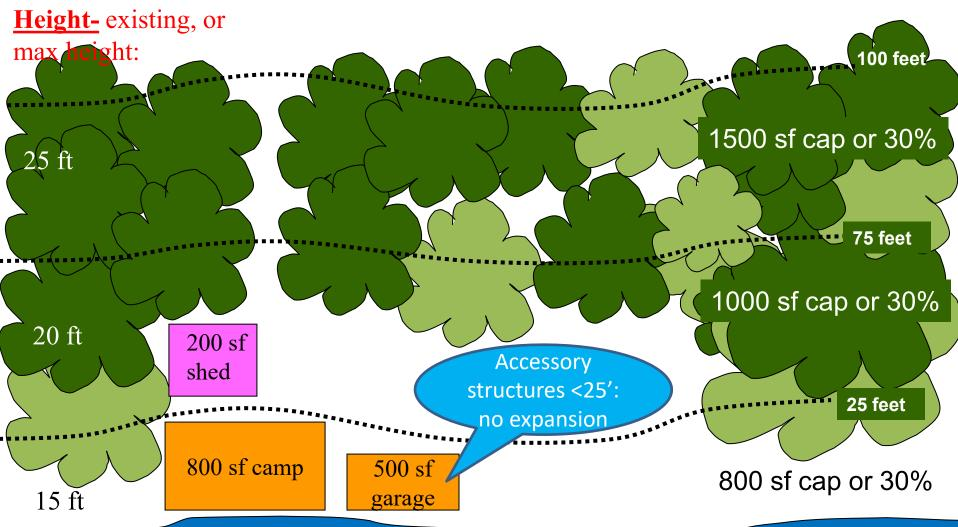
1) Answer: rear of camp or shed (30%), and garage



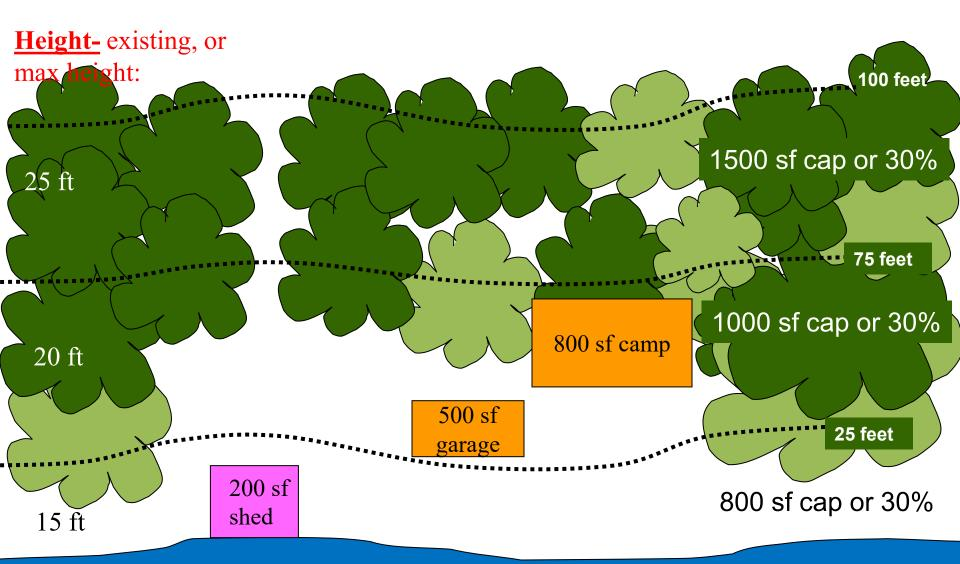
2) What can be expanded?



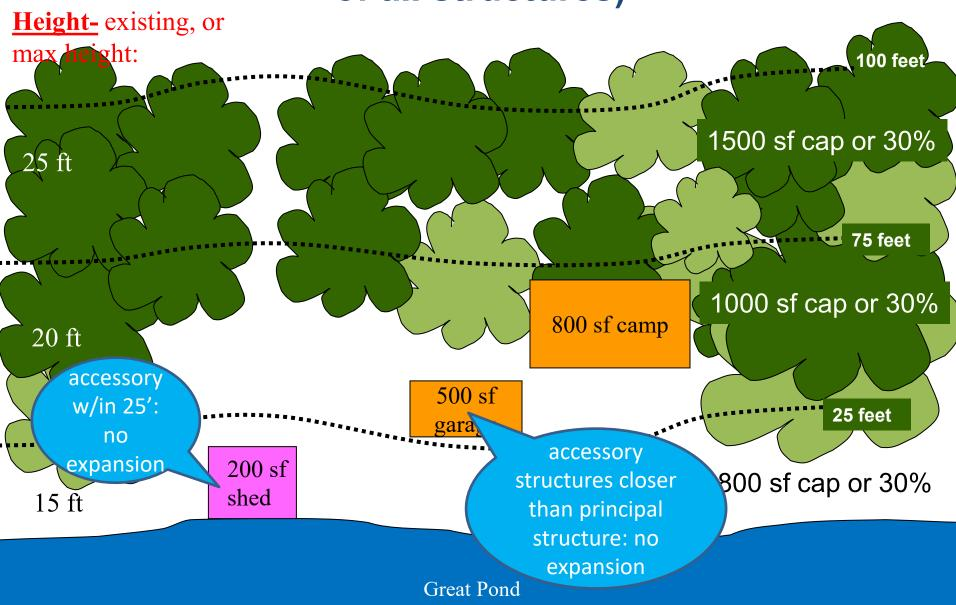
2) Answer: camp and/or shed (30%). Camp cannot add garage footprint.



3) What can be expanded?



3) Answer: camp only (30% of total footprint of all structures)



Vegetation Purposes

Vegetation is the cheap and natural way to:

- Intercept and infiltrate stormwater runoff
- Slow and control soil erosion and sedimentation
- Provide bird & wildlife habitat, and shade aquatic habitat
- Keep privacy and conserve natural character of Maine









Vegetation Definitions

New definitions for:

- Sapling a tree species that is less than 2" in diameter
- Seedling a tree species that is less than 4.5 ft in height
- Tree a woody perennial plant that has a well-defined trunk(s) at least 2" in diameter...a more or less definite crown and reaches a height of at least 10ft at maturity





Hazard Trees

Within shoreline buffer:

- Replace tree canopy opening > 250sf
 - new tree growth present or
 - Plant native trees at least
 4ft in height and 2in DBH
- No stump removal

CEO may require:

- Professional evaluation
- >1:1 for >8in DBH trees

Outside buffer:

- Replace if tree volume or cleared openings exceeded
- With new tree growth or
 - With native trees at least2in DBH





Hazard Tree Defined

Add new definition for hazard tree:


- structural defect...
- under the normal range of environmental conditions, <u>not</u>:
 - hurricanes, hurricane-force winds,
 - tornados, microbursts, or
 - significant ice storm events
- exhibits a high probability of failure...
- will strike a target.
 - Area where personal injury or property damage could occur
 - roads, driveways, parking areas, structures, campsites, and any other developed area where people frequently gather and linger
- also trees that pose imminent risk to bank stability.



Dead Trees

Dead trees – contain no foliage during the growing season:

- Removal allowed if dead from natural causes
- No creation of new lawn areas or other permanently cleared areas
- No stump removal



Storm-Damaged Trees

Within shoreline buffer:

- Pruning damaged limbs above 1/3 allowed
- Replace tree canopy opening > 250sf
 - By natural regeneration or
 - With native seedlings or saplings, 1 per 80sf
- No creation of new lawn or other cleared areas
- No stump removal

Outside buffer:

- Replace tree volume or cleared openings
 - By natural regeneration
 - With native seedlings or saplings on 1:1 basis

*Regeneration must occur within 1 season



Storm-Damaged Tree Definition

Add new definition for storm-damaged tree:

- a tree that is damaged beyond the point of recovery as a result of a storm event.
- Could be uprooted, blown down, lying on the ground, or still standing





Exemptions from Standards

Section for exemptions from vegetation standards:

- Existing cleared areas: maintenance cutting required
- Permitted activities: where shoreline setbacks are n/a
- Agriculture: when BMPs used & standards met





Brownfields & VRAP

Exemptions from vegetation standards, cont...:

- Brownfields & Voluntary Response Action Program
- Within the shoreland zone of a coastal wetland or a river that does not flow to a great pond
- Zone must be designated as a General Development or Commercial Fisheries / Maritime Activities District
- Only when necessary for remediation activities to clean up contamination





Non-Native Invasive Vegetation

Optional exemption from vegetation standards:

- Any wheeled or tracked motorized equipment is operated and stored at least 25ft from the shoreline
 - except allowed on existing structural surfaces within 25ft
- Any removal within 25ft occurs via hand tools
- Replanting required if vegetation standards exceeded





Non-Native Invasive Definition

New definition:

- species is invasive and not native to Maine ecosystems
- listed by the Maine
 Department of Agriculture,
 Conservation and
 Forestry (Maine Natural
 Areas Program)

Invasive species - Do not use

Autumn olive

Black locust

Black swallowwort

Bittersweet, oriental or Asiatic

Buckthorn, smooth & common

Burning bush / winged

euonymus

Common reed

European alder

Garlic mustard

Japanese barberry

Japanese knotweed

Japanese stilt grass

Lesser celandine

Mile-a-minute weed

Multi-flora / rambler rose

Nonnative honeysuckles

Norway maple

Porcelainberry

Purple loosestrife

Reed mannagrass

Rosa rugosa

Small-flowered tickle-grass



Emergency Response

Exemption from vegetation standards:

 Clearing or removal of vegetation associated with emergency response activities conducted by the DEP, the U.S. Environmental Protection Agency, the U.S. Coast Guard, and their agents.



Revegetation Standards

When revegetation is required:

- Professional revegetation plan
- Specific revegetation location and deadline







Tree Revegetation

Trees and saplings must be replaced with:

- native species
- saplings at a minimum
- if > 3 planted, then at least 3 different species
- no one species shall make up 50% or more
- shoreline stabilization: re-establishes screening
- survival rate: 80% for 5 years





Ground Cover Revegetation

Ground cover must be replaced with:

- native herbaceous vegetation
- quantities and variety sufficient to prevent erosion and provide for effective infiltration of stormwater
 - Where necessary, supplement with mulch 4 inches deep
- Survival and functionality must be sufficient to remain in compliance with the vegetation standards for 5 years





Shoreland Zoning Program





Colin Clark 441-7419 Colin.A.Clark@Maine.gov



Jeff Kalinich 615-7044 Jeffrey.C.Kalinich @maine.gov

