2017

Municipal Climate Adaptation Guidance Series: Overview

AN OVERVIEW AND INTRODUCTION TO GUIDANCE DOCUMENTS FOR MAINE MUNICIPALITIES

MUNICPAL PLANNING ASSISTANCE PROGRAM, MAINE DEPT. OF AGRICULTURE CONSERVATION AND FORESTRY LINCOLN COUNTY REGIONAL PLANNING COMMISSION BLUE SKY PLANNING SOLUTIONS This guidance document is one of a series developed collaboratively by the Municipal Planning Assistance Program of the Maine Department of Agriculture Conservation and Forestry, and the following regional planning organizations:

Androscoggin Valley Council of Governments Greater Portland Council of Governments Hancock County Planning Commission Kennebec Valley Council of Governments Lincoln County Regional Planning Commission Midcoast Council of Governments Mid-Coast Regional Planning Commission Northern Maine Development Council Southern Maine Planning and Development Commission

This guidance document was funded under awards CZM NA14NOS4190066 and NA16NOS4190018 to the Maine Coastal Program from the National Oceanic and Atmospheric Administration U.S. Department of Commerce. The statements, findings, conclusions, and recommendations are those of the author(s) and do not necessarily reflect the views of the National Oceanic and Atmospheric Administration or the Department of Commerce.







TABLE OF CONTENTS

I. INTRODUCTION	4
CHANGING CLIMATE CONDITIONS IN MAINE	4
WHAT DOES THIS MEAN FOR MUNICIPALITIES?	6
WHAT TO DO	6
ΗΟΨ ΤΟ DO IT	7
II. KEY ISSUES FOR CONSIDERATION AT THE MUNICIPAL LEVEL	
MUNICIPAL ADAPTATION GUIDANCE SERIES	
TRANSPORTATION INFRASTRUCTURE	
WASTEWATER INFRASTRUCTURE	
DRINKING WATER INFRASTRUCTURE	
STORMWATER INFRASTRUCTURE	14
III. INCREASING MUNICIPAL CLIMATE RESILIENCE USING EXISITING PLANS, POLICIES	AND
ORDINANCES	15
THE COMPREHENSIVE PLAN	15
ORDINANCES	16
IV. ADDITIONAL RESOURCES	18
V. REFERENCES CITED	19

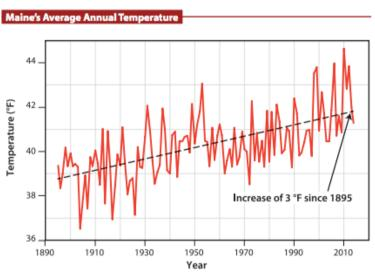
I. INTRODUCTION

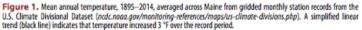
CHANGING CLIMATE CONDITIONS IN MAINE

Historical data show that Maine's climate conditions have changed over the last 100 years and models predict changing conditions into the future. Precipitation patterns have changed, extreme events occur more frequently, average temperatures are higher, and sea levels have increased. Regardless of what is causing these changes, the data clearly show that not only are these changes from historic levels measurable, the changes are occurring at a rate not seen in the recorded history of climate data.¹ The following figures are taken from <u>Maine's Climate Future</u>, 2015 Update and illustrate changes already occurring or predicted to occur in Maine; more details on each of these figures is found in the report.

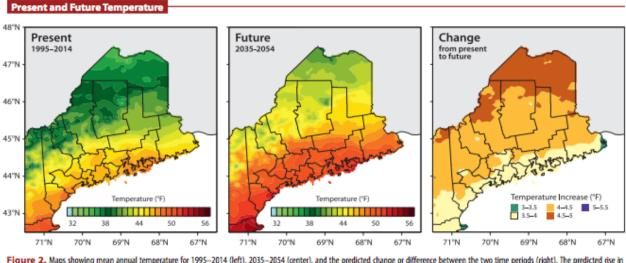
Figure 1 plots recorded temperature information revealing that Maine's average annual temperature

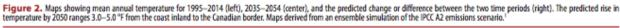
has increased 3 degrees between the late 1800's and the present. Using this historical data and projections of future conditions shows that temperature conditions across Maine will continue to rise as illustrated in Figure 2 below.





¹ Fernandez et.al.





Increasing temperatures will have impacts on humans as well as natural systems. The number of days with a heat index over 95 degrees are predicted to increase across the state, as shown in Figure 4. Maine's housing stock and population are among the oldest in the nation. These factors in combination with the prediction of higher temperatures in general and more extreme high temperatures in summer months forecast increased stress on some of our most vulnerable citizens.

Maine's Climate Future, 2015 Update documents similar changes to precipitation – an increase in the overall amount of precipitation with more of it falling in extreme events (defined as 2' of precipitation falling in a 24-hour period). Scientists also predict a change to the pattern of precipitation with less snow overall.

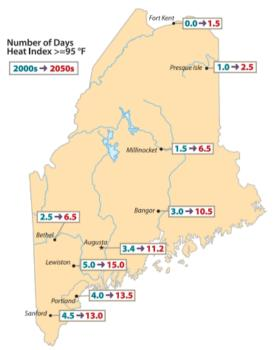
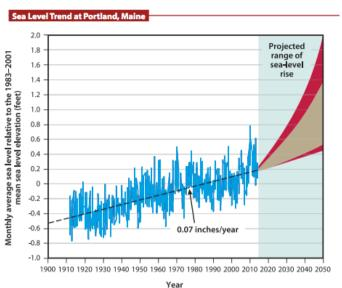


Figure 4. The average number of days when the heat index is greater than or equal to 95 Υ at selected sites for 2000–2004 and 2050–2054. Predicted values derived from a 48-km downscale simulation of one ensemble member of the CCN3 model for the IPCCA2 emissions scenario.

Coastal communities now experience and will continue to be vulnerable to the impacts of climate

change on the ocean. Thermal expansion of the ocean in response to climbing temperatures is causing sea levels to rise. This is well documented through the historical record of tide gauges along the length of Maine's coast. Figure 14 shows the historical tide data from Portland with projected future tidal heights. Rising sea levels will result in storm surges traveling farther inland. Increased moisture captured by the warming atmosphere over the ocean will drive larger more dangerous coastal storms.



WHAT DOES THIS MEAN FOR MUNICIPAL-ITIES?

- 1. Infrastructure built to withstand conditions based on historical data may not withstand future conditions.
- 2. Coastal development and its corresponding portion of the current tax base are at risk from increasingly severe and frequent storm events as well as from sea level rise.
- 3. Emergency management resources based on past events may be inadequate to meet future needs.
- 4. Reacting to emergencies without adequate preparation is more expensive than responding based on good preparation.
- 5. Economic disruptions from climactic events (e.g., floods, rain storms, ice storms, heat events) will become more frequent.

WHAT TO DO

The number of reports, studies, decisions support tools, and web tools on climate change has grown dramatically over the last five years. The situation has gone from too little information and guidance to an overload that can be difficult to sort through. Many of these tools were created to assist communities in dealing with climate change through entirely new planning initiative which is unrealistic for already busy staff, tapped out volunteers, and limited budgets. Few of these new tools are based on data that are useful for decision- making at the local level. Research in Maine has clearly shown that municipalities are most likely to undertake climate resilience and adaptation planning when that work can be integrated into existing municipal efforts and priorities and is based on data appropriate for use at the local scale.

Accordingly, the Maine Department of Agriculture Conservation and Forestry's Municipal Planning Assistance Program has worked with Regional Planning Organizations from across the state to develop a series of guidance docu"Resilience is the ability to prepare and plan for, absorb, recover from, and more successfully adapt to adverse events." (National Academies, 2012)

ments to help Maine municipalities find ways to improve community resilience from sea level rise and increasing levels of precipitation by integrating climate change considerations into their existing plans, policies and regulations. (Note that there are other potential impacts of changing climate conditions for a municipality to consider (e.g., drought, increasing high heat days) that are beyond the scope of this series.) This series of documents provides suggestions for integrating climate change considerations into Maine's most commonly employed land use tools, discusses key issues for community consideration, and provides links to Maine data appropriate for use in local decision making. New resources such as <u>The Nature Conservancy Coastal Resilience Tool</u> and the <u>Maine Community</u> <u>Resilience Checklist</u> also provide Maine municipalities useful data and guidance on ways to increase resilience from the impacts of a changing climate.

HOW TO DO IT

To address impacts from climate change, a community first needs to determine its level of vulnerability. This is called a Vulnerability (or Impact) Assessment and there are many formats for them. The following five-step process from the U.S. Resilience Toolkit², is a straightforward approach to help a com-

Impacts from climate change intersect a broad range of municipal issues. Finding solutions and adapting to the changes will be an on-going process in response to changing conditions.

munity go from identifying the problem to developing a solution. The American Planning Association offers a similar 6-step process³. Regardless of which method a community chooses to use, a successful process will be based on meaningful community involvement at all steps along the way. Links to helpful materials, both Maine-specific and more general, are provided in the Resources Table at the end of this section.

Interdepartmental coordination is an important aspect of community resilience and is vital for ensuring your community is prepared for flood hazards. Therefore, representatives from a variety of community departments and programs who are knowledgeable about local conditions and community plans, policies, and operations should participate in the process.

Highly Recommended Participants

- Planning staff
- Municipal administrator
- Code enforcement officer
- Floodplain manager
- Emergency manager
- Public works official
- Economic development staff
- Municipal engineer
- Waterfront coordinator / Harbormaster

Suggested Participants

- Elected official
- Public safety official
- Conservation commission representative
- Chamber of commerce representative
- Neighborhood association representative
- Local leader / resident

² U.S. Climate Resilience Toolkit

1. EXPLORE CLIMATE THREATS. A community first needs to understand how climate conditions are changing and which changing climate conditions are of most concern over a certain period of time. Then it needs to decide what degree of climate change to plan for. For

Decide on your timeframe and corresponding climate change during that timeframe - adapting to the impacts of climate change is not a one-time action.

example: 1 feet of sea level rise? 2 feet? In 25 years? 100 years? This should be done through an open and inclusive community conversation; these choices will determine the types of actions that a community considers and ultimately decides to take. Ultimately, this is a choice about how much risk the community is willing to accept from changing climate conditions much the same way that risk is considered in other community decisions such as the risk that a community will actually realize the predicted benefits from a TIF district. If the TIF district is approved, the community has determined that it is willing to accept the risk that the predicted benefits outweigh the possibility that those benefits will not accrue to the community. All decisions have costs and benefits and are made using information of varying degrees of accuracy– decisions about how to adapt to changing climate conditions are the same.

2. DETERMINE VULNERABILITY BASED ON STEP 1. Once a community determines which climate conditions within a specified timeframe it is concerned about, the next step is to determine the community's level of vulnerability to those conditions based on various

scenarios. This process can run the gamut from assessing impacts from a single climate element on a single asset (e.g., rising sea level on the municipal town hall) or to a group of assets (e.g. sea level rise impacts to culverts) to assessing impacts from multiple climate conditions (temperature, precipitation, sea level rise) on a variety of systems (built, economic, social, natural) using detailed methods with complicated equations. A community can also decide to act based on de-

A scenario-based approach to determining vulnerability identifies a range of potential impacts; this is the most realistic approach to determine how changing climate conditions will affect a community.

termining how much risk it is willing to tolerate and then adopting "no regrets" strategies based on that level of risk. That means that the actions the community takes, in and of themselves, will provide benefits in addition to increasing community resilience to climate change. The benefits could include, for example, improved economic conditions, increased protection from storm events (regardless of their severity), or improved conservation of natural systems that provide multiple benefits from recreational enjoyment to important habitat for commercial fish species to flood protection.

3. INVESTIGATE OPTIONS TO ADDRESS VULNERABILITIES IDENTIFIED IN STEP 2.

This is the point at which a community investigates what changes to their plans, regulations

and policies will increase their resilience to changing climate conditions. Examples include changes to a zoning ordinance, adding language to a comprehensive plan, or changes to existing policies on culvert sizing.

Determine the lifespan of your action and then determine what conditions the community expects in that period – e.g., are you considering culvert replacement or road maintenance? How long is a reasonable life span for that action?

Some of the more general climate tools included in the Resources Table can be helpful in identifying the link between climate impacts and possible responses.

4. PRIORITIZE ACTIONS. This is the time to tie the different options together to provide a

logical path forward – a plan. To create that plan, determine which actions logically go together and can be implemented in a step-wise manner, which are the most important to the community, discuss how to fund them, and develop a projected timeline for implementation that includes milestones to allow you to measure progress.

Are you making a change to a plan, policy or ordinance? Include a statement to revisit the change at specified intervals; evaluate it based on performance to date and review of current data at that time.

5. TAKE ACTION. Start working on the actions decided on in Step #4. Measure how effective the chosen options are as they are put in place – and don't hesitate to make mid-course adjustments.

II. KEY ISSUES FOR CONSIDERATION AT THE MUNICIPAL LEVEL

The individual issue documents in the Municipal Adaptation Guidance Series provide additional detail on each topic covered below. We encourage you to read through these guidance documents for a more complete understanding of each topic area. Links to each document are provided in the list below as well as at the end of each topic in the following sections of the Overview.

MUNICIPAL ADAPTATION GUIDANCE SERIES

- 1. <u>Overview</u>
- 2. Transportation
- 3. <u>StreamSmart Crossings</u>
- 4. Wastewater Management
- 5. Drinking Water
- 6. Storm Water
- 7. Comprehensive Planning
- 8. Shoreland Zoning Ordinance
- 9. <u>Site Plan Review Ordinance</u>
- 10. Subdivision Ordinance

TRANSPORTATION INFRASTRUCTURE:

Maintaining a transportation network that can withstand rising sea levels and changing

patterns and amounts of precipitation is essential to a community's ability to thrive. Transportation costs are frequently a large part of a community's budget. This is an area where determining the level of risk a community is willing to accept and long-term planning for transportation projects is essential to ensure that a community is aware of the trade-offs in costs and benefits to increase the resilience of its transportation network.

Key considerations for increasing resilience in transportation infrastructure:

- Analyze a range of climate impacts over a specified period of time (scenario-based approach);
- Understand the condition of existing roads, culverts and bridges;
- Identify the assets most at risk from changing climate conditions;
- How would the temporary or permanent loss of an asset affect public health and safety and vulnerable populations;
- What would the economic impacts be of service interruption?
- Determine priorities for maintenance, repair, or upgrade;
- Use updated precipitation data when engineering is needed;
- Refer to the Maine Department of Transportation guidelines for upgrading culverts.
- Adopt <u>Stream Smart Crossing</u> principles

Municipal Adaptation Guidance Series:

Transportation; StreamSmart Crossings

Examples:

Warren Case Study

KEY BEST PRACTICES TO IMPROVE TRANS-PORTATION NETWORK RESILIENCE

1. Improvements to hydraulic performance are examined and protection against scour is incorporated for every new crossing and for replacement of existing crossings.

2. Documentation of work performed including, labor, equipment, and materials, is maintained by road segment and crossing location; records are filed to facilitate identification of changes in conditions over time.

3. A formalized program of periodic inspection of waterways crossings to identify, document, and monitor, over time, conditions known to contribute to vulnerability to flood damage is essential.

4. Inter-jurisdictional partnerships are formed to cost- effectively co-operate to provide for the overall safe functioning of local road networks.

5. Provisions are made for some anticipated flood-related expenditures that exceed the normal budget so that funds are not diverted from routine maintenance and scheduled capital improvements.

WASTEWATER INFRASTRUCTURE:

Wastewater infrastructure is essential for protecting the public health from waterborne diseases and protecting the quality of our fresh and coastal waters. Evaluating the vulnerability of wastewater infrastructure should include not only evaluating the treatment plant but pumping stations and sewer lines as well. This is an area where engineering expertise is a worthwhile investment as part of the vulnerability assessment process. Treatment plants are frequently located at the 'low point' in town – it could be in a flood plain, it could be in an area at risk from sea level rise. Sewer lines may run along road ways and be at risk if culverts or bridges are damaged from increased amounts of precipitation which then creates risk of sewerage spilling into rivers and streams. Understanding the level of vulnerability of all the components of the system and possible adaptation strategies is essential to being able to make an informed determination on whether cost/effective options exist to increase its resiliency. Several Maine communities have gone through this analysis; see links below for case studies.

Communities with septic systems should consider mapping the location of these systems in relation to flood plains and areas at risk from inundation from sea level rise. Increased fresh water flooding or impacts from sea level rise are both stressors which can impact if and how well a septic system continues to function. Malfunctioning septic systems can impact drinking water supplies, natural resources, and pose a serious risk to human health.

Key considerations for increasing resilience in wastewater infrastructure:

- Analyze a range of climate impacts over a specified period of time (scenario-based approach);
- Assess the location and condition of all parts of the wastewater system relative to sea level rise and flooding risks;
- Determine if adaptation is needed and if strategies exist and are cost effective;
- Use planned maintenance and repair as opportunities to implement adaptation strategies;
- Investigate funding options for work beyond planned maintenance and repair.
- For septic systems: map current location of septic systems;
- Analyze location of septic systems relative to increased flood risks and sea level rise; Consider ordinance language to add performance standards for installation of new systems in vulnerable locations and inspection and decommissioning of existing systems in vulnerable locations when certain conditions arise.

Municipal Adaptation Guidance Series:

Wastewater Management

Examples:

Ogunquit Project Proposal; Ogunquit Presentation Boothbay Harbor Case Study; Boothbay Harbor Impact Assessment Wiscasset Case Study; Wiscasset Resilience Study

DRINKING WATER INFRASTRUCTURE:

Regardless of whether drinking water comes from a public system or a private well, it is one of the most crucial elements making an area habitable. Maine is fortunate to have high quality and quantity of drinking water throughout most of the state. However, both public and private drinking water systems may be at risk from changing climate conditions. This is another issue for which engineering expertise as part of the vulnerability assessment may be a worthwhile investment. Drinking water supplies may be at risk from salt water contamination due to sea level rise and/or storm surges regardless of the type of drinking water infrastructure. Increasing temperatures are likely to increase demand for water and draw down for irrigation is likely to impact low-flow conditions differently. Maintaining adequate quantity and quality of drinking water requires long-term planning and budgeting.

Key considerations for increasing resilience in drinking water infrastructure:

- Analyze a range of climate impacts over a specified period of time (scenario-based approach);
- Assess the location and condition of all parts of the drinking water system relative to sea level rise and flooding risks;
- Determine if adaptation is needed in the face of climate impacts and if strategies exist and are cost effective;
- Use planned maintenance and repair as opportunities to implement adaptation strategies;
- Investigate funding options for work beyond the scope of planned maintenance and repair.

Municipal Adaptation Guidance Series: Drinking Water

STORMWATER INFRASTRUCTURE

Increasing levels of precipitation and more frequent storm events stress existing stormwater management systems. Increased runoff carries more sediments and pollutants into our water bodies impacting water quality and all the organisms that rely upon clean water – including us. Green Infrastructure and Low Impact Development are cost effective techniques to help to reduce the amount of stormwater that leaves a site. Treating water on-site and reducing the amount of water that needs additional treatment are two key approaches to address the impacts of climate change on stormwater management systems. In larger communities, tying stormwater fees to the percent of impervious cover on a parcel ties the fee structure to actual use of the system and also gives individuals the power to take steps toward improving water quality while they also realize financial savings.

Key considerations for increasing resilience in stormwater infrastructure:

- Inventory existing stormwater infrastructure for location and condition.
- Require Low Impact Development techniques for new development.
- Investigate Green Infrastructure opportunities.
- Require conservation subdivisions that protect and maintain open space.

Municipal Adaptation Guidance Series:

Stormwater

Examples:

Portland Case Study; Portland Service Charge Website; Supporting Documents; Portland Press Article

Key Stormwater Best Management Practices

 Sized to treat stormwater on-site, preferably for a 100-yr. storm event.
Must have formal equipment access.

3. Ease and minimal cost of cleaning.

Permanent maintenance easement.
Method and access for evaluation

of maintenance.

6. Pretreatment devices strongly recommended to prevent clogging or sedimentation problems.

7. Provisions for groundwater monitoring and assessment of quantities of water removed along with estimates in the design of expected sediment quantities.

8. A detailed and reasonable Operations and Maintenance plan exists.

III. INCREASING MUNICIPAL CLIMATE RESILIENCE USING EXISITING PLANS, POLICIES AND ORDINANCES

Maine municipalities have many existing tools to address resilience to changing climate conditions. Hazard mitigation plans, comprehensive plans, economic development plans, transportation plans, capital improvement plans, zoning ordinances, and site plan review and subdivision ordinances all provide existing platforms. In fact, these plans and ordinances should be interconnected to ensure that the municipality's plans for growth and development and for effective hazard mitigation are supportive of one another. The following section provides brief descriptions of the municipal planning tools that are covered in more detail in individual guidance documents.

THE COMPREHENSIVE PLAN:

Developing a comprehensive plan is an extraordinarily powerful process through which a community develops a vision for its future along with the strategies to implement that vision. The Land Use and Planning Regulation Act (30-A MRSA, Chapter 187) also known as the Growth Management Act (GMA) sets forth the State's goals for economic growth and natural resource protection. The State relies on municipal and regional plans to support those goals. Comprehensive plans are also a municipality's 'business plan' - strategies in the plan lay out the municipality's approach to important government functions such as land use regulation, economic development, natural resource protection, capital investment, transportation, recreation, community engagement and public safety. This is a logical and important place for a municipality to integrate concerns about the impacts from a changing climate. Climate resilience and adaptation can be incorporated into a comprehensive plan as a separate chapter or integrated throughout the document. <u>Maine's Community Resilience Checklist</u> is a useful blueprint for crafting a discussion around resilience and adaptation.

How to use the comprehensive plan to increase resilience to climate change:

A comprehensive plan's climate resilience policies and implementation strategies can provide municipality leaders with the basis to budget for, seek grant funding for, and carry out specific actions to increase resilience. For example, a plan's Transportation policy to, "Assure culvert capacities reflect trend for increasing storm intensity", can be complemented by a strategy to, "inventory and assess existing culverts and prioritize replacement of those that have insufficient capacity for a 50-year storm event."

Municipal Adaptation Guidance Series: <u>Comprehensive Planning</u>

Examples: <u>Bowdoinham Comprehensive Plan</u> <u>York Sea Level Rise Case Study; York Comprehensive Plan</u>

LAND USE ORDINANCES:

A municipality's land use ordinances guide private as well as public development activities, and therefore, they can significantly improve a community's climate resilience.

How to use land use ordinances to increase resilience to climate change:

Zoning Ordinance:

The zoning ordinance is the logical tool to use to manage development in areas vulnerable to the impacts of sea level rise or increased levels of precipitation. Overlay zones can be created in high hazard areas that set different standards based on the specific type of hazard.

Shoreland Zoning Ordinance:

The model shoreland zoning ordinance that most Maine communities have adopted includes a requirement that new construction be elevated a minimum of one foot above the base flood. Several communities in Lincoln County are considering amendments to their shoreland zoning ordinance to increase the minimum elevation to three feet about the base flood.

Municipal Adaptation Guidance Series:

Shoreland Zoning

Floodplain Ordinance:

Most towns with a floodplain management ordinances adopt the state's model floodplain management ordinance. Among other provisions it requires that new construction within certain flood zones be built to a minimum elevation of 1 foot above the base flood elevation (BFE). However, a municipality has the authority to adopt a higher minimum elevation above BFE to accommodate sea level rise, and several Maine municipalities have done just that.

Examples:

York Floodplain Management Ordinance

Site Plan Review Ordinance:

A municipal Site Plan Review Ordinance can be used to encourage or require consideration of changing climate conditions in proposed projects. It can be used along a continuum from simply requiring that an applicant consider changing climate conditions to requiring an explanation of how the project proposal incorporates that consideration to requiring that projects meet certain specified standards related to changing climate conditions. Suggested language is provided in the Model Site Plan Review Ordinance guidance document.

Municipal Adaptation Guidance Series:

Site Plan Review Ordinance

Subdivision Ordinance

Like a Site Plan Review Ordinance, municipal Subdivision Ordinance can be used to encourage or require consideration of changing climate conditions in the design and development of a new subdivision.

Municipal Adaptation Guidance Series: Subdivision Ordinance

IV. ADDITIONAL RESOURCES

Steps of a Vulnerability Assessment 1 2 3 4 5

MAINE SPECIFIC RESOURCES

UMaine Climate Change Institute	Х				
Maine's Climate Future This report includes details about what to expect in	х				
Maine for changing climate conditions.	^				
Maine's Climate Future 2015 Update This update to the original report					
provides clear graphics and explanations of predicted changes to Maine's	Х				
climate.					
The Nature Conservancy Coastal Resilience ToolThis tool is built on Maine-					
based data appropriate for use at the local level including the data devel-					
oped by the Maine Geological Survey and Maine Natural Areas Program.	x	х			
It includes an easy to use inundation viewer and future habitats viewer.	^	^			
Data behind the tool is downloadable. Check back for new elements on this					
viewer.					
Maine Geological Survey Coastal HazardsThis viewer developed by the					
Maine Geological Survey includes data for sea level rise, storm surge, hur-	x	х			
ricane inundation, and marsh migration (developed in collaboration with	^	^			
Maine Natural Areas Program). Data is downloadable.					
University of New Hampshire Sustainability Institute					
This report includes detailed assessments of historical climate changes	Х				
and projected changes for Northern Maine and Southern Maine.					
Maine Coastal Program Coastal Resilience Checklist		х	х		
		^	~		
Maine Coastal Program Case Studies			Х		
Comprehensive Plan			Х	Х	Х
Municipal ordinances and policies			Х	Х	Х
MaineDOT Culvert Sizing Guidelines		Х	Х	Х	

GENERAL RESOURCES

U.S. Climate Resilience Toolkit	Х	Х	Х		
National Climate Assessment	Х				
EPA Smart Growth and Climate Change	Х				
EPA Risk-based Adaptation Planning		Х			
EPA Stormwater Calculator			Х	Х	

V. References Cited

Fernandez, I.J., C.V. Schmitt, S.D. Birkel, E. Stancioff, A.J. Pershing, J.T. Kelley, J.A. Runge, G.L. Jacobson, and P.A. Mayewski. 2015. Maine's Climate Future: 2015 Update. Orono, ME: University of Maine. 24pp.

climatechange.umaine.edu/research/publications/climate-future

National Academies, 2012. *Disaster Resilience: A National Imperative*. Report of Committee on Increasing National Resilience to Hazards and Disasters. Washington, D.C.: Committee on Science, Engineering, and Public Policy, National Academies Press, 260 pp.

The American Planning Association, Planning Advisory Service document #576 Planning for Post-Disaster Recovery: Next Generation, James C. Schwab, A.I.C.P., Editor.

U.S. Climate Resilience Toolkit