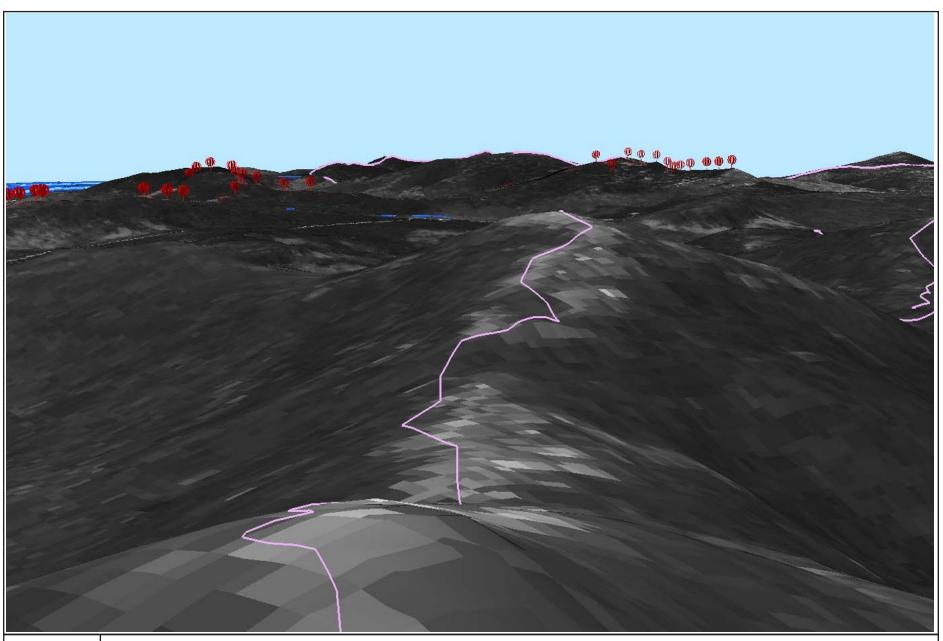




Viewshed analysis by Spatial Alternatives, Inc.

REDINGTON WIND FARM

Redington Mountain Windpower, LLC



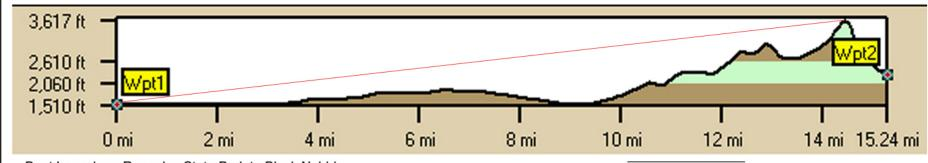
tjd&a

Example of BMP image generated by Spatial Alternatives, Inc. for use in creating visualizations

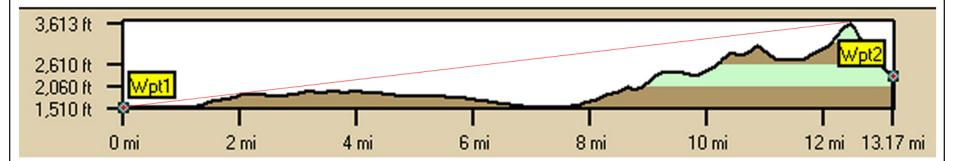
/an & Associates tects & Planners REDINGTON WIND FARM

Redington Mountain Windpower, LLC

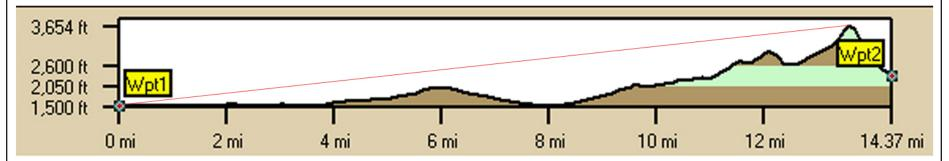
Landscape Architects & Planne



Boat Launch on Rangeley State Park to Black Nubble



Maneskootuk Island to Black Nubble



Middle of Rangeley Lake to Black Nubble

Example of cross section using DeLorme's 3-D TopoQuads software program



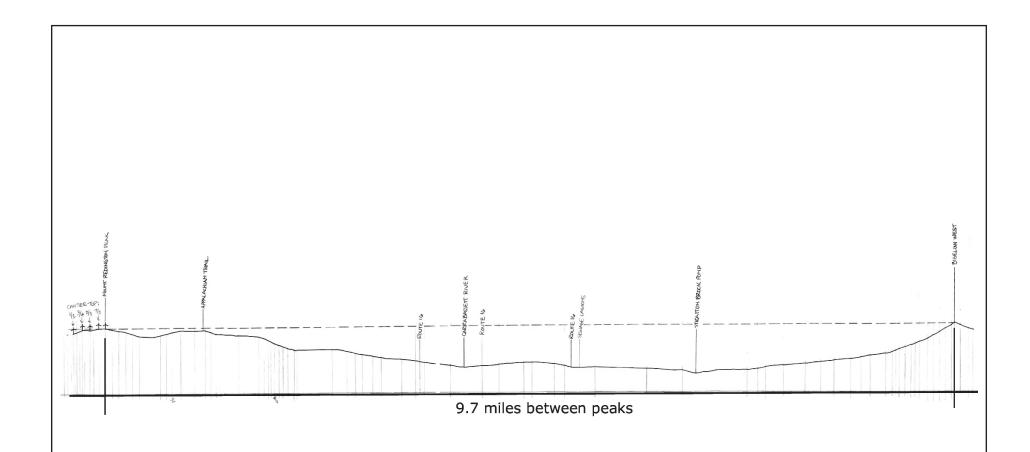
Example of cross section using Delorme's 3-D TopoQuads software program

REDINGTON WIND FARM

Redington Mountain Windpower, LLC

Terrence J. DeWan & Associate Landscape Architects & Planner

121 West Main Street, Yarmouth, ME 0409 telephone: 207.846.0757 fax: 207.846.067



tjd&a

Example of hand drawn cross section from Mount Redington to West Avery Peak in the Bigelow Range using USGS topographic data

REDINGTON WIND FARM

Redington Mountain Windpower, LLC

Ferrence J. DeWan & Associates andscape Architects & Planners