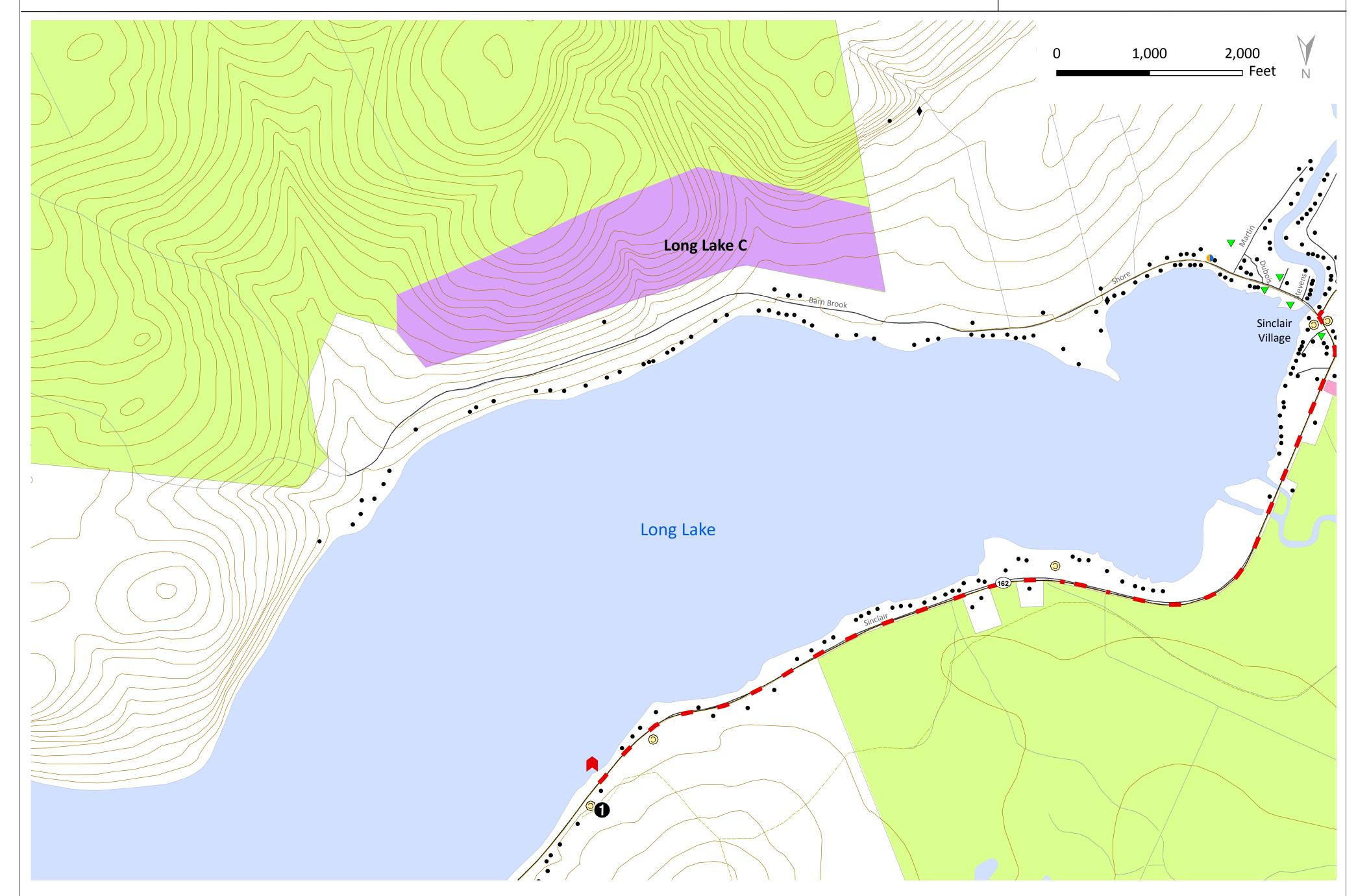
Regarding the Proposed Concept Plan for the Fish River Chain of Lakes (Zoning Petition ZP 768)

Stop 1



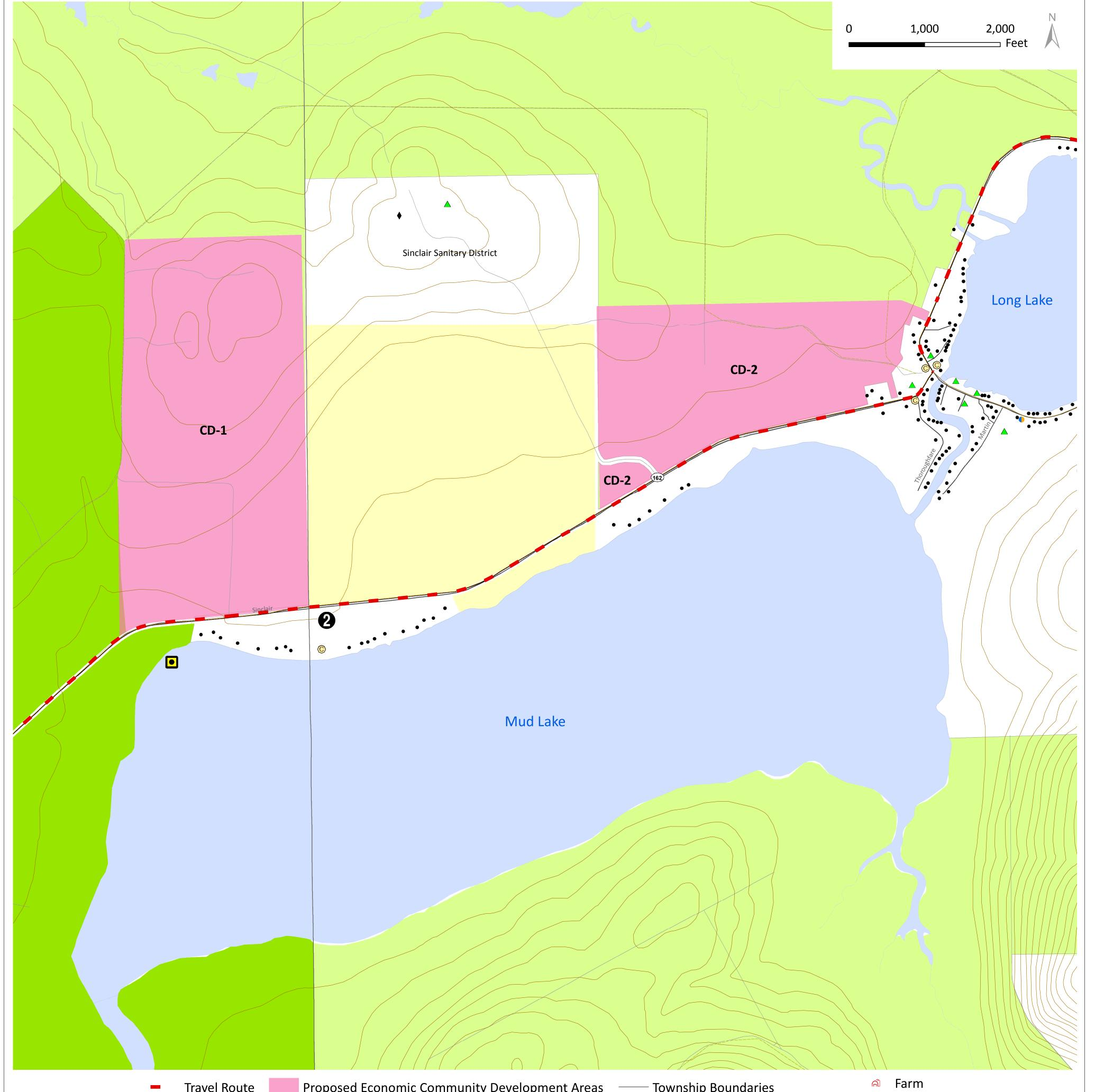
- Direction of Vantage Point
- Travel Route
- Proposed Economic Community Development Areas
- Proposed Residential Development Areas
- Remainder of Plan Area
- NonPlan Area
- ------ State Routes
- —— Roads, Major
- Roads, Secondary
- Contour Lines (20')

- 🛋 Farm
- Campsite
- Civic
- © Commercial
- Other
- Residential
- Home Occupation



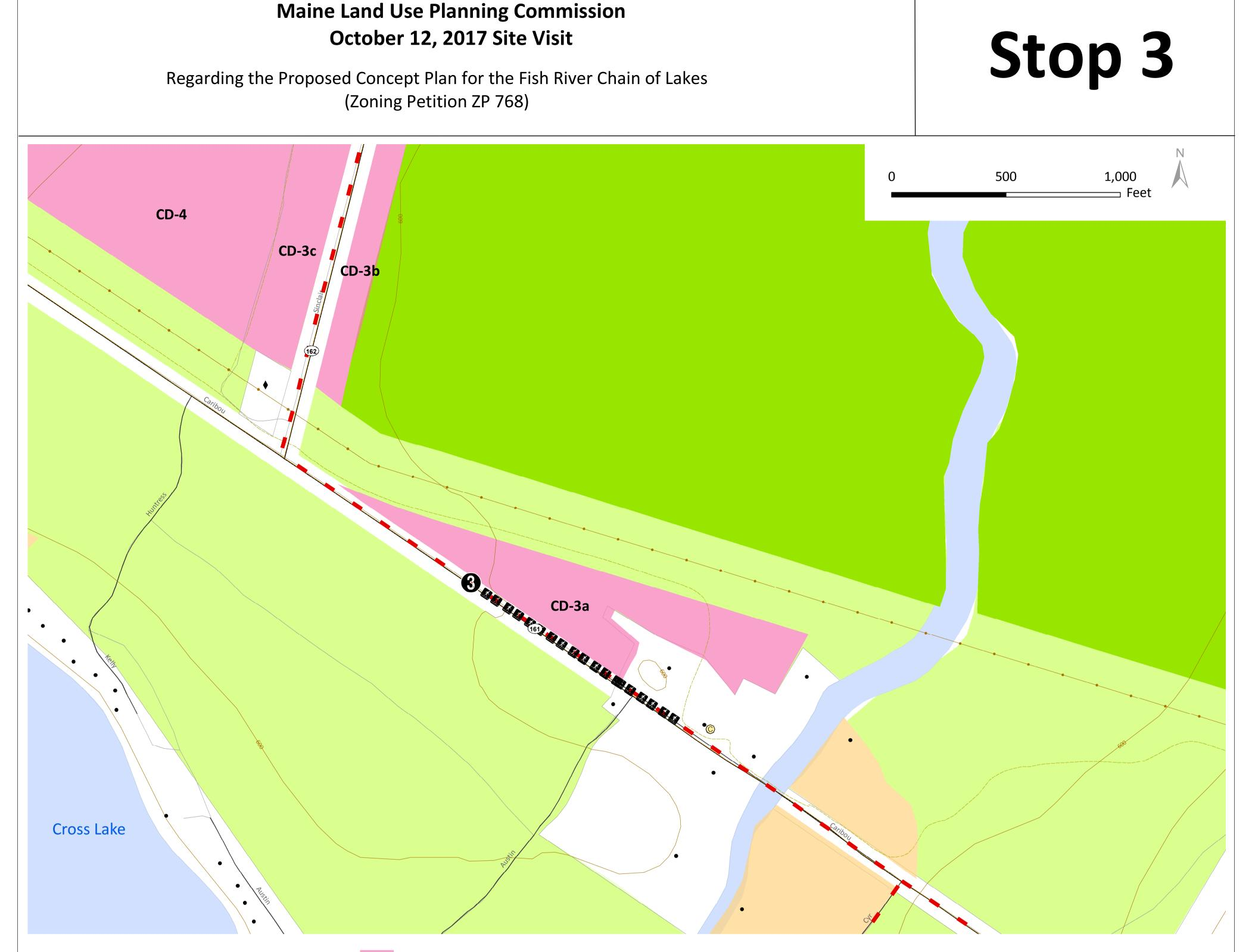
Regarding the Proposed Concept Plan for the Fish River Chain of Lakes (Zoning Petition ZP 768)

Stop 2



Proposed Conservation Easement	State Routes	•	Campsite
Remainder of Plan Area	—— Roads, Major		Civic
NonPlan Area	Roads, Secondary	Ô	Commercial
Existing Conserved Lands Outside of Plan Area	—— Contour Lines (20')	•	Other
		•	Residential
	Hand-Carry Launch	•	Home Occupation





Stop 3 Walking Route

- Travel Route
- Proposed Economic Community Development Areas
- Existing & Expanded Residential Leases
- Proposed Conservation Easement
- Remainder of Plan Area
- NonPlan Area

- **Transmission Line**
- State Routes
- Roads, Major
- Roads, Secondary
- Contour Lines (20')
- \land Farm
- Campsite
- Civic
- © Commercial
- Other
- Residential
- Home Occupation

Regarding the Proposed Concept Plan for the Fish River Chain of Lakes (Zoning Petition ZP 768)

Stop 4



Travel Route

Existing & Expanded Residential Leases

— Transmission Line

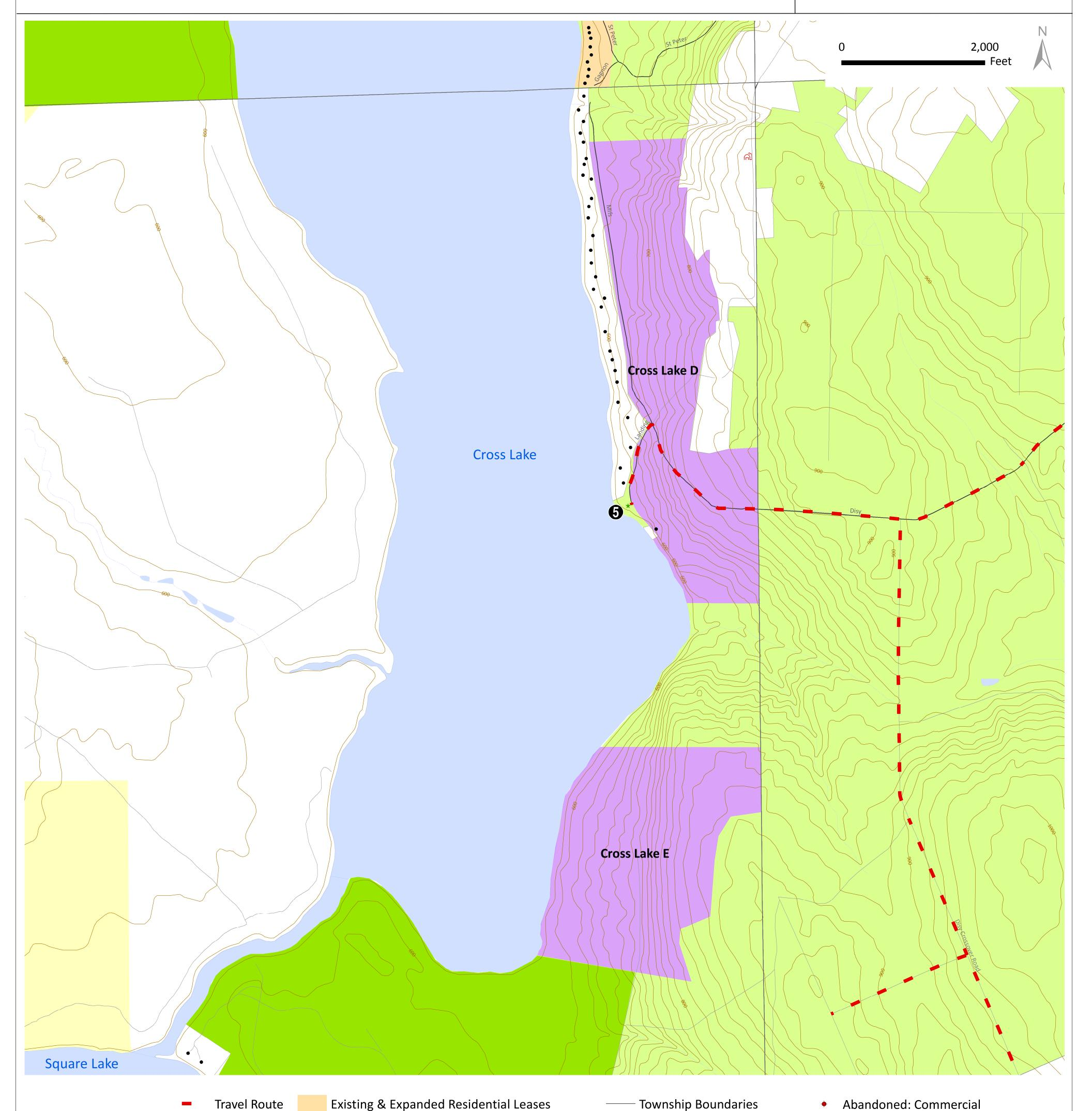
Civic

Proposed Residential Development Areas State Routes Ĉ Commercial Proposed Conservation Easement Roads, Major Other • Remainder of Plan Area Roads, Secondary Residential lacksquareContour Lines (20') NonPlan Area Home Occupation

•

Regarding the Proposed Concept Plan for the Fish River Chain of Lakes (Zoning Petition ZP 768)

Stop 5





Existing & Expanded Residential Leases

Proposed Residential Development Areas

Proposed Conservation Easement

Remainder of Plan Area

- Township Boundaries

- State Routes

- Roads, Major

Roads, Secondary

Residential

Public Recreation \star

🙃 Farm

+

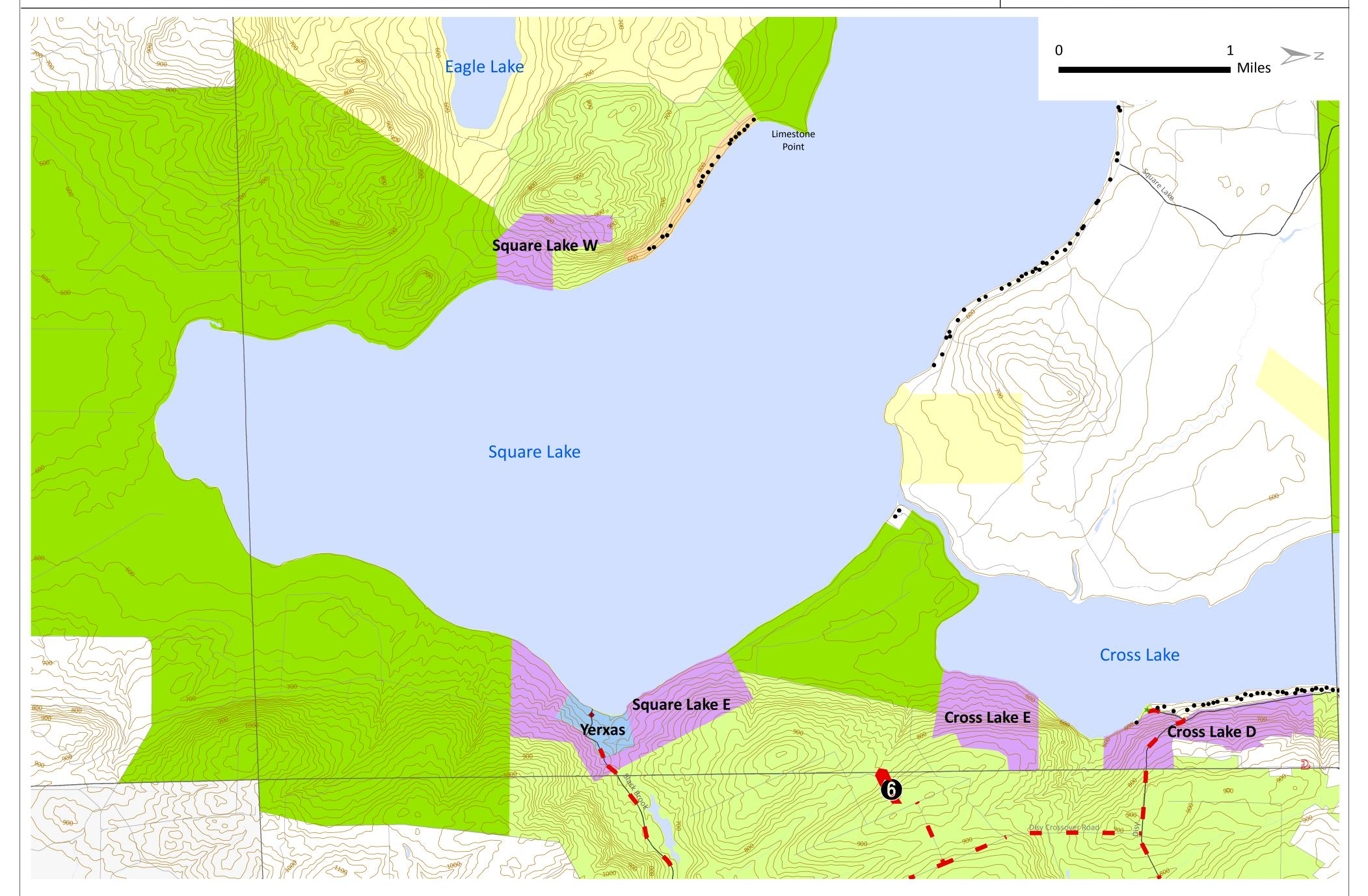
NonPlan Area

Contour Lines (20')


Existing Conserved Lands Outside of Plan Area

Regarding the Proposed Concept Plan for the Fish River Chain of Lakes (Zoning Petition ZP 768)

Stop 6

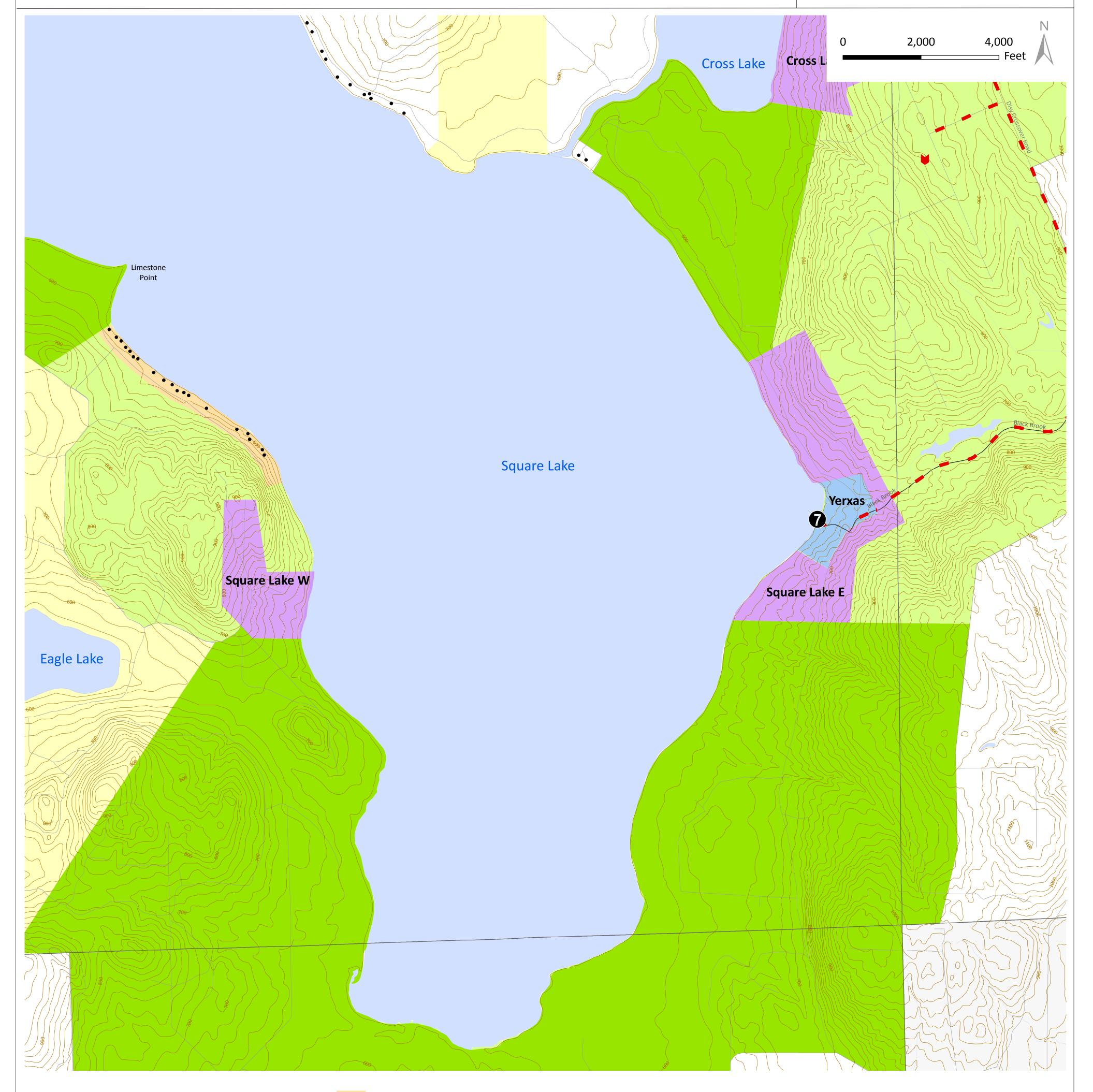


- Direction of Vantage Point
- Travel Route
- Existing & Expanded Residential Leases
 Proposed Residential Development Areas
 Yerxas
 Proposed Conservation Easement
 Remainder of Plan Area
 NonPlan Area
 - Existing Conserved Lands Outside of Plan Area
- Township Boundaries
- Roads, Major
- Roads, Secondary
- Contour Lines (20')
- Abandoned: Commercial
- Residential



Regarding the Proposed Concept Plan for the Fish River Chain of Lakes (Zoning Petition ZP 768)

Stop 7



Direction of Vantage Point	Existing & Expanded Residential Leases		— Township Boundaries	÷	Abandoned: Commercial
 Travel Route 	Proposed Residential Development Areas		— Roads, Major	•	Residential
	Yerxas		Roads, Secondary		
	Proposed Conservation Easement		— Contour Lines (20')		
	Remainder of Plan Area				
	NonPlan Area				
	Existing Conserved Lands Outside of Plan Area				