

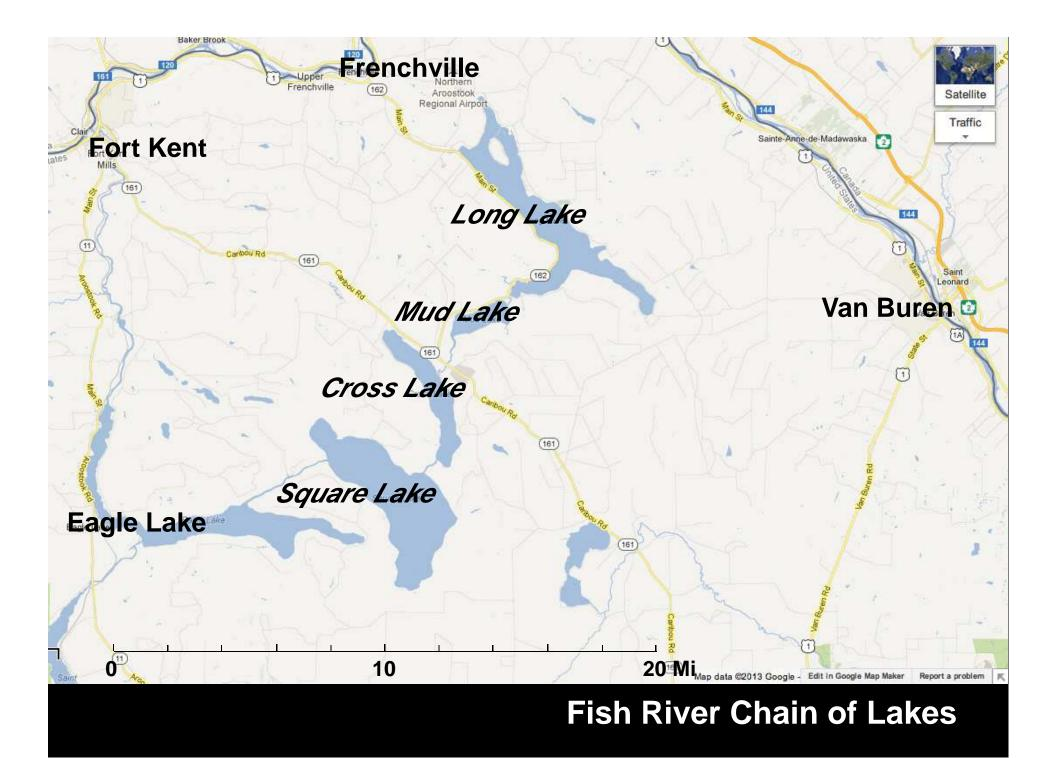


# Fish River Lakes Concept Plan

### Land Use Planning Commission Presque Isle

October 11/12, 2017





First Roach Pond	Blake 2002: 20 yrs ant twp Carry
Plum Creek Land Co. 1,463 acres	Bald Mtn Twp Twp Canal Twp East WELS
Brassua Lake	2004: 20 yrs Thom - Brassua Tom - Kineo Days Canal Gram TI R13 WELS
Moosehead Wildlands, Inc. 5,673 acres	town Twp Twp Twp Twp Twp Twp Twp Twp Twp Twp
Attean Twp. '93: 30	Attean Jackman Pond Saldemy Misery town
Dennistown Plt.	Grant TWP Sapling Twp 1
Lowell & Co. Timber Assoc.	Big Harfords
17,000 acres	T5 R7 Bradster Pond BKP WKR TWP Twp Twp
Moosehead Lake	2009: 30 yrs Mountain Stream Twp Green - Grant - Grant
Plum Creek	KR town Twp Twp West T
380,074 acres	T3 R5 Enchanted West Forks Twp Twp Ellipitsville T3 R5 Enchanted Shirley
Whetstone, Foss	Locus Map 2005: 15 yrs
and Hilton Ponds	Monson Monson
Linkletter & Sons, Inc.	a Blanchard
11,920 acres	Baid Mtn Two Twp Daratunk Twp
	Abbot
Fish River Lakes	Kingsbury Mayfield Pit
	Twp
	LURC/LUPC APPROVED
	CONCEPT PLANS
	CUNCEFI FLANS

# A BRIEF BACKGROUND...

- Started in 2011 to evaluate options for future use of area surrounding Fish River Chain of Lakes
- Data gathering: natural, cultural, regulatory
- Dozens of meetings with LUPC staff & Commissioners, NGOs, Agencies, Town Managers, County Commissioners, NMDC, Leaseholder Association, current license holders
- Concept Plan submitted to LUPC in Dec 2014
- Revised Plan submitted to LUPC in May 2017
- Plan accepted as complete: September 6, 2017
- LUPC Introduction and Site Visit, October 2017.

## **DATA COLLECTION**

Soils Investigations

Unique Areas Program Unique Areas

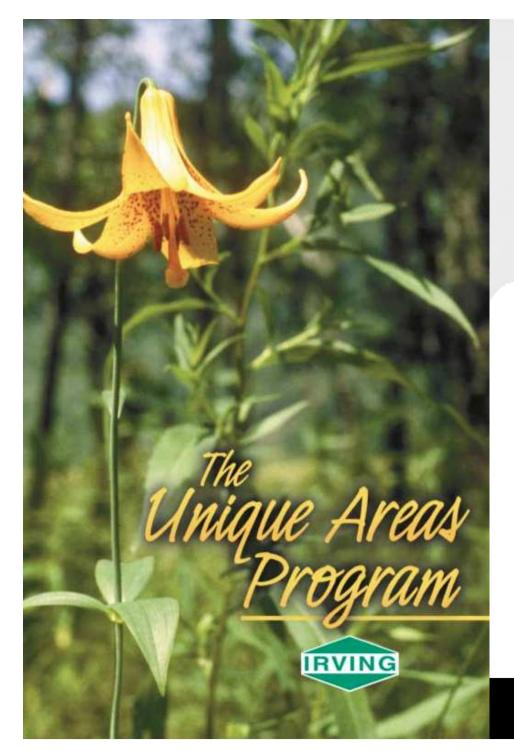
Smelt streams

Deer Wintering Areas LiDAR Data

Rusty Blackbird Study • 2012

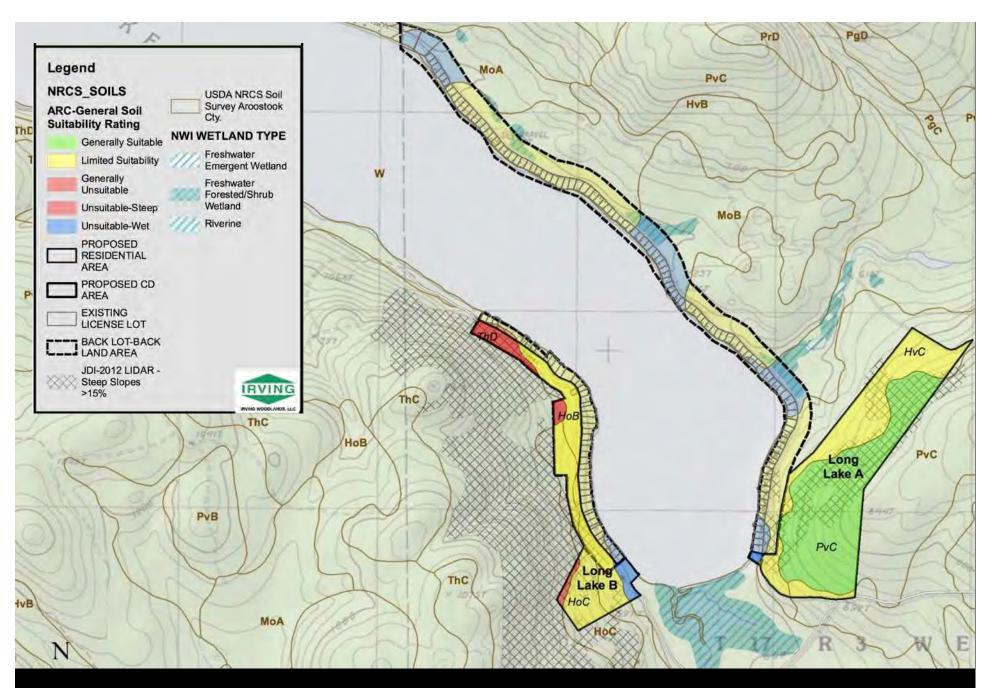
**Beginning with** 

Habitat



- Presence of rare or uncommon species
- Critical habitats
- Outstanding, rare or uncommon stand types
- Unique geological features
- Historical and archaeological features
- Sites with high aesthetic appeal

### Irving Unique Areas Program



#### **Soils Investigations**

## **Agency Meetings / Contacts**

- LUPC Staff: Meetings / Field Trips / Soils Peer Reviewer
- LUPC Commissioners
- Northern Maine Development Commission
- Inland Fisheries and Wildlife
- Department of Transportation
- Department of Environmental Protection
- Bureau of Parks & Lands
- Maine Forest Service
- Natural Resource Conservation Service
- Maine Historic Preservation Commission
- US Army Corps of Engineers
- US Fish & Wildlife Service
- Maine Natural Areas Program

## **NGO Meetings**

- Maine Audubon
- Forest Society of Maine
- The Nature Conservancy
- Maine Winter Sports
- Natural Resources Council of Maine

## Leaseholder Outreach

- Leaseholder Association
- All leaseholders (200 in attendance)
- Club 17
- Individual contacts

### **Community Contacts**

- Northern Aroostook County Town Managers
- Van Buren Town Officials
- Aroostook County Commissioners / Administrator
- Sinclair Treatment Plant Engineer (W-P) and Operator
- Community Guided Planning & Zoning Committee

## **CONCEPT PLAN OVERVIEW**

**Existing Conditions** 

Area of Concept Plan

51,015 acres / 80 square miles

**Existing Development** 

**Shoreline Owned** 

425 camp lots

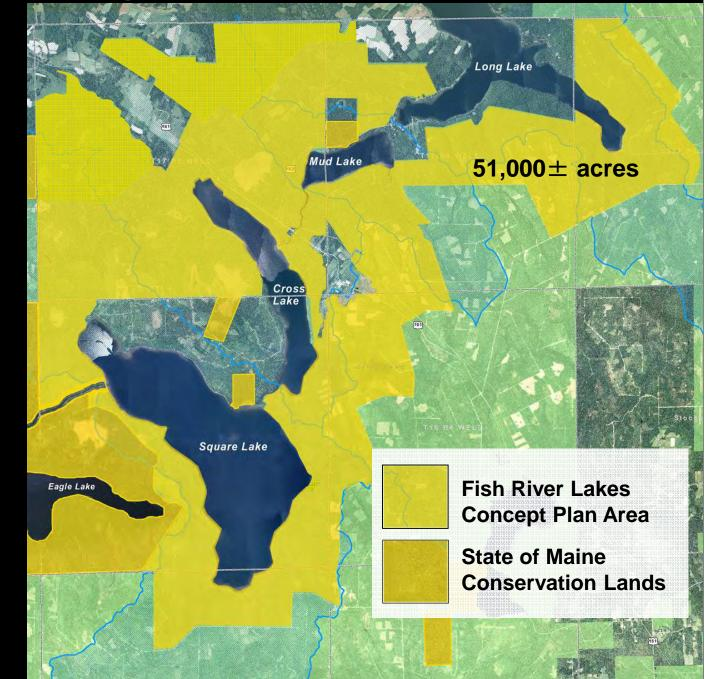
34.5 miles (lakes/thoroughfares)

**Shoreline Occupied** 

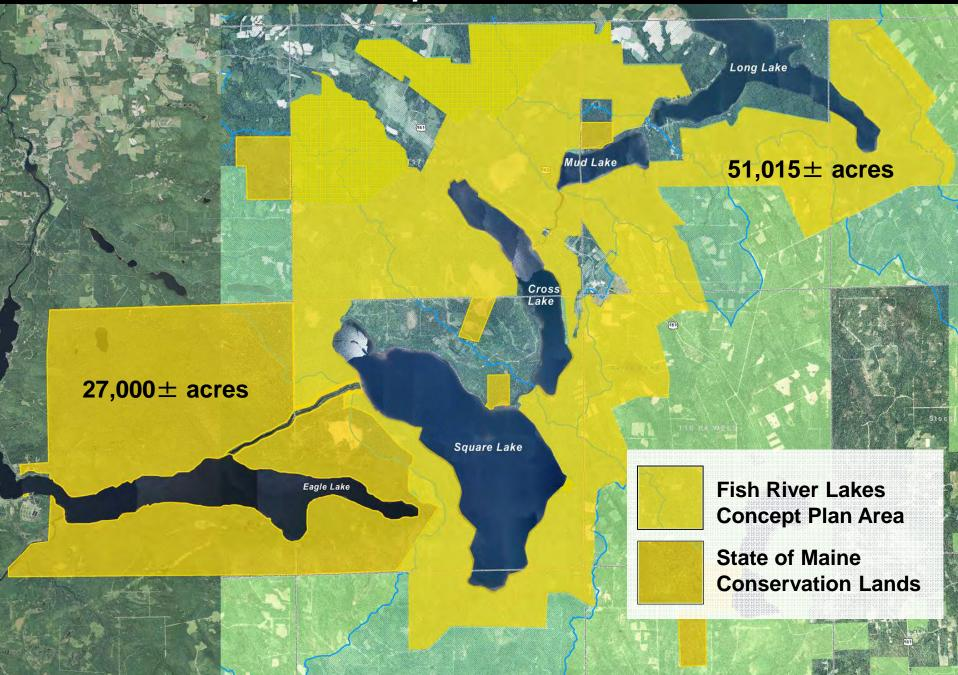
9.4 miles

All areas are approximate

### **Concept Plan Area**

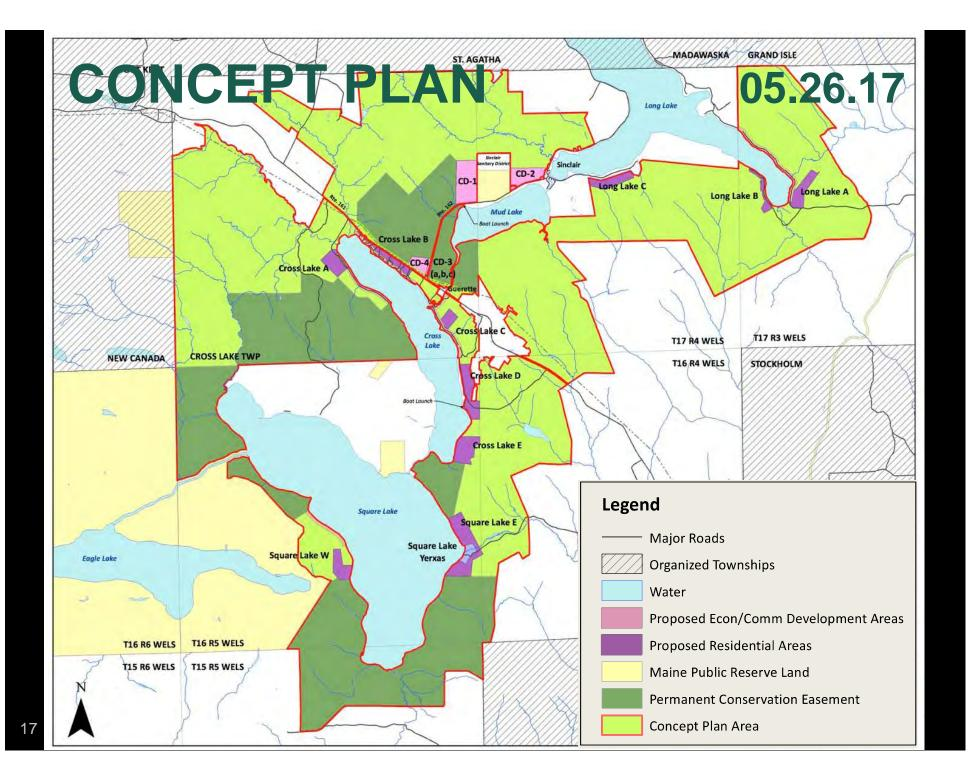



#### **Concept Plan + State Conservation Lands**



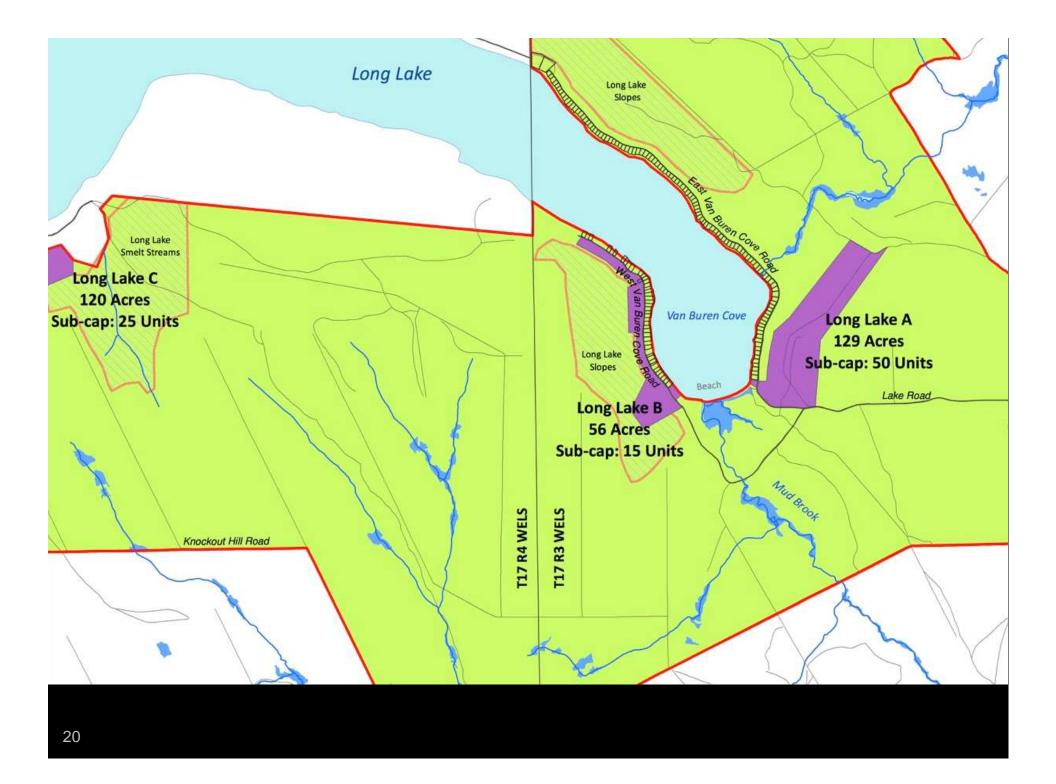
## **PUBLIC BENEFITS**

- Preservation of the working forest / OBF principles
- Allowing organized and limited development
- Preserving public access
- Access to lakes
- Maintenance of habitat and natural resources
- Preservation of nearly 17 miles of undeveloped shoreline
- Conservation Easement on 14,600 acres
- Planning for potential sale of leased/licensed lots
- Water quality benefit from back lots
- Favorable impacts to local economy











# MUD LAKE

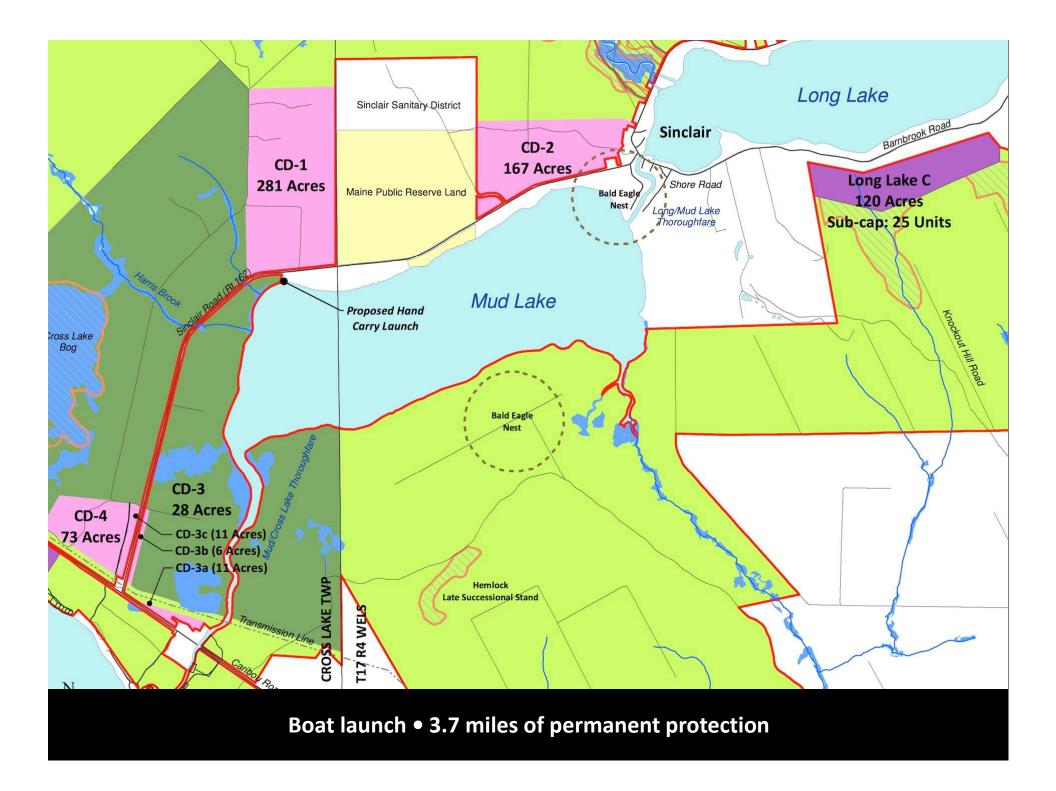
Ð

0

H

< N >

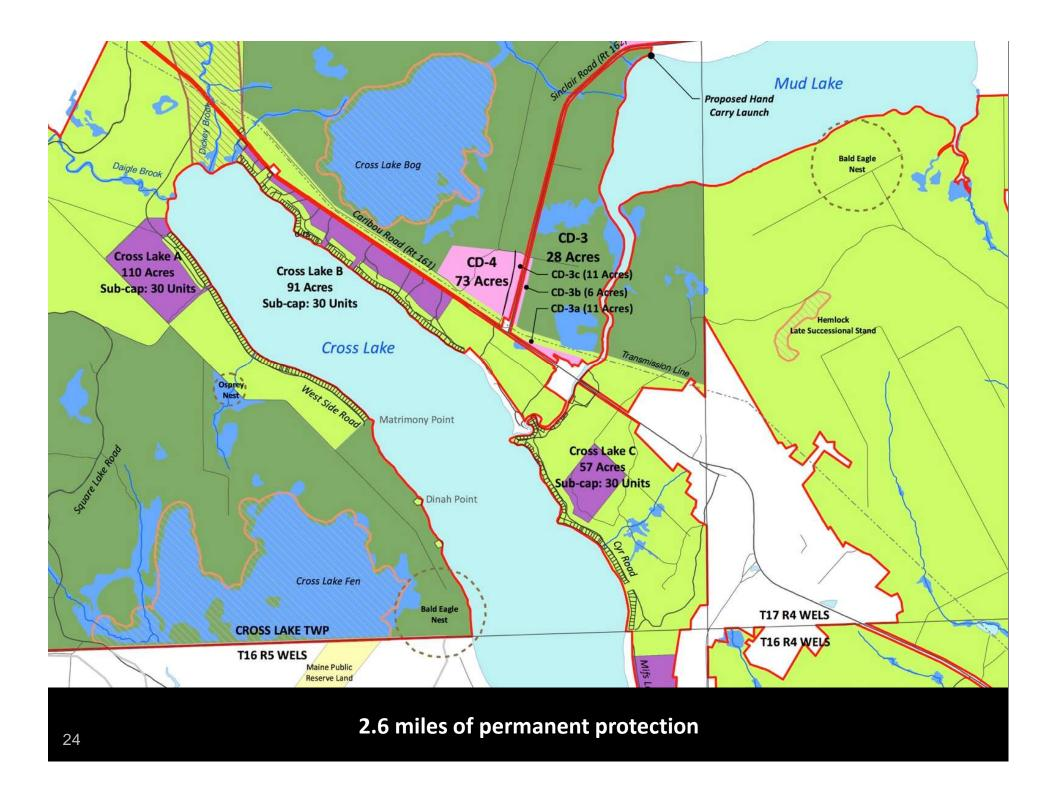
No Residential Development

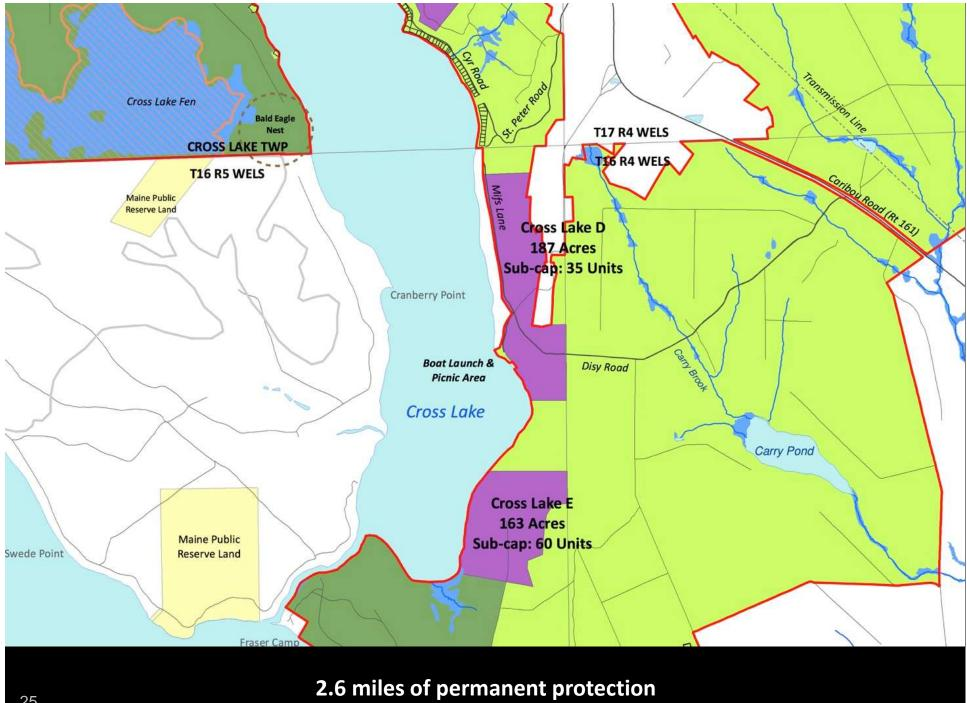




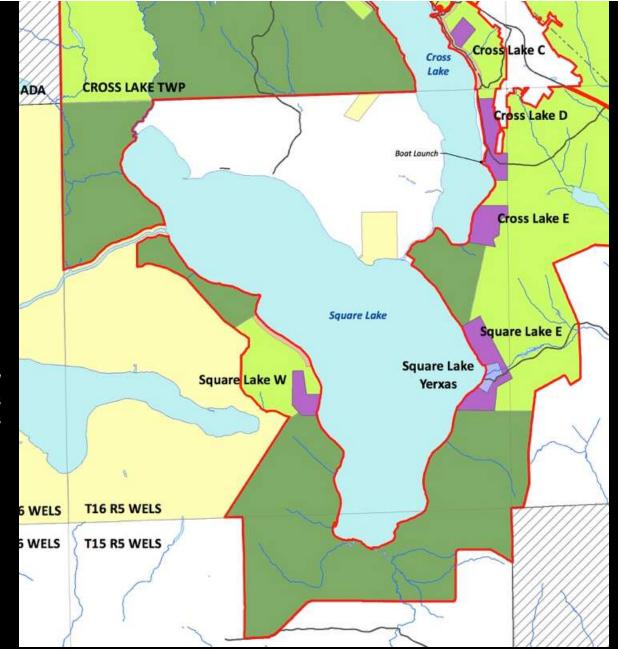
Total: Up to 125 Units











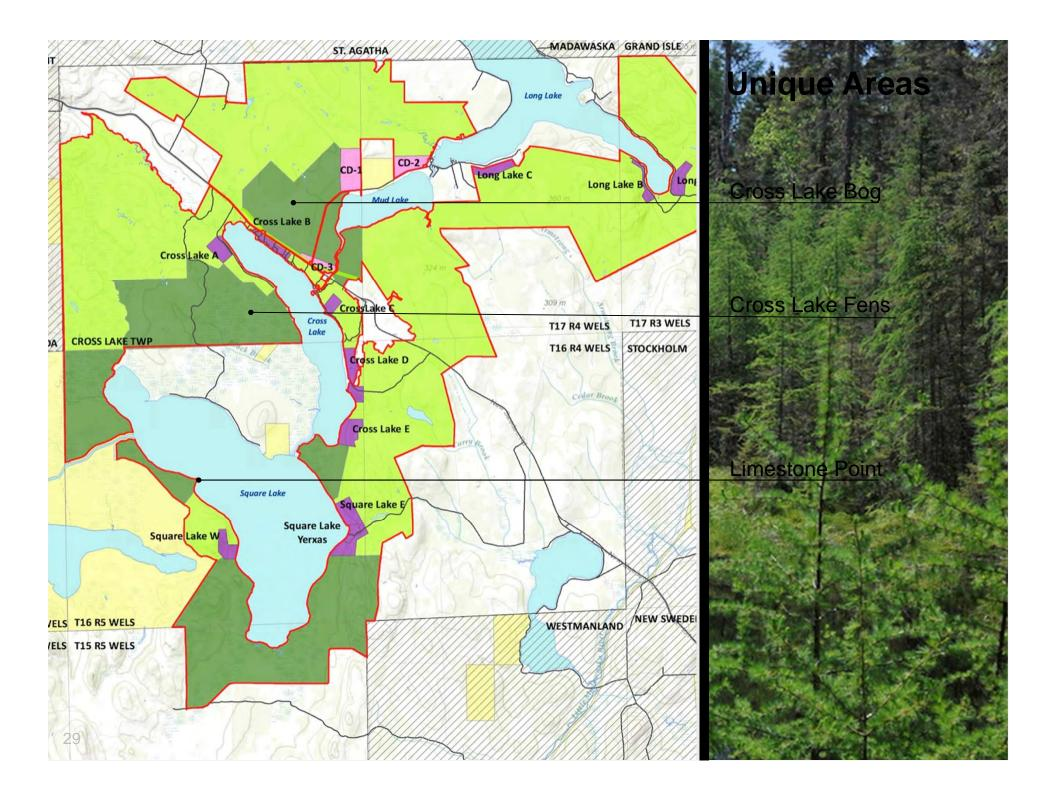
Square Lake Yerxas 51 Acres Sub-cap 67 Units

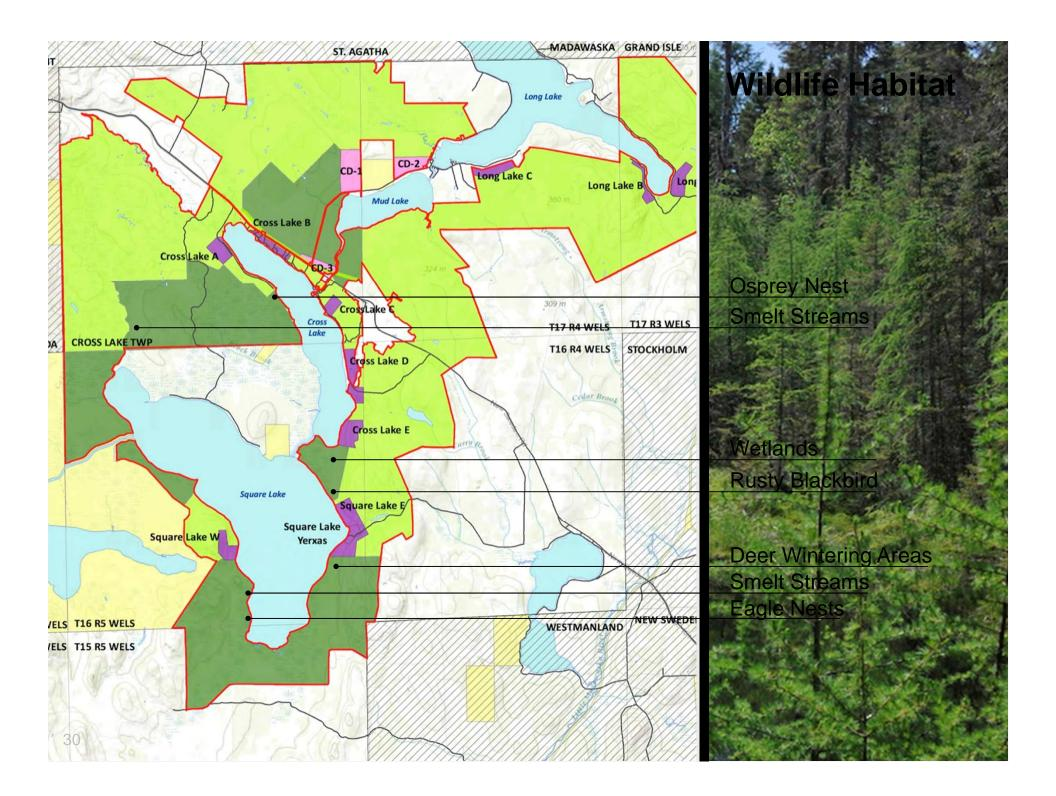
Square Lake E 278 Acres Sub-cap 85 Units

Square Lake W 121 Acres Sub-cap 30 Units

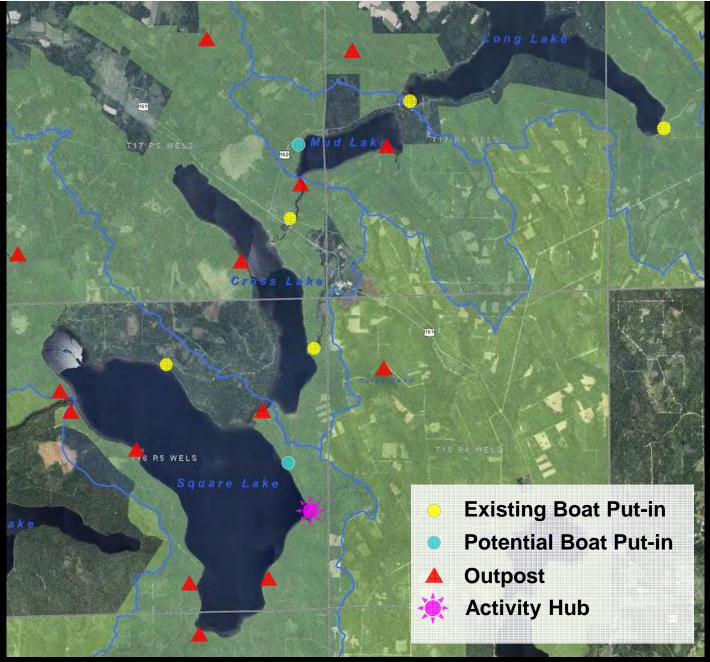
#### **10.6 miles of permanent protection**

# **CONSERVATION FOCUS**









## **HUB & SPOKES CONCEPT**

## **CONCEPT PLAN OVERVIEW**

Future Allowable Development • 30-year plan

**New Residential Zones** 

330 units max 1,376 acres

547 acres

Econ/Comm Development 6 areas

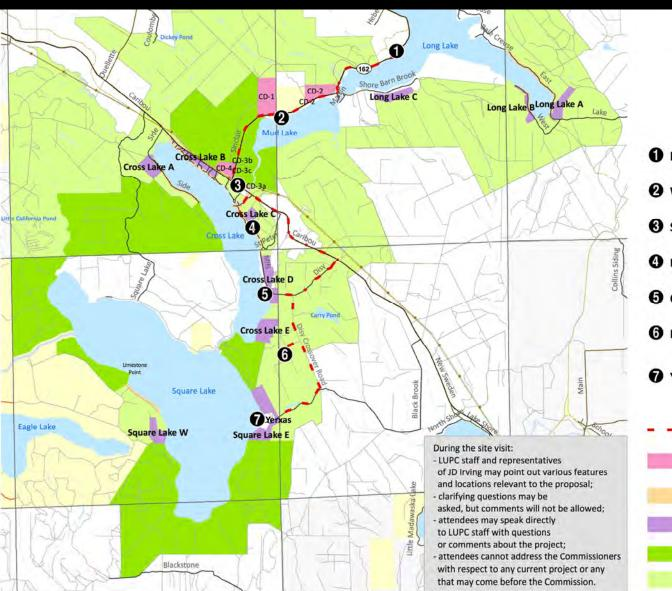
**Total Development Area** 

1,923 acres 3.8% of Concept Area

**Conservation Easement** 

16.9 miles of shoreline14,600 acres28.6% of Concept Area

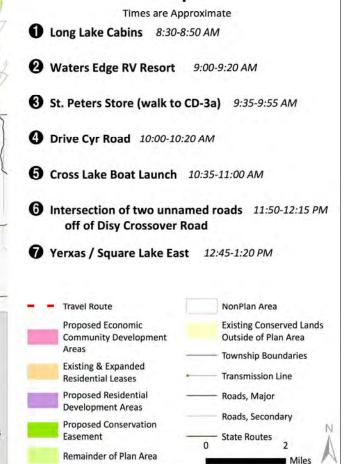
All areas are approximate



#### October 12, 2017 Site Visit

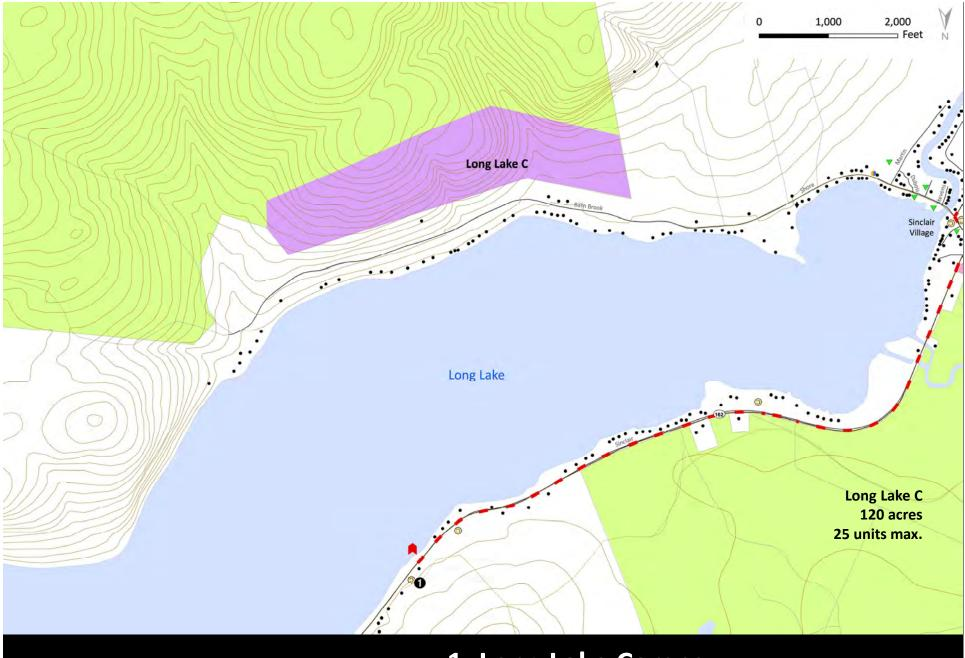
Regarding the Proposed Concept Plan for the Fish River Chain of Lakes (Zoning Petition ZP 768)

#### Stops



#### Overview





#### 1. Long Lake Camps



Approximate Location of LL-C Residential Development Area



Long Lake Character




Compatible Development 


• Variety of Opportunities



Proximity to Sinclair • Sanitary District • Waterfront Access



Shore Road Context • Hillside Development



## 2. Mud Lake



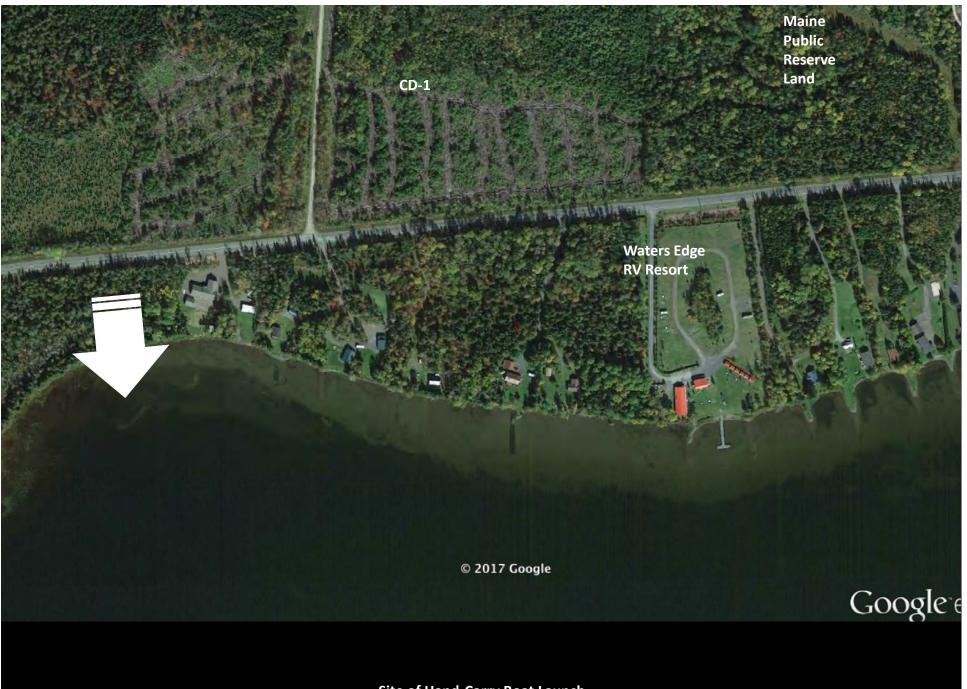
Sanitary District • Public Highways • Conservation Easement




Sinclair Village • IF&W Access Priority



Evolution of Plan • Active Harvesting



Site of Hand-Carry Boat Launch

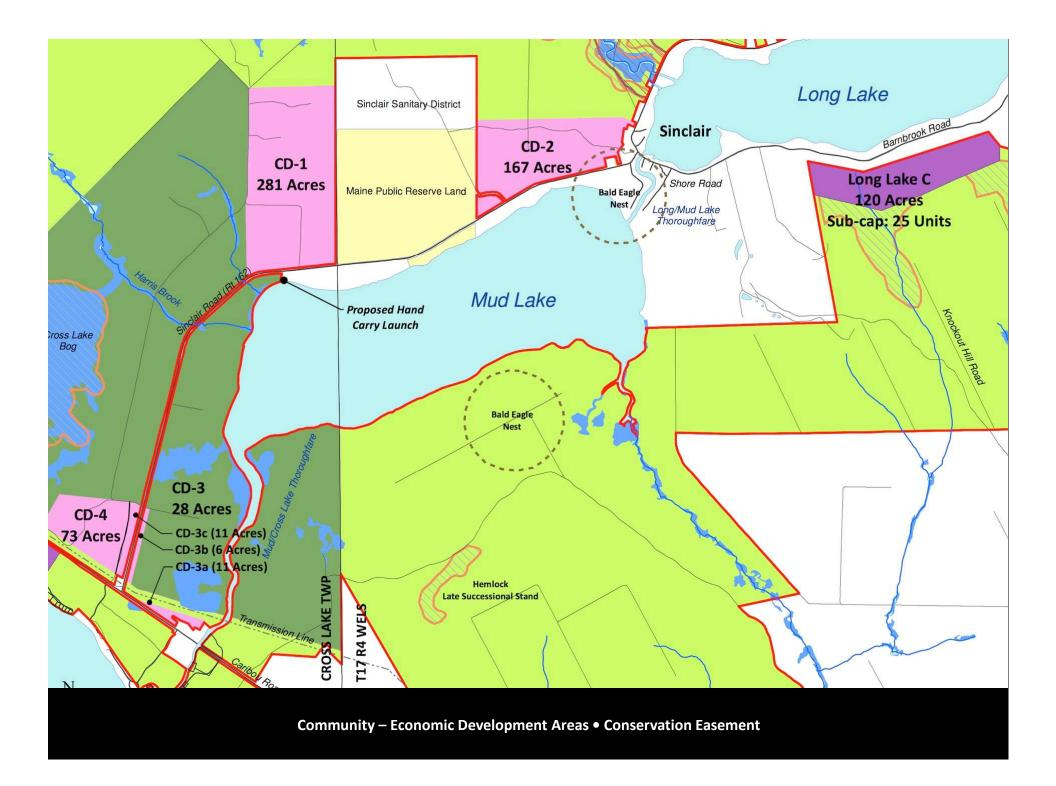


Site of Hand-Carry Boat Launch • Water Depths



Site of Hand-Carry Boat Launch • Water Depths

3. Community/Economic Dev. Area CD-3a






Cross Lake Residential Areas • CD Areas • Major Roadways



3. CD-3a



Village of Guerette • CD-3a




Village of Guerette



**Established Commercial Center** 



Route 161 Frontage • Proximity to Development Areas

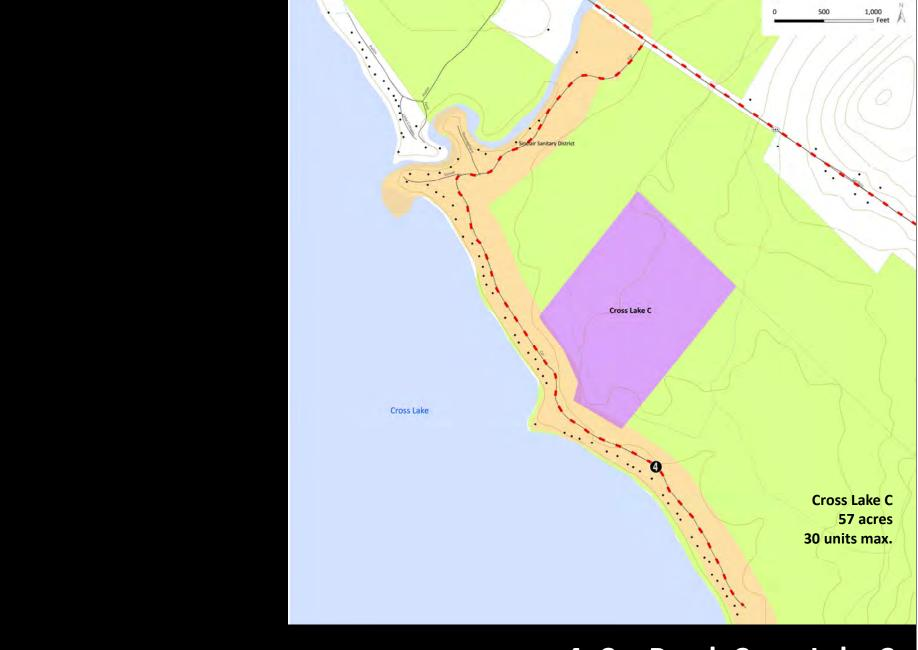


ATV / Snowmobile Route



Rt. 161/162 • New Substation • Site of Earlier Commercial Development





## 4. Cyr Road: Cross Lake C




Northeast End of Cross Lake • Cross Lake Bog






Eastern Lakefront and Thoroughfare near Cross Lake C



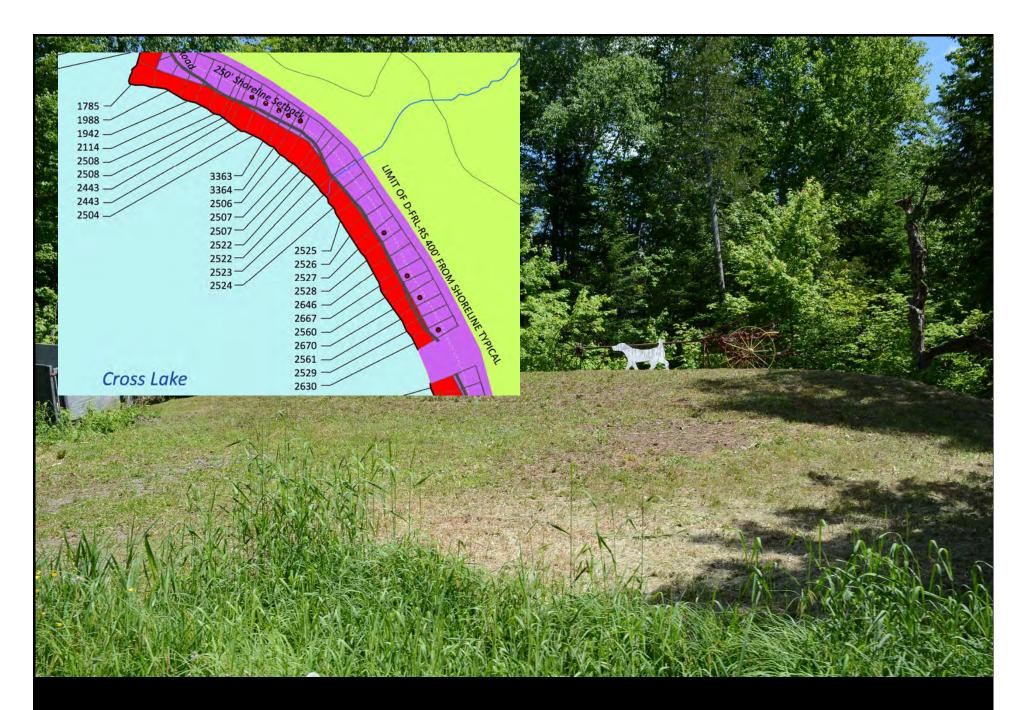
Cross Lake C • Soil Conditions • Trail System • Access



**Opportunity for Water Access** 

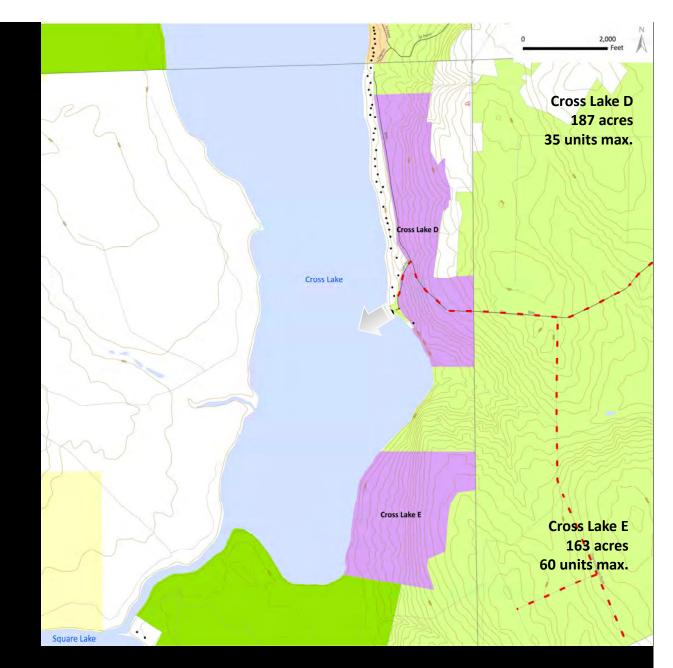


Back Lots • Opportunity for Replacement Septic Systems



Back Lots • Opportunity for Replacement Septic Systems


5. Cross Lake Boat Launch




## 5. Cross Lake Boat Launch



Cross Lake D • 187 Ac. • Disy Road Access • Ownership




Cross Lake Boat Launch • Beach • Picnic Area





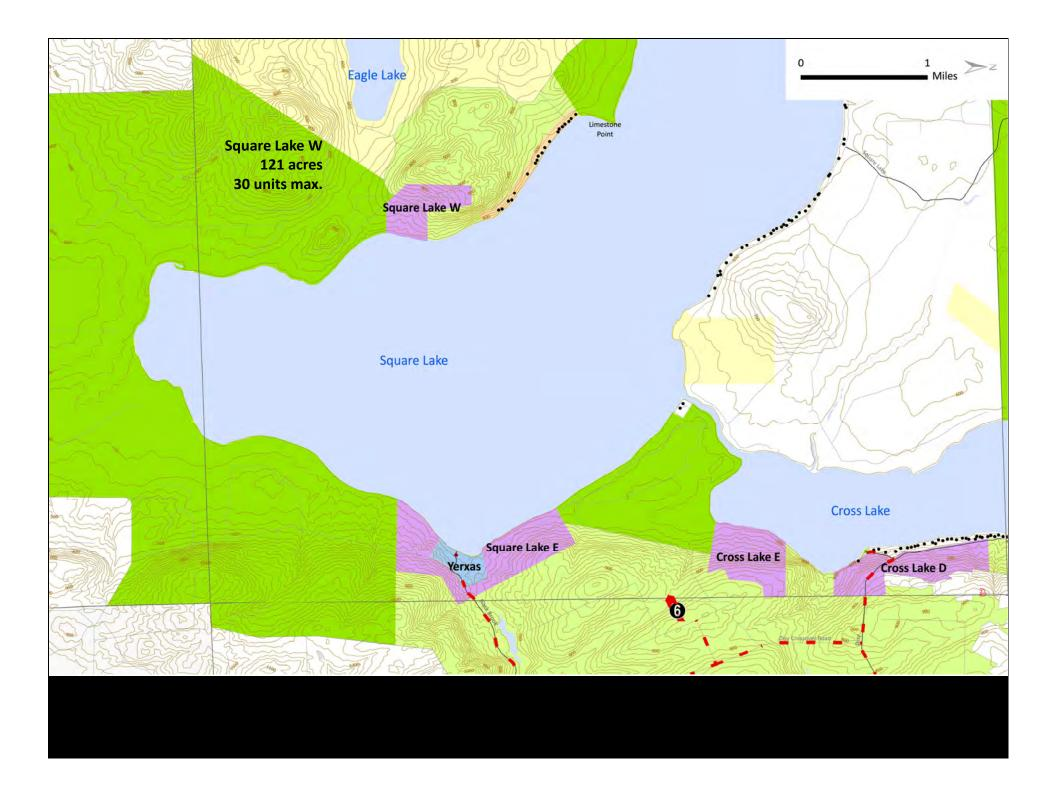
South End • Conservation Easement • Cross Lake E




Cross / Square Lake Thoroughfare



## 6. Near Disy Crossover Road





Approximate location of Square Lake West


Approximate location of Limestone Point



## 6. Near Disy Crossover Road




Disy Cross Road • Recent Harvest / Reforestation



East Side Square Lake • South of SL East • Conservation Easement



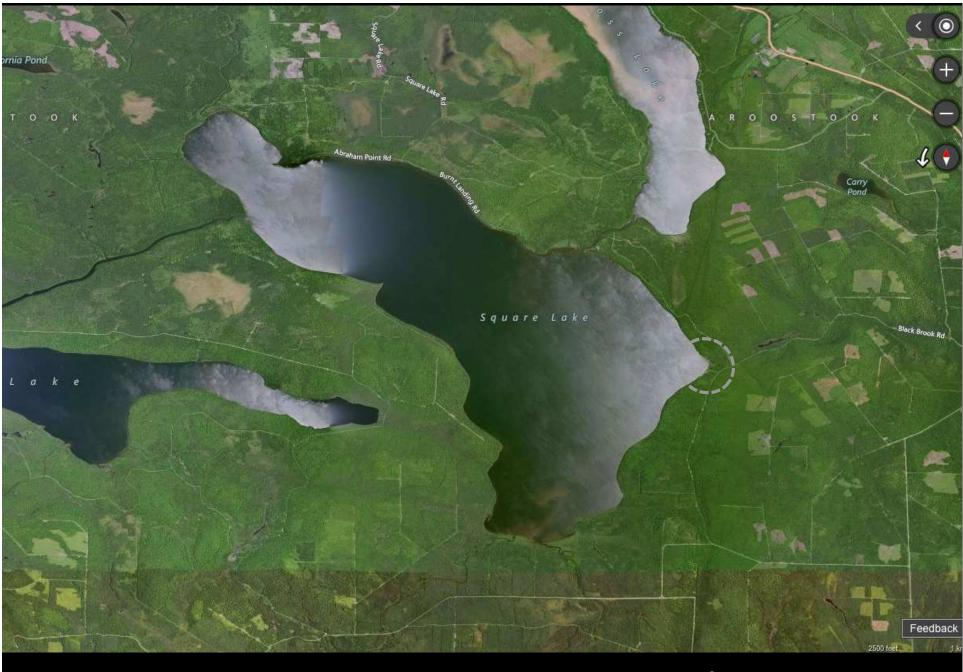
South End of Square Lake • Goddard Brook • Conservation Easement





West Side of Square Lake • Conservation Easement • Preserved Shoreline






## 7. Yerxas / Square Lake East




7. Yerxas / Square Lake East






Suitable Soils • Exposure • Access • Traditional Setting



Square Lake West: 2.7 miles • Hillside Development




Hub & Spokes Concept



Pebbly Beach • Sheltered Cove



Dramatic Setting • Potential Water Access • Abundant Natural Resources



Limitations to Future Development

