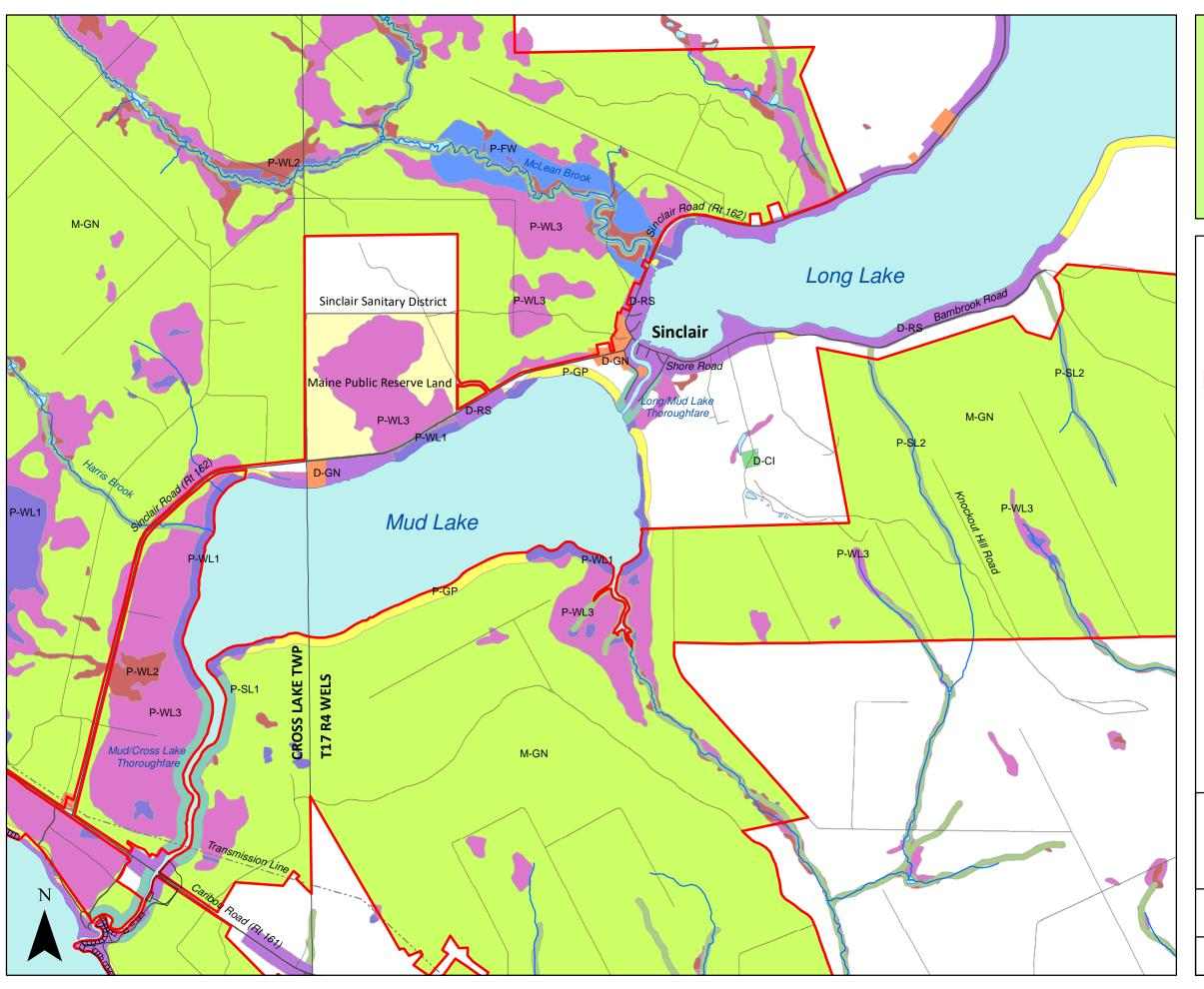
FISH RIVER CHAIN OF LAKES CONCEPT PLAN

- 1. Location Map
- 2. Concept Plan Area
- 3. Key Map
- 4. Existing LUPC Subdistricts Long Lake
- 5. Existing LUPC Subdistricts Long Lake / Mud Lake
- 6. Existing LUPC Subdistricts Mud Lake / Cross Lake
- 7. Existing LUPC Subdistricts Cross Lake / Square Lake
- 8. Existing LUPC Subdistricts Square Lake (North)
- 9. Existing LUPC Subdistricts Square Lake (Mid)
- 10. Existing LUPC Subdistricts Square Lake (South)
- 11. Development Patterns 1931
- 12. Development Patterns 1953
- 13. Development Patterns 1986
- 14. Existing Residential Development Long Lake
- 15. Existing Residential Development Cross Lake (NW)
- 16. Existing Residential Development Cross Lake (SE)

- 17. Existing Residential Development Square Lake
- 18. Watersheds
- 19. Natural Resources Irving Data Sources
- **20. Natural Resources** State Agency Data
- 21. Concept Plan Summary
- 22. Development Areas Long Lake
- 23. Development Areas Long Lake / Mud Lake
- 24. Development Areas Mud Lake / Cross Lake
- 25. Development Areas Cross Lake / Square Lake
- **26. Development Areas** Square Lake
- 27. Proposed Land Use Zones Long Lake
- 28. Proposed Land Use Zones Long Lake / Mud Lake
- 29. Proposed Land Use Zones Mud Lake / Cross Lake
- **30. Proposed Land Use Zones** Cross Lake / Square Lake
- **31. Proposed Land Use Zones** *Square Lake*
- 32. Existing Recreational Resources


- 33. Remote Campsites and Remote Rental Cabins
- 34. Publicly Accessible Water Access Sites
- 35. Irving Ownership
- **36.** Access to Development Areas
- 37. Deed References
- **38. FEMA Flood Zone** Long Lake / Mud Lake
- 39. FEMA Flood Zone Mud Lake / Cross Lake
- 40. Back Lots Long Lake: Northeast Side
- **41.** Back Lots Long Lake: Southeast Side and West Side
- 42. Back Lots Cross Lake: North End A
- 43. Back Lots Cross Lake: North End B
- 44. Back Lots Cross Lake: North End C
- 45. Back Lots Cross Lake: Thoroughfare
- **46.** Back Lots Cross Lake: South of Thoroughfare
- **47. Back Lots** Square Lake: West Side

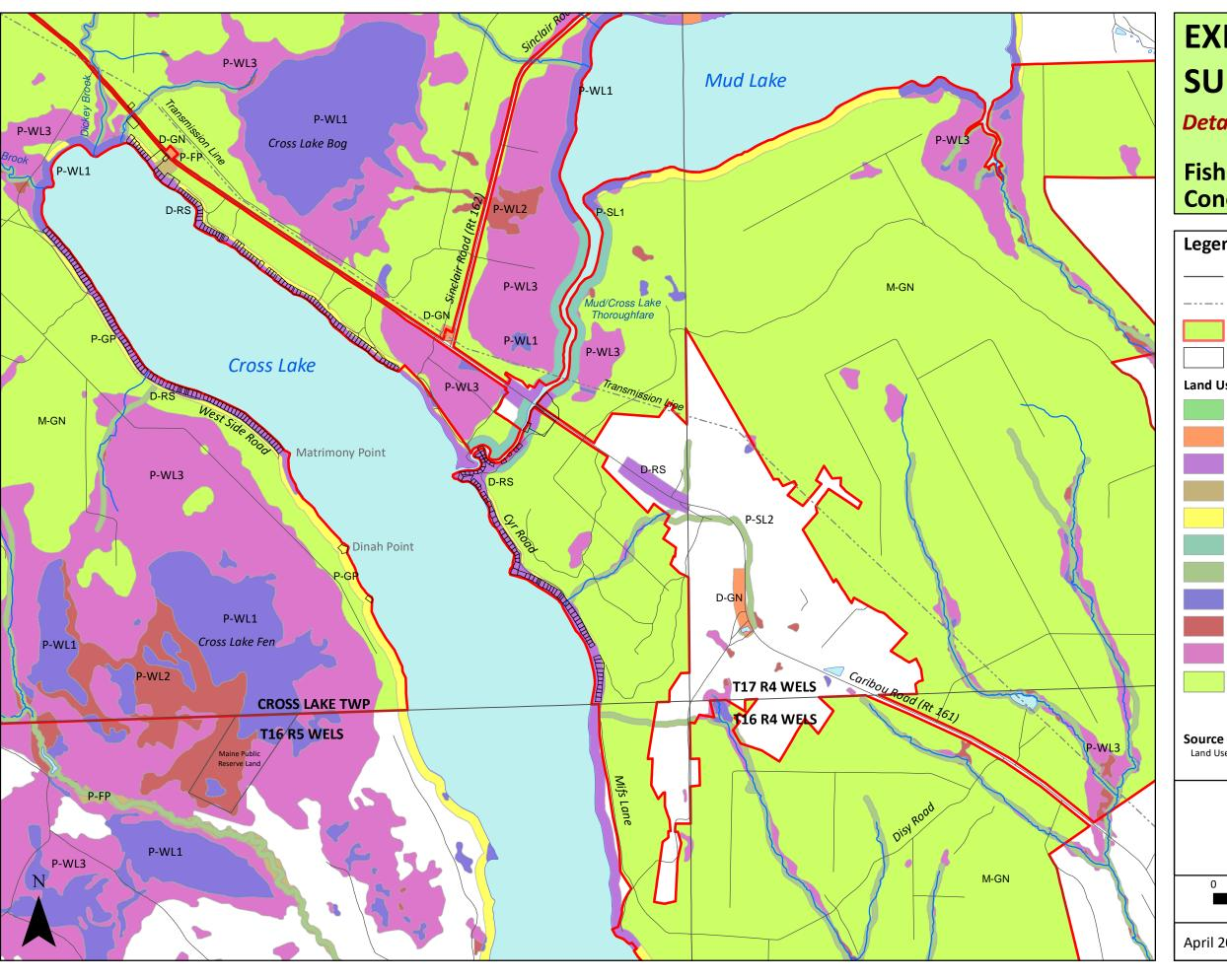




EXISTING LUPC SUBDISTRICTS

Detail Area B

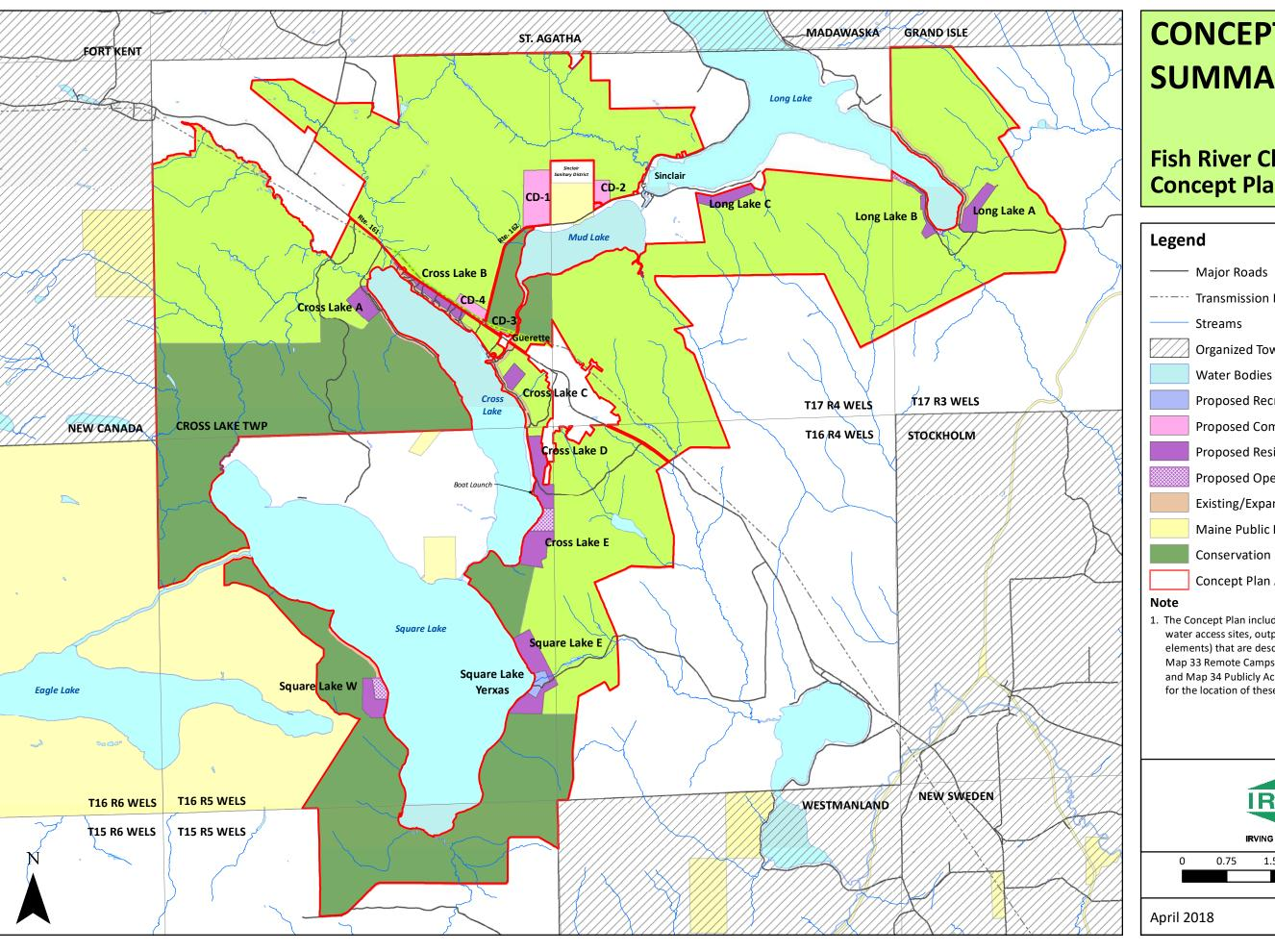




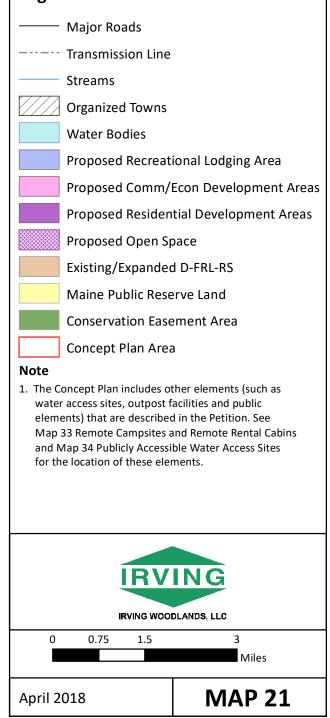
EXISTING LUPC SUBDISTRICTS

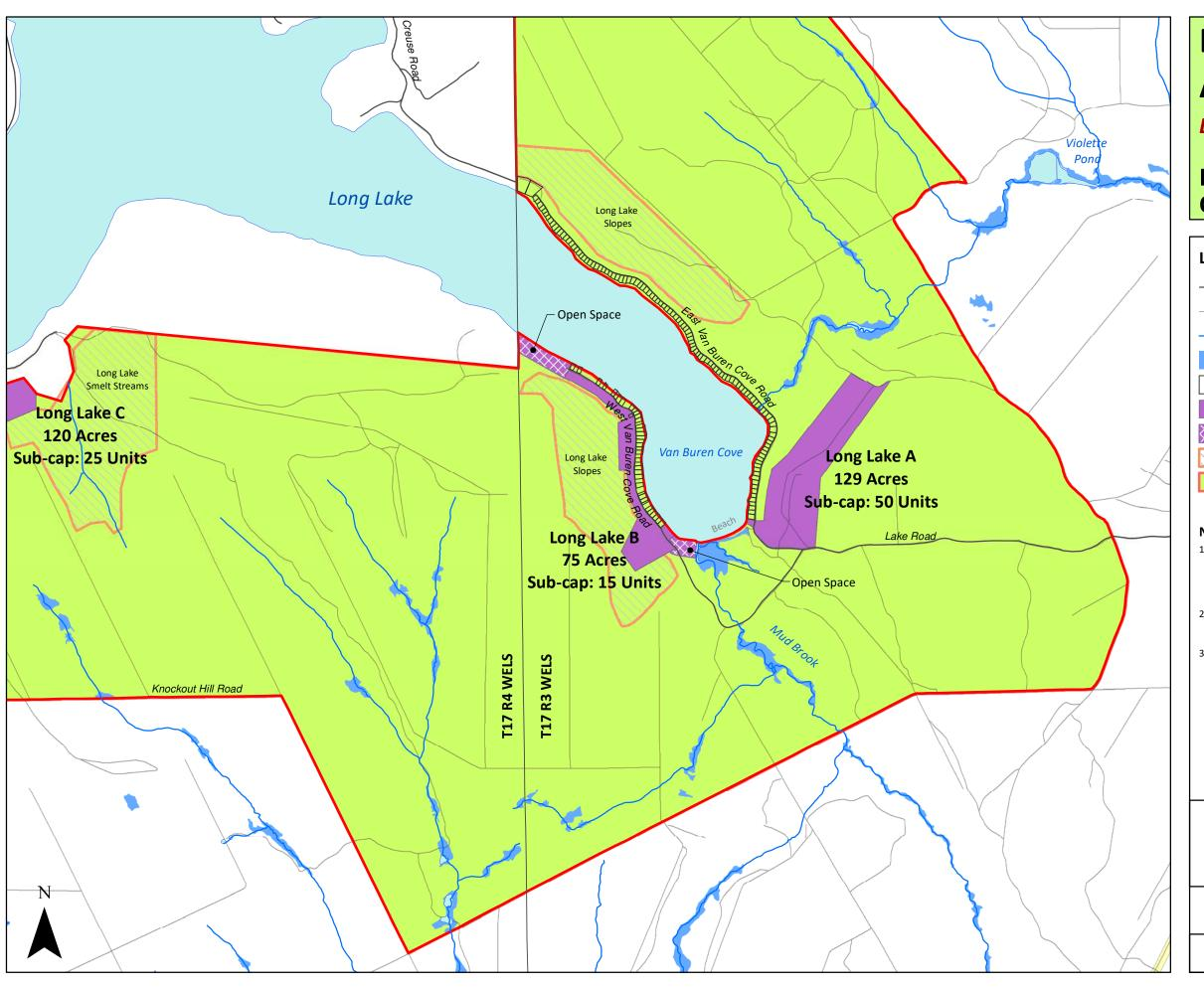
Detail Area C





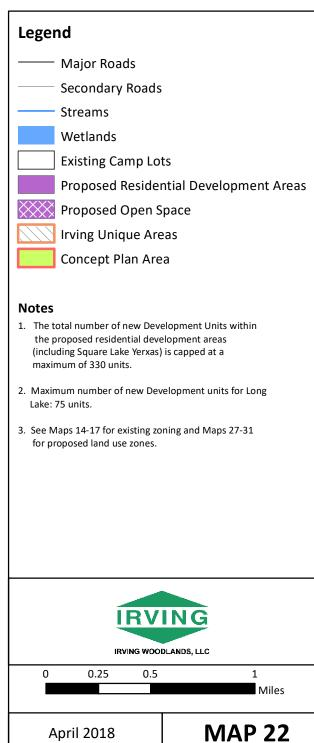
CONCEPT PLAN SUMMARY



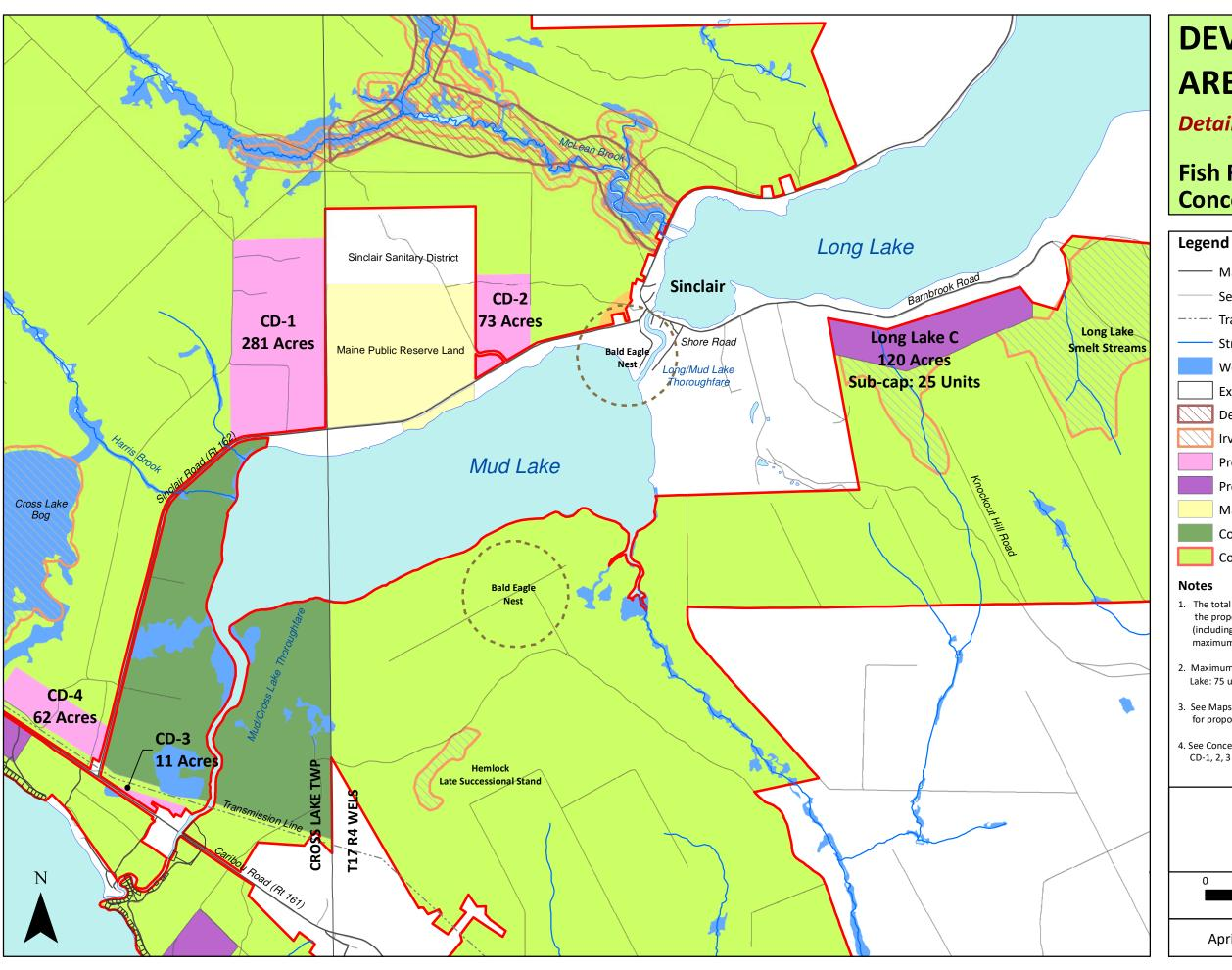


Detail Area A

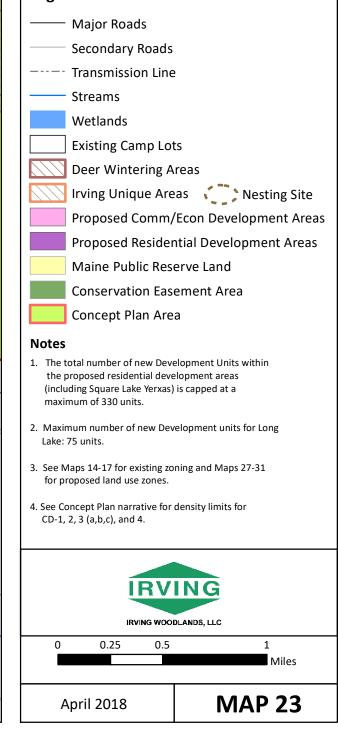
Fish River Chain of Lakes Concept Plan

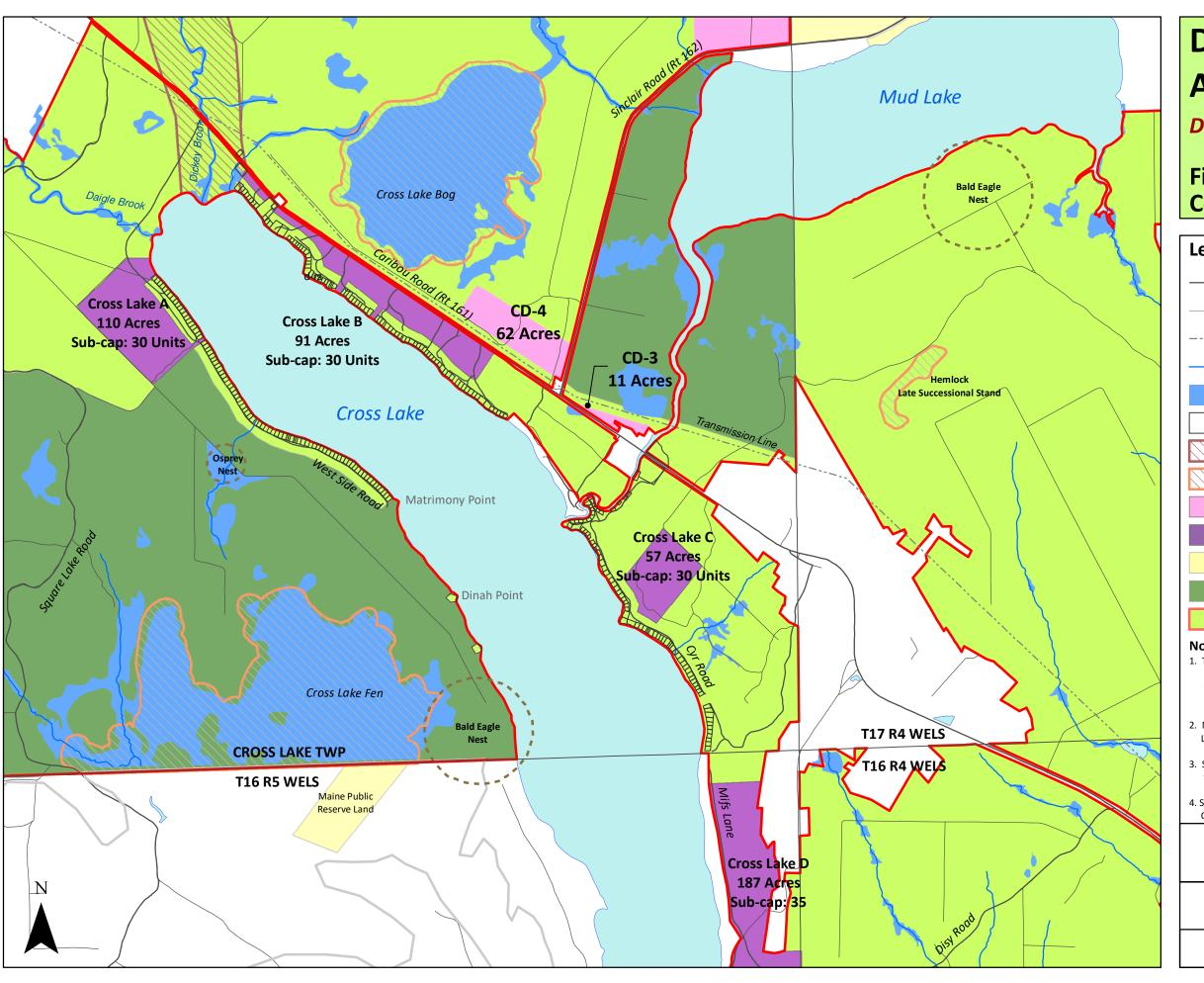


April 2018



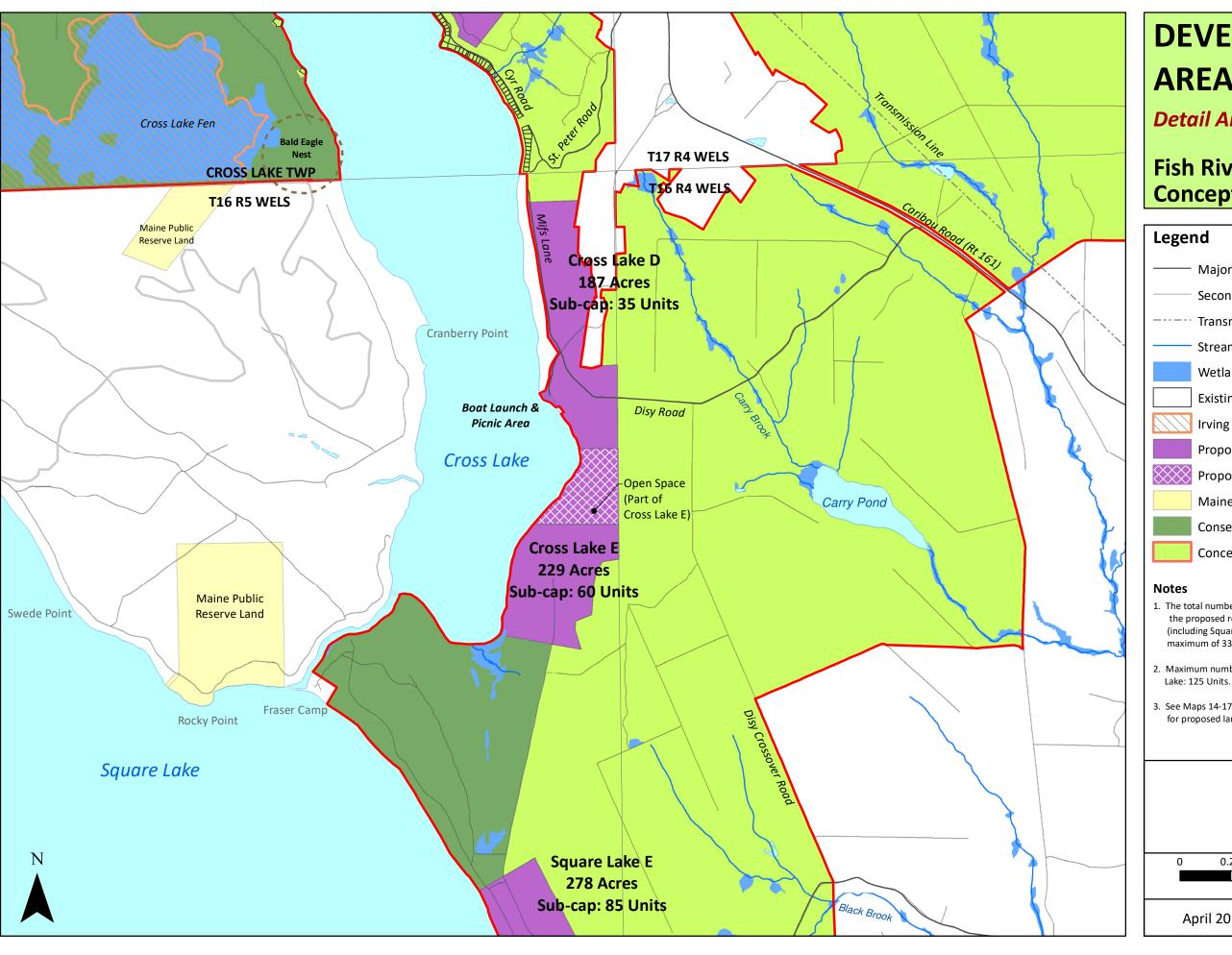
Detail Area B





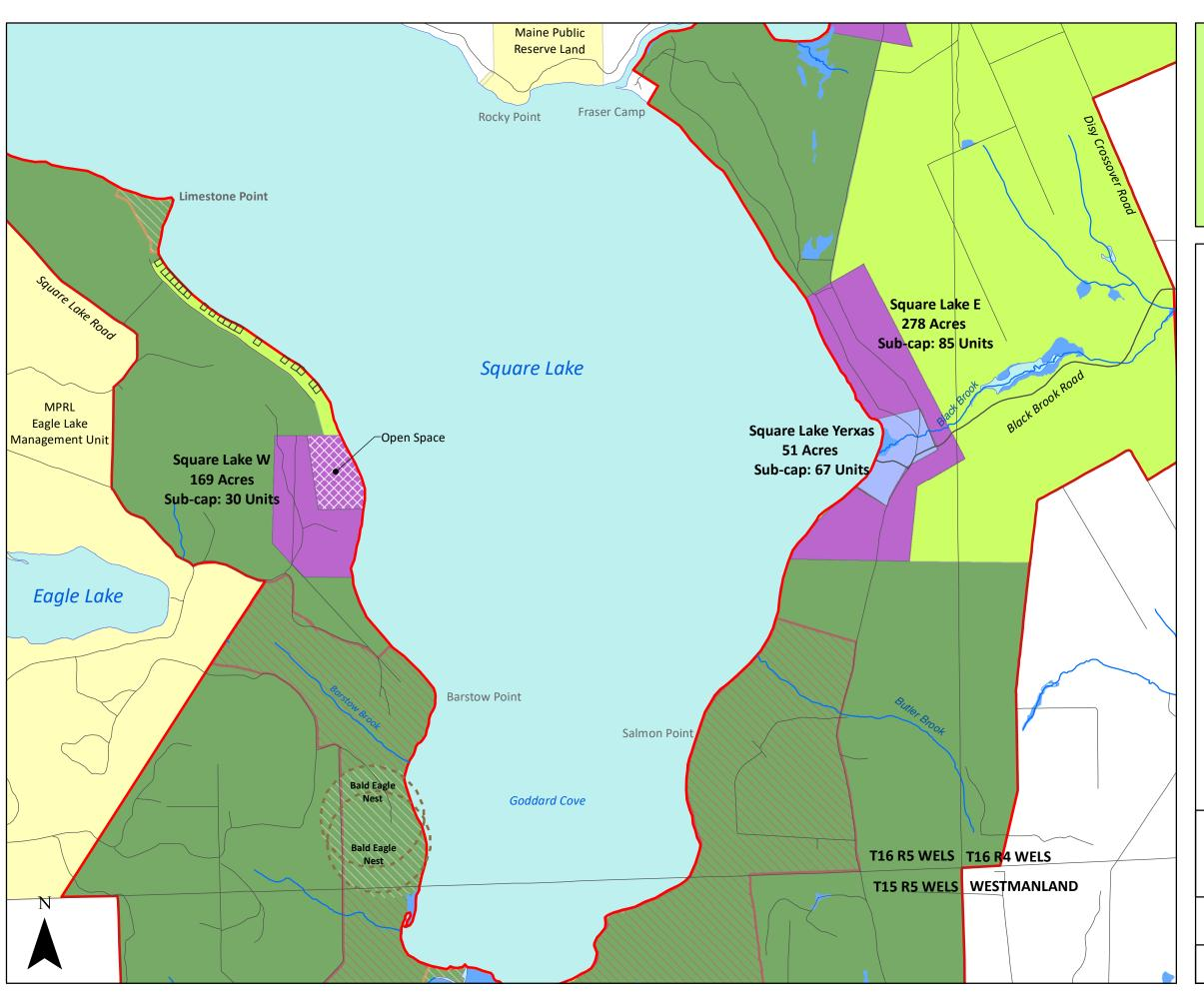
Detail Area C



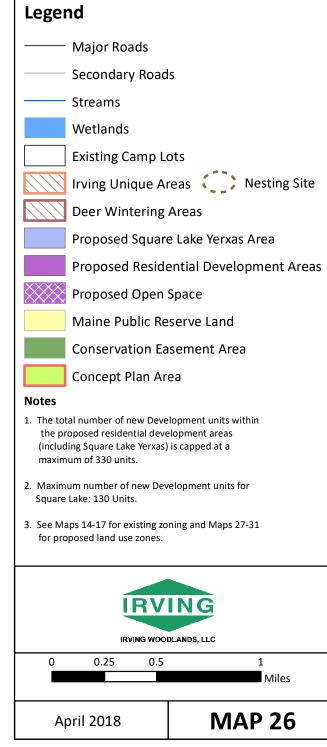


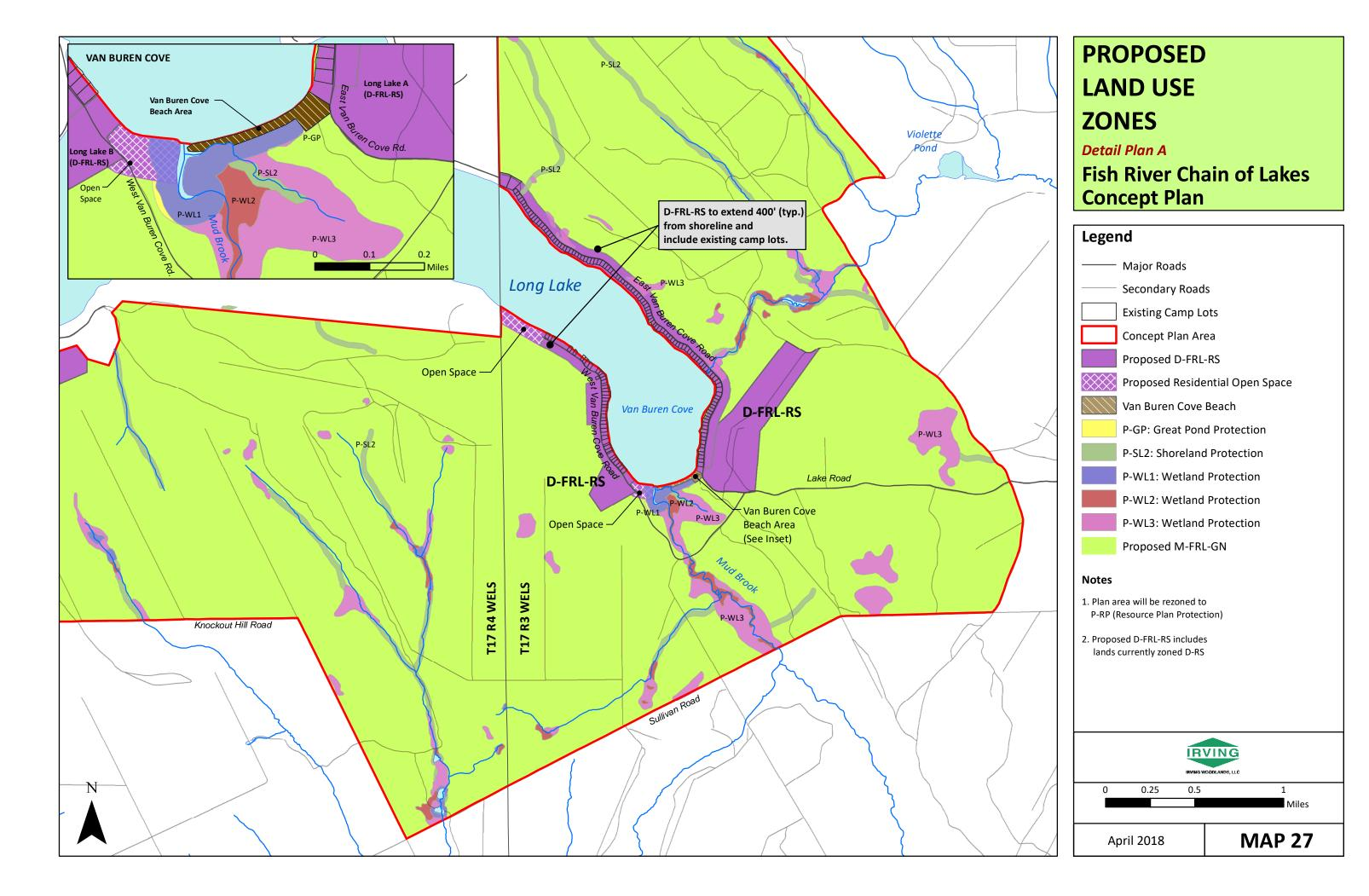
Detail Area D

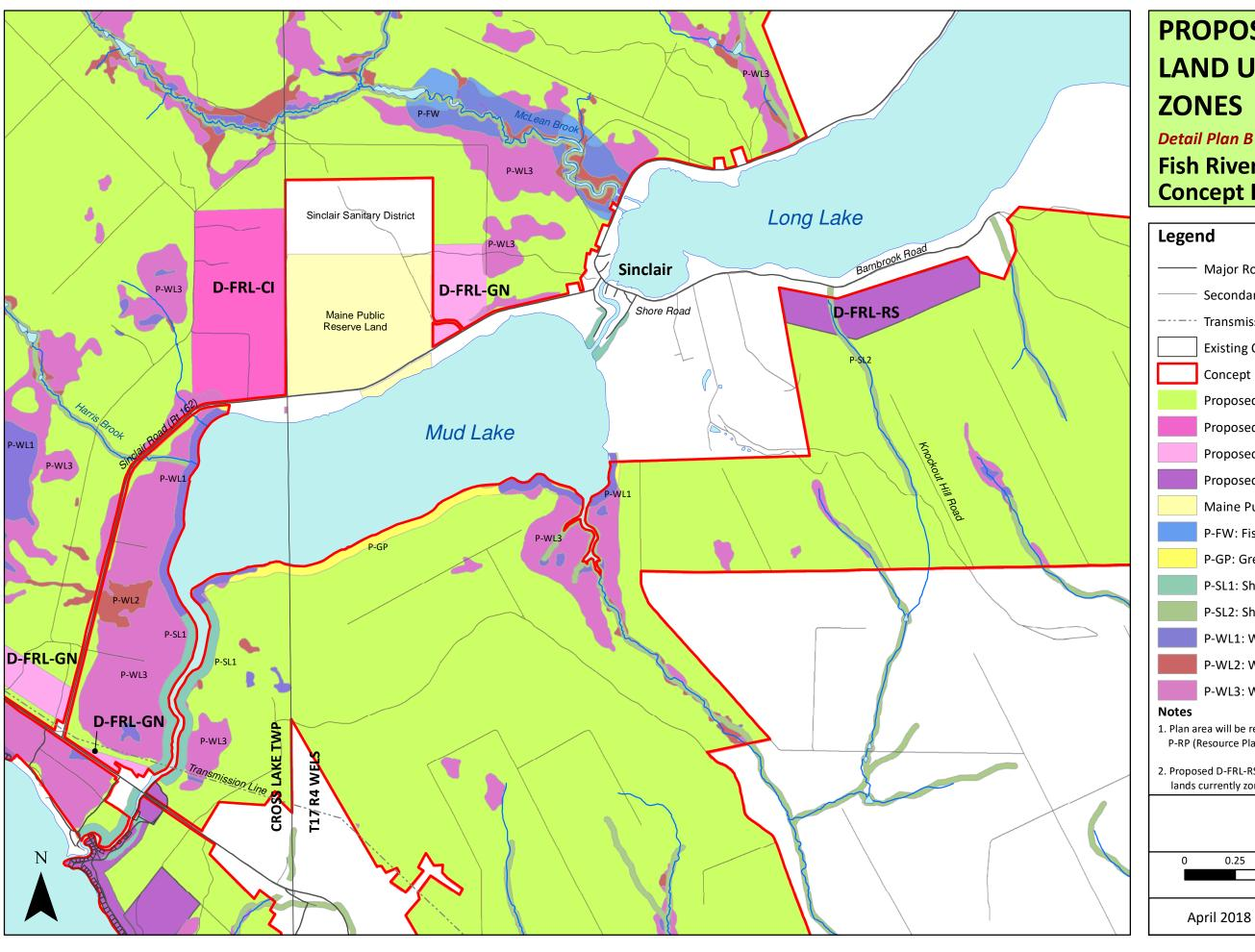




Detail Area E

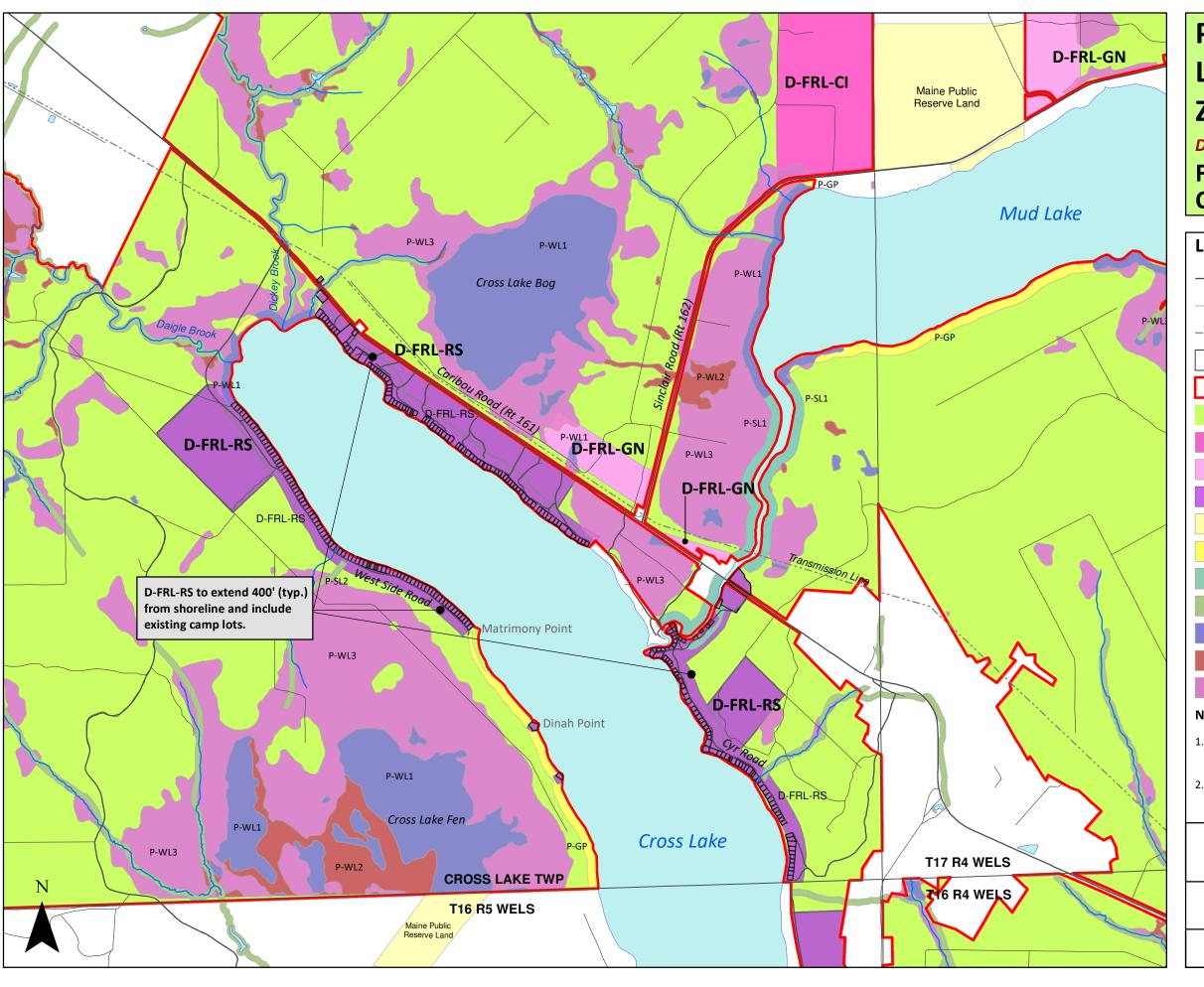






PROPOSED LAND USE

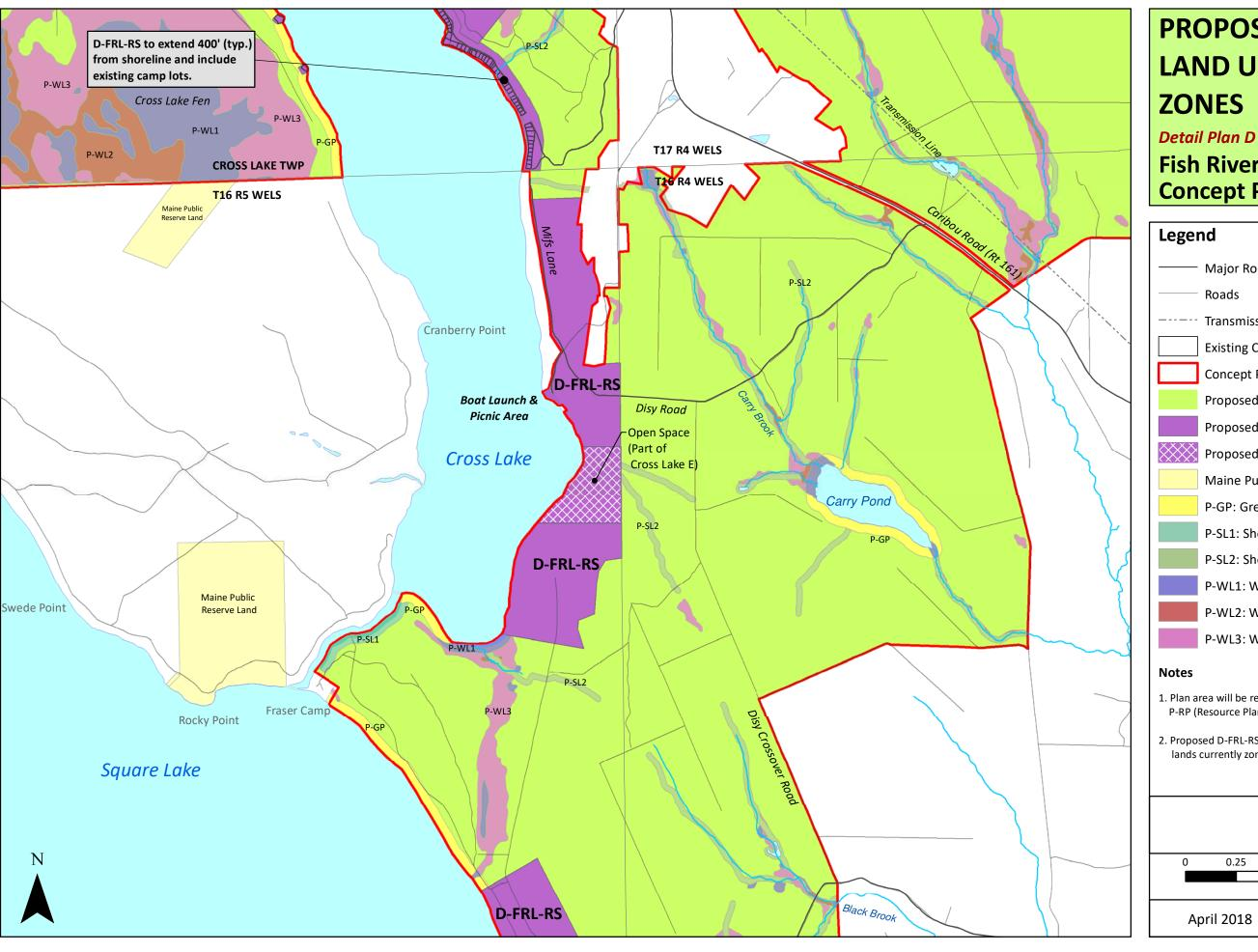




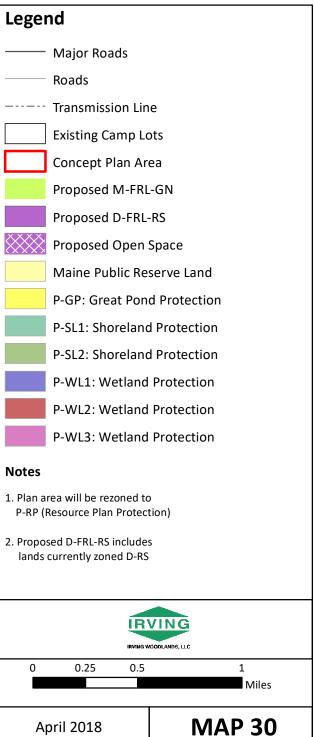
PROPOSED LAND USE ZONES

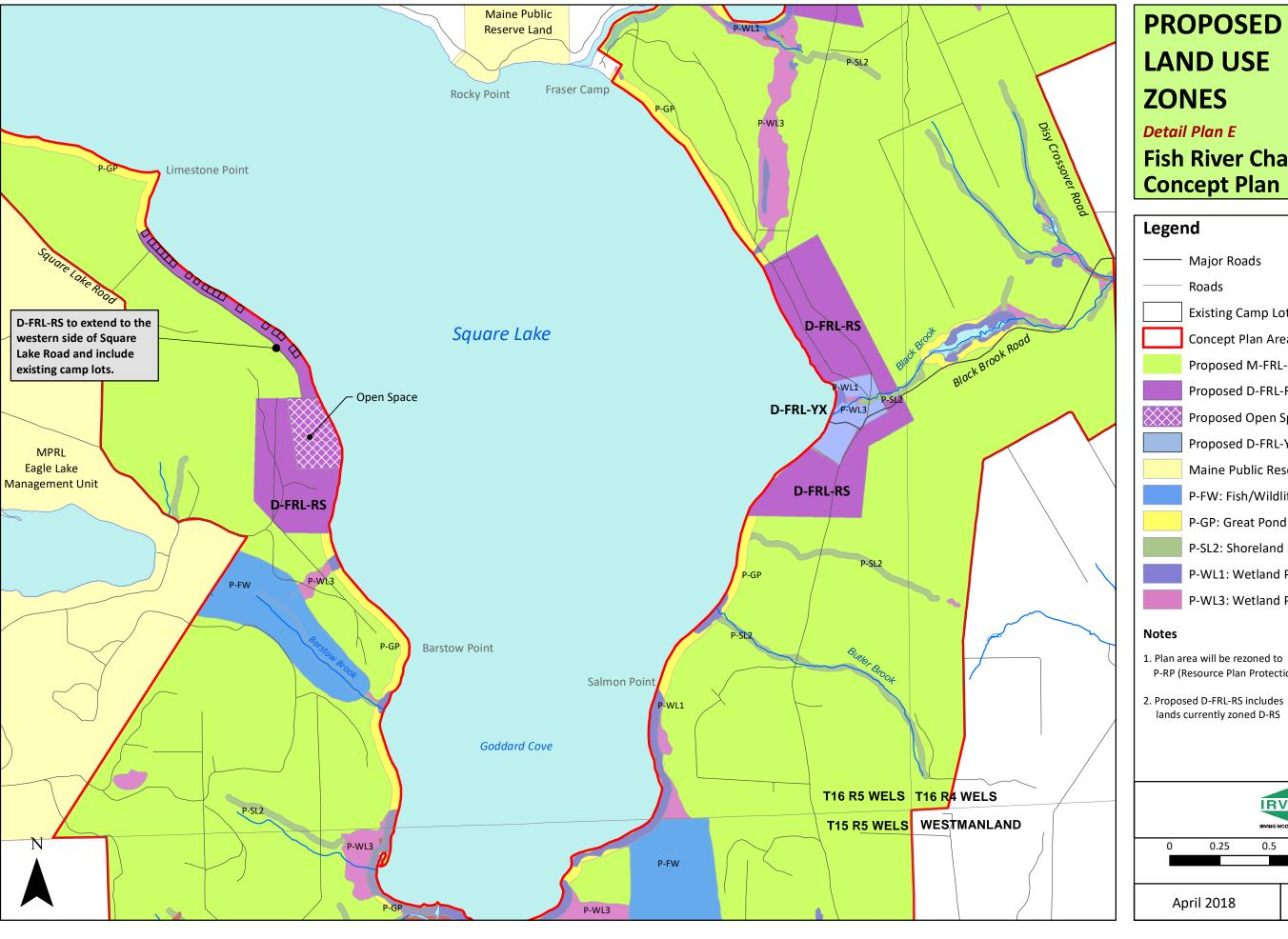
Detail Plan C



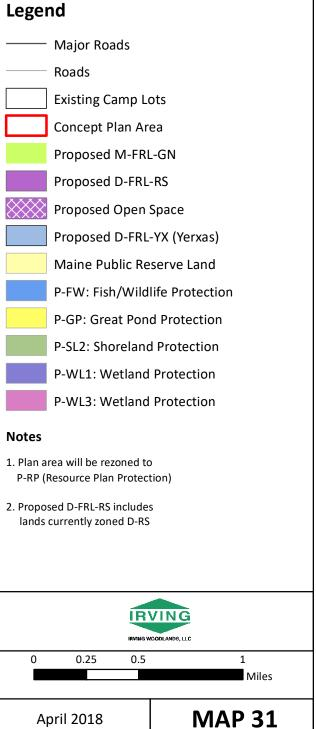


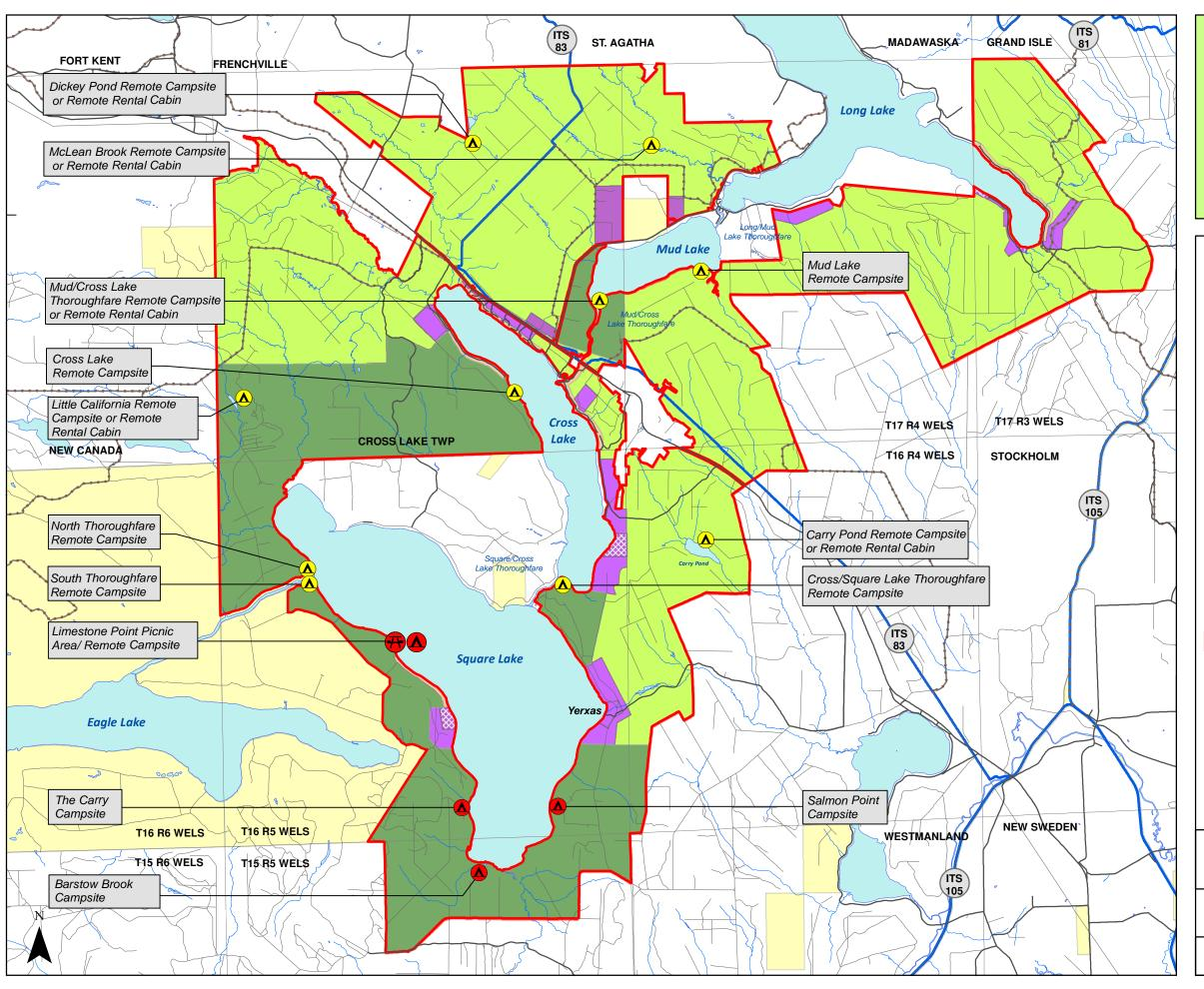
PROPOSED LAND USE



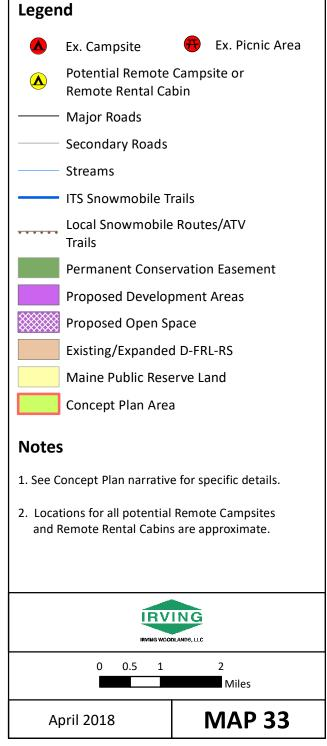


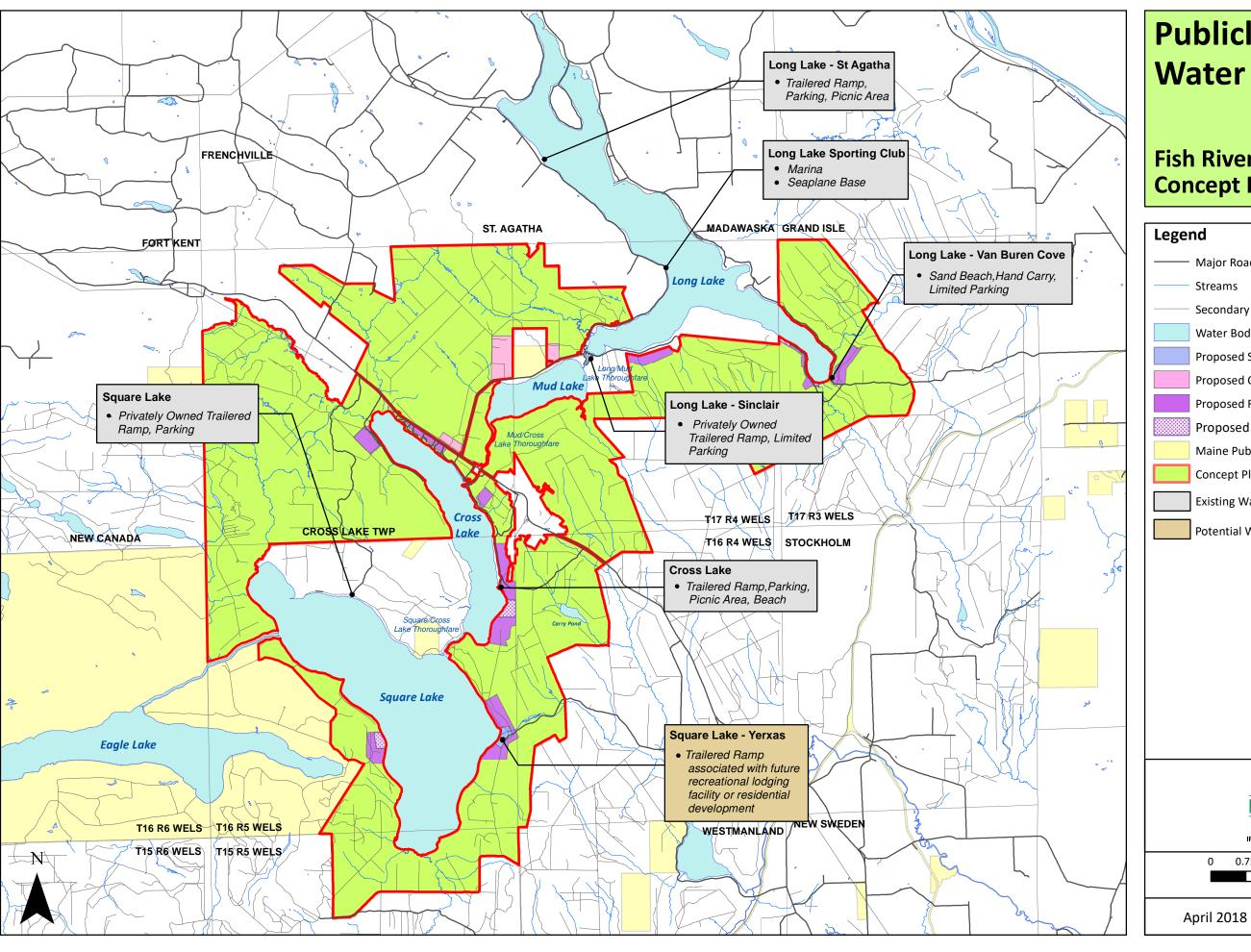
Fish River Chain of Lakes





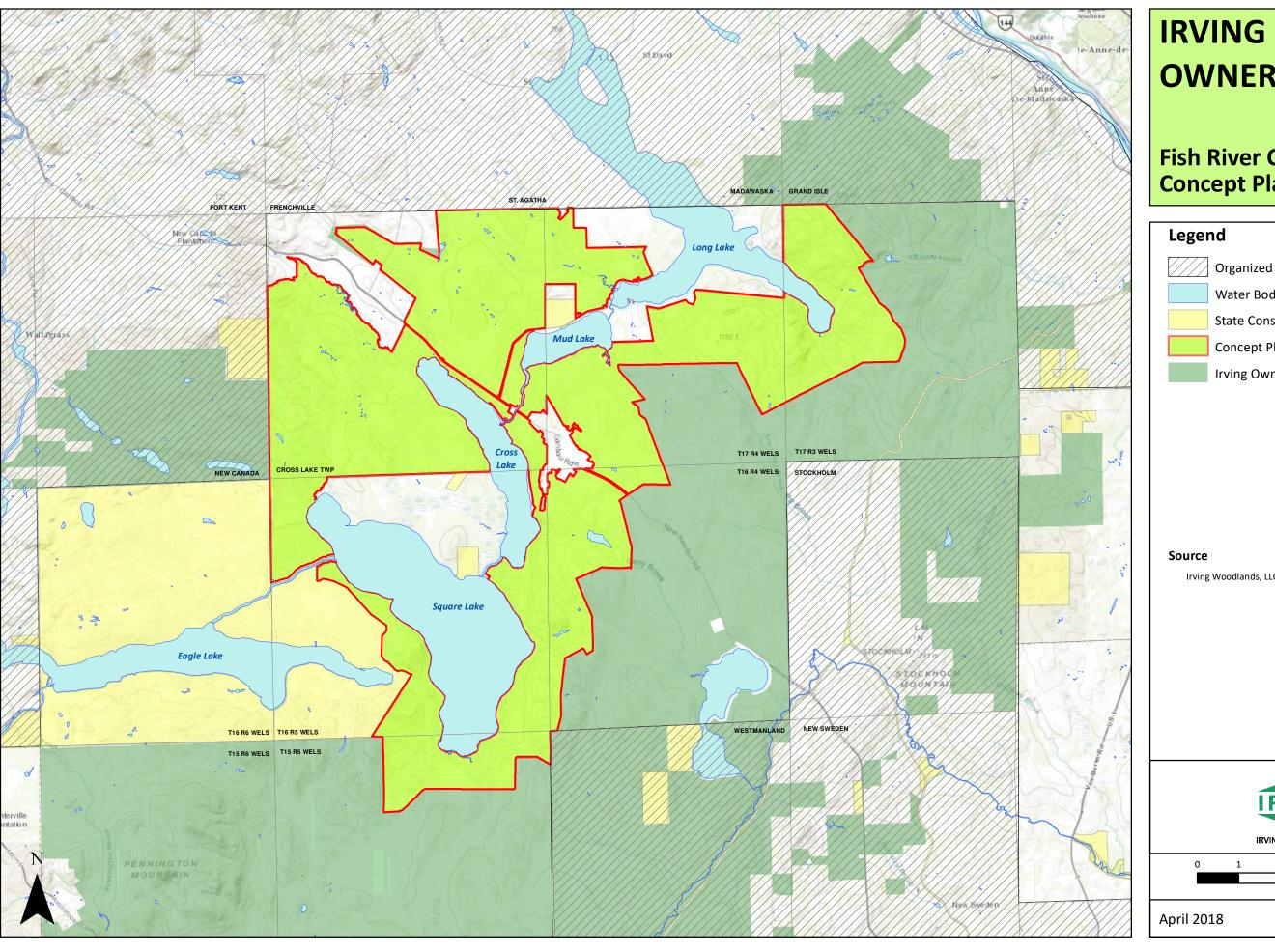
Remote Campsites and Remote Rental Cabins






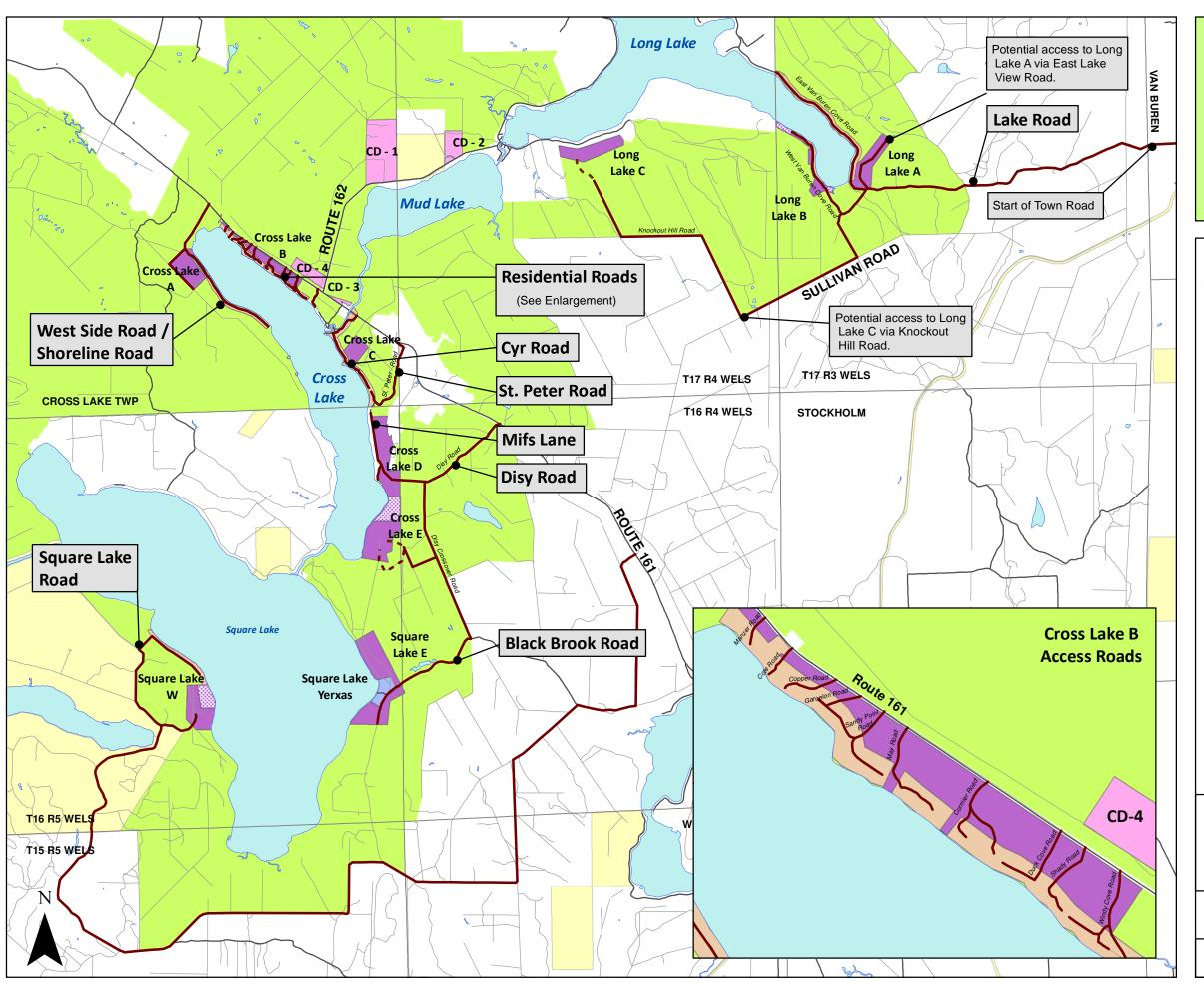
Publicly Accessible Water Access Sites





OWNERSHIP





ACCESS TO DEVELOPMENT AREAS

Fish River Chain of Lakes Concept Plan



Notes

- 1. Access to CD-1, 2, 3, and 4 to be off off State Roads or other existing roads.
- 2. Petitioners can not grant access over the Maine Public Reserve Land.
- 3. Development of Square Lake West may require a dedicated parking area for possible boat access for Square Lake West residents in Square Lake East.

