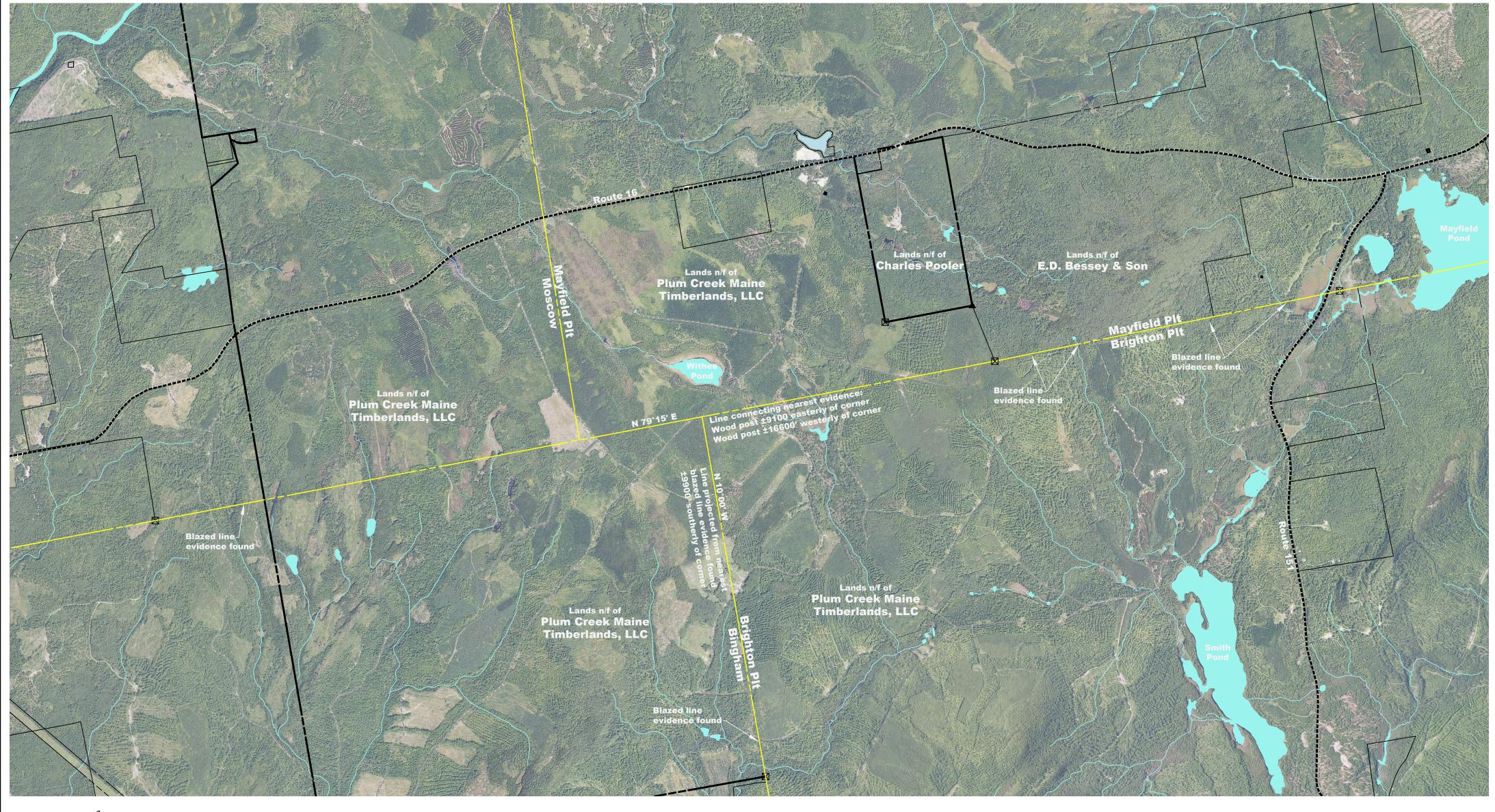
## NOTES:

(1) Field measurements conducted with a combination of centimeter level and sub-meter GPS.






DATE: July 17, 2013 PROJ. NO. 10040

## Survey Standard:

These plans were prepared from information obtained by a survey conforming substantially to the requirements of Technical Standards contained in Chapter 90, Part 2, of the Rules of the Board of Licensure for Professional Land Surveyors, effective April 1, 2001.

Adam N. Robinson, Maine Licensed Professional Land Surveyor No. 2361

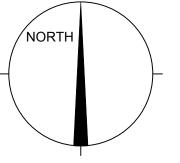


## **SYMBOLS LEGEND**

- IRON ROD SETIRON PIPE FOUND
- O IRON ROD/BOLT FOUND ☐ GRANITE/CONCRETE MONUMENT
- ☑ WOOD POST
- ▲ STONE PILE ---- OVERHEAD WIRES

PROPERTY LINE

SCALE: 1"= 2000'



Survey Plan
a portion of the
Brighton Plantation Town Line

**Somerset County, Maine**