

### **MAJOR UPDATES IN 2021**













Bathymetry // Eelgrass // Habitat Classification

**CASE STUDIES** 

# Offshore Wind

MAP GALLERIES

Maps on current issues



U.S. Navy Uses Data Portal to Select Test Site for Unmanned **Underwater Vehicle** 

ine Transportation · Recreation



Coast Guard Uses Data Portal in Waterways Management in the Northeast

Commercial Fishing · Marine Transportation



Inspiring K-12 Students to Investigate the Ocean Ecosystem and Ocean Uses

Aquaculture · Commercial Fishing · Energy and Infrastructure · Marine Life · Marine Transportation · Recreation

More Case Studies

# List of Data Updates

Area of Interest

Jan 22 2021

Wind Farm **News Archives** 

January 2021 Newsletter



See more tutorials

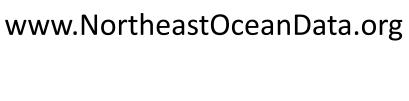
**NEWS** 

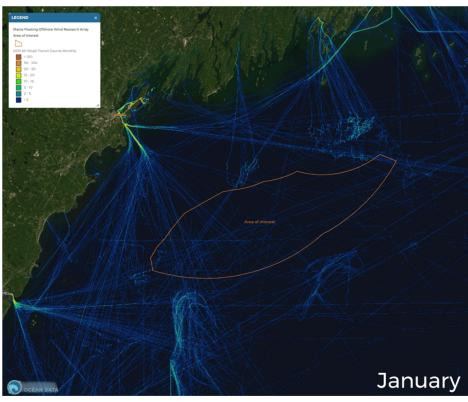
Gulf of Maine Floating Offshore Wind Research Array

View Maps and Data Related to BOEM's Draft

**Environmental Impact Statement for the South Fork** 

#### FOLLOW US Northeast Ocean Data @NEOceanData New map shows the recently announced Area of Interest for the Gulf of Maine Floating Offshore Wind Research Array:... https://t.co/ZxonvrQe3r ♠ □ ♥ Northeast Ocean Data @NEOceanData High-resolution #bathymetry (depth) in the #GulfofMaine overlaid with offshore #wind speed (mean annual).... https://t.co/Y9xO6ARnuv





Gulf of Maine Floating Offshore Wind Research Array Area of Interest with 2019 All Vessel Traffic, Monthly

## Wildlife, Fisheries and Habitat Data



#### PARTNER ROLES

#### **DATA ACCESS & EXPERT REVIEW**





DATA MODELING & MAPPING



DATABASE & CURATION

DATA COLLECTION





#### **SEABIRDS**

**FISH** 















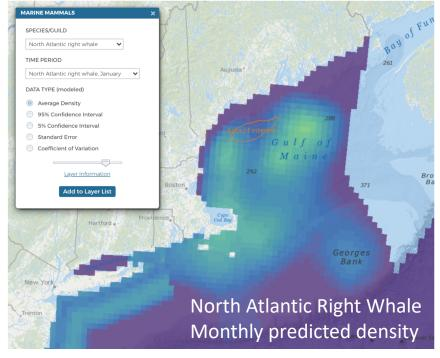


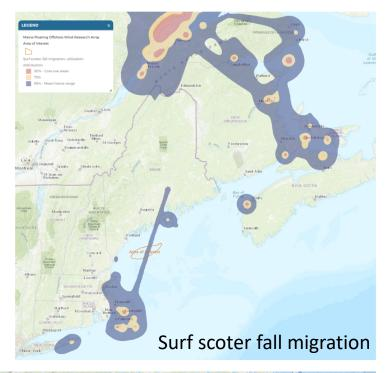


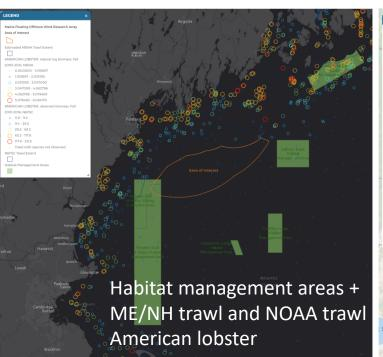















# NROC-MARCO Marine Life Work Groups Marine life Data & Analysis Team (MDAT)

New data & updates in 2021

Current distributions and species range shifts

- Updating right whale, sea turtle data
- Updating fish trawl products, new historical products
- New avian movement/migration data products
- New products for sensitivity to stressors:
  - Cetaceans and climate change
  - Cetaceans and ship strikes
  - Fish and submarine cables

### **Seafloor Habitat Data Work Group**

Agencies, industry, research community

Standard approaches to synthesize, visualize, and disseminate high-resolution acoustic & imagery data for mapping seabed habitats in wind energy areas